# North Norfolk Plan 2016 - 2036





# FIRST DRAFT LOCAL PLAN (PART 1) INTERIM SUSTAINABILITY APPRAISAL

Consultation Period 7 May to 19 June 2019

www.north-norfolk.gov.uk/localplan

# **Important Information**

#### **Document Availability**

Please note that many of the studies and reports referred to throughout this document can be viewed or downloaded at: <a href="www.north-norfolk.gov.uk/documentlibrary">www.north-norfolk.gov.uk/documentlibrary</a>. If a document produced by the Council is not available please contact us with your request.

All Council produced documents referred to can be viewed at North Norfolk District Council Main Offices in Cromer during normal office hours.

#### **Ordnance Survey Terms & Conditions**

You are granted a non-exclusive, royalty free, revocable licence solely to view the Licensed Data for non-commercial purposes for the period during which North Norfolk District Council makes it available. You are not permitted to copy, sub-license, distribute, sell or otherwise make available the Licensed Data to third parties in any form. Third party rights to enforce the terms of this licence shall be reserved to OS.

North Norfolk District Council Planning Policy Team

01263 516318

<u>planningpolicy@north-norfolk.gov.uk</u>
Planning Policy, North Norfolk District Council, Holt Road, Cromer, NR27 9EN www.north-norfolk.gov.uk/localplan

All documents can be made available in Braille, audio, large print or in other languages. Please contact 01263 516318 to discuss your requirements.



# Contents

Н	ow Y	ou Can	Have Your Say	4
N	on-T	echnica	al Summary	5
	l.	Introd	uction	5
	II.	Sustai	nability Issues and Problems	7
	III.	Sus	tainability Framework	10
	IV.	Ass	essing the Effects of Alternative Options	11
	V.	Summ	nary of Cumulative Effects	13
	VI.	Ove	erall conclusion of cumulative and significant effects	15
	VII.	Mit	igation	16
	VIII.	Мо	nitoring	17
	IX.	Nex	rt Stages	20
1.	. In	troduc	tion	21
2	. N	lethod	ology	22
	2.1.	Dev	reloping and Refining Reasonable Alternatives	23
	2.2.	Ass	essing Significant Effects	23
	2.3.	Ass	essing Cumulative Effects	25
	2.4.	Cor	sideration of Mitigation Measures	25
	2.5.	SEA	Requirements	25
	2.6.	Nex	rt Steps	28
3	. R	eview (	of Relevant Plans, Programmes and Environmental Objectives	29
	3.1.	Rele	evant Policies, Plans and Programmes and Sustainability Objectives:	29
4	. В	aseline	Information	34
	4.1.	Exis	ting and Predicted Baseline	34
	4.2.	Ove	erview: Portrait of North Norfolk	34
	4.3.	Lan	d, Soil and Water Resources	36
	4.	.3.1.	Agricultural Land	36
	4.	.3.2.	Efficient use of Land	36
	4.	.3.3.	Waste	36
	4.	.3.4.	Water	36
	4.4.	Clin	nate Change, Energy, Air Quality and Pollution	37
	4.	.4.1.	Climate Change	37
	4.	.4.2.	Energy	38
	4.	.4.3.	Air Quality	40
	4.	4.4.	Pollution	40

4.5. B	iodiversity, Fauna, Flora & Geodiversity	41
4.5.1.	Species of Conservation Concern	42
4.6. La	andscape, Townscape and the Historic Environment	43
4.7. H	ealthy & Inclusive Communities	43
4.7.1.	Health	44
4.7.2.	Deprivation	45
4.7.3.	Crime	47
4.8. H	ousing	47
4.9. Ed	conomic Activity & Education	49
4.9.1.	Employment	49
4.9.2.	Education	52
4.10.	Infrastructure and Accessibility	52
4.10.1	. Infrastructure	53
4.10.2	. Accessibility	53
5. Sustai	nability Issues and Problems	55
5.1. La	and, Soil and Water Resources	55
5.2. C	limate Change, Air Quality, Pollution and Energy	55
5.3. B	iodiversity, Fauna, Flora and Geodiversity	55
5.4. La	andscape, Townscape and the Historic Environment	56
5.5. H	ealthy and Inclusive Communities	56
5.6. H	ousing	56
5.7. E	conomic Activity and Education	57
5.8. In	nfrastructure and Accessibility	57
6. Sustai	nability Framework	58
7. Apprai	isal of Local Plan Objectives and Vision	63
7.1. TI	he Vision Statement	64
7.2. Tl	he Plan Objectives	65
8. Apprai	isal of Policies and Proposals against Alternative Options	69
8.1. A	ppraisal of Policies Against Alternative Options	69
8.2. A	ppraisal of Alternative Site Options	88
9. Signific	cant Effects of the First Draft Local Plan (Part 1)	117
9.1. P	rediction, Evaluation and Mitigation of the Effects of the Plan	117
9.2. St	ummary / Cumulative Assessment	117
9.3. C	onclusion Cumulative Assessment Findings	123
10. Eval	luation of Significant Effects	124
11. Sum	nmary of the Evaluation of Mitigation Measures	140

12.	Proposals for Monitoring	141
Appe	ndix A- References for Baseline Information	145
Appe	ndix B Appraisal of Policies in the First Draft Local Plan (Part1)	152
Appe	ndix C: Appraisal of Site Proposals in the First Draft Local Plan (Part 1)	260
Appe	ndix D: Appraisal of Alternative Policy Options in the First Draft Local Plan (Part 1)	269
Appe	ndix E: Appraisal of Alternative Policy Options in the First Draft Local Plan (Part 1)	369

# How You Can Have Your Say

We are inviting comments on the Interim Sustainability Appraisal, this includes the Interim Sustainability Appraisal Report and the Interim Sustainability Appraisal Scoping Report. We want to hear from you if you either support or object or if you simply wish to make a comment or suggest a modification.

While you may comment on any aspect of the documents it is important to make clear which document, and specific part of the document, your comments relate to. Our online Consultation Portal allows you to navigate the document and to log comments.

#### You can comment as follows:

- Online: <a href="https://consult.north-norfolk.gov.uk/portal">https://consult.north-norfolk.gov.uk/portal</a>
   (Submit multiple comments with ease, attach files, save comments for later use).
- If you are unable to use the Consultation Portal, please contact us on 01263 516318 so that we can arrange an alternative way of submitting your comments.

We are unable to accept any representations which are made outside of the formal consultation period.

When making representations you may refer to or rely upon evidence that may not have been considered by the Council. If this is the case, please ensure that this is clearly referenced in your representation and that copies are uploaded along with your comments.

#### **Privacy Notice**

Please be aware that the content of representations received cannot be treated as confidential and will be made available for public inspection. This may include the name and organisation name of persons making representations. Other personal information including email and property address details will not be published in any way or made available for public inspection.

The content of your comments may reveal personal information about yourself or others. It is your responsibility to ensure that your comments are submitted in a way that is satisfactory to you and also does not reveal personal information about others.

The ways in which we will process your personal data is detailed on the consultation response form. This form must be submitted in order to make a qualifying representation.

# **Non-Technical Summary**

#### I. Introduction

The following non-technical summary is available to accompany the Interim Sustainability Appraisal (SA) and is a standalone document. It informs consultees and the public about the process of Sustainability Appraisal in Plain English, avoiding the use of technical terms. The production of a non-technical summary is a requirement of the EU Directive known as the Strategic Environmental Assessment (SEA), Directive.

North Norfolk District Council (NNDC) is currently preparing a new Local Plan to replace the current suite of documents. The new Local Plan will cover the period 2016-2036 and ensure that good quality, sustainable development takes place across the District. The Local Plan, when adopted will replace the existing Core Strategy, 2008 and the Site Allocations, 2011, Development Plan Documents. It will provide the overarching strategic approach to development and outline where development should take place, how it should be delivered through suitable, development policies, and identify appropriate development sites to meet the District's needs.

Sustainability Appraisal (SA) is a process for helping to ensure that Plans achieve an appropriate balance between environmental, economic and social objectives. The SA should help to identify the sustainability implications of different plan approaches and recommend ways to reduce any negative effects and to increase the positive outcomes.

The SA is also a tool for communicating the likely effects of a Plan<sup>1</sup> (and any reasonable alternatives), explaining the decisions taken with regards to the approach decided upon, and encouraging engagement from key stakeholders such as local communities, businesses and plan-makers

The production of an SA is a legal requirement under the 'Environmental Assessment of Plans and Programmes Regulations 2004 (which were prepared in order to transpose into national law the EU Strategic Environmental Assessment (SEA) Directive) and which sets out prescribed processes that must be followed. The regulations require that a report is published for consultation alongside the Draft Plan² that 'identifies, describes and evaluates' the likely significant effects of implementing 'the plan, and reasonable alternatives'. The SA/SEA report must be taken into account, alongside consultation responses when finalising the Plan.

It remains an iterative process, the SA process runs parallel to the preparation of the Draft Plan. Therefore, as the emerging Plan is being developed, it is useful to undertake an assessment of the emerging / draft policies and the emerging Plan as a whole. This means that the findings of the SA can be taken into consideration before the Draft Plan is finalised. This Interim SA Report sets out an assessment of the First Draft Local Plan (Part 1) at this stage.

In producing the final Sustainability Appraisal Report a number of stages are utilised, both statutory and non-statutory. These include the mandatory scoping report under the SEA Directive, which was consulted on during the summer of 2016 and the non-mandatory Interim Scoping Report and Interim Sustainability Appraisal (this document). The publication of the interim reports at this stage is considered useful and helps demonstrate how sustainability issues have been taken into

<sup>&</sup>lt;sup>1</sup> Specific references to the Plan in this Interim report refer to the North Norfolk First Draft Local Plan (Part 1) including Alternatives considered.

<sup>&</sup>lt;sup>2</sup> Defined in the national Planning Practice Guidance as the Publication version of the Plan at Regulation 19 stage i.e. the final stage of the Plan prior to submission to the Secretary of State.

consideration in the making of the Plan as a whole, assists in transparency and with effective early engagement.

The purpose of the scoping stages of the SA/SEA directive is to:

- Establish and review the most appropriate policy context;
- Establishing the current and projected baseline position across the District for a range of environmental factors;
- Identifying the key and most appropriate environmental issues and objectives;
- Establish the SA methodology and Framework to be used in Plan making;
- Seek views from consultation bodies and refine the methodology and SA Framework.

The purpose of the Interim Sustainability Assessment is multifunctional and covers:

- Identification and assessment of reasonable alternatives. This means comparing different approaches that could be taken to achieve the objectives of the Plan. In the case of the production of a single Local Plan this means an assessment of the different policy options and sites and the reasons for their inclusion or exclusion from the Plan. Such an assessment can be found in section 8 of this document and commentary in appendix B where the policy options are compared against each other and appendices C, D & E, where each site and policy options are reviewed against the sustainability objectives identified through the Scoping Report;
- An assessment of the Local Plan objectives against the SA Objectives;
- The identification of the potential significant effects as a result of the implementation of the emerging Plan using the sustainability objectives identified earlier through the scoping process. The SEA Directive requires that any SA needs to consider the likely significant effects on the environment, including short, medium and long term effects and if they are considered to be permanent or temporary effects, positive and negative effects and secondary, cumulative or synergistic effects<sup>3</sup>. Such an assessment can be found in chapters 9 and 10 of the Interim SA.
- Identification and consideration of mitigation measures envisaged to prevent, reduce and as fully as possible offset any significant adverse effects on the environment of implementing the Plan, including proposals for a monitoring strategy of the significant effects of the Plan. (as required by Regulation 17 of the Environmental Assessment of Plans and Programmes Regulations 2004). Details of the monitoring arrangements must be included in the final Sustainability Appraisal Report, the post-adoption statement or in the Local Plan itself. The monitoring results should be reported in the local planning authority's Annual Monitoring Report. At this current stage this sustainability Appraisal includes draft measures that could be taken to monitor the effects and in particular the significant effects highlighted in the appraisal of the emerging Plan.

The full stages and interrelations of the SA and SEA process are outlined graphically in Table 1 and Table 2 in the Interim Sustainability Report.

It should be noted that it is not the role of the SA to determine the options to be chosen but to inform with the identification of the appropriate options, by highlighting the sustainability

<sup>&</sup>lt;sup>3</sup> Synergistic effects - Interact to produce a total effect greater than the sum of the individual - these terms are not mutually exclusive. Often the term cumulative effects is taken to include secondary and synergistic effects.

implications of each. The determination of which policy approach to use is a matter of judgement with regard to the appropriate strategy.

At this stage the appraisals are draft appraisals of the policies and proposals of the First Draft Local Plan (Part 1) and the reasonable alternatives considered. The appraisals have been undertaken using the best available evidence and information at the time. As the Local Plan preparation progresses, options will be refined and new options may be considered. Additionally, further evidence will be collected which will help improve and refine the appraisals. The Interim Sustainability Appraisal along with Interim Scoping Document therefore provides initial background and conclusions on the significant effects of the First Draft Local Plan (Part 1) when taken as a whole.

# II. Sustainability Issues and Problems

In terms of the sustainability context, the National Planning Policy Framework (NPPF) sets out the Government's view of what sustainable development in England means in practice for the planning system and recognises that 'there are three dimensions to sustainable development: economic, social and environmental'.

A thorough review of the baseline information identified sustainability problems affecting the District. In addition to the review of policies, plans and programmes, a review of the sustainability baseline data helped to identify the key sustainability issues for the area as well as allowing an understanding to be gained of the likely evolution of the District without implementation of the Local Plan.

A summary of those issues and objectives that the Plan seeks to address are outlined below.

Without implementation of the Local Plan a number of trends and issues were identified. These can be found within each relevant section of the Baseline Data sections of the Interim Sustainability Appraisal Scoping Report.

#### Land, Soil and Water Resources

- The District has a limited amount of suitable and available previously developed land and significant areas of high quality agricultural land;
- The need to identify and maintain a supply of developable land to meet the District's needs means that there is increasing pressure on greenfield land;
- How to protect the best and most versatile agricultural land whilst meeting District's development needs;
- The impact of new development on water supply capacity, sewage networks, water recycling centres and receiving water courses should be considered as should the incorporation of water conservation measures to protect water resources;
- The need to ensure that non-minerals development does not needlessly prevent the future extraction of locally and nationally important minerals;

# Climate Change, Air Quality, Pollution and Energy

- Climate change is expected to have significant and wide-reaching impacts. There is a need to consider addressing climate change mitigation and adaption as a cross-cutting issue;
- How to ensure that the risk of and impacts of flooding (fluvial, tidal, surface and sewer) is managed;
- How to ensure that the risk of and impacts of coastal erosion is managed;

- Per capita CO2 emissions are higher than the national average. There is a need to promote the use of renewable energy and reduce climate change emissions;
- Conflicting priorities between the need to develop renewable energy sources and the desire to protect the unique environment of North Norfolk;
- The need to consider the impact of new development on local air quality levels;
- The need to ensure that the impacts of pollution (including water, noise, light and odour) are suitably considered and addressed, with consideration given to pollution being a crosscutting issue (for example there are potential impacts on the natural environment and health);
- The need to ensure that there is no risk to public health or the environment from contaminated land;

#### Biodiversity, Fauna, Flora and Geodiversity

- How to protect and enhance habitats, including designated sites and protected species, including taking into account the effects of climate change;
- How to conserve and protect geodiversity;
- How to protect and enhance green infrastructure networks and ensure that habitats do not become further fragmented;
- How to address visitor pressure on designated sites.

#### Landscape, Townscape and the Historic Environment

- How policies and development proposals can protect and enhance the Districts' landscape/seascape/townscape character;
- How policies and development proposals can protect and enhance the District's historic assets, and their settings (designated and non-designated);
- How policies and development proposals can positively address 'heritage at risk';
- The Government attaches great importance to the design of the built environment. Good
  design is a key aspect of sustainable development, is indivisible from good planning, and
  should contribute positively to making places better for people. North Norfolk settlements
  have distinct characters, reflecting the local environment and their historic development;
- How to achieve sustainable, high quality design that reflects local character and creates places, spaces and buildings that work well, wear well and look good;
- How to balance development with protecting and enhancing the Districts' landscape/seascape/townscape character;

#### **Healthy and Inclusive Communities**

- The limited number of young people living in the District creates a less socially balanced community;
- The needs of the ageing population, including an increased demand for health and care services, will need to be considered;
- The health and accessibility needs of the population will need to be considered;
- There is a lack of young and working-age people in the District to support the economy and sustain workforce levels;
- There is a need to improve the health of the population and promote healthy lifestyles.
- Relatively, the District measures poorly on a number of measures of deprivation including access to housing and local services, quality of local environment and education, skills and training;

- There is a need to plan for growth where it can provide the growth benefits and sustainable access to services;
- Crime rates within the District's largest towns are generally higher than within the rest of the District;
- The need to consider reducing crime and the fear of crime;

#### Housing

- The housing market does not meet the needs of all parts of the community. In particular, there is a significant lack of affordable housing for local people that the Local Plan will need to address;
- A significant proportion of the existing housing stock is made-up of second homes and holiday homes and will need to be taken into account when planning for future housing needs;
- The housing needs of the ageing population need to be addressed;
- There is a need to plan for housing and economic growth where it can provide the growth benefits and sustainable access to services and jobs;
- How to balance housing needs with protecting and enhancing enhance the District's landscape/seascape/townscape character;
- There is a need to ensure that housing provision is supported by appropriate infrastructure;

#### **Economic Activity and Education**

- The District is reliant on a narrow economic base and low wage economy;
- There is a low employment rate in the District;
- The need to support the retention and growth of existing employment and traditional rural industries;
- There is a need to encourage new employment;
- There has been a significant loss of jobs in some industries, including manufacturing. This trend is expected to continue;
- The need to consider the impact of older people on employment;
- The need to ensure that tourism continues to play an important part in terms of employment, although it is generally seasonal and low paid;
- The need to retain retail spend in market towns;
- The need to retain retail services in towns and villages;
- The need to plan for housing and economic growth where it can provide the growth benefits and sustainable access to services and jobs;
- The need to ensure that employment land is appropriately located and balanced across the District;
- Educational and job opportunities for young people within the District are limited;
- There is a need to ensure that economic growth is supported by appropriate infrastructure.

#### Infrastructure and Accessibility

- Given the rural nature of the District, there is a high dependency on travel by car to access employment, services and facilities;
- Given the rural nature of the District, there is pressure on public transport;
- The District is car centric and there may be scope for more sustainable modes of transport;
- There may be scope to reduce the need for travel;
- Given the rural nature of the District, commuting distances tend to be significant;

- Access to services and facilities in North Norfolk is limited by its rural nature;
- The need to consider the provision of key communications infrastructure.

# III. Sustainability Framework

The sustainability appraisal framework used to appraise the Plan are based on the key issues and problems identified. The Table below outlines the Framework by listing the SA Objectives and demonstrates how the SA Framework for North Norfolk District meets the requirements of the SEA Regulations 2004. The Framework is applied through a series of specific decision making questions relating to policies and sites. The Framework and questions are explained in full in section 6 of the Interim SA.

#### SA Framework.

Overarching Sustainability Theme & SEA Theme	Sustainability Appraisal Objective/s
<b>Environmental</b> Land, Water and Soil	SA1: To promote the efficient use of land, minimise the loss of undeveloped land, optimise the use of previously developed land (PDL), buildings and existing infrastructure and protect the most valuable agricultural land.
Resources  SEA Themes: Soil, Water	SA2: To minimise waste generation and avoid the sterilisation of mineral resources.
Soll, Water	SA3: To limit water consumption to the capacity of natural processes and storage systems and to maintain and enhance water quality and quantity.
	SA4: To continue to reduce contributions to climate change and mitigate and adapt against it and its effects.
Environmental Climate Change, Energy, Air Quality and Pollution SEA Themes:	
Air, Water, Climatic factors	SA5: To minimise pollution and to remediate contaminated land.
Environmental Biodiversity, Fauna, Flora and Geodiversity	SA6: To protect and enhance the area's biodiversity and geodiversity assets (protected and unprotected species and designated and non-designated sites).
SEA Themes: Biodiversity, Fauna, Flora	SA7: To increase the provision of green infrastructure.
Environmental Landscape, Townscape and Historic Environment	SA8: To protect, manage and where possible enhance the special qualities of the areas' landscapes, townscapes and seascapes (designated and non-designated) and their settings, maintaining and strengthening local distinctiveness and sense of place.

	SA9: To protect, manage and where possible enhance the historic environment and
SEA Themes: Cultural heritage including architectural and archaeological heritage, landscape	their settings including addressing heritage at risk.
Social Healthy and Inclusive Communities  SEA Themes: Population, Human Health	SA10: To maintain and improve the quality of where people live and the quality of life of the population by promoting healthy lifestyles and access to services, facilities and opportunities that promote engagement and a healthy lifestyle (including open space), including reducing deprivation and inequality.
	SA11: To reduce crime and the fear of crime.
<b>Social</b> Housing	SA12: To ensure that everyone has the opportunity of a good quality, suitable and affordable home to meet their needs.
SEA Themes: Population, Material Assets	
<b>Economic</b> Economic Activity and	SA13: To encourage sustainable economic development and education/skills training covering a range of sectors and skill levels to improve employment opportunities for residents.
Education	SA14: To encourage investment.
	SA15: To maintain and enhance town centres.
Economic Infrastructure and Accessibility	SA16: To reduce the need to travel and to promote the use of sustainable transport.
SEA Themes: Human health	

# IV. Assessing the Effects of Alternative Options

One of the key stages of the SA process is to consider the likely effects of different options for achieving the plan's objectives. This is intended to help the Council understand the potential implications of the options. In undertaking such a review a number of stages are undertaken including an assessment of the Plan's objectives against the SA objectives, a review of the alternative approaches considered and the predicted significant effects both positive and negative of the preferred policies.

## **Testing the Plans Objectives**

The first part of testing the sustainability of the Plan is to appraise the compatibility of the Draft Local Plan objectives against the sustainability objectives. The review concluded that the SA indicators covered a broad spectrum of considerations and in some cases resulted in uncertainty. However, the strategic objectives of the plan should be taken as a whole and not individually and in

this respect it is considered where there is some uncertainty the issues are adequately reflected through other strategic objectives. In general, the Local Plan objectives are complementary to the sustainability objectives. It was concluded that the Plan's Vision and the strategic objectives are amended to make reference to ensuring development does not affect the integrity of the District's European sites.

SA		Strategic Objectives																	
Objectives	1	2	3	4	5	6	7	8	9	10	11	12	13	14	15	16	17	18	19
SA1	✓	✓	✓	3	✓	✓	✓	✓	✓	?	✓	3	0	0	3	✓	0	✓	✓
SA2	✓	✓	✓	0	✓	0	0	3	✓	?	✓	3	✓	0	3	0	✓	0	0
SA3	✓	✓	✓	✓	✓	✓	0	3	✓	✓	✓	3	0	0	0	0	0	0	✓
SA4	✓	✓	<b>\</b>	✓	<b>\</b>	✓	0	✓	?	?	✓	?	✓	?	?	<b>✓</b>	?	✓	✓
SA5	✓	✓	>	0	>	0	0	0	?	0	✓		✓	0	0	0	<b>\</b>	✓	✓
SA6	✓	✓	✓	0	✓	✓	0	0	?	0	✓	3	0	0	?	✓	0	0	0
SA7	✓	✓	✓	0	0	✓	✓	✓	✓	0	0	0	✓	0	✓	✓	✓	✓	0
SA8	✓	✓	✓	✓	3	✓	✓	✓	3	?	✓	3	✓	?	✓	✓	?	0	3
SA9	?	✓	?		0	✓	✓	✓		?	✓	3	3	?	?	<b>✓</b>	0	0	?
SA10	✓	✓	>	✓	>	✓	0	✓	✓	✓	✓	✓	✓	✓	<b>\</b>	<b>\</b>	<b>\</b>	✓	✓
SA11	0	✓	>	0	0	0	0	✓	✓	✓	✓	✓	✓	0	0	<b>\</b>	<b>\</b>	✓	0
SA12	0	✓	>	✓	>	✓	✓	✓	✓	✓	✓	✓	✓	✓	0	<b>\</b>	<b>\</b>	✓	✓
SA13	✓	✓	✓	✓	✓	✓	0	✓	✓	✓	✓	✓	✓	✓	✓	0	✓	✓	0
SA14	✓	✓	✓	✓	✓	✓	✓	✓	✓	✓	✓	✓	✓	✓	✓	✓	✓	✓	✓
SA15.	✓	✓	✓	0	✓	✓	✓	✓	✓	✓	✓	✓	✓	✓	✓	✓	✓	✓	✓
SA16	✓	✓	>	0	>	✓	0		✓	✓	✓	✓	✓	✓	<b>√</b>	<b>\</b>	<b>✓</b>	✓	0

The Vision and Strategic Objectives of the First Draft Local Plan (Part 1) are detailed in Sections 5 and 6 of the First Draft Local Plan (Part1) and in section 7 of the Interim SA.

## **Developing and Appraising Options**

The SEA Directive requires assessment of the likely significant effects of implementing the Plan, and 'reasonable alternatives'. Developing options/alternatives is an important part of both the planmaking and SA process. For development plan documents such as the Local Plan, the reasonable alternatives are the different options put forward during the preparation of the Plan.

Alternatives should only be tested in the SA that are 'reasonable', realistic and relevant; which is largely at the discretion of the Plan making authority (and aided by stakeholders and public consultation). To be reasonable and to inform a meaningful appraisal process, alternatives therefore need to possess the following characteristics:

- They relate to the objectives of the Plan being prepared i.e. they are a potential way of achieving the Plan's objectives;
- They are discrete ways of delivering a policy and not part of a 'menu' of different policy measures that could be included in a range of policy approaches;
- They are not unrealistic or undeliverable;
- They provide sufficient detail to allow for an objective appraisal to be undertaken.

In some cases, no other reasonable option has been identified other than to rely on the national policy and guidance, which by its very nature guides development towards sustainable solutions as a

whole. Where this has been the case the option has been appraised based on the specific policy area. In some cases, it is not considered that there is a reasonable alternative to the approach proposed, as the NPPF expects Local Plans to set out the approach and does not provide an appropriate policy criterion to consider development proposals against. The findings of the options appraisals and the comparison between options are presented in full in appendices B and D and sites appendices C and E of the Interim Report and the reasoned justification can be found in section 8 of the main report.

#### **Evaluation of Cumulative and Significant effects**

The evaluation of cumulative effects at this stage is presented in section 9 of the Interim SA report, while the full appraisal of the significant effects can be found in section 10.

In order to determine the impacts of the Local Plan in its entirety, each Plan policy was assessed against the SA Objectives. The assessment is set out in Appendix B and summarised below.

# V. Summary of Cumulative Effects

Policy	Sustainability Appraisal Objectives															
,	1	2	3	4	5	6	7	8	9	10	11	12	13	14	15	16
SD 1 – Presumption in	++	?	?	+	+	+	+	++	++	+	0	+	+	?	0	?
Favour of Sustainable																
Development																
SD 2 Community Led	~	?	0	0	?	+	+	+	+	+	+	++	++	+	0	+
Development																
SD 3 Settlement Hierarchy		0	0	+	+	?	+	0	0	+	?	+	+	+	++	+
SD 4 Development in the		0	-	?	?	?	+	0	0	+	n/a	+	+	+	n/a	-
Countryside																
SD 5 Developer	n/a	n/a	+	0	+	+	+	n/a	n/a	+	n/a	+	n/a	+	n/a	~
Contributions and Viability																
SD 6 Provision & Retention	n/a	?	0	0	0	n/a	n/a	n/a	n/a	+	n/a	n/a	n/a	+	+	+
of Local Facilities and																
Services							,			,	,	,			,	,
SD 7 Renewable energy	-	+	+	++	+	+	n/a	-	?	n/a	n/a	n/a	n/a	+	n/a	n/a
SD 8 Full Fibre to Premises	n/a	n/a	n/a	n/a	n/a	n/a	n/a	0	0	+	+	+	+	++	0	+
SD 9 Telecommunication	?	n/a	n/a	n/a	n/a	+	n/a	+	+	+	n/a	n/a	+	+	+	+
Infrastructure								,						,		,
SD 10 Flood Risk & Surface	n/a	n/a	++	++	n/a	++	+	n/a	n/a	+	n/a	+	n/a	n/a	n/a	n/a
Water Drainage																
60.44.6		,	,				,	0	,		,	,	,	,	,	,
SD 11 Coastal Erosion	+	n/a	n/a	+	+	?	n/a	0	n/a	+	n/a	n/a	n/a	n/a	n/a	n/a
SD 12 Coastal Adaptation	+	+	n/a	++	+	n/a	n/a	+	n/a	+	n/a	+	n/a	+	n/a	n/a
SD 13 Pollution & Hazard	+	+	0	n/a	++	0	n/a	0	n/a	+	n/a	0	+	n/a	n/a	0
prevention and																
Minimisation	/	/	/			/	~	/	/	+	/				/	
SD 14 Transport Impact of New Development	n/a	n/a	n/a	+	+	n/a		n/a	n/a	+	n/a	+	+	+	n/a	++
SD 15 Parking Provision	+	n/a	n/a	+	~	n/a	n/a	n/a	n/a	+	n/a	+	+	+	+	+
SD 16 Electric Vehicle	n/a	n/a	n/a	+	+	n/a	n/a	n/a	n/a	+	n/a	n/a	+	+	n/a	+
	n/a	n/a	n/a	+	+	n/a	n/a	n/a	n/a	+	n/a	n/a	+	+	n/a	+
Charging SD 17 Safeguarding Land	?	n/a	2/2	?	n/a	~		n/0	n/0		n/0	0				
for Sustainable Transport	ŗ	n/a	n/a	ŗ	n/a		-	n/a	n/a	+	n/a	U	+	+	+	+
ENV1 Norfolk Coast Area of	_	n/a	n/a	n/a	0		0	,	?	0	n/a	~	n/2	n/2	0	_
Outstanding Natural Beauty	-	II/a	n/a	II/a	U	+	U	+	,	U	n/a		n/a	n/a	U	-
& The Broads National Park																
ENV 2 Protection and	++	n/a	n/a	+	n/a	+	++	++	++	+	n/a	n/a	+	n/a	+	n/a
Enhancement of Landscape	++	11/4	II/a		II/a		77	77			II/a	II/ a		II/a	7	11/ d
Limancement of Landscape			l								l	l				

9 Cattlement Character		l	1		l						l	1				
& Settlement Character	2/2	n/a	2/2		n/a	n/a	n/a		n/a		n/a	n/a	n/a	+	0	~
ENV 3 Heritage and	n/a	n/a	n/a	++	n/a	n/a	n/a	+	n/a	+	n/a	n/a	n/a	+	0	
Undeveloped Coast	,	,			,						,	,		,	,	,
ENV 4 Biodiversity &	n/a	n/a	+	+	n/a	++	++	++	+	+	n/a	n/a	+	n/a	n/a	n/a
Geology	-	,			,						,	,	,	,		~
ENV 5 Green Infrastructure	0	n/a	+	+	n/a	++	++	+	+	++	n/a	n/a	n/a	n/a	+	
ENV 6 Trees & Hedgerows	0	n/a	n/a	+	n/a	++	++	++	+	+	n/a	n/a	n/a	n/a	n/a	n/a
ENV 7 Open Space & Local	0	n/a	+	+	n/a	+	++	++	++	++	n/a	n/a	n/a	n/a	n/a	~
Green Spaces																
ENV 8 Public Rights of Way	n/a	n/a	n/a	0	n/a	0	+	++	0	++	n/a	n/a	n/a	+	+	~
ENV 9 High Quality Design	++	n/a	+	++	n/a	+	+	+	+	++	++	+	n/a	+	+	0
ENV 10 Protection of	n/a	n/a	n/a	n/a	n/a	n/a	n/a	0	n/a	++	+	+	n/a	n/a	+	n/a
Amenity																
ENV 11 Protecting and	n/a	n/a	n/a	n/a	n/a	n/a	n/a	++	++	0	n/a	n/a	n/a	n/a	+	n/a
enhancing the Historic																
Environment																
HOU 1 – Housing Target for	-	0	-	+	n/a	?	+	+	?	+	n/a	++	+	++	++	+
Market & Affordable											'					
Homes																
HOU 2 Housing Mix	n/a	n/a	n/a	n/a	n/a	n/a	n/a	0	n/a	++	n/a	++	+	n/a	0	n/a
HOU 3 Affordable Housing	-	n/a	-	?	?	?	0	?	?	++	n/a	++	n/a	+	0	-
in the Countryside		11/4		•	•	•		•			''', a		11/4	·	U	
HOU 4 Agricultural & Other	-	n/a	0	0	0	?	0	0	0	++	n/a	+	n/a	+	0	0
Key Worker		11/4	U	U	U		U	U	U		11/4		11/4		U	
Accommodation																
		?	0	?	?	?	/		?				/		/	0
HOU 5 Gypsy, Traveller &	-		U		١.		n/a	+	١.	+	+	+	n/a	+	n/a	0
Travelling Showpeople's																
Accommodation		_	_		_	_										
HOU 6 Replacement	+	0	0	0	0	0	n/a	+	?	+	n/a	+	n/a	n/a	n/a	n/a
Dwellings, Extensions &																
Annexed Accommodation																
HOU 7 Re-use of Rural	+	0	0	?	0	0	n/a	-	+	+	n/a	+	+	+	n/a	-
Buildings in the																
Countryside																
HOU 8 Accessible &	0	n/a	n/a	n/a	n/a	n/a	n/a	n/a	n/a	++	n/a	++	0/+	0	0	n/a
Adaptable Homes																
HOU 9 Minimum Space	0	n/a	n/a	n/a	n/a	n/a	n/a	n/a	n/a	++	n/a	++	n/a	?	n/a	n/a
Standards																
HOU 10 Water Efficiency	n/a	++	++	++	n/a	n/a	n/a	n/a	n/a	+	n/a	n/a	n/a	0	n/a	n/a
HOU 11 Sustainable	n/a	+	+	++	n/a	~	n/a	n/a	n/a	++	n/a	+	n/a	0	n/a	n/a
Construction, Energy								,			'		′		,	,
Efficiency & Carbon																
Reduction																
ECN 1 Employment Land	~	n/a	-/?	?	n/a	n/a	n/a	n/a	n/a	+	n/a	n/a	++	++	+	+
ECN 2 Employment Areas,	+	n/a	n/a	?	+	n/a	n/a	+	+	+	n/a	n/a	++	++	+	~
Enterprise Zones & Former	·	11,4	11, 4			11, 4	11, 4	·		·	11,4	11, 4			·	
Airbases																
ECN 3 Employment	++	n/a	n/a	?	?	n/a	n/a	n/a	n/a	+	n/a	n/a	++	++	n/a	~
Development Outside of		II/a	II/ a			II/ a	II/ a	II/ a	II/ a	Т	II/a	II/ a	***		II/a	
Employment Areas																
Employment Areas																
ECN / Dotail O Torre		0	?		n/-	2										
ECN 4 Retail & Town	+	0	ŗ	+	n/a	?	+	+	+	+	++	+	+	+	++	++
Centres 8	1	/	/	/	/	/	/			/	/	/	/			
ECN 5 Signage &	n/a	n/a	n/a	n/a	n/a	n/a	n/a	++	++	n/a	n/a	n/a	n/a	+	++	n/a
Shopfronts	-		_						_							
ECN 6 New-Build Tourist	~	?	?	+	+	+	n/a	+	?	~	n/a	n/a	+	++	n/a	+
Accommodation, Static																
Caravans & Holiday Lodges	1	1														
ECN 7 Use of Land for	~	?	?	?	+	+	n/a	+	?	+	n/a	n/a	+	++	n/a	-
	~	?	?	?	+	+	n/a	+	?	+	n/a	n/a	+	++	n/a	-
ECN 7 Use of Land for	~	?	?	?	+	+	n/a n/a	+	?	+	n/a n/a	n/a n/a	+	++	n/a n/a	-

Extensions to Tourist																
Attractions																
ECN 9 Retaining an	+	?	0	0	n/a	n/a	n/a	n/a	n/a	+	n/a	n/a	+	+	n/a	n/a
Adequate Supply & Mix of																
Tourist Accommodation																

Several of the housing policies are predicted to have significant positive effects, due to the delivery of housing in areas of need, as well as meeting specific development needs such as for elderly people. Together, the policies are therefore likely to have a major significant positive effect upon the baseline related to housing (such as Policy SD3), by setting an appropriate framework for the delivery of housing that seeks to boost supply in a sustainable way.

Many of the policies show significant positive effects with regard to the environment and climate change areas. A significant number of policies are predicted to have significant positive effects on the built environment by seeking to protect and enhance settlement character, implement high quality design, protect amenity and enhance open space, and biodiversity.

There are positive policies in favour of appropriate development, including within rural areas based on local need and employment requirements. These to help support the vitality of more rural settlements.

The Plan at this stage is predicted to have a significant positive effect on the social, environmental and economic aspects of sustainability

#### Site Allocations

The SA of Site Allocations has played an important role in the evaluation of and decision-making around the selection of sites / land allocations. Each of the sites have been assessed against the SA Framework. A summary of the preferred sites can be found in section 9 of the Interim SA with full appraisals of the preferred sites and alternatives in appendices C and E.

The appraisal supports that the sites proposed for housing would be likely to have a positive impact on the local economy and on town or village centres. The sites considered for housing score significantly positively against the SA Objective that relates to maintaining and improving the quality of where people live and to ensure that everyone has the opportunity of a good quality, suitable and affordable home to meet their needs.

# VI. Overall conclusion of cumulative and significant effects

Almost all of the policies in the First Draft Local Plan (Part 1) are predicted to have positive effects on relevant indicators.

Several of the housing policies are predicted to have significant positive effects, due to the delivery of housing in areas of need, as well as meeting specific development needs such as for elderly people. Together, the policies are therefore likely to have a major significant positive effect upon the baseline related to housing (such as Policy SD3), by setting an appropriate framework for the delivery of housing that seeks to boost supply in a sustainable way.

Many of the policies show significant positive effects with regard to the environment and climate change areas. A significant number of policies are predicted to have significant positive effects on the built environment by seeking to protect and enhance settlement character, implement high quality design, protect amenity and enhance open space, and biodiversity.

There are positive policies in favour of appropriate development, including within rural areas based on local need and employment requirements. These to help support the vitality of more rural settlements.

There are however some uncertain and potentially negative effects over the longer term. In particular, due to the lack of previously developed land (PDL) and the SA objective to optimise the use of PDL. Some negative effects are also identified in relation to the objective to reduce the need to travel and to promote the use of sustainable transport. This though is mainly due to the more permissive approach to rural development, in particular affordable housing provision, which as above brings positive benefits in relation to social indicators.

In terms of site allocations, the sites considered for housing score significantly positively against the SA Objective that relates to maintaining and improving the quality of where people live and to ensure that everyone has the opportunity of a good quality, suitable and affordable home to meet their needs.

On balance, the First Draft Local Plan (Part 1) is predicted to have a significant positive effect on the social, environmental and economic aspects of sustainability.

# VII. Mitigation

Many of the preferred policy approaches scores well against relevant objectives and in many cases no mitigation measures are identified at this stage. Detailed assessment can be obtained from sections 10 and from the individual appraisals of policies in Appendix B. A precis is detailed below with a comprehensive summary in section 11 of the interim SA report. The measures will be reviewed in light of consultation feedback and emerging evidence in the final SA report.

When considering policies, potentially significant negative effects have been identified in respect of conserving natural resources such as loss of greenfield land, waste generation and the sterilisation of mineral resources and potential to limit water consumption/maintain quality.

The Local Plan aims to mitigate against the loss of greenfield land by allocating sites for development in line with identified needs and locations. Each site has undergone a detailed assessment and individual allocation policies identify the appropriate minimum number of dwellings. However, given the limited amount of previously developed land available, it is recognised that the majority of the District's development will result in the loss of greenfield land and this cannot be fully mitigated against. Any proposal in the countryside should be directed towards brownfield land and also avoid groundwater source protection zones as identified in the SFRA. Careful and consistent interpretation of "well related" and how a proposal could support local services will need to be applied in relation to Policy HOU3, Affordable housing in the countryside.

In respect of limiting water consumption to the capacity of natural processes and storage systems and to maintain and enhance water quality and quantity, the Local Plan aims to mitigate against negative effects caused by the Plan by the inclusion of policies. The First Draft Local Plan (Part 1) is proposing policies directly relating to water efficiency, flood risk and surface water drainage, as well as the inclusion of other policies supporting the principles of reduced water consumption, including encouraging renewable energy, the delivery of environmental infrastructure (including SuDS), protecting biodiversity and geology and providing and retaining open space and GI. Individually, specific positive policies have been included to address the issue of water quality and ensure developers considers the multi-functional benefits of combining water management (including

surface water run-off and discharge) with open space. The plan adopts a policy approach that limits the use of water in residential development to 110lpppd, (policy HOU10), the maximum allowed by national policy and also encourages the take up of the Anglia Water's incentive scheme, which reduces the standard fixed element of the zonal charge per property (for water Infrastructure investment) in return for built in water efficiency standards into dwellings to achieve a lower use of 100lpppd.

Central to the Local Plan is ensuring that the population has good access to essential services and facilities. In general, this takes the form of promoting significant development in areas which have these services in existence already, but also can include requiring provision to be made for those services in response to new development. This can be sought through developer contributions as set out in policy in the Plan. Therefore, the significance of this effect is relatively high and essential to improving people's health and wellbeing across the District. The emerging Local Plan seeks to ensure that open space is provided on all new major development and seeks to improve connectivity to these open spaces through the introduction of a Green Infrastructure Policy and Strategy. The final distribution, locational hierarchy and numbers should continue to take into account environmental constraints.

Through Policy HOU 02 the Plan seeks to secure affordable housing on all housing development for 6 or more dwellings. This will help meet the affordable housing need identified through the Central Norfolk Strategic Housing Market Assessment and as such the SA indicator is positive. The Plan also allows for rural affordable exception sites, which have an important role in delivering affordable housing to areas outside of the locational strategy (the settlement hierarchy). There is a potential unknown impact arising from the proposed allocation of small scale sites within the Small Growth Villages and the effects this will have on the future delivery of affordable housing and exception sites. It is proposed that the delivery of rural exception sites is monitored to ensure that the delivery of these schemes within areas of identified need continues over the plan period.

In relation to HOU7 Re-use of Rural Buildings in the Countryside proposals should seek to ensure suitable landscaping is incorporated into any scheme and an ecological report informed by sufficient seasonal surveys should be submitted.

In terms of renewable energy mitigation, proposals should seek to remove infrastructure after the end of their working life and restore the land to its previous condition prior to the implementation of any permission once the equipment is no longer required or has reached the end of its serviceable life.

As per the review of the Plans Vision and objectives it is recommended that the Plans Vision and Strategic Objectives make reference to ensuring development does not affect the integrity of the Districts European Sites.

On balance, the First Draft Local Plan (Part 1) is predicted to have a significant positive effect on the social, environmental and economic aspects of sustainability.

# VIII. Monitoring

Monitoring plays an important role in assessing the actual effects of any plans. The success and effectiveness of the SA process will be monitored by the continued collection of data according to identified indicators in the sustainability framework. Chapter 12 sets out draft measures that could

be taken to monitor the effects and in particular the significant effects highlighted in the appraisal of the emerging Plan.

# **Proposed Monitoring Indicators**

Sustainability Appraisal Objective/s	Proposed Monitoring Indicators						
SA1: To promote the efficient use of land, minimise the loss of undeveloped land, optimise the use of previously developed land (PDL), buildings and existing infrastructure and protect the most valuable agricultural land.	Number and percentage of dwellings completed on Previously Developed Land.  Number of permissions for the relocation and replacement of development affected by coastal erosion under Policy SD 12.  Area of Grade 1, 2, 3a or 3b agricultural land lost to development.						
SA2: To minimise waste generation and avoid the sterilisation of mineral resources.	Percentage of household waste that is recycled / re-used / composted.						
SA3: To limit water consumption to the capacity of natural processes and storage systems and to maintain and enhance water quality and quantity.	Percentage of new dwellings, including building conversions, that meet or exceed the Government's Building Regulations requirement of 110 litres water use per person per day.						
SA4: To continue to reduce contributions to	Per Capita CO2 Levels.						
climate change and mitigate and adapt against it and its effects.	Ha of new development permitted in areas at risk of flooding.						
SA5: To minimise pollution and to remediate contaminated land.	Number of Air Quality Management Areas (AQMAs).						
	Number of contaminated sites remediated through the planning process.						
SA6: To protect and enhance the areas'	Percentage of SSSI in favourable condition.						
biodiversity and geodiversity assets (protected and unprotected species and designated and non-designated sites).	Indicator to follow- GI and RAMS strategy commissioned.						
	Percentage of the District's County Wildlife Sites (CWSs) in positive conservation management.						
SA7: To increase the provision of green infrastructure.	GI provided (ha)						
SA8: To protect, manage and where possible enhance the special qualities of the areas' landscapes, townscapes and seascapes (designated and non-designated) and their settings, maintaining and strengthening local distinctiveness and sense of place.	Percentage of conservation areas with Conservation Area Appraisals and Management Plans.						

SA9: To protect, manage and where possible enhance the historic environment and their settings including addressing heritage at risk.	Number of heritage assets 'at Risk'.
SA10: To maintain and improve the quality of where people live and the quality of life of the population by promoting healthy lifestyles and access to services, facilities	Health indicators e.g. rate of diabetes diagnoses (17+) and rate of dementia diagnoses (65+).
and opportunities that promote engagement and a healthy lifestyle (including open space), including reducing deprivation and inequality.	Amount of new open space provided / loss of Open Space (m2).
SA11: To reduce crime and the fear of crime.	Recorded crimes per 1,000 population.
SA12: To ensure that everyone has the opportunity of a good quality, suitable and affordable home to meet their needs.	Amount and type of new housing, including affordable, care/sheltered housing and number of care/nursing home beds.
anordable nome to meet their needs.	Number and locations of exception site permissions and house completions  Number of and percentage of dwellings that meet or exceed the Government's Technical Standards- Nationally described Space Standards.
SA13: To encourage sustainable economic development and education/skills training covering a range of sectors and skill levels to improve employment opportunities for residents.	New employment permitted by use class (m2).
SA14: To encourage investment.	Value of tourism and the number of tourism supported jobs.
SA15: To maintain and enhance town centres.	Vacancy rates within town centres and floor space of A1 and A2.  Number/ floorspace of retail units lost (including through Permitted Development).
	Number/floor space new retail provision per town centre, edge of centre, out of centre location
SA16: To reduce the need to travel and to promote the use of sustainable transport.	Accessibility to key services and facilities e.g. primary and secondary school, doctors' surgery, village shop etc, local employment opportunities, peak-time public transport service.

# IX. Next Stages

Following consultation on the First Draft Local Plan (Part 1) and supporting documents (such as this Interim SA), the Council will produce the final Draft Plan prior to submission to the Secretary of State. In doing so the updated Plan will take account of the feedback received through consultation and the evidence. The document will be updated and refined alongside preparation of the final Draft Plan. A final Sustainability Appraisal Report will be produced, which will include monitoring measures to be incorporated into the monitoring Framework of the final Draft Local Plan.

The Council welcomes comments on these draft appraisals as part of the Spring 2019 consultation on the First Draft Local Plan (Part1)

# 1. Introduction

Sustainability appraisal, SA and strategic environmental assessment, SEA, are tools used at the planmaking stage to assess the likely effects of the plan when judged against reasonable alternatives. A sustainability appraisal of the proposals in each Local Plan is required by <u>section 19 of the Planning and Compulsory Purchase Act 2004</u> and incorporates the required strategic environmental assessment. More generally, <u>section 39 of the Act</u> requires that the authority preparing a Local Planmust do so "with the objective of contributing to the achievement of sustainable development".

A sustainability appraisal is a systematic process that must be carried out during the preparation of a Local Plan. Its role is to promote sustainable development by assessing the extent to which the emerging plan, when judged against reasonable alternatives, will help to achieve relevant environmental, economic and social objectives. It is an iterative process and allows for the consideration of ways by which the plan can contribute to improvements in environmental, social and economic conditions, as well as a means of identifying and mitigating any potential adverse effects that the plan might otherwise have. In doing so it can help make sure that the proposals in the Plan are the most appropriate given the reasonable alternatives, taking into account proportional evidence, NPPF para 35.

A <u>Strategic Environmental Assessment Directive</u> is a European Union requirement that seeks to provide a high level of protection of the environment by integrating environmental considerations into the process of preparing certain plans and programmes. The Strategic Environmental Assessment Directive is implemented through the <u>Environmental Assessment of Plans and Programmes Regulations 2004</u>. In the case of Local Plans the specific requirements of the SEA should be addressed as an integral part of the Sustainability process.

This sustainability appraisal incorporates the requirements of strategic environmental assessment. Collectively the SEA considers the effects of the Local Plan on the environment, and the SA ensures that potential environmental effects are given full consideration alongside social and economic issues.

The SA provides a draft appraisal of the policies and proposals of the First Draft Local Plan (Part 1), together with the alternatives considered. It represents an interim stage following on from the Draft SA Scoping report (2016), which has been updated to form the Interim SA Scope. Both documents collectively form the Interim SA and accompany the First Draft Local Plan (Part 1) and made available for comment at the same time during the consultation period.

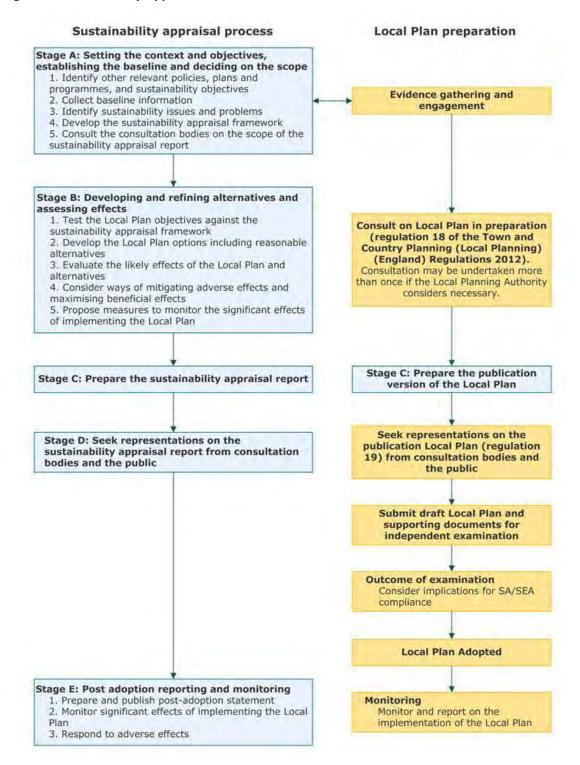
Further (ongoing and new) SA work is anticipated to be presented in a SA Report, alongside the next Pre-Submission publication where following representations a final SA Report will be submitted alongside the Draft Local Plan to the Secretary of State for independent examination by the Planning Inspectorate.

The appraisals presented within this SA reflect the preferred policy approach. They all form part of the evidence base that underpins the emerging plan. It includes the assessment of the cumulative, secondary and synergistic effects of the plan. The SA findings help 'document the story' behind the plans preparation and present a trail of options throughout the plan-making process, regardless of subsequent choices or plan progression.

# 2. Methodology

SA is carried out in a series of stages, which include setting the context and objectives for the SA, (the Scope), developing and assessing the effects of policy options and carrying out consultation on a SA report. The key stages of Local Plan preparation and their relationship with the sustainability appraisal process are shown below.

**Figure 1- Sustainability Appraisal Process** 



Source national Planning Practice Guidance <a href="https://www.gov.uk/guidance/strategic-environmental-assessment-and-sustainability-appraisal">https://www.gov.uk/guidance/strategic-environmental-assessment-and-sustainability-appraisal</a>

A Draft SA Scoping Report meeting the requirements of stage A was published in September 2016 and subject to consultation. The Draft SA Scoping Report established the existing sustainability context of the District with a view to understanding how sustainability issues and problems may change without a new Local Plan. Following consultation, the Draft Scoping Report was updated taking into account comments raised by consultees and additional information relevant to the baseline data and culminated in the production of the Interim Sustainability Scoping report containing the sustainability appraisal framework and the setting of the sustainability appraisal objectives. This framework provides a way in which sustainability effects can be described, analysed and compared, and forms the basis of the appraisal of the effects of the Local Plan.

Comments received on the Draft Sustainability Appraisal Scoping Report (2016), together with the Council's response to these comments is included in Appendix H of the Interim Consultation Statement.

Collectively the updated Interim SA Scoping report, which includes the full baseline data, review of relevant Plans, Programmes & Environmental Objectives and the SA Framework along with the appraisals and assessments in this document form the Interim Sustainability Appraisal Report. These represent stage A and B shown in figure 1: Sustainability Appraisal Process. Further (ongoing and new) SA work is anticipated in order to produce the final Sustainability Appraisal report incorporating stages C onwards in the process.

# 2.1. Developing and Refining Reasonable Alternatives

The SEA Directive requires the assessment of the likely significant effects of implementing the plan and all of its reasonable alternatives. Developing options and alternatives is an important part of both plan-making and the sustainability appraisal process. For the Local Plan, the reasonable alternatives are the different options put forward during the preparation of the plan and considered in the First Draft Local Plan (Part 1) Alternatives Considered Document,

The SA has been involved from an early stage in the development of the options to ensure that any significant including adverse effects of proposals and reasonable alternatives were identified as early as possible. Appraisals have been undertaken for all preferred policies, site proposals and the alternatives considered.

# 2.2. Assessing Significant Effects

The SEA Directive requires that any SA needs to consider the likely significant effects on the environment, including short, medium and long term effects as well as permanent and temporary effects, positive and negative effects and secondary, cumulative and synergistic effects<sup>4</sup>, i.e. It is only necessary to assess those effects that are likely to be significant, not all possible effects. In the report, the social, environmental and economic effects have been predicted and evaluated for their significance. Prediction of effects involves identifying what changes might occur to the sustainability baseline over time - these changes are then evaluated for their likely significance, in terms of their probability (i.e. certainty of prediction/impact of effect), duration, frequency and the geographical

<sup>&</sup>lt;sup>4</sup> Synergistic effects - Interact to produce a total effect greater than the sum of the individual - these terms are not mutually exclusive. Often the term cumulative effects is taken to include secondary and synergistic effects

area likely to be affected. Ultimately the significance of an effect is a matter of judgement, making best use of available evidence, and requires no more than a clear and reasonable justification. Where uncertainties exist or where it is considered that insufficient information exists to enable an accurate assessment to be made this has been noted.

The appraisals are undertaken using the sustainability appraisal framework presented in the updated Interim Scope and repeated in section 6 in this interim report. The effect of the option is assessed against each objective of the framework using the decision making criteria as a guide. The outcome of the appraisal is to identify whether the option will have a positive or negative effect on the objective and whether the effect is significant. This helps with comparison of alternative options and enables the Council to understand what are the most sustainable options that could be included in the Local Plan.

It is not the role of the SA to determine the options to be chosen but to inform with the identification of the appropriate options, by highlighting the sustainability implications of each. The determination of which policy approach to use is a matter of judgement with regard to the appropriate strategy.

The approach taken is by using symbols as a way of presenting information regarding the likely effects eg, beneficial, adverse, uncertain, not significant combined with commentary seeking to justify the symbol in relation to the baseline information relevant to the sustainability objective. This then aids in the identification of options around enhancement and mitigation.

The SA indicators are broad indicators of sustainability while many policies are focused around single issues, in some cases the indicator is not applicable and the assessment marked with an N/A.

Figure 2- Sustainability appraisal key

++	Likely strong positive effect
+	Likely positive effect
0	Neutral/no effect
~	Mixed effects
-	Likely adverse effect
	Likely strong adverse effect
?	Uncertain effect

Significance of the effect is determined with regard to the Environmental Assessment of Plans and Programmes Regulations 2004. In determining significance of the effect of an option regard is had to

- (a) the probability, duration, frequency and reversibility of the effects;
- (b) the cumulative nature of the effects;
- (c) the transboundary nature of the effects;

- (d) the risks to human health or the environment (for example, due to accidents);
- (e) the magnitude and spatial extent of the effects (geographical area and size of the population likely to be affected);
- (f) the value and vulnerability of the area likely to be affected due to—
  - (i) special natural characteristics or cultural heritage;
  - (ii) exceeded environmental quality standards or limit values; or
  - (iii) intensive land-use; and
- (g) the effects on areas or landscapes which have a recognised national, Community or international protection status.

# 2.3. Assessing Cumulative Effects

The assessment of effects of Local Plan Options includes potential secondary, cumulative and synergistic effects as required by the SEA Directive. Many sustainability problems result from the accumulation of multiple, small and often indirect effects, rather than a few large obvious ones and consideration of such effects is included in the discussion of significant effects in this report at chapter 10.

# 2.4. Consideration of Mitigation Measures

The SEA Directive requires consideration of measures envisaged to prevent, reduce and as fully as possible offset any significant adverse effects on the environment of implementing the plan or programme. These measures are referred to as mitigation measures, and can include recommendations for improving beneficial effects. The process of predicting the effects over the long, medium and short term help inform future monitoring and reporting and are considered within the appraisals and mitigation section.

At this stage the appraisals are draft (interim) appraisals of the policies and proposals of the First Draft Local Plan (Part 1) and the reasonable alternatives considered. The appraisals have been undertaken using the best available evidence and information at the time. As the Local Plan preparation progresses, options will be refined and new options may be considered. Additionally, further evidence will be collected and baseline data updated which will help improve and refine the appraisals.

The Council welcomes comments on these draft appraisals as part of the First Draft Local Plan (Part 1) consultation, held under regulation 18 of the Town and Country Planning (Local Planning) (England) Regulations 2012.

#### 2.5. SEA Requirements

Table 1 summarises the main stages of SEA process and the purpose of each. However, it is important to note that the applying the process a flexible approach is required, tailoring the process to the different types of plans and programmes it applies to.

# Table 1: Stages of the SEA Process.

SEA Stages and Tasks	Purpose	
	ctives, establishing the baseline and deciding on the scope	
Identifying other relevant plans, To establish how the plan or Programme is affected by		
programmes and Environmental	outside factors, to suggest ideas for how any constraints	
protection objectives	can be addressed, and to help to identify SEA objectives	
Collecting baseline information	To provide an evidence base for environmental problems,	
5	prediction of effects, and monitoring; to help in the	
	development of SEA objectives.	
Identifying environmental problems	To help focus the SEA and streamline the subsequent	
, <b>0</b>	stages, including baseline information analysis, setting of	
	the SEA objectives, prediction of effects and monitoring.	
Developing SEA objectives	To provide a means by which the environmental	
	performance of the plan or programme and alternatives	
	can be assessed.	
Consulting on the scope of SEA	To ensure that the SEA covers the likely significant	
	environmental effects of the plan or programme.	
Stage B: Developing and refining alternatives and assessing effects		
Testing the plan or programme	To identify potential synergies or inconsistencies between	
objectives against the SEA objectives	the objectives of the plan or programme and the SEA	
objectives against the SER objectives	objectives and help in developing alternatives.	
Developing strategic alternatives	To develop and refine strategic alternatives.	
To develop and refine strategic	To predict the significant environmental effects of the plan	
alternatives.	or programme and alternatives.	
Evaluating the effects of the plan or	To evaluate the predicted effects of the plan or	
programme, including alternatives	programme and its alternatives and assist in the	
programme, melading diternatives	refinement of the plan or programme.	
Mitigating adverse effects	To ensure that adverse effects are identified and potential	
white daverse effects	mitigation measures are considered.	
Proposing measures to monitor the	To detail the means by which the environmental	
environmental effects of plan or	performance of the plan or programme can be assessed.	
programme implementation	performance of the plan of programme can be assessed.	
Stage C: Preparing the Environmental	Renort	
Preparing the Environmental Report	To present the predicted environmental effects of the plan	
repairing the Environmental Report	or programme, including alternatives, in a form suitable	
	for public consultation and use by decision-makers.	
Stage D: Consulting on the draft plan	or programme and the Environmental Report	
Consulting the public and	To give the public and the Consultation Bodies an	
Consultation Bodies on the draft	opportunity to express their opinions on the findings of	
plan or programme and the	the Environmental Report and to use it as a reference	
Environmental Report	point in commenting on the plan or programme.	
Environmental Report	To gather more information through the opinions and	
	concerns of the public.	
Assessing significant changes	To ensure that the environmental implications of any	
A SSC SSILING SIGNIFICATION CHAIRES	significant changes to the draft plan or programme at this	
	stage are assessed and taken into account.	
Making decisions and providing	To provide information on how the Environmental Report	
information	and consultees' opinions were taken into account in	
imormation	deciding the final form of the plan or programme to be	
	adopted.	
Stage E. Monitoring the significant		
Stage E: Monitoring the significant effects of implementing the plan or programme on the		
environment		

Developing aims and methods for	To track the environmental effects of the plan or		
monitoring	programme to show whether they are as predicted; to		
	help identify adverse effects.		
Responding to adverse effects	To prepare for appropriate responses where adverse		
	effects are identified.		

Source: Practical Guide to the SEA Directive Fig 5 Office of the Deputy Prime Minister 2005.

SA and SEA are required by separate legislation; however, as there are many cross-overs between the two processes, it is common that they are undertaken together. This approach has been taken for the North Norfolk Local Plan and reference to the SA incorporates the SEA requirements.

Table 2: Checklist to show how the requirements on the SEA Directive have been met

Preparation of an environmental report in which the likely significant effects on the environment of implementing the plan or programme, and reasonable alternatives taking into account the objectives and geographical scope of the plan or programme, are identified, described and evaluated.

objectives and geographical scope of the plan or programme, are identified, described and evaluated.		
The SEA Directive's Requirements	Where addressed	
a) An outline of the contents, main objectives of the plan or programme, and relationship with other relevant plans and programmes;	Details found within Chapter 6 and within Appendix A of the Interim Sustainability Appraisal Scoping Report (2019) and within Chapter 3 of the Interim Sustainability Appraisal (2019).	
b) The relevant aspects of the current state of the environment and the likely evolution thereof without implementation of the plan or programme;	An overview of the baseline data can be found in Chapter 6 of the Interim Sustainability Appraisal Scoping Report (2019)	
c) The environmental characteristics of areas likely to be significantly affected;	An overview of the baseline data can be found in Chapter 6 of the Interim Sustainability Appraisal Scoping Report (2019) and within Chapter 4 of the Interim Sustainability Appraisal (2019).	
d) Any existing environmental problems which are relevant to the plan programme including, in particular, those relating to any areas of a particular environmental importance, such as areas designated pursuant to Directives 79/409/EEC and 92/43/EEC;	An overview of the baseline data including sustainability issues and problems can be found in Chapter 6 of the Interim Sustainability Appraisal Scoping Report (2019) and within Chapters 4 and 5 of the Interim Sustainability Appraisal (2019).	
e) The environmental protection objectives, established at international, Community or national level, which are relevant to the plan or programme and the way those objectives and any environmental considerations have been taken into account during its preparation;	Details found within Chapter 6 and within Appendix A of the Interim Sustainability Appraisal Scoping Report (2019) and within Chapter 3 of the Interim Sustainability Appraisal (2019).	
f) The likely significant effects on the environment, including on issues such as biodiversity, population, human health, fauna, flora, soil, water, air, climatic factors, material assets, the cultural heritage including architectural and	An overview of the baseline data can be found in Chapter 6 of the Interim Sustainability Appraisal Scoping Report (2019) and within	

archaeological heritage, landscape and the interrelationship	Chapters 4, 7, 9 and 10 and
between the above factors. (Footnote: These effects should	Appendices B and C of the Interim
include secondary, cumulative, synergistic, short, medium	Sustainability Appraisal (2019).
	Sustainability Applaisal (2013).
and long-term permanent and temporary, positive and	
negative effects);	
g) The measures envisaged to prevent, reduce and as fully as	Details found within Chapters 10
possible offset any significant adverse effects on the	and 11 and Appendix B of the
environment of implementing the plan or programme;	Interim Sustainability Appraisal.
h) An outline of the reasons for selecting the alternatives	Details found within Chapter 8 of
dealt with, and a description of how the assessment was	the Interim Sustainability Appraisal
	, , ,
undertaken including any difficulties (such as technical	(2019).
deficiencies or lack of know-how) encountered in compiling	
the required information;	
i) a description of measures envisaged concerning	Details found within Chapter 12 of
monitoring in accordance with Article 10;	the Interim Sustainability Appraisal
	(2019).
:\	` '
j) a non-technical summary of the information provided	Found within the Interim
under the above headings.	Sustainability Appraisal (2019).

Source: Practical Guide to the SEA Directive Fig 1 Office of the Deputy Prime Minister 2005.

# 2.6. Next Steps

This document takes the form of an Interim Sustainability Appraisal Report of the First Draft Local Plan (Part 1) and therefore is an interim document that provides initial assessment and conclusions on the significant effects of the First Draft Local Plan (Part 1) considered as a whole. The appraisal will be updated and refined alongside the preparation of the final publication draft of the Local Plan in order to accord with Stage C identified in the process flow chart in Figure 1.

# 3. Review of Relevant Plans, Programmes and Environmental Objectives

A review of Relevant Plans, Programmes and Environmental Objectives provides context and the starting point for preparing a Sustainability Appraisal. A key consideration when seeking to establish the appropriate scope of an SA, involves reviewing the sustainability context in which the Local Plan is being prepared. This is also required by the SEA (see requirements a) and e) within Table 2). This context is set out within other relevant international, national, regional, county and local level strategies, plans and programmes and sustainability objectives which may contain objectives and policy requirements that need to be addressed by the Local Plan. Such a review was carried out at the Draft SA Scoping Report stage and has since been reviewed and updated to include more recent and relevant publications where required and republished as an Interim Scoping Report to accompany this interim Sustainability Assessment report

A list of the documents reviewed is listed below. A brief summary, the main relevant key objectives, key topic area/s and key implications for the Local Plan to consider is outlined in Appendix A of the Interim Sustainability Appraisal Scoping Report (2019).

# 3.1. Relevant Policies, Plans and Programmes and Sustainability Objectives:

## **Applicable to all Topics:**

- National Planning Policy Framework (NPPF) (2012, 2019)
- Planning Practice Guidance (2014 and updated as needed)
- Norfolk Strategic Planning Framework (2018)
- NNDC Corporate Plan
- NNDC Annual Action Plan

#### Land, Soil & Water Resources

- Directive 2001/42/EC Strategic Environmental Assessment (SEA) (2001)
- The United Nations Conference on Environment and Development (UNCED) (Rio Earth
- Summit) (1992)
- 2008/98/EC EU Framework Directive on Waste (2008)
- Water Framework Directive 2000/60/EC (2002)
- Safeguarding our Soils A Strategy for England
- Waste Management Plan for England (2013)
- National Planning Policy for Waste (2014)
- Securing the Future Delivering UK Sustainable Development Strategy (2005)
- Water Resources Management Plan (2015)
- Water Stressed Areas- Final Classification (2013)
- Norfolk Minerals and Waste Development Framework Core Strategy and Minerals and Waste Development Management Policies Development Plan Document 2010-2026 (2011)
- Minerals Site Specific Allocations Development Plan Document (DPD) (2013)
- Waste Site Specific Allocations Development Plan Document (DPD) (2013)

#### Climate Change, Energy, Air Quality and Pollution

- Directive 2001/42/EC Strategic Environmental Assessment (SEA) (2001)
- Water Framework Directive 2000/60/EC (2002)
- Flood Directive 2007/60/EC (2007)
- Kyoto Protocol to the UN Convention on Climate Change (1992)
- Renewable Directive EU Directive 2009/28/EC (2009)
- Directive 2008/50/EC on ambient air quality and cleaner air for Europe (2008)
- EU Bathing Water Directive 2006/7/EC (2006)
- Securing the Future Delivering UK Sustainable Development Strategy (2005)
- Climate Change Act (2008)
- UK Renewable Energy Roadmap: 2011 (2011)
- Air Quality Strategy for England, Wales, Scotland and Northern Ireland (2007)
- The Air Quality Standards Regulations 2010
- Energy Act 2011 (2011)
- Water Framework Directive 2000/60/EC (2002)
- Safeguarding our Soils A Strategy for England (2011)
- Flood Risk Regulations 2009 (2009)
- Flood and Water Management Act 2010 (2010)
- Future water: The government's water strategy for England (2011)
- Environment Act 1995 (1995)
- Environmental Protection Act 1990 (1990)
- Meeting the energy challenge: a White Paper on energy (2007)
- The Road to Zero (2018)
- Automated and Electric Vehicles Act (2018)
- The Clean Growth Strategy (2017)
- Clean Air Strategy 2019 (2019)
- North Norfolk Abstraction Licensing Strategy (2013)
- Broadland Abstraction Licensing Strategy (2013)
- Wild Anglia Manifesto (201?)
- Catchment flood Management Plan (2009)
- A Green Future: Our 25 Year Plan to Improve the Environment (2018)
- Norfolk Strategic Planning Framework (2018)
- Broadland Rivers Catchment Flood Management Plan (2009)
- Tomorrow's Norfolk, Today's Challenge. A Climate Change Strategy for Norfolk (n.d.)
- Norfolk Local Flood Risk Management Strategy- Post Consultation Final Draft v.13.1 (2015)
- SMP 5 Hunstanton to Kelling Hard Shoreline Management Plan (2010)
- SMP 6 Kelling Hard to Lowestoft Shoreline Management Plan (2012)
- North Norfolk District Council Contaminated Land Strategy (2015)
- North Norfolk Landscape Sensitivity Assessment
- Strategic Flood Risk Assessment (2008 and 2017)

#### Biodiversity, Fauna, Flora & Geodiversity

- Directive 2001/42/EC Strategic Environmental Assessment (SEA) (2001)
- The Convention on Biological Diversity (1992)
- Convention on the Conservation of European Wildlife and Natural Habitats (Bern Convention)
- (1979)
- EU Biodiversity Strategy (various)
- Convention on Wetlands of International Importance especially as Waterfowl Habitat (The
- Ramsar Convention) (1971)

- Directive 2009/147/EC on the conservation of wild birds (2009)
- 'The Habitats Directive' EC Council Directive 92/43/EEC, on the Conservation of Natural
- Habitats and of Wild Fauna and Flora (1992)
- The Convention on the Conservation of Migratory Species of Wild Animals (Bonn Convention)
- (1979)
- Securing the Future Delivering UK Sustainable Development Strategy (2005)
- The Natural Choice: Securing the Value of Nature (2011)
- Biodiversity 2020: A strategy for England's wildlife and ecosystem services (2011)
- Wildlife and Countryside Act (1981) (As Amended)
- The Countryside and Rights of Way Act 2000 (2000)
- Natural Environment and Rural Communities Act (2006)
- The Conservation of Habitats and Species Regulations (2010) (As Amended)
- The 'UK Post-2010 Biodiversity Framework' (2012)
- Working with the Grain of Nature A Biodiversity Strategy for England (2011)
- Conserving Biodiversity- A UK Approach (2011)
- 50 Year Vision for Wetlands (2008)
- UKGAP Action Plan (being prepared)
- ODPM Circular 06/2005 Biodiversity and geological conservation statutory obligations and their impact within the planning system (2005)
- Statutory Instrument 2017 No. 1012 Wildlife Countryside The Conservation of Habitats and Species Regulations (2017)
- National Pollinator Strategy: for Bees and other Pollinators in England (2014) Realising the
- Benefits of Trees, Woods and Forests in the East of England (2011)
- Wild Anglia Manifesto (N.d)
- Norfolk Strategic Planning Framework (2018)
- Habitat and Species Action Plans (N.d)
- Norfolk's Earth Heritage & Norfolk Geodiversity Action Plan (GAP) (being prepared)
- Making Space for Wildlife and People. Creating an Ecological Network for Norfolk (2005)
- Biodiversity Supplementary Planning Guidance for Norfolk (2004)
- Norfolk's Rights of Way Improvement Plan 2007 2017 Strategic Review (200?)
- England Coastal Path in the East of England (2014, updated 2016)

# Landscape, Townscape & The Historic Environment

- Directive 2001/42/EC Strategic Environmental Assessment (SEA) (2001)
- European Spatial Development Perspective European Commission (1999)
- European Landscape Convention (2000)
- World Heritage Convention (1972)
- European Convention on the Protection of the Archaeological Heritage (The Valletta
- Convention) (2011)
- Convention for the Protection of the Architectural Heritage of Europe (1987)
- The Natural Choice: Securing the Value of Nature (2011)
- UK Marine Policy Statement (2011)
- Planning (Listed Buildings and Conservation Areas) Act 1990
- Ancient Monuments and Archaeological Areas Act 1979
- Government Forestry Policy Statement (2013)
- The Environmental Assessment of Plans and Programmes Regulations 2004
- Securing the Future Delivering UK Sustainable Development Strategy (2005)
- East of England Marine Plans (2014)

- Realising the Benefits of Trees, Woods and Forests in the East of England (2011)
- Norfolk Strategic Planning Framework (2018)
- AONB Management Plan Strategy 2014-19 & Action Plan 2014-19
- North Norfolk Landscape Character Assessment (Draft Supplementary Planning Document) (2018)
- North Norfolk Landscape Sensitivity Assessment with particular reference to renewable
- energy and low carbon development (Draft Supplementary Planning Document) (2018)
- North Norfolk Conservation Area Appraisals (various)
- Site Improvement Plans (SIPs): East of England (various)
- National Character Areas (various)

## **Healthy & Inclusive Communities**

- Directive 2001/42/EC Strategic Environmental Assessment (SEA) (2001)
- Public Health Guidance 8- Promoting and creating built or natural environments that
- encourage and support physical activity (2008)
- Marmot Review 'Fair Society, Healthy Lives' (2010)
- Healthy Lives, Healthy People: Our Strategy for Public Health in England (2010)
- Healthy Lives, Healthy People: A Call to Action on Obesity in England (2011)
- The Mental Health Strategy for England (2011)
- Towards an Active Nation Strategy 2016-2021
- Lifetime Neighbourhoods (2011)
- Creating the Conditions for Integration (2012)
- Secured by Design (various)
- Physical Activity Needs Assessment (2017)
- Norfolk Strategic Planning Framework (2018)
- Norfolk Rural Development Strategy 2013-2020
- Strategic Housing Market Assessment (2017)
- Health and Wellbeing Strategy 2014-2017
- Tackling Obesity A Health Needs Assessment for Norfolk (2015)
- Police and Crime Plan for Norfolk 2014-2016 (2015 (refresh))
- North Norfolk District Indoor Leisure Facilities (2015)
- Norfolk's Rights of Way Improvement Plan 2007 2017 Strategic Review (200?)
- England Coastal Path in the East of England (2014, updated 2016)

#### Housing

- Directive 2001/42/EC Strategic Environmental Assessment (SEA) (2001)
- Laying The Foundations: A Housing Strategy for England (2011)
- Planning Policy for Traveller Sites (2015)
- Housing and Planning Bill (2015-16)
- Norfolk Strategic Planning Framework (2018)
- Norfolk Rural Development Strategy (2013)
- Strategic Housing Market Assessment (2017)
- Affordable Housing
- Homelessness Strategy (2015)
- Housing Allocation Scheme (Your Choice Your Home)
- Housing Strategy 2012-2015 (2012)
- Norfolk Caravan and Houseboats Needs Assessment (2017)

#### **Economic Activity & Education**

- Directive 2001/42/EC Strategic Environmental Assessment (SEA) (2001)
- Plan for Growth (2011)
- Policy Statement- Planning for Schools (2011)
- Local Growth: Realising Every Place's Potential (2010)
- Government Tourism Policy (2011)
- A Strategy for Sustainable Growth (2010)
- Building our Industrial Strategy Green Paper (2017)
- Industrial Strategy: building a Britain fit for the future: White Paper (2017)
- New Anglia Strategic Economic Plan
- Norfolk Strategic Planning Framework (2018)
- Business Growth and Investment Opportunities Study (2015)
- North Norfolk Retail and Main Town Centre Uses Study (2017)

#### Infrastructure & Accessibility

- Directive 2001/42/EC Strategic Environmental Assessment (SEA) (2001)
- The United Nations Conference on Environment and Development (UNCED) (Rio Earth
- Summit) (1992)
- Directive on the Promotion of Biofuels and other Renewable Fuels for Transport 2003/30/EC
- (2003)
- Securing the Future delivering UK Sustainable Development Strategy (2005)
- Creating growth, cutting carbon: making sustainable local transport happen (2011)
- The Future of Transport: A Network for 2030 (2004)
- Delivering a Sustainable Railway (2007)
- Towards a Sustainable Transport System (2007) & Delivering a Sustainable Transport
- System (2008)
- Delivering Sustainable Low Carbon travel: An Essential Guide for Local Authorities (2009)
- Manual for Streets (2007)
- Manual for Streets 2. Wider Application of the Principles (2010)
- Making the Connection: the Plug-in Vehicle Infrastructure Strategy (2011)
- Transport Investment Strategy; Moving Britain Forward (2017)
- Broadband Delivery UK, 2013 (latest update 2015)
- Future Telecoms Infrastructure Review, 2018
- UK Digital Strategy
- New Anglia Strategic Economic Plan
- Norfolk Strategic Planning Framework (2018)
- Norfolk Rural Development Strategy 2013-2020 (2013)
- Connecting Norfolk Implementation Plan for 2015-2021 (2015) & Connecting Norfolk Norfolk's
- Transport Plan for 2026 (2011)
- Norfolk Infrastructure Plan (2015)
- Parking Standards for Norfolk (2007)
- North Norfolk District Indoor Leisure Facilities (2015)

# 4. Baseline Information

# 4.1. Existing and Predicted Baseline

Baseline information helps to provide an understanding of the existing and predicted economic, social and environmental baseline. It also helps to identify any particular sustainability issues, emerging trends and problems. The collation of social, environmental and economic information acts as a starting point from which to predict and monitor any effects that a policy or proposal may have. The SEA requires consideration of baseline information (see requirements b, c and d) within Table 2.

A precis of the baseline Information is detailed below. The full review of baseline information is contained in the Interim SA Scope.

#### 4.2. Overview: Portrait of North Norfolk

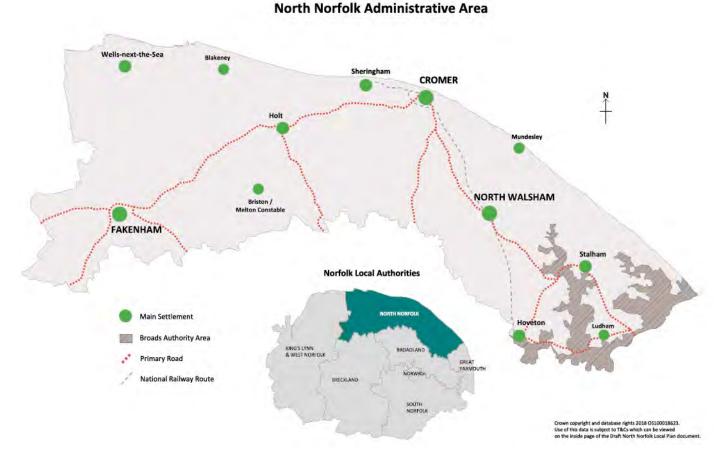
North Norfolk is a large rural area covering some 96,606 hectares (373 square miles) (excluding the Broads Authority area) and is situated on the northern periphery of Norfolk. In 2011, the District had a resident population of 101,499 (ONS, 2012a). The District is distinguished by over 40 miles (64 kilometres) of North Sea coastline lying to the north and east, a rich heritage and a high quality and varied natural environment.

Much of North Norfolk is rural and agriculture represents the dominant land-use. The District has a generally dispersed settlement pattern of villages and hamlets and no main urban centre. The majority of the population live in the eight market and resort towns of Cromer, Fakenham, Holt, North Walsham, Sheringham, Stalham and Wells-next-the-Sea and Hoveton which provide local services and facilities.

The District has an increasingly ageing population and low numbers of younger people. The Draft SA Scoping Report: Consultation Version (2016) reported that 55% of the District's population was aged between 16 and 64, compared to 62% across the East of England and 64% across Great Britain (North Norfolk District Council (n.d.) and ONS (n.d.) cited in ORS, 2016a, p.18). Recent population projections continue to indicate that this trend is expected to continue. Population changes result primarily from migration as opposed to natural changes (births and deaths); it is recognised that North Norfolk is attractive as a place to retire and there are difficulties in attracting and retaining younger people to the District, particularly as there are no universities and the economy has limited graduate or vocational opportunities.

With regard to health, deprivation and inequality, life expectancies within the District are higher than both the Norfolk and England averages (ONS, 2014b). The proportion of people in the District living in the very highest levels of deprivation is lower than the England average, although the District is ranked high for some deprivation indicators, including the physical and financial accessibility of housing and local services (DCLG, 2015a).

North Norfolk has a high proportion of detached dwellings (44%, (ONS, 2014c)) and a high proportion of second and holiday homes (13.5% recorded as being either second homes, holiday lets or vacant (ONS, 2012f)).



Map 1- North Norfolk Administrative Area and Norfolk Local Authorities

Tourism makes a vital contribution to the economy of the District, with both the natural and the historic environment representing a strong draw for tourists. Much of North Norfolk's natural environment is protected by internationally, nationally or locally recognised designations for its features, flora, fauna or geodiversity, including the nationally recognised areas of the Norfolk Coast Area of Outstanding Natural Beauty and The Broads. Whilst a global phenomenon, it is recognised that the low-lying District is particularly susceptible to the challenge of climate change, coastal erosion and flood risk. North Norfolk is also a District immensely rich in architectural heritage with 81 conservation areas, over 2,200 listed buildings, 100 Scheduled Monuments and a rich array of other designated and non-designated assets.

North Norfolk's economy is dominated by its rural nature. The District has a higher proportion of self-employment than the than regional and national averages and a higher proportion of part-time employee jobs than both the East of England and Great Britain. In 2017, Wholesale and Retail Trade; Repair Of Motor Vehicles and Motorcycles, Accommodation and Food Service Activities, Human Health and Social Work Activities and Manufacturing accounted for 59.5% of all employee jobs in North Norfolk (ONS, 201?b<sup>5</sup>).

<sup>&</sup>lt;sup>5</sup> Year of publication for not known.

The main local important transport routes are the A148 and A149 east-west and to the south from Cromer, and the A140, A1065 and A1067 to the south. The major rail links are Norwich/Cambridge and Norwich/Ipswich, with Norwich/Sheringham also locally important (ORS, 2016a, p.19).

## 4.3. Land, Soil and Water Resources

### 4.3.1. Agricultural Land

Most of North Norfolk is in agricultural use which is considered an important resource. North Norfolk contains a significant amount of agricultural land graded as 1, 2 and 3a; the best and most versatile agricultural land. The need to identify land for development and the limited amount of Previously Developed Land (PDL) within the District means that there is pressure for the development of agricultural land; in 2017/18, only 81 (20%) of new dwellings built were on PDL (NNDC, 2018, p.15). The amount of suitable and available PDL within the District is limited, meaning that, historically, the release of greenfield land has been necessary; this is likely to remain the case for the next plan period.

#### 4.3.2. Efficient use of Land

The efficient use of land is about making the best use of this limited resource, including by maximising the amount of development provided on a site (providing it is compatible with the character of the local area). A key measure of efficient land use is development density. In the period 2015/2016, only 33% of housing developments in Principle and Secondary settlements and 23.6% in service villages, coastal villages and elsewhere achieved densities required by the Core Strategy (NNDC, 2016d, p.4). Since the publication of the Draft Sustainability Appraisal Scoping Report: Consultation Version, new data collected indicates that in the periods 2016/2017 and 2017/18, 25% and 41% respectively of housing developments in Principle and Secondary settlements and 16% and 23% respectively in service villages, coastal villages and elsewhere have achieved required densities (NNDC, 2018, p. 5).

### 4.3.3. Waste

In terms of waste, in total, 45,470.29 of total municipal waste tonnage was collected in North Norfolk in 2015. Of this, 41.6% was recycled, composted and re-used. When household waste only is taken into consideration, 43.34% is recycled, composed and re-used (Norfolk County Council, 2016). In 2016/17, 42,625 tonnes of household waste was collected of which 41.87% was recycled/composted/ re-used. In 2017/18, 41,682 tonnes of household waste was collected of which 41.64% was recycled/ composted/ re-used (DEFRA, 2018).

#### 4.3.4. Water

With the exception of a small area to the District's south-east which is served by the Broads water resources, North Norfolk's water resources are entirely dependent on the North Norfolk Coast Cromer Ridge chalk aquifer.

With average annual rainfall of approximately 71% of the long-term average for England, the Anglian region is the driest in the UK. The region also contains a significant number of internationally important wetland sites and other water dependant habitats. In recognition of the large number of

customers and the vulnerability of the natural resources, the Anglian region is designated as an area of serious water stress in the Anglian Water Resources Management Plan, 2015 (Anglian Water, 2015, p.26).

Over the 25-year period between 2015 and 2040, in their Anglian Water Resources Management Plan, 2015, Anglian Water predicted that their supply-demand balance will be adversely affected by a combination of growth, climate change and the reductions in deployable output and that abstraction levels will need to restore abstraction to sustainable levels (Anglian Water, 2015, p.2). According to the Anglian Water Resources Management Plan, 2015, in 2012/13, the vast majority of available water supplies came from groundwater (53%) and reservoirs (40%) (Anglian Water, 2015, p.35). Approximately 30% of delivered supplies were to non-household customers (Anglian Water, 2015, p.41). Non-household demands in the Norfolk Rural, North Norfolk Coast and Hunstanton resource zones are dominated by wholesale, retail trade, food, accommodation and other services (Anglian Water, 2015, p.42).

Since the publication of the Draft Sustainability Appraisal Scoping Report: Consultation Version, Anglian Water have published a draft Water Resources Management Plan 2019. The plan states that the supply-demand balance is under significant pressure from population growth, climate change, sustainability reductions and the need to increase resilience to severe drought. Within the region the total impact to the supply-demand balance is 290 Ml/d by 2045. This is equivalent to more than 1/4 of the average daily distribution input in 2017/18. As a result in a baseline supply-demand balance from a total regional surplus of 144 Ml/d in 2020, to a total regional deficit of -32 Ml/d by 2025 and 146 Ml/d by 2045 (Anglian Water, 2019, p.5). Water source abstraction is from a combination of groundwater and surface water surfaces and is split 50:50, between ground water and surface water sources, where storage and catchment reservoirs are outside Norfolk. Overall, total demand (household and non-household) is projected to increase by 109 Ml/d from 1,131 Ml/d to 1,240 Ml/d between the base year (2017-18) and 2045. Non-household demand is projected to decrease slightly over the same period, from 275 Ml/d to 273 Ml/d. (Anglian Water, 2019, p.27).

In addition to considering capacity to provide water, it is important to also consider sewage networks, water recycling centres and receiving water courses. There are known network capacity issues in some North Norfolk catchments such as Horning and Fakenham.

## 4.4. Climate Change, Energy, Air Quality and Pollution

## 4.4.1. Climate Change

Climate change is one of the greatest global environmental threats. The full impacts of climate change are largely unknown. Since the publication of the Draft SA Scoping Report: Consultation Version (2016), UKCP18 National Climate Projections have reported that there is a greater chance of warmer, wetter winters and hotter, drier summers. In terms of future UK temperatures, all areas of the UK are projected to experience warming, with warming being greater in the summer than the winter. Future rise depends on the amount of greenhouse gases the world emits. In terms of future UK precipitation, winter precipitation is expected to increase significantly and summer rainfall is expected to decrease significantly. Sea-level rise will occur for all emission scenarios and at all locations around the UK, with the increase generally being greater in the south than in the north (Department for Environment, Food & Rural Affairs, Department for Business, Energy & Industrial Strategy, Met Office Hadley Centre and the Environment Agency, 2018 p. 3, 4, 7, 10 and 11).

Much of North Norfolk (particularly the coastline and inland areas to the east of the District) is lowlying and contains many internationally and nationally recognised habitats, making it particularly vulnerable to climate change, flooding and coastal erosion. Flooding can occur as a result of high river flows and high sea levels and the risk of flooding will increase with sea level rises, more intense rainfall and other changes predicted as a consequence of climate change. The impact of flooding can be widespread, affecting both communities, wildlife and biodiversity within the Norfolk Broads, where the fresh water habitats can be affected by saline intrusion. In the Norfolk Broads Flood alleviation and management are part of the issues addressed by the Broads Authority where it is recognised that there is a need for constant flood management, including the recognition that flood defences need to be maintained as part of a holistic view.

A new Level 1 Strategic Flood Risk Assessment was produced in 2017 and appraised flood risk from tidal, fluvial, surface water, and groundwater sources, taking into account updated coastal modelling including the 2017 Anglian Coast modelling outputs, sea defences fluvial hydraulic modelling historical events and incorporated climate change allowances as agreed with the Environment Agency. The study identifies that flooding in North Norfolk is predominantly a combination of fluvial and tidal flooding particularly in the Broads river system that lies to the east and south of the District. Significant rivers and their tributaries within the District that contribute towards flood risk include (but are not limited to) the: River Wensum, River Bure, River Stiffkey, River Glaven, the River Ant and River Thurne. Tidal flooding, however, remains the most significant hazard in the District. Many of the fluvial watercourses have quite narrow and confined floodplains in North Norfolk District. As such, the impacts of climate change are not shown to increase flood extents significantly along fluvial watercourses. Whilst flood extents may not increase significantly, climate change has the potential to increase flood levels, depths, velocities and hazard to people.

With over 40 miles (64km) of North Sea coastline, coastal change will continue to play a significant role in defining the District's character. Further coastal change is predicted to occur during the next Local Plan period with climate change and its effect on sea levels and storminess playing a significant part in shaping the future of the District.

## 4.4.2. Energy

Carbon dioxide (CO2) is recognised as the main greenhouse gas, accounting for about 82% of the UK greenhouse gas emissions in 2014 (DECC, 2016, p.4). Energy consumption and the subsequent release of greenhouse gases is one of the main causes of climate change. In 2014, the District's CO2 emissions stood at 732 kt, of which 16%, 14% and 16% originated from three sectors; industry and commercial electricity, domestic electricity and road transport (minor roads) respectively (Defra & DECC via naei.defra.gov.uk, 2016). Figure 3 shows North Norfolk's total CO2 emissions since 2008, split by sector.

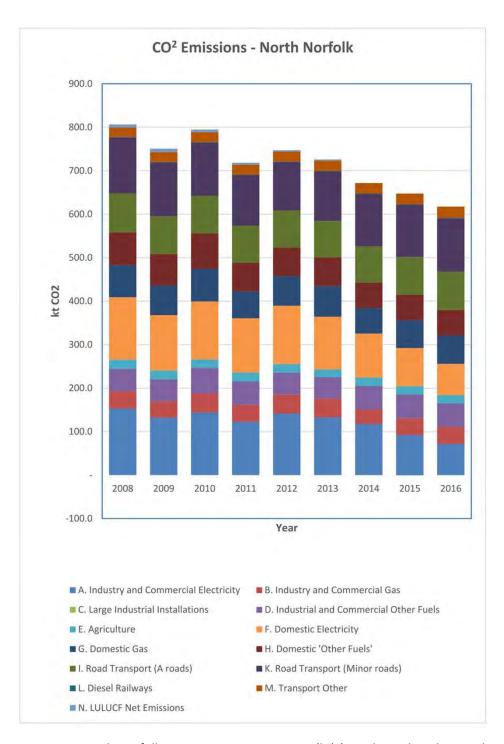


Figure 3- North Norfolk CO2 emissions estimates (kt) (Graph produced using data from Department for Business, Energy & Industrial Strategy, 2018)

At the time of the Draft SA Scoping Report: Consultation Version (2016), whilst the District had one of the lowest overall emission amounts in the County for 2014, the per capita emissions for some categories were particularly high; per capita domestic CO2 emissions were amongst the highest in Great Britain (>2.350), as were per capita Land Use, Land Use Change and Forestry CO2 emissions (>0.119) and per capita transport CO2 emissions sit within the second highest category (2.187-2.924) (DECC, 2015, p. 32, 34 & 35). Taken together, Map 9 showed the per capita CO2 amounts per capita in 2013, which puts Norfolk per capita emissions within the highest 40% of all Local Authorities in Great Britain. Since the publication of the Draft Sustainability Appraisal Scoping Report: Consultation Version, the Local Authority Carbon Dioxide Emissions Estimates 2016 have been released. The data

indicates that in North Norfolk the CO2 emissions per capita are 5.9-7 tonnes (see Map 10), Domestic emissions of CO2 per capita >1.8 (one of the highest in the country), Industry and commercial emissions CO2 per capita 1.8-2.4 tonnes, Transport emissions CO2 per capita, 2.2-2.9 tonnes; and for Land Use, Land Use and Forestry emissions CO2 per capita, -0.02 to -0.002 tonnes per capita. (BEIS 2018, P.29-33).

## 4.4.3. Air Quality

Due to its location and rural nature, industry in the District is generally small scale. The main population within North Norfolk is located around the market towns of Wells-Next-The-Sea, Fakenham, Holt, Sheringham, Cromer, North Walsham, and Stalham. The population varies significantly between the summer and winter due to varying levels of tourism; a sector which makes a vital contribution to the economy of the District. North Norfolk does not suffer from significant air quality impacts; previous NO2 monitoring undertaken between 1997 and 2013 in local urban towns successfully demonstrated that Nitrogen dioxide levels were well below the national objective. Particulate matter (PM) was not previously deemed to be a problem due to the absence of locations that meet the emission scenarios publicised in technical guidance. Data collected from the latest period April 2016 until Dec 2016 continues to indicate that levels of Nitrogen Dioxide have been consistent with those areas that were previously monitored before 2011/12. Annual average concentrations of Nitrogen Dioxide in the latest period did not exceed the national objective. The only exception to this was a single peak in September at one site in Hoveton, however, this was only a single month and the concentration gradually declined into the winter period. Air quality levels are kept under review. (North Norfolk District Council, 2017a, p.i).

#### 4.4.4. Pollution

Water: The Water Framework Directive (WFD) requires that all surface and ground water bodies are restored to good ecological/chemical status through a phased programme to 2027. River Basin Management Plans have been prepared by DEFRA and the EA to help achieve targets set. At the time of the Draft SA Scoping Report: Consultation Version (2016), within the North Norfolk Rivers Catchment, the majority of rivers are currently rated 'moderate' for ecological status or potential and 'good' for chemical status (for surface waters). In the majority of cases, the reason for not achieving good status was identified as being due to agriculture and rural land management (Environment Agency, 2016b). By 2019 5 of 6 water bodies were rated as moderate for ecological status or potential and all 6 were rated good for chemical status (Environment Agency, 2016b and 2019).

The majority of North Norfolk is within an area designated as being at risk from agricultural nitrate pollution (known as Nitrate Vulnerable Zones (NVZ)) (Environment Agency, 2016c). NVZs are areas of land draining into ground or surface waters that are currently high in nitrate (or may become so). There are also a number of Ground Water Protection Zones, defined to protect groundwater sources such as wells, boreholes and springs used for public drinking water supply (as detailed in the 2017 SFRA). The River Bure and Wensum catchments are covered by Surface Water Safeguard Zones. There is currently one Groundwater Safeguard Zone for the Anglian Water public water supply abstraction at Glandford (further safeguard zones may be delineated in the future). These non-statutory zones are a joint initiative between the water companies and the Environment Agency to address pollution issues. Within their Water Resources Management Plan, 2015, Anglian Water expects water quality deterioration due to diffuse source contamination from agriculture to continue to be an issue going forward. They expect that Nitrate concentrations will continue to rise in many parts of our groundwater system and are unlikely to decline anytime in the next 20 to 50 years (Anglian Water, 2015, p.59).

**Noise:** Problems associated with noise tend to arise in residential areas. In 2015, the Council received 274 noise complaints, with the most common complaint relating to barking dogs (Environmental Protection, 2016). In 2018, the Council received 284 noise complaints; barking dogs remained the most common complaint, followed by music (Environmental Protection, 2019).

**Light pollution:** North Norfolk is an area where night skies are still relatively dark. Maps on the Campaign to Protection Rural England's (CPRE) websitehttp://nightblight.cpre.org.uk/show England's light pollution and dark skies down to local level, allowing a view of those areas within the District where light pollution is the greatest and in contrast, those locations with darker skies.

In terms of complaints, in 2015, the Council received 13 complaints relating to light pollution (Environmental Protection, 2016). In 2018, 18 light pollution complaints were received (Environmental Protection, 2019).

**Odour:** As with noise, problems associated with odour tend to arise in residential areas. In 2015, the Council received 74 odour complaints, with the most common complaint relating to bonfire smoke (Environmental Protection, 2016). Whilst potentially not directly comparable, in 2018, the Council received 166 complaints either directly or indirectly related to odour; 45 of these complaints related to bonfires and 48 related to accumulation or deposit (Environmental Protection, 2019).

**Tranquillity:** Maps on the CPRE website show data on tranquillity <a href="http://www.cpre.org.uk/resources?q=tranquillity+map&filter\_order=date&filter\_order\_Dir=desc&two5B%5D=3483">http://www.cpre.org.uk/resources?q=tranquillity+map&filter\_order=date&filter\_order\_Dir=desc&two5B%5D=3483</a>, with those red areas having the lowest tranquillity scores and green areas the highest. Expectedly, within North Norfolk, it is the main settlements where tranquillity scores the lowest.

As of May 2016, the District had 2,058 potentially contaminated sites across the District, including 60 historic and current waste landfill sites. The presence of contaminants can be a constraint too, in particular, the sustainable re-use of brownfield land.

## 4.5. Biodiversity, Fauna, Flora & Geodiversity

North Norfolk contains many important and protected sites and priority habitats and species. The 'North Norfolk District State of the Environment Report, 2015 Update' (Oddy, 2015), provides baseline data using Norfolk Biodiversity Information Service (NBIS) data and information from the Joint Nature Conservation Committee (JNCC) and Natural England websites.

Table 3 provides a summary of the number and area covered by protected/designated sites within the District.

Feature	Number falling (some partially) within the North Norfolk District (2011)		Number falling (some partially) within the North Norfolk District (2015)	
Special Areas of Conservation (SAC)	8	6,880ha	8	6,880ha
Special Protection Areas (SPA)	3	6,880ha	3	6,886ha
Ramsar Site	2	6,864ha	2	6,862ha
Site of Special Scientific Interest (SSSI)	44	8,066ha	44	8,066ha
National Nature Reserves	12	5,491ha	12	5,491ha
Local Nature Reserves	5	28ha	5	28ha
Roadside Nature Reserves	22	Length in excess of 4,300m	25	6,090m in length
County Wildlife Sites	250	3,081ha	255	3,099ha

Table 3- Number and area covered by protected/designated sites within the District (Table produced using data from Carroll, 2011 & Oddy, 2015).

Sites of Special Scientific Interest (SSSIs) are the country's best sites for wildlife and geology, protected under the Wildlife and Countryside Act 1981 (as amended) and designated by Natural England. Many of the SSSIs are also designated as Ramsar sites, SPAs or SACs, National Nature Reserves or local Nature Reserves. The condition of SSSIs are monitored; the majority of SSSIs within North Norfolk are either within a favourable condition, or if they are within an unfavourable condition, they are recovering (Oddy, 2015, p.5).

The North Norfolk State of the Environment Report (2015 Update) provides statistics on the percentage of CWS in positive conservation management overtime, reporting that in 2010-11 less than 60% of the District's CWSs were in positive conservation management, but that by 2013-14 this had risen to 71% (Oddy, 2015, p.10-11).

County Geodiversity Sites (CGSs) are designated by the Norfolk Geodiversity Partnership and are sites of important geological features. Norfolk has five designated CGSs, two of which fall within the North Norfolk District; Rising Hill Pit, Letheringsett with Glandford (a disused quarry with good exposures of Pleistocene glacial outwash sands, gravels and till) and Hempton Quarry (partly landfilled former quarry, exposing Pleistocene glacial sediments). In addition, over 280 potential Local CGSs have been identified in Norfolk through an audit commissioned by the Norfolk Geodiversity Partnership (NBIS). Geodiversity Action Plans (GAPs) are used to set out a management framework for geology, geomorphology, soils and water resources; Norfolk Geodiversity Partnership is currently preparing a Norfolk Geodiversity Action Plan (NGAP) (NBIS, 2010-2016).

### 4.5.1. Species of Conservation Concern

Within North Norfolk, NBIS data includes 1,400 species of conservation concern, including:

- 289 species on the UKBAP list (UK Biodiversity Action Plans for the most threatened species and habitats to aid recovery);
- 269 Section 41 species (those species identified as requiring action under the UK BAP and which continue to be regarded as conservation priorities under the UK Post-2010 Biodiversity Framework);
- 166 species protected by the Wildlife and Countryside Act;
- 217 species on the International Union for the Conservation of Nature (IUCN) Red Data List (including 10 critically endangered);
- 145 species protected by the EC Birds Directive; and
- 49 Red and 120 Amber listed bird species (Oddy, 2015, p.19).

# 4.6. Landscape, Townscape and the Historic Environment

North Norfolk is considered to be outstanding in a national context for both its geology and its landforms. The District has one of the most complete sequences of late Jurassic to late Cretaceous marine strata in Britain, capped by an extremely important series of Pleistocene pre-glacial interglacial and glacial deposits. The legacy of the glaciers still dominate the landscape throughout the District; the gravels, sands, chalk erratics and boulder clays left behind by the retreating ice still determine the natural vegetation patterns. In recognition of the importance of the District's natural beauty, flora, fauna, geological and landscape features, many sites have been designated as having conservational importance. Included in these designations is the Norfolk Coast Area of Outstanding Natural Beauty (AONB), which stretches for 450km2, approximately half of which falls within the west of the District. Part of the AONB also includes the coastal marshes of the North Norfolk Heritage Coast area which, whilst not statutorily protected, makes an important contribution to the character and heritage of the area. The east of the District surrounds and provides the gateway to the Broads; an area of internationally recognised wetland.

It is not only the natural environment that makes North Norfolk unique; the District boasts an important historic environment in its stock of Listed Buildings, Conservation Areas and archaeological remains; within North Norfolk, there are over 2,200 listed buildings (95 of which are Grade I, 199 of which are Grade II\* and 1,956 of which are Grade II), 86 Scheduled Monuments, 33 Historic Parks and Gardens (17 of which are registered) and 81 designated Conservation Areas. In addition, since 2008, the Council has Locally Listed 190 Buildings in recognition of their local importance to the area, in the main, these buildings have been Locally Listed through conservation area appraisals and management proposal documents. It is important to recognise not only designated heritage assets that contribute to the rich heritage of North Norfolk; but also the wealth of non-designated assets and sites of historic or archaeological importance that contribute to both the District's historic environment and landscape character.

Despite the importance of the historic environment for the District, the Internal North Norfolk Buildings at Risk Register contains 46 assets deemed to be 'at risk' through neglect and decay (two less than on the Register at the time of the Draft SA Scoping Report: Consultation Version (2016)), or vulnerable to becoming so within the District. Of those at risk, 29 are considered to be risk category C; slow decay; no solution agreed (two less than on the Register at the time of the Draft SA Scoping Report: Consultation Version) (Categories A – F with A being the highest priority for action). Many of those at risk are religious assets. How the District's heritage assets are protected and enhanced is something that the Local Plan will need to consider (NNDC, 2017b).

## 4.7. Healthy & Inclusive Communities

Since the 1970's, the District's population has continually increased from its previously stable population of around 70,000 (NNDC, 1995 cited in NNDC, 2006, p.53), including a 3% increase since 2001 to reach the 101,499 of 2011. This represents a slower rate of growth than both the East of England region (8.5%) and England (7.9%) (ONS, 2001a and ONS, 2012a). The Subnational population projections for England: 2014-based, projected that between 2014 and 2036 the population would increase by over 12% from 103,000 to 116,000 (ONS, 2014d).

As reported within the Draft SA Scoping Report: Consultation Version (2016), the age profile of the population departs from county and national averages, with a significant proportion of the population being aged 65 and over. Both the 2014 and 2016 based projections show that the trend

of an ageing population will continue with a significant increase in both the number and proportion of the population aged over 65. By 2036 it is projected that there will be over 45,600 people aged over 65 in North Norfolk, an increase of 13,500. Overall, the proportion of the District's population aged over 65 is expected to increase from 31.2% to 39.3% by 2036. Conversely, collectively population growth from all other age groups increase at a slower rate with the net result that overall proportions of those under 65 are projected to fall from 68% of the total population to 61%, It should also be noted that in some age cohorts the population is predicted to fall by 2036, notably 0-4, 15- 24 and those in age cohorts 45-64 (ONS, 2016, cited in NNDC, 2019, p.17).

North Norfolk has a mainly White British population, at 96.6%. The largest other ethnic group is White: Other White at 1.7%. Other ethnic groups each make up less than 1% of the population. In comparison, both Norfolk and England have lower percentages of White British residents at 92.5% and 79.8% respectively (ONS, 2012c). The proportion of White British population in the District has seen a 1.2% decrease since the 2001 Census (ONS,2001c).

In 2011, 66% of North Norfolk's population identified their religion as Christian. This is a decrease of 11.5% since the 2001 Census. Over the same period there has also been an 11.5% increase in the proportion of the District's population stating that they have no religion. The proportion of other religions including Buddhists, Hindus, Jews, Muslims and Sikhs remained fairly similar between the 2001 and 2011 Census' (ONS 2012e and ONS 2001d).

#### 4.7.1. Health

Good health, 'healthy life expectancy at birth' is fundamental to achieving a good quality of life and is one of the Government's 12 key headline measures of sustainability (ONS, 2014b).

Life expectancy at birth for the North Norfolk Clinical Commissioning Group (2010-2012) was 80.8 for men and 84.3 for women, of which 65.7 and 67.1 of those years respectively would be expected to be spent free of disability. Life expectancies for the District are higher than both the Norfolk and England averages (80 for men, 83.8 for women and 79.1 for men and 82.9 for women respectively). Disability-free life expectancy in North Norfolk is significantly higher when compared to the England average (ONS, 2014a).

The 2011 Census indicated that 76.7% of North Norfolk residents' considered themselves to be in either 'very good' or 'good' health. This is lower than both the Norfolk average (79.3%) and the England average (81.4%) (ONS, 2013a). Once the results are age standardised (European Standard Population (ESP 2013) has been used to calculate the age standardised percentages of self-assessed 'Good' general health; which signify the percent of people who reported good health by adjusting for the effect of age) to allow populations to be compared on an equal footing, however, North Norfolk comes out higher than both the Norfolk and the National averages (ONS, 2013b).

The proportion of the District's residents who recorded that their day-to-day activities were limited by a long-term health problem or disability is particularly high at 23.3%, compared to 17.64% in England (ONS, 2013c). Given the high proportion of older people in the District, the higher proportion of residents' who do not consider themselves to be in very good/good health and the higher proportion of people who have their day-to-day activities affected by long-term health problems or disabilities is not unexpected, although it is recognised that this proportion is likely to increase with the expected growth of older people in the District.

Public Health England has produced a Health Profile for North Norfolk which describes the health of people in North Norfolk as varied compared with the England average. In 2012, the percentage of adults classified as obese was worse than the average for England, as was the rate of self-harm

hospital stays. In contrast, the rates of smoking related deaths were better than the average for England, as were estimated levels of smoking, sexually transmitted infections, tuberculosis, drug misuse, early deaths from cardiovascular diseases and early deaths from cancer (Public Health England, 2014). The latest 2018 profile is not fully comparable; the health of people in North Norfolk continues to be described as varied. In terms of child health, in Year 6, 15.9% of children are classified as obese, better than the average for England. In terms of adult health, the estimated levels of adult physical activity are better than the England average, as are rates of sexually transmitted infections and TB, rates of violent crime and early deaths from cardiovascular diseases. The rates of diabetes diagnoses (aged 17+) and dementia diagnoses (aged 65+) are both significantly worse than the England average. Even when statistics indicate that rates are significantly better than the England average, however, there may still be an important public health problem (Public Health England, 2018).

According to an Indoor Leisure Facilities Strategy (Neil Allen Associates, 2015), North Norfolk's rate of adult sports and physical activity participation is virtually unchanged over the period of the Active People surveys 2006-2014; in 2006, some 34% of the District's adult population participated at least once a week, by October 2014 the rate was 35.2% (although it did increase to 37.3% in 2011). The North Norfolk rate of participation is in line with ONS comparator authorities.

#### 4.7.2. Deprivation

The proportion of people living in the very highest levels of deprivation in North Norfolk is lower than the England average. The Index of Multiple Deprivation (IMD) combines information from seven domains (including two supplementary indices) Income, employment, education, skills and training, health and disability, crime, barriers to housing and services and living environment. Information is also included on two supplementary indices (Income Deprivation Affecting Children Index (IDACI) and Income Deprivation Affecting Older People Index (IDAOPI)), which are sub-sets of the Income Deprivation Domain to produce an overall relative measure of deprivation.

According to the English Indices of Deprivation (ID) 2015, North Norfolk is ranked between 13 and 319 (the lower the rank, the higher the deprivation) of the 326 local authorities in England, depending on which of the seven domains is assessed (DCLG, 2015a). Figure 4 illustrates the levels of deprivation for each measure. In particular, it illustrates that North Norfolk ranks particularly low on the 'barriers to housing and services' domain (13), which measures the physical and financial accessibility of housing and local services. North Norfolk also ranks low on the 'living environment' domain (58), which measures the quality of the local environment (both indoors and outdoors) The domain considers two sub-domains: 1) 'indoors' which measures poor housing conditions and 2) 'outdoors' which measures aspects such as air quality and number of road traffic accidents) and the 'education, skills and training' domain (73), which measures the lack of attainment and skills in the local population (DCLG, 2015a).

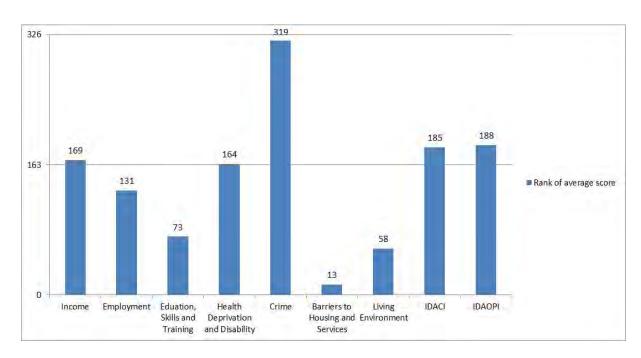
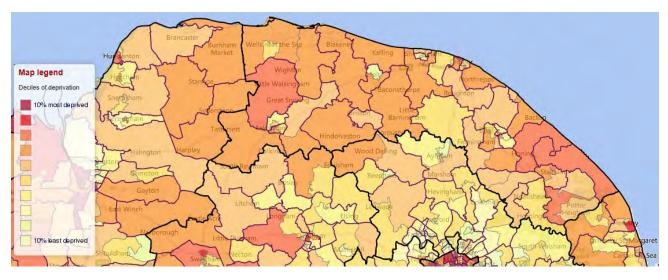
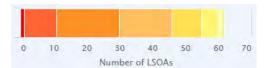


Figure 4- English Indices of Deprivation 2015 based on the rank of the average score (Graph produced using data from DCLG, 2015a). Rank of population weighted average of the combined scores for the LSOAs in a district, where 1 is most deprived. Most data used in the Indices of Deprivation 2015 relates to the tax year 2012/13.

Map 2 splits North Norfolk into 62 segments (Lower Layer Super Output areas (LSOAs)) to allow an understanding on how deprivation is spread out across the District (taking into account all seven domains). In 2015, the District had no LSOAs falling within the most deprived 10% within England and only one within the most deprived 20% in England. 46 of the District's 62 LSOAs are considered to be within the highest 50% of most deprived in England. Relative to other areas, North Norfolk has become more deprived according to the 2010 Index of Multiple Deprivation, when the District had 40 LSOAs within the highest 50% of most deprived in England. The map illustrates that deprivation levels are generally spread fairly evenly out across the District rather than concentrated in smaller pockets.





Map 2- Map of Index of Multiple Deprivation (DCLG, 2015b) and Figure 5 Key to Map of Index of Multiple Deprivation (DCLG, 2015b).

#### 4.7.3. Crime

In North Norfolk the overall crime rate for the year ending 2015 was 33.78 crimes per 1,000 people (Police recorded crime, Norfolk Constabulary). This rate was lower than the average for the Norfolk force area of 52.93 per 1,000 people and lower that the average crime rate across other similar areas in England and Wales (ONS, cited Police UK, 201?). For the year ending 2018, this had increased to 37.00 crimes per 1,000 people (Police recorded crime, Norfolk Constabulary). This rate remained lower than the average for Norfolk of 64.5 per 1,000 people and lower that the average crime rate for England (Norfolk Insight, 2019a).

In the 12 months ending January 2019, the crime type with the highest rate for North Norfolk was 'violence and sexual offences', which accounted for more than a third of recorded crime (Norfolk Insight, 2019a). In the year ending September 2015, this type of crime still accounted for the highest rate, although it accounted for slightly less than a third of recorded crime (ONS, cited Police UK, 201?).

Crime rates are generally higher in the District's largest towns, with North Walsham, Fakenham and Cromer having the most reported crimes for the period Feb 2018 - Jan 2019. Whilst this is just a snapshot in time, it does appear to reflect typical patterns of crime in the District.

Whilst it is difficult to predict future rates of crime, trend data can provide an insight as to how levels of crime may continue.

### 4.8. Housing

The 2011 Census recorded that North Norfolk residents formed 46,046 households (ONS, 2012f). The 2011 Census also identified the number of residents living in communal establishments as 2,476 (2.4%) (ONS, 2012g) and the number of 'concealed families' as 397 (0.9%) (ONS, 2015) living in North Norfolk.

At the time of the 2011 Census, North Norfolk had 13.5% (7,178) more dwellings than it had households. This 13.5% is derived from those dwellings recorded as being either second homes, holiday lets or vacant. This is particularly high when compared with the rest of Norfolk (7.5%) and England and Wales (4.4%) (ONS, 2012f). Evidence from the Council's own monitoring suggests that a significant proportion of these additional dwellings are second or holiday homes (rather than being vacant); since 2013, the Council has had an emphasis on bringing empty homes back into use, with the NNDC Annual Monitoring Report 2013-2015 recorded 456 dwellings as being long-term vacant<sup>6</sup> (NNDC, 2015a, p.18). (By 2017/18, 603 dwellings were classified as being long-term vacant (as of October each year) (NNDC, 2018, P.22)). Nevertheless, it is clear that vacant homes would still have accounted for only a small proportion of the Census percentage of the 13.5% dwellings identified in this category. The percentage of second and holiday homes is considered to be particularly high owing to the attractiveness of the North Norfolk coast and the Area of Outstanding Natural Beauty, with some of the coastal villages being particular 'hotspots'.

<sup>&</sup>lt;sup>6</sup> Defined as being more than 6 months unoccupied or substantially unfurnished in 2015.

In terms of the number of dwellings in the District, the Council's own completion monitoring indicated that 2595 dwellings were added to the housing stock 2012 - 2018 (NNDC, 2016d, p.9 and NNDC, 2018, p. 10).

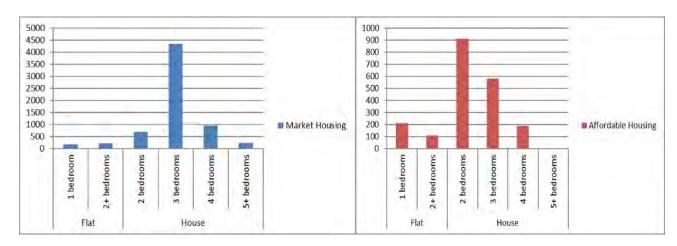
Of the District's households, 70.1% are owner-occupied (with 45.8% being owned outright and 24.3% being owned with a mortgage or loan. This percentage of owned outright households is particularly high, at 15% higher than the England and Wales average. The socially rented and privately rented sectors (including those living rent-free) make up 12.8% and 16.5% respectively of the District's tenure (ONS, 2012h). The District is currently unable to fulfil its housing needs from its existing housing stock; in 2016, there were a total of 2,238 households on the housing waiting list (ORS, 2017, p.59).

House prices rose in 2010, dipped in 2011 and mid-2012, but have since risen again. The average value for all property types in North Norfolk as of March 2015 was £198,487 compared to £134,174 between March and April 2015. This is the highest value in Norfolk, reflecting the high level of detached houses and the high demand in the area (Land Registry House Prices Index, 2015 cited in NNDC, 2016c, p.15). By 2017/18, the average value for all property types had risen to £218,940 (NNDC, 2018, p.18). In terms of the number of people in households, the trend within the District has remained fairly static since the 2001 Census. The vast majority of households contain either two persons (42.6%) or one person (31.2%) (ORS, 2016b, p.151).

The dwelling stock types have shown little change since the 2001 Census, with a high percentage of dwellings (44%) continuing to be detached. This percentage is significantly higher than both County and England and Wales levels, where only 38.4% and 22.6% respectively are detached (ONS, 2014c).

The 2017 Strategic Housing Market Assessment (SHMA) (2017) identifies the total projected dwellings needed for North Norfolk as being 8,581 between 2015 - 2036 (ORS, 2017, p.95). Over the same period, the updated dwelling need within the Broads Authority Executive Area has been identified as accounting for 70 dwellings over the period 2015 – 2036) (ORS, 2017, p.96).

The SHMA identified the future need (2015-2036) for market housing and affordable housing of different types and sizes, based on the ORS Housing Model (see figures 5 and 6).



Figures 6 and 7, Housing Mix of OAN for Market and Affordable Housing: policy-off, excluding the City Deal (Source: ORS Housing Model. Note: Figures may not sum exactly due to arithmetic rounding) (Graph produced using data from ORS, 2017, p.101).

As part of the updating of the evidence base required to inform the emerging Local Plan and through Duty to Cooperate, the Norfolk authorities collectively prepared a Norfolk Caravan and Houseboats

Needs Assessment 2017 (RRR Consultancy Ltd). For North Norfolk this concluded that Gypsy and Traveller pitch needs within North Norfolk between 2017-36 is 8 (RRR Consultancy, 2017, p.113).

# 4.9. Economic Activity & Education

North Norfolk's seven towns (Cromer, Fakenham, Holt, North Walsham, Sheringham, Stalham and Wells-next-the-Sea) and the large village of Hoveton have been the focus of the majority of development activity for the District, acting as centres for retailing and services to meet the day-to-day needs of its residents and those of the wider area. The Local Plan 2008-2021 planned for approximately 75% of new employment land and 50% of new homes to be located in the Principle Settlements of Cromer, Fakenham, Holt and North Walsham, whilst the Secondary Settlements of Hoveton, Sheringham, Stalham and Well-next-the-Sea would accommodate approximately 25% of employment land and 20% of new homes.

### 4.9.1. Employment

North Norfolk's economy is dominated by its rural nature. The economically active employment rate of the working age population Aged 16 to 64 between October 2014 and September 2015 was 72.3%, which was below both regional and national averages of 80.3% and 77.7% respectively. This increased to 83% for the period between March 2015 and September 2018, and was higher than the regional and national averages of 81% and 78% respectively. Self-employment in the District was 15%, higher than regional and national averages, both at 11%, for the same period October 2015 to September 2018. Whilst not at variance with the regional or national picture, North Norfolk does have a high proportion of smaller businesses employing fewer than 10 people (88.6%). Further, North Norfolk has a higher proportion of part-time employee jobs than both the East of England and Great Britain (ONS, 201?b).

In respect of wages, the median gross weekly full-time pay for those working in North Norfolk in 2015 was £457.50, however, may be an anomaly as it is one of only three years since 2002 when the wage level for those working in North Norfolk has been higher than the wage level for those living in the District, suggesting that in recent history wage levels are generally higher for those commuting out of the District (ONS, 201?b). By November 2018 - January 2019, the median gross weekly full-time pay for those residing in North Norfolk in 2018 was £487.90. This was £10.80 higher than the comparative wage levels of those working in North Norfolk. (ONS, 201?b)

Between 2008 and 2015, the proportion of those residents claiming the main out-of-work benefits (Job Seekers, ESA and Incapacity Benefits, Ione parents and other on income related benefits) has ranged from a high of 11.7% in February 2009 to a low of 7.7% in August 2015. Since May 2013, there has been a general trend for decreasing claimants in the District; these trends appear to correspond fairly closely with regional and national trends (ONS, 201?b). Under Universal Credit, the claimant count showed 1.1% (635 claimants), lower than the comparative figure of 1.9% and 2.6%, regionally and nationally, respectively (ONS, 201?b). This general trend has continued and by November 2016, the proportion claiming the main out-of-work benefits was 7.5% (ONS, 201?b).

According to the Business Growth and Investment Opportunities Study DRAFT Report V4 (BE Group, 2015), 70.5% of North Norfolk workers live in the District and 63.3% of employed residents of North Norfolk also work in the District (BE Group, 2015, p.26).

At the time of the Draft SA Scoping Report: Consultation Version (2016), employment in some occupations in North Norfolk varied significantly from the County and National average. In particular,

the proportion of North Norfolk residents employed in professional occupations was significantly lower than at both the County and National levels, whilst the proportion of residents employed in Sales and Customer Services was significantly higher than at both County and National levels. In September 2018, those employed in professional occupations and Sales and Customer Service Occupations had increased and decreased respectively, bringing them closer to Norfolk and Great Britain proportions. Those employed in Elementary Occupations has increased and is now noticeably higher than Norfolk and Great Britain proportions.

Whilst it is not possible to directly compare, those industries that were identified as supporting the highest proportion of jobs at the time of the previous 2006 Sustainability Appraisal Scoping Report remain as the key industries today; in 2001, of all jobs, education and health accounted for 20%, manufacturing for 15%, retail for 13% and hotels and catering for 10% (North Norfolk District Council, 2006, p.92). In 2014 and 2017, of all jobs, public admin, education and health together accounted for 24.7% and 26.6% respectively, wholesale and retail, including motor trades for 20.4% and 18.8% respectively, accommodation and food services for 15.6% and 14.1% respectively and manufacturing for 12.1% and 12.5% respectively (ONS, 201?b).

North Norfolk experienced net employment growth (Employee jobs excludes self-employed, government-supported trainees and HM Forces and excludes farm-based agriculture) over the 2009 to 2015 period (October 2008 to September 2009 and October 2014 to September 2015), with the accommodation and food services sector benefiting the greatest with a growth of 1,700 employees. However, the construction sector suffered a decline of 400 jobs (ONS, 201?b). By 2017, employee jobs had increased by circa 1,800, although this excluded agriculture (ONS, 201?b).

The East of England Forecasting Model (EEFM) produced by Cambridge Econometrics, produces economic forecasts for local authorities across the Eastern region, using certain assumptions. The forecasts used for the Draft SA Scoping Report (2016) were produced in August 2016. Assumptions made include assuming that the population would increase to 115,600 by 2036, of which 57,700 would account for the working age population. The model forecasted that North Norfolk jobs would grow by 1,900 in the period 2016-2036. The 2017 model forecast the same total growth over the same period, although the 2016 starting point was higher. The Draft SA Scoping Report: Consultation Version (2016) reported that of the industry sectors, the construction and accommodation and food services were expected to see the greatest growth over the period. The updated model continued to indicate that the greatest decline is expected in the manufacturing industry as a whole and agriculture. The EEFM 2017 projections to 2036, indicate that construction will grow more than twice as much as Retail, Health & Care and Arts & Entertainment sectors, with all four sectors expected to see the greatest growth over the period. Education is expected to see a slight decline over the period. About half of the sectors indicate no change (Cambridge Econometrics, 2016 and Cambridge Econometrics, 2017).

The SHMA (2016) took into account planned jobs and workers for the District when considering the total housing need in the District (using the 2015 EEFM as a base model and refinements around market signals and discounting potential double counting of part time jobs and in/out commuting). The 2016 Draft SA Scoping Report included a household response to balance planned jobs and workers and projected this as an extra 754 additional households for the District (ORS, 2016a, P.131). The 2016 SHMA therefore considered the potential impact of the City Deal as part of the OAN. However, the 2017 SHMA notes that greater clarify now indicates that it is an aspirational jobs target which should be treated as part of the housing requirements, not the OAN (ORS, 2017, p. 126). The 2017 SHMA therefore concluded that North Norfolk has no need for a jobs led uplift as the 10% Market signals and modelled growth provide enough workers for the area; the authority requires an increase of 574 dwellings above the projections to provide enough workers for the EEFM

predictions, whilst the response to market signals gives a dwelling increase of 593. The location of these jobs will have implications for how jobs growth is planned in the District.

In 2015, it was predicted that the Gross Value Added (GVA) would grow from circa £13 billion to £19 billion between 2016 and 2036 (ONS Regional Accounts cited in Cambridge Econometrics, 2016£m, 2011 prices - consistent with the UK National Accounts (workplace based). Constructed based on employee data and regional GVA up to 2014. Based on 2013 prices, forecasts predict a £49.7m increase on GVA from the 2011 prices by 2036 (Cambridge Econometrics, 2017).

Amongst other aspects, the 2017 SHMA considers the impact of older people on employment. It is recognised that the age of retirement is a complex issue (with health, education, family circumstances, financial considerations and the compulsory retirement age (which has been phased out) influencing retirement decisions (ORS, 2017, p.40-41).

Tourism makes a vital contribution to the economy of the District, with both the natural and the historic environment representing a strong draw for tourists. With North Norfolk attracting circa eight million visitors in 2012 (The South West Research Company Ltd, 2014, p.6), much of the accommodation and food services sectors rely on tourism. It is estimated that the total visitor spend in 2014 was circa £386.7m, although when this figure is combined with indirect / induced spend, the value of tourism in North Norfolk was estimated to be £470m and to support an estimated 10,543 jobs in the District (Destination Research, 2014, p.2). By 2017, there were 8,827,700 trips (day and staying) to the District and the total tourism value was just over £505m (Destination Research, 2017).

An indicator of the health of the retail sector within the District is the number of vacant units within the designated primary retail frontage areas of the Towns. At the time of the 2015 Annual Monitoring Report, within the designated primary retail frontages only 5.5% (17) retail units across the towns of Cromer, Fakenham, Holt, North Walsham, Sheringham and Stalham were vacant (AMR, 2015, p.39-41).

The District has a well-established shopping hierarchy with large town centres in Cromer, Fakenham and North Walsham providing for a significant proportion of shopping. These towns are geographically spread across the District, are the main centres of population, have better quality public transport, the critical mass to encourage joint shopping trips, and opportunities for development. They are therefore well placed to meet the shopping and service needs of a significant proportion of North Norfolk's population and visitors to the area and should be the focus of any large scale new development .The District is experiencing some growth pressures for retail growth particularly in the convenience sector, while the nearby urban areas of Norwich to the south and Kings Lynn to the west exert considerable influence over comparison shopping and act as the higher order retail destinations in the Region which affects the ability of the District to attract inward investment by large scale comparison retailers with the result of maintaining a narrow comparison offer and perpetuating retail habits. The 2017 Retail and Town centre study undertook a quantitative and qualitative assessment and concluded that there is limited expenditure growth to support new retail floorspace. Since then a further 1672 sq m of additional floorspace has been granted permission, mainly in Hoveton town centre, (Including the part of the town that falls into the Broads Executive Area of the town). The challenge for the Districts town centres will be on how best to capitalise on the projected limited expenditure growth as well as maintain market share in the face of higher order centres. As more retail development comes forward there will be competing pressures on the high street for the available spend and competition will remain tight in this sector.

Traditional industries such as agriculture and fishing continue to play a role in the District in terms of both employment and character. Whilst the number of jobs these sectors directly supports are less

than some of the other sectors, agriculture is of key importance to the District. Much of the District's 96,606 hectares is agricultural land, a significant proportion of which is classified as Grades 1, 2 or 3, supporting mainly agricultural production (particularly cereals, sugar beet and potatoes). Agriculture is a predominant land-use in the District and contributes to both the economy and to maintaining the character of the area.

The New Anglia Strategic Economic Plan identifies locations that make an important contribution to sector growth. Within the North Norfolk District; these are Well-next-the-Sea, Fakenham, Cromer, North Walsham and Bacton. The Plan identifies Fakenham/Wells-nest-the-Sea and North Walsham as growth locations. It identifies that there is a corridor linking Fakenham and Wells-next-the-Sea, with growth supporting offshore energy through the Well-next-the-Sea port and the Egmere employment site whilst Fakenham has continued to see employment development and provision for dwellings. North Walsham also has the potential for housing and jobs growth (New Anglia, 201?).

#### 4.9.2. Education

Over the period 2004 to 2017, there has been a significant decrease in the proportion of residents without qualifications. Whilst there was an increase in the proportion of residents with NVQs at all levels, gains in those qualified to NVQ Level 4 and above were significantly less marked in North Norfolk than for the East of England and Great Britain. Between January and December 2017, 22.2% of the District's residents had qualifications to NVQ Level 4 and above; 10.9% and 13.8% lower than the East of England and Great Britain proportions respectively (ONS, 201?b). As there are no universities in the District, the lower trend of residents with higher qualifications is likely to continue.

Within the Draft SA Scoping Report: Consultation Version (2016), Educational attainment for school leavers was reported as being higher than the County average and slightly lower than the England average, with 55.88% of school leavers achieving at least 5 GCSE passes grades A\* to C (including English and maths) in 2014, compared with 52.53% across Norfolk and 56.6% for England (Norfolk County Council, 201? cited in Norfolk Insight, 201?)).

### 4.10. Infrastructure and Accessibility

Norfolk is served by two major trunk roads the A11 from Cambridge which connects to London and the A47 which dissects the county from east to west. Recent improvements have seen the A11 fully duelled resulting in significant time benefits in car transport into Norfolk. The A47 is a mix of single and dual carriageway connecting Kings Lynn, Norwich and Great Yarmouth. Further improvements are planned for the A47 trunk road in particular the section from North Tuddenham to Easton. Neither of these roads are particularly near or related to North Norfolk, which adds to the perception of isolation.

Away from the strategic road network, Norfolk's road network is a largely single carriageway network and so journey times can be slow, particularly away from the higher standard A-class network. Investment is largely focused around larger schemes outside the District such as the completed Northern Distributor Road (NDR), designed to increase the flow of traffic through and around Norwich offering quicker and shorter journeys for those in the Norwich area.

Within North Norfolk, the urban areas and market towns tend to be focused on the A class network. The A148 connects Fakenham, Holt and Sheringham to Cromer. At Cromer the historical street patterns restrict the scope for improvement on the A140 which connects the town to Norwich.

Other service town and villages in the District such as Wells-next-the-Sea, Blakeney and Sheringham are connected along the A149 coastal road which in some places is at risk from increased flooding due to its low lying nature. The risk is increased as a result of climate change. Other market towns such as North Walsham and Stalham are connected by rural routes which pass through their centres while the A1065 and A1067 provide connectivity further south. Overall there is poor transport connectivity throughout the District and to larger towns outside the District resulting in unreliable journey times.

The District is served by one branch line connecting Sheringham, Cromer, North Walsham and Hoveton and Wroxham to Norwich where onward connections out of the region can be made with links to Cambridge and London.

Accessibility to services and facilities is problematic in some more rural and isolated parts of Norfolk. This is especially the case for people who live in households without a car and the considerable amount of people who live in the smaller villages and hamlets in the District. Where there are viable bus services they remain lengthy in terms of duration and distance. As a result of demographic change, there is an increase in the risk of isolation.

#### 4.10.1. Infrastructure

At the time of the 2011 Census, approximately 84% of the District's households owned at least one car or van. This proportion is higher than the Norfolk average and significantly higher than the England and Wales average of 81% and 74% respectively. Households in North Norfolk have an average of 1.4 cars or vans per household; again, higher than both the Norfolk and the England and Wales average of 1.3 and 1.2 respectively (ONS, 2012i).

The 2011 Census indicated that approximately 42% of the District's residents travelled to work by motorised vehicle, compared to around 46.5% regionally and 49.3% across England and Wales. Further, only 1.9% of the Districts' residents use public transport; 8.3% lower than the England and Wales average (ONS, 2013e).

#### 4.10.2. Accessibility

The average commuting distance for North Norfolk residents increased from 17.9km to 20.9km between 2001 and 2011, longer than the commute for both East of England residents and the England and Wales average (17.3km and 15km respectively) (ONS, 201?a).

Nationwide information about access to services is contained in the 2010 Commission for Rural Communities called State of the Countryside. Whilst now potentially outdated, the figures indicate that for many services rural towns have fairly high levels of access (for example over 90% of households are within 4km of services such as post offices, primary schools and GP surgeries). For other services (especially hospitals and job centres) access is much worse. Distances to services for villages, hamlets and isolated dwellings are, as expected, much longer; as an example, depending on whether the village is considered as sparse or less sparse, between, 50% and 64% of households were within 4km of a GP surgery, between 69% and 59% were within 2km of a post of office and between 67% and 73% were within 2km of a primary school. The research has also found that most rural services have experienced little change or a slight fall in the proportion of households within set distances between 2000 and 2010 (Commission for Rural Communities, 2010, p. 29).

Specific to the District (and as identified in the 'Healthy and Inclusive Communities' section of this report), North Norfolk ranked as the 13th most deprived of all the 326 local authorities in England for the 'barriers to housing and services' IMD domain in 2015, which measures the physical and

financial accessibility to housing and local services (DCLG, 2015a). At the time of the Draft SA Scoping Report, the average time to the nearest GP by public transport/walking in North Norfolk was 13 minutes; the longest in the County and two minutes longer than the Norfolk average. 94% of the District's users were within 30 minutes by public transport/walking of a GP, compared to 98% across the County. The average time to the nearest hospital by public transport/walking in North Norfolk was 44 minutes; six minutes longer than the Norfolk average. Further, 72% of users were within 60 minutes by public transport/walking of a hospital, compared to 81% of users across the County (Department for Transport, 201? cited in Norfolk Insight, 201?). By 2016, the travel time in minutes to the nearest GP by public transport/walking was recorded as being 21 minutes (Department for Transport, 2016a) and the travel time in minutes to the nearest hospital by public transport/walking was 60 minutes. 57% of users were recorded as being within 60 minutes of hospitals by public transport/walking (Department for Transport, 2016b).

In terms of access to swimming pools, NNDC commissioned an Indoor Leisure Facilities Strategy which identified that 75% of the District's needs can be met, lower than the national average of 90% but comparable with the neighbouring Local Authorities of Breckland and Kings Lynn and West Norfolk (Neil Allen Associates, 2015, p.21 & 23).

At the time of the Draft SA Scoping Report: Consultation Version (2016), Broadband and mobile phone coverage for Norfolk and Suffolk was well under the UK average, with rural areas being particularly poorly served with some having no coverage at all average (New Anglia Local Enterprise Partnership, 201?, p.14). By 2017/8, coverage for North Norfolk provided via the Better Broadband for Norfolk rollout reached 85% (NNDC, 2018b).

Moving forward, access to broadband and good mobile phone coverage is likely to be a consideration for determining the proportion of the District's residents able to work from home in the future; in the 2011 Census, 9.4% of the District's residents worked mainly from home; 2.1% and 2.8% higher than the County and national averages respectively (ONS, 2013e). Clearly, changing working patterns could have an impact on the location of and access to jobs and commuting distances.

With limited bus and rail transport, the rural nature of North Norfolk means that the District's infrastructure is still geared towards car use and many people remain reliant on the car as their primary form of transport. Growth will create demand for travel and new trips. Within rural North Norfolk, it is likely that growth will lead to an increase in car journeys and will come with associated environmental, health and social effects. Having said this, it is clear that the pattern of transport demand is influenced by the way land is used; spreading housing, employment and retail over a wide area means that not only do people have to travel further but also that it is harder and more expensive to deliver an efficient transport network. The current North Norfolk Core Strategy seeks to deliver a high proportion of new development in towns and some of the large villages in the District compared to the more rural areas; approximately 75% of new employment land and 50% of new homes should be delivered in designated principle settlements, approximately 25% of employment land allocations and 20% of new homes in designated Secondary Settlements with the remaining 30% of new homes being in designated service villages or being rural exception schemes/conversions of rural buildings. With the concentration of new housing, services and employment being directed towards those bigger settlements, it could be expected that the proportion of residents being able to readily access key services would increase. In the period 2017/18, 50% of dwellings were completed in Principal Settlements, followed by 25% in Service Villages, with the remainder delivered in Secondary Settlements and Other Settlements, in almost equal proportions (NNDC, 2018a, p.11).

# 5. Sustainability Issues and Problems

Key to understanding what interventions should be included in the new Local Plan is an understanding of the key issues that need to be addressed in North Norfolk to achieve sustainable development. This is also required by the SEA (see requirements d) within Table 2). Drawing on the review of the sustainability context and baseline, a range of sustainability issues were identified. Taken together, the following list of identified topics and issues provided a methodological framework for the appraisal of the draft Local Plan.

## 5.1. Land, Soil and Water Resources

- The District has a limited amount of suitable and available previously developed land and significant areas of high quality agricultural land.
- The need to identify and maintain a supply of developable land to meet the District's needs means that there is increasing pressure on greenfield land.
- How to protect the best and most versatile agricultural land whilst meeting District's development needs.
- The impact of new development on water supply capacity, sewage networks, water recycling centres and receiving water courses should be considered as should the incorporation of water conservation measures to protect water resources.
- The need to ensure that non-minerals development does not needlessly prevent the future extraction of locally and nationally important minerals.

# 5.2. Climate Change, Air Quality, Pollution and Energy

- Climate change is expected to have significant and wide-reaching impacts. There is a need to consider addressing climate change mitigation and adaption as a cross-cutting issue.
- How to ensure that the risk of and impacts of flooding (fluvial, tidal, surface and sewer) is managed.
- How to ensure that the risk of and impacts of coastal erosion is managed.
- Per capita CO2 emissions are higher than the national average. There is a need to promote the use of renewable energy and reduce climate change emissions.
- Conflicting priorities between the need to develop renewable energy sources and the desire to protect the unique environment of North Norfolk.
- The need to consider the impact of new development on local air quality levels.
- The need to ensure that the impacts of pollution (including water, noise, light and odour) are suitably considered and addressed, with consideration given to pollution being a crosscutting issue (for example there are potential impacts on the natural environment and health).
- The need to ensure that there is no risk to public health or the environment from contaminated land.

# 5.3. Biodiversity, Fauna, Flora and Geodiversity

- How to protect and enhance habitats, including designated sites and protected species, including taking into account the effects of climate change.
- How to conserve and protect geodiversity.

- How to protect and enhance green infrastructure networks and ensure that habitats do not become further fragmented.
- How to address visitor pressure on designated sites.

# 5.4. Landscape, Townscape and the Historic Environment

- How policies and development proposals can protect and enhance the Districts' landscape/seascape/townscape character.
- How policies and development proposals can protect and enhance the District's historic assets, and their settings (designated and non-designated).
- How policies and development proposals can positively address 'heritage at risk'.
- The Government attaches great importance to the design of the built environment. Good design is a key aspect of sustainable development, is indivisible from good planning, and should contribute positively to making places better for people. North Norfolk settlements have distinct characters, reflecting the local environment and their historic development.
- How to achieve sustainable, high quality design that reflects local character and creates places, spaces and buildings that work well, wear well and look good.
- How to balance development with protecting and enhancing the Districts' landscape/seascape/townscape character.

# 5.5. Healthy and Inclusive Communities

- The limited number of young people living in the District creates a less socially balanced community.
- The needs of the ageing population, including an increased demand for health and care services, will need to be considered.
- The health and accessibility needs of the population will need to be considered.
- There is a lack of young and working-age people in the District to support the economy and sustain workforce levels.
- There is a need to improve the health of the population and promote healthy lifestyles.
- Relatively, the District measures poorly on a number of measures of deprivation including access to housing and local services, quality of local environment and education, skills and training.
- There is a need to plan for growth where it can provide the growth benefits and sustainable access to services.
- Crime rates within the District's largest towns are generally higher than within the rest of the District
- The need to consider reducing crime and the fear of crime.

## 5.6. Housing

- The housing market does not meet the needs of all parts of the community. In particular, there is a significant lack of affordable housing for local people that the Local Plan will need to address.
- A significant proportion of the existing housing stock is made-up of second homes and holiday homes and will need to be taken into account when planning for future housing needs.
- The housing needs of the ageing population need to be addressed.

- There is a need to plan for housing and economic growth where it can provide the growth benefits and sustainable access to services and jobs.
- How to balance housing needs with protecting and enhancing enhance the District's landscape/seascape/townscape character.
- There is a need to ensure that housing provision is supported by appropriate infrastructure.

# 5.7. Economic Activity and Education

- The District is reliant on a narrow economic base and low wage economy.
- There is a low employment rate in the District.
- The need to support the retention and growth of existing employment and traditional rural industries.
- There is a need to encourage new employment.
- There has been a significant loss of jobs in some industries, including manufacturing. This trend is expected to continue.
- The need to consider the impact of older people on employment.
- The need to ensure that tourism continues to play an important part in terms of employment, although it is generally seasonal and low paid.
- The need to retain retail spend in market towns.
- The need to retain retail services in towns and villages.
- The need to plan for housing and economic growth where it can provide the growth benefits and sustainable access to services and jobs.
- The need to ensure that employment land is appropriately located and balanced across the District.
- Educational and job opportunities for young people within the District are limited.
- There is a need to ensure that economic growth is supported by appropriate infrastructure.

# 5.8. Infrastructure and Accessibility

- Given the rural nature of the District, there is a high dependency on travel by car to access employment, services and facilities.
- Given the rural nature of the District, there is pressure on public transport.
- The District is car centric and there may be scope for more sustainable modes of transport.
- There may be scope to reduce the need for travel.
- Given the rural nature of the District, commuting distances tend to be significant.
- Access to services and facilities in North Norfolk is limited by its rural nature.
- The need to consider the provision of key communications infrastructure.

# 6. Sustainability Framework

The Sustainability Appraisal Framework consists of a series of sustainability objectives which have been used to test the policy and proposals including the options preferred and alternatives which may be included in the Local Plan. The sustainability objectives will also be used to test the overall effect of the plan and help identify any particular significant effects, both positive and negative.

The objectives are based on the key issues and problems identified from the baseline review in the SA Scope. Each objective has a series of decision making questions to help assess policy and proposal options against them. For site allocation policy options, a set of spatial site specific decision making criteria are included in the framework.

**Table 4- SA Framework** 

Sust	me 8	ning bility & SEA	Sustainability Appraisal Objective/s	Decision-Making Criteria for Policies	Site Specific Decision-Making Questions
Environmental	il Resources	: Soil, Water	SA1: To promote the efficient use of land, minimise the loss of undeveloped land, optimise	Will it make efficient use of land?	Could the site be developed in a way that optimises the density of the site whilst also protecting the form and character of the area?
En	Land, Water and Soil Resources	SEA Themes: Soil, Water	the use of previously developed land (PDL), buildings and existing infrastructure and protect the most valuable	Will it reduce the amount of derelict, degraded and underused land and properties?	Will it use land, building/s or existing infrastructure that has been previously developed?
	Lanc		agricultural land.	Will it reduce the need for development on greenfield land?	
				Will it minimise the loss of the best and most versatile agricultural land (grades 1-3)?	Will it avoid the loss of the best and most versatile agricultural land (grades 1-3)?
			SA2: To minimise waste generation and avoid the sterilisation of mineral resources.	Will it contribute to the minimisation of waste production and to recycling?	N/A No Specific site assessment criteria as development specific
			resources.	Will it avoid the sterilisation of safeguarded mineral resources?	Could development of the site result in the sterilisation of safeguarded mineral resources?
			SA3: To limit water consumption to the capacity of natural processes and	Will it limit water consumption?	N/A No Specific site assessment criteria as development specific
			storage systems and to maintain and enhance water quality and quantity.	Will it maintain and where possible enhance impact on the quality and quantity of water resources (including impact on surface and ground	Is the site susceptible to surface water flooding (CC) and/or ground water flooding?

				water)?	
Environmental	Climate Change, Energy, Air Quality Pollution	SEA Themes: Air, Water, Climatic factors.	SA4: To continue to reduce contributions to climate change and mitigate and adapt against it and its effects.	Will it help adapt to or mitigate against climate change?	N/A No Specific site assessment criteria as will include a range of objectives including: flooding, energy efficiency ,biodiversity, transport etc that are explored in this framework
	e, Energy, A	es: Air, Wat		Will it reduce energy consumption or improve energy efficiency?	N/A No Specific site assessment criteria as development specific
	Climate Chang	SEA Them		Will it minimise the risk of flooding to people and properties?	Is the site at risk of tidal or fluvial flooding as identified in the SFRA taking into account climate change?
				Will it minimise the risk of coastal erosion to people and properties?	Is the site at risk of surface water flooding?  Is the site within or adjacent to a coastal erosion risk zone?
				Will it support renewable energy generation?	Is the site situated within an identified sensitive landscape in relation to type of development proposed?
			SA5: To minimise pollution and to remediate	Will it minimise impact on air quality?	Will the site result in increased traffic at sensitive locations?
			contaminated land.	Will it minimise the impact of noise, light and odour pollution?	Does the site have the potential to increase noise, light and / or odour pollution?
				Will it minimise, and where possible address land contamination?	What would be the potential impact on land contamination?
Environmental	Biodiversity, Fauna, Flora and Geodiversity	SEA Themes: Biodiversity Fauna, Flora	SA6: To protect and enhance the areas' biodiversity and geodiversity assets (protected and unprotected species and designated and non-designated sites).	Will it protect, maintain and enhance sites of natural importance (to include protected and unprotected species and designated and non-designated sites)?	Will the site result in a direct loss or damage to the integrity of a site of natural importance?
	sity, Fauna, Floı	Themes: Biodiv		Will it conserve and enhance species diversity and in particular avoid harm to protected species?	Could the site result in disturbance or damage to any protected species or their Habitats ?
	Biodiver	SEA		Will it protect, maintain or enhance geodiversity?	Could there be a potential impact on geodiversity?
			SA7: To increase the provision of green infrastructure.	Could it contribute towards enhancing or increasing green infrastructure networks and ensuring current ecological	Would there be the potential to contribute towards green infrastructure networks?

				networks are not compromised and future improvements in habitat connectivity are not prejudiced?	
Environmental	Landscape, Townscape and Historic Environment	SEA Themes: Cultural heritage including architectural and archaeological heritage landscape.	SA8: To protect, manage and where possible enhance the special qualities of the areas' landscapes, townscapes and seascapes (designated and non-designated) and their settings, maintaining and strengthening local distinctiveness and sense of place.	Will it conserve and where possible enhance the areas' landscapes, townscapes and seascapes (including the special qualities of designated and non-designated areas) and their settings?	Could there be a potential impact on the landscape, townscape, and / or seascape and its setting (including the special qualities of designated and non-designated areas)?
	Landscape, Towr	SEA Themes: Cultural her ar	SA9: To protect, manage and where possible enhance the historic environment and their settings including addressing heritage at risk.	Will it enable the protection and enhancement of the historic environment (including designated and non-designated assets and their settings)?  Could it benefit heritage assets currently 'at risk'?	What would the potential impact be on the historic environment (including designated and non-designated assets and their settings)?
Social	Inclusive Communities	ulation, Human Health	SA10: To maintain and improve the quality of where people live and the quality of life of the population by promoting	Will it help improve the health or life expectancy of residents?	N/A No Specific site assessment criteria to avoid duplication, health and life expectancy covered within other social and environmental criteria.
		opulatior	healthy lifestyles and access to services, facilities and opportunities that promote	Will it promote integration with existing communities?	Is the site well related to a defined settlement?
	Healthy and	SEA Themes: Pop	engagement and a healthy lifestyle (including open space), including reducing deprivation and inequality.	Will it maximise access to health facilities, taking into account the needs of an ageing population?	Would the site have potential to improve access to a local healthcare service (doctors' surgery)?
				Will it promote healthy lifestyles?	Is there potential for the site to contribute towards improving access to and provision of open
				Will it improve the quantity and quality of open space available?	space?
				Will it encourage access to leisure and cultural opportunities?	Is it within walking distance of leisure and cultural facilities?

			Ī	VACIL it an accompany and the	Mill it authorise partial to the
				Will it encourage access to local services and facilities? <sup>7</sup>	Will it enhance access to local services and facilities?
				Will it help reduce deprivation and inequality?	N/A No Specific site assessment criteria to avoid duplication, deprivation and inequality is made up of multiple indices which as covered within other criteria.
			SA11: To reduce crime and the fear of crime.	Will it help design out crime and the fear of crime?	Will the site provide an opportunity to incorporate crime reduction measures?
Social	Housing	SEA Themes: Population, Material Assets	SA12: To ensure that everyone has the opportunity of a good quality, suitable and affordable home to meet their needs.	Will it support the provision of a range of housing types and sizes, including affordable, to meet the needs of all the community, including specific groups such as the needs of an ageing population and Gypsies, Travellers and Travelling Showpeople?  Will it deliver affordable housing and other tenures to meet needs?  Will it meet the needs of Gypsies and Travellers and Travellers and Travelling Showpeople?	Will it contribute towards housing provision (including affordable housing provision and provision for Gypsies, Travellers and Travelling Showpeople)?
				Will it deliver housing to meet needs in appropriate locations?	Will it deliver a range of different housing types?
Economic	Economic Activity and Education		SA13: To encourage sustainable economic development and education/skills training covering a range of sectors and skill levels to improve employment opportunities	Will it promote a range of sustainable employment opportunities?  Will it sustain and where appropriate promote the rural economy?	Could development of the site contribute towards delivering employment opportunities?
	Economic A		for residents.	Will it enable access, and where appropriate improved access, to employment, education and skills training?	Could development of the site improve access to employment? Could development of the site improve access to educational and / or training facilities?
			SA14: To encourage	Will it attract new investment	Does the site create additional jobs

<sup>&</sup>lt;sup>7</sup> A primary school; A secondary school; A local healthcare service (doctors' surgery); Retail and service provision for day to day needs (district/local shopping centre, village shop); Local employment opportunities (principally existing employment sites, but designated or proposed employment area in a Local Plan will also be considered); A peak-time public transport service to/from a higher order settlement (peak time for the purposes of this criterion will be 7-9am and 4-6pm)

		investment.  SA15: To maintain and enhance town centres.	and provide opportunities to broaden the economy?  Will it promote the vitality and viability of town centres?	and encourage inward investment to broaden the economy?  Is the site well related to a defined settlement?
Economic Infrastructure and Accessibility	SEA Themes: Human health	SA16: To reduce the need to travel and to promote the use of sustainable transport.	Will it facilitate efficiency in the distribution of goods?  Will it reduce the need to travel by car?  Will it promote sustainable transport use?  Will it promote access to local services and facilities?8  Will it support the provision of key communications infrastructure?	Would the site be well related to a defined settlement with good transport links and services?  Can a range of local services and facilities be accessed within the vicinity by sustainable means?  Would the site be well related to key communications infrastructure (broadband)?

<sup>&</sup>lt;sup>8</sup> A primary school; A secondary school; A local healthcare service (doctors' surgery); Retail and service provision for day to day needs (district/local shopping centre, village shop); Local employment opportunities (principally existing employment sites, but designated or proposed employment area in a Local Plan will also be considered); A peak-time public transport service to/from a higher order settlement (peak time for the purposes of this criterion will be 7-9am and 4-6pm)

# 7. Appraisal of Local Plan Objectives and Vision

The Vision and overall objectives for the Plan are contained in Section 5 and 6 of the First Draft Local Plan (Part1) and repeated below for reference.

#### **Vision for North Norfolk**

In 2036, residents and visitors to North Norfolk will enjoy a high quality of life. The District will have retained its distinct identity as a unique and attractive coastal and rural tourist destination and will have a diverse and thriving economy, with vibrant and appealing towns and villages which act as employment and service centres for their surrounding rural areas. Residents will have increased access to good quality affordable homes, a wider range of local higher skilled and better paid jobs, and good quality services and facilities close to where they live.

The towns of North Walsham, Fakenham and Cromer will have been the focus for a significant proportion of the required development. A mix of resource efficient and secure residential development will have been delivered to meet local needs including affordable housing, homes for the elderly and those with specialist accommodation needs. The necessary infrastructure and community facilities/services will be in place to support this growth. In the wider countryside, appropriate small-scale development will have been delivered where this meets local needs and supports the long-term sustainability of a settlement.

The quality of the natural and built environment, the Area of Outstanding Natural Beauty, the Norfolk and Suffolk Broads and their setting will have been protected and enhanced. The overall diversity and quality of North Norfolk's countryside and natural environment will have been maintained and the District's many Conservation Areas and Listed Buildings will have been conserved or enhanced. There will be better access to the countryside and green spaces for local communities. New development will have been provided and designed to minimise resource and energy use and minimise the risks arising from flooding and coastal erosion.

To achieve the Vision for North Norfolk the Plan contains 19 objectives:

- 1. Minimising the demand for resources and mitigating the impacts arising from climate change;
- 2. Facilitating the creation and maintenance of inclusive and environmentally sustainable communities, making the best and most efficient use of already developed land, buildings and natural resources;
- 3. Focusing larger scale development into areas where services will be available, where facilities can be supported, and where new development encourages use of a choice of sustainable travel modes;
- 4. Managing and adapting to the impacts of coastal erosion and flooding by restricting development in areas where it would expose people and property to risks and facilitating the replacement of buildings at risk;
- 5. Minimising water use, protecting water quality and minimising the impacts of air, land, light, and water pollution;
- 6. Protecting, conserving and enhancing the natural environment and valuing green infrastructure for the many functions it performs;

- 7. Contributing to the positive management of change in the historic environment, protecting, enhancing and maintaining the unique qualities and character of the District, the wider landscape and its designated and un-designated heritage assets;
- 8. Ensuring high quality design that respects its context;
- 9. Delivering the quantity of homes necessary to meet the assessed needs of the District;
- 10. Providing a variety of house types, sizes and tenures including affordable homes, homes suitable for the elderly, those with disabilities, and those requiring specialist forms of accommodation;
- 11. Encouraging high quality, sustainable, and climate change resilient design which makes the best use of improvements in technology;
- 12. Promoting and supporting economic growth, diversifying and broadening the economic base of the District, enabling inward investment and supporting the growth of existing businesses;
- 13. Promoting the vitality and viability of the District's town centres;
- 14. Promoting improved broadband connectivity;
- 15. Maximising the economic, environmental and social benefits of tourism;
- 16. Encouraging the creation of a network of accessible formal and informal green spaces;
- 17. Protecting and enhancing community facilities, existing infrastructure, services, and public transport;
- 18. Locating development so as to improve access to key services by public transport and facilitate increased walking and cycling;
- 19. Improving the accessibility and resource efficiency of new homes.

## 7.1. The Vision Statement

Overall the Vision Statement performs well against all the SA Objectives with no significant conflicts.

There is an emphasis placed upon recognising and maintaining a high quality of life and the District maintaining its distinct and attractive landscape and townscapes. There is an emphasis placed upon the need to create 'balanced and sustainable communities' where people want to live, work and visit which would positively fulfil many of the social SA Objectives, as creating such a place would include improving housing, community and tourist facilities, employment opportunities and would facilitate good quality affordable homes across the District.

The Vision Statement's focus for development on the main growth towns, local needs and affordable housing ensuring a diverse, good quality and affordable housing offer which provides choice and meets the needs of the aging community would benefit the social SA Objectives particularly SA Objective 12 'To ensure that everyone has the opportunity of a good quality, suitable and affordable home to meet their needs". Improved housing in North Norfolk would improve the living environment, accessibility and adaptability and deprivation which is particularly important as the across the District North Norfolk ranks particularly low on the barriers to housing and services in the indices of deprivation. Ensuring new housing is affordable, provides for the

elderly and aging population and provides adaptable dwellings for families would particularly benefit the District where people are often priced out of the housing market.

The Vision Statement's focus on providing the necessary infrastructure and community facilities/services in order to support growth and long term sustainability. This fulfils the SA Objectives relating to the investment and sustainable economy and the promotion of town centres and access to services. By seeking better access to the countryside and a well-connected network of green spaces the Vision Statement is also in line with sustainability objectives, noticeably SA7 & SA 10.

The Vision Statement is also strong on the natural environment and seeks to ensure that development does not have a significant detrimental impact, conserves and enhances The North Norfolk Area of Outstanding Natural Beauty (AONB), local character and distinctiveness and heritage assets along with ensuring climate change and flood risk is mitigated. However, it does not explicitly mention the need to protect and enhance biodiversity or protected sites within the District, notably the European sites. These are sites classed at Special Protection Areas, SPA's and Special Areas of Conservation. SAC's which fall under the EC Habitats Directive and form part of a wider European network (Natuta 2000) of high quality sites that make a contribution to conserving habitats and species considered most in need of protection at a European level. There are eight SAC's within/intersecting North Norfolk and three SPA's including the North Norfolk Coast and Norfolk Valley Fens. This is a particularly important issue due to the growth pressures and visitor impacts identified particularly in association with the North Norfolk Coast.

Although the Vision Statement mentions the diversity and quality of the District's countryside and natural environment being maintained, along with the conservation and enhancement of the District's conservation areas and listed buildings the Vision Statement does not specifically mention the District's strong biodiversity and landscape characteristics. It is recommended that there should be a clear commitment that ensures development protects and enhances the District's biodiversity, landscape and historical character along with ensuring development does not lead to any significant adverse effects on the District's European sites i.e. does not affect the integrity of the sites or species for which they are designated.

# 7.2. The Plan Objectives

Table 5- Compatibility of the Strategic Objectives against the SA Objectives

SA Objectives								9	Strate	gic Obj	ective	S							
	1	2	3	4	5	6	7	8	9	10	11	12	13	14	15	16	17	18	19
SA1: To promote the efficient use of																			
land, minimise the loss of undeveloped	./	./	./	2	./	./	./	./	./	2	./	2	_	_	2	./	Λ	./	./
land, optimise the use of previously	*	*	*		•	•	•	•	•		•	· ·	0	0	:	•	U	•	•
developed land (PDL), buildings and																			

										1	1				1				
existing infrastructure and protect the																			
most valuable agricultural land																			
SA2: To minimise waste generation and																			
avoid the sterilisation of mineral	$\checkmark$	✓	✓	0	$\checkmark$	0	0	?	$\checkmark$	?	✓	?	✓	0	?	0	✓	0	0
resources																			
SA3: To limit water consumption to the																			
capacity of natural processes and							_						_	_	_	_		_	
storage systems and to maintain and	✓	✓	✓	✓	✓	✓	0	3	✓	✓	✓	?	0	0	0	0	0	0	✓
enhance water quality and quantity																			
SA4: To continue to reduce																			
contributions to climate change and																			
mitigate and adapt against it and its	✓	✓	✓	✓	✓	$\checkmark$	0	$\checkmark$	?	?	✓	3	✓	?	?	✓	,	✓	<b>✓</b>
effects.																			
SA5: To minimise pollution and to																			
remediate contaminated land	✓	✓	✓	0	✓	0	0	0	3	0	✓	3	✓	0	0	0	✓	✓	✓
SA6: To protect and enhance the areas'																			
biodiversity and geodiversity assets																			
(protected and unprotected species and	✓	✓	✓	0	✓	$\checkmark$	0	0	?	0	✓	?	0	0	?	✓	0	0	0
designated and non-designated sites).																			
SA7: To increase the provision of green	✓	✓	✓	0	0	$\checkmark$	✓	✓	$\checkmark$	0	0	0	✓	0	✓	✓	✓	$\checkmark$	0
infrastructure			-																
SA8: To protect, manage and where																			
possible enhance the special qualities of																			
the areas' landscapes, townscapes and																		_	
seascapes (designated and non-	✓	✓	✓	✓	?	✓	✓	✓	?	?	✓	?	✓	?	✓	✓	?	0	?
designated) and their settings,																			
maintaining and strengthening local																			
distinctiveness and sense of place.																			
SA9: To protect, manage and where																			
possible enhance the historic	?	<b>√</b>	7	7	0	✓	✓	✓	?	?	<b>✓</b>	ý	Ģ	?	?	<b>√</b>	0	0	7
environment and their settings	•			•		•	•		•	•		•	•	•		•		U	•
including addressing heritage at risk																			
SA10: To maintain and improve the																			
quality of where people live and the	1	./	1	./	✓	<b>√</b>	0	<b>√</b>	<b>√</b>	<b>✓</b>	1	<b>✓</b>	<b>√</b>	1	1	./	./	./	<b>✓</b>
quality of life of the population by	•	•	•	•	•	•	U	•	•	•	•		•	•	•	•	•	•	•
promoting healthy lifestyles and access																			

to services, facilities and opportunities that promote engagement and a healthy lifestyle (including open space), including reducing deprivation and inequality.																			
SA11: To reduce crime and the fear of crime	0	✓	>	0	0	0	0	>	>	✓	✓	>	<b>✓</b>	0	0	>	✓	<b>\</b>	0
SA12: To ensure that everyone has the opportunity of a good quality, suitable and affordable home to meet their needs.	0	<b>✓</b>	✓	<b>√</b>	✓	✓	✓	✓	✓	<b>✓</b>	<b>✓</b>	✓	<b>✓</b>	✓	0	✓	<b>√</b>	<b>~</b>	<b>✓</b>
SA13: To encourage sustainable economic development and education/skills training covering a range of sectors and skill levels to improve employment opportunities for residents	<b>✓</b>	<b>✓</b>	<b>√</b>	<b>✓</b>	<b>✓</b>	<b>√</b>	0	<b>√</b>	<b>√</b>	<b>✓</b>	<b>✓</b>	<b>√</b>	<	<b>√</b>	<b>~</b>	0	<b>✓</b>	<	0
SA14: To encourage investment	✓	<b>✓</b>	✓	✓	✓	✓	✓	✓	✓	<b>✓</b>	<b>✓</b>	✓	✓	✓	✓	✓	✓	✓	✓
SA15: To maintain and enhance town centres.	<b>✓</b>	<b>✓</b>	<b>✓</b>	0	<b>✓</b>	<b>✓</b>	<b>✓</b>	<b>√</b>	<b>✓</b>	<b>✓</b>	<b>✓</b>	<b>√</b>	✓	<b>✓</b>	<b>✓</b>	<b>√</b>	<b>✓</b>	<b>✓</b>	<b>✓</b>
SA16: To reduce the need to travel and to promote the use of sustainable transport	✓	~	✓	0	<b>✓</b>	✓	0	?	✓	<b>✓</b>	<b>✓</b>	✓	✓	✓	<b>✓</b>	✓	<b>✓</b>	<b>✓</b>	0

# Key

- ✓ Objectives are compatible x Objectives are potentially incompatible 0 There is no link between the Objectives
- ? The link between objective is uncertain

# **Conclusion Appraisal of Local Plan Objectives and Vision**

Each of the Strategic Objectives were assessed against the SA Objectives in a compatibility matrix to determine their compatibility and to identify any potential areas where new Strategic Objectives need to be established or the existing ones clarified.

On the whole the Strategic Objectives and the SA Objectives complement each other - no conflicts were identified. However, some areas of uncertainty were identified against some Strategic Objectives where the link between the objectives remains uncertain.

Each SA indicator covers a broad spectrum of considerations and in some cases compatibility of the Local Plan objectives was assessed as uncertain. Promoting new housing, economic growth and infrastructure has the potential to adversely affect landscape and townscape character and the quality of heritage resources, biodiversity and land/waste resources. The extent of which is dependent on the exact locations and particular circumstances. In some areas there is no direct measurable correlation between the individual SA objective and the Local Plan objective. However, the strategic objectives of the plan should be taken as a whole and not individually and in this respect it is considered where there is some uncertainty the issues are adequately reflected through other strategic objectives.

As per the Vision Statement commentary it is recommended that the Strategic Objectives make reference to ensuring development does not affect the integrity of the District's European sites.

# 8. Appraisal of Policies and Proposals against Alternative Options

The Council has identified a range of policy development options and the policies and proposals contained in the First Draft Local Plan (Part 1) are just some of the options considered. The alternative options considered for each policy and proposal can be found in the First Draft Local Plan (Part 1) Alternatives Considered consultation document, which is published alongside the First Draft Local Plan (Part 1). The tables below summarise each topic area, the options identified, and the Council's rationale for taking forward the option or not.

The findings of the options appraisals and the comparison between options are presented in full in appendix B and D and sites appendix C and E

Alternatives should only be tested in the SA that are 'reasonable', realistic and relevant; which is largely at the discretion of the Plan making authority (and aided by stakeholders and public consultation). To be reasonable and to inform a meaningful appraisal process, alternatives therefore need to possess the following characteristics:

- They relate to the objectives of the Plan being prepared i.e. they are a potential way of achieving the Plans objectives;
- They are discrete ways of delivering a policy and not part of a 'menu' of different policy measures that could be included in a range of policy approaches;
- They are not unrealistic or undeliverable;
- They provide sufficient detail to allow for an objective appraisal to be undertaken.

In some cases, no other reasonable option has been identified other than rely on the national policy and guidance, which by its very nature guides development towards sustainable solutions as a whole. Where this has been the case the option has been appraised based on the specific policy area. In some cases, it is not considered that there is a reasonable alternative to the approach proposed, as the NPPF expects Local Plans to set out the approach and does not provide an appropriate policy criterion to consider development proposals against. In such cases it is considered that reliance on the NPPF is not sufficient to allow for an appraisal of an alternative as it would result in an uncertain outcome in terms of performance against the local sustainable alternatives. As such, in these circumstances no alternative option has been considered.

# 8.1. Appraisal of Policies Against Alternative Options

Policy SD 1 – Presumption in favour of sustainable development

Preferred Approach	Why it is preferred
Introduce Policy SD1 to ensure that development proposals comply with the provisions of up to date policies and that the presumption in favour of sustainable development is applied if the Plan becomes out of date.	National Planning Policy requires that decisions on planning applications are reached in accordance with up to date policies in Development Plans. Where policies are out of date the presumption in favour of sustainable development should be applied in accordance with paragraph 11 of the NPPF. Policy SD1 confirms how decisions on planning applications will be reached including in those circumstances where specific policies of the Plan are judged to be out of date.
Alternative Option	Why it is not preferred
SD 1A - Rely on national policy and guidance.	The approach is positively prepared and supports the delivery of sustainable growth in line with that envisaged in the NPPF. This option would result in a policy gap. It

would not enable the Council to clarify how it responds
to the local circumstances in relation to sustainable
development.

# Policy SD 2 - Community-Led Development

Preferred Approach	Why it is preferred
Introduce Policy SD2 to make clear that the Council will support community led developments including in some circumstances where development proposals may not comply with other adopted Policies.	National Planning Policy is supportive of measures which allow local communities to take more control over developments in their areas. A degree of flexibility in the application of District wide policies will allow communities to develop local solutions to local problems.
Alternative Option	Why it is not preferred
SD 2A - Rely on national policy and guidance.	Whilst the NPPF is supportive of community planning and preparation of Neighbourhood Plans the policy seeks to go further and define local criteria.

Policy SD 3 - Settlement Hierarchy

Preferred Approach	Why it is preferred
Settlement growth and expansion - A distribution of growth	The Selected Settlements have the broadest range
which focuses larger scale proposals firstly in, and then	of day to day services, jobs and facilities so that
around, the District's larger settlements and in particular	locating new development in these locations will
those which provide the broadest range of day to day	help to retain, enhance and make efficient use of
services. The scale of growth in each location to be	these.
determined by consideration of need, constraint and	2. Development in these locations will enable
capacity.	residents to choose to access services and facilities
	by walking, cycling and by public transport and
The preferred approach also allows for modest growth in a	hence help reduce the need to travel by car.
selection of smaller villages and retains the potential for	3. These locations have high levels of need for
rural exceptions development to deliver affordable homes.	affordable homes and allowing development here
	will enable the delivery of more affordable homes
Designated landscapes, flood risk areas, coastal erosion	where they are most needed.
constraint areas, important wildlife habitats and the wider	4. Development in these areas will maximise the use of
countryside are not preferred locations for development	existing infrastructure and allow infrastructure
unless a specific justification applies.	providers to plan for new facilities in the most
	efficient way.
	5. Focusing growth close to areas which are already
	built up will help to preserve the rural character of
	the District.
	Allowing development within the built up areas of the
	Selected Settlements will prioritise the development of
	previously developed land (brownfield sites).
Alternative Options	Why they are not preferred
SD 3A - Build a single large new settlement somewhere	1. A distribution of development across the District
in the District.	is more likely to address needs close to where
	they arise.
	2. In order to address the housing needs of the
	District around 4,500 will need to be built on
	allocated sites. Such a scale of growth is too small
	to support the range of services necessary to
	render a new settlement sustainable. Such a
	settlement is highly likely to rely on services and
	jobs elsewhere in the District so would
	substantially increase commuting, probably by
	car. A new settlement is not justified by the scale
	of housing growth requirement.
	3. No suitable site has been suggested or identified.
	55
	No evidence that such a proposal would be deliverable or would result in sustainable growth.

SD 3B - Rural Dispersal - Allow more development in the	1. The majority of housing need arises in larger
smaller villages and rural area of North Norfolk.	settlements
	2. Dispersed growth would increase unsustainable
	travelling
	3. A dispersed pattern of growth may risk the
	delivery of sufficient homes with an excessive
	reliance on smaller development proposal for
	which there is currently limited capacity with the
	development industry to deliver.
	4. Risks unacceptable impacts on character of
	settlements and the countryside and
	environment
	5. Does not make efficient use of existing services
	6. Less likely to deliver any substantive
	improvements in supporting infrastructure
SD 3C - Settlement expansion with alternative	The Council has carefully considered the distribution of
distributions between places. Multiple options could be	proposed growth having regards to a range of
considered with greater or lesser quantities of growth in	considerations including the need for development,
individual settlements.	particularly affordable homes, capacity of places to
	support growth having regard to key infrastructure, services,
	and jobs and the impacts of environmental constraints
	such as landscape, flooding and wildlife impacts.

Policy SD 4 - Development in the Countryside

Preferred Approach	Why it is preferred
Limit growth within a designated countryside policy area whilst allowing for types of development which help to sustain the rural economy or require a rural location.	The proposed approach reflects the NPPF. It recognises the 'intrinsic character' of the countryside and the positive contribution it makes to well-being, tourismand wildlife. It takes account of the comparative lack of services, jobs and facilities in much of the rural area but nevertheless allows for forms of growth which will help to sustain the vitality and viability of rural communities. Developments which are dependent upon a 'countryside' location are supported.
Alternative Option	Why it is not preferred
SD 4A - Allow for more growth in the Countryside Policy Area including the building of new homes in a more extensive range of locations.	Such an approach runs the risk of undermining the sustainability of the District. It would increase the amount of new building in often remote areas, result in additional commuting to jobs, services and facilities, and risks undermining the rural character of the District.

Policy SD 5 - Developer Contributions & Viability

Preferred Approach	Why it is preferred
Adopt an updated policy approach with	This option would take the opportunity to review and
amended/updated criteria and guidance that provides	update the existing approach reflecting current evidence
more clarity around developer contributions and	and circumstances and allow for greater transparency
introduces new guidance on viability.	regarding decision making process reflecting local
	circumstances. It also allows the Council to specify
	requirements that will be placed on an applicant in terms of
	the type of evidence that will be needed to support any
	planning application. Not having a policy approach would
	result in an uncertain outcome and be a missed opportunity
	to include a clear approach.
Alternative Option	Why it is not preferred
N/A	It is not considered that there is a reasonable alternative
	to the approach proposed. The NPPF requires the Council
	to consider viability and set out the strategic approach to
	infrastructure delivery in order to ensure that
	developments are well supported and that there is

transparency in the process. As such the approach is in
line with that envisaged in the NPPF, adds local
distinction and is positively prepared. Not setting out
such a policy would result in an uncertainoutcome.

Policy SD 6 - Provision & Retention of Local Facilities & Services

Preferred Approach	Why it is preferred
Adopt a new policy with amended/updated criteria and guidance resulting in the replacement of existing Core Strategy policy CT 3.	This option would take the opportunity to review and update the existing approach into a single policy reflecting current evidence and circumstances and allow for greater transparency regarding the decision making process. Retaining existing community facilities, particularly where few are available, is an important dimension of ensuring the vitality and sustainability of communities, helping to support community cohesion which in turn can benefit health and well-being and in some cases help to deliver skills and education and delivery of improved health provision.
Alternative Option	Why it is not preferred
SD 6A - Not to introduce a policy and instead rely on national policy and guidance.	This option would not enable the Council to make informed decisions regarding the loss of a community facility as there would be no ability to apply any local criteria or guidance to guide such decisions.

#### Policy SD 7 - Renewable Energy

Preferred Approach	Why it is preferred
Introduce a new policy for renewable energy development.	This option would provide a positive strategy to promote renewable energy, which complies with the NPPF and
development.	helps to increase the use and supply of renewable and low
	carbon energy and heat.
Alternative Option	Why it is not preferred
SD 7A - Devolve the identification of suitable areas for onshore wind to neighbourhood planning groups and not to restrict wind energy development to areas outside of those classed as high sensitivity in the LSS.	This would ensure local communities have the opportunity to be fully engaged. This option would however represent a missed opportunity to provide a positive strategy to promote renewable energy to address the District as a whole. There is currently a small take up of neighbourhood plans and therefore would provide limited wind energy opportunities.

Policy SD 8 - Fibre to the Premises (FTTP)

Preferred Approach	Why it is preferred
To introduce a policy that supports and delivers the provision of Full Fibre to the Premises.	The Government position and National Planning Policy suggests than planning policies should be proactive in providing for the delivery of telecommunications infrastructure. NPPF paragraph 112. Advanced, high quality and reliable communications infrastructure is essential for economic growth and social well-being. Planning policies and decisions should support the expansion of electronic communications networks, including next generation mobile technology (such as 5G) and full fibre broadband connections. Policies should set out how high quality digital infrastructure, providing access to services from a range of providers, is expected to be delivered and upgraded over time; and should prioritise full fibre connections to existing and new developments (as these connections will, in almost all cases, provide the optimum solution). The approach provides clarity and certainty as

	to the requirements expected in this policy area.
Alternative Option	Why it is not preferred
N/A	It is not considered that there is a reasonable alternative to the approach proposed. The NPPF provides general support for this policy area. Government guidance and National Policy states that the delivery of FTTP should be a priority. By not requiring a specific level of provision, the application of no policy would represent a missed opportunity to have a local policy that fully reflects the NPPF and Government strategy and result in piecemeal provision.

Policy SD 9 - Telecommunications Infrastructure

Preferred Approach	Why it is preferred
To introduce a policy to support the provision and improvement of telecommunications infrastructure including the necessary policy controls on sharing, siting and appearance.	The Government position and National Planning Policy suggests than planning policies should be proactive in providing for the delivery of telecommunications infrastructure. NPPF paragraph 112. Advanced, high quality and reliable communications infrastructure is essential for economic growth and social well-being. Planning policies and decisions should support the expansion of electronic communications networks, including next generation mobile technology (such as 5G) and full fibre broadband connections. Policies should set out how high quality digital infrastructure, providing access to services from a range of providers, is expected to be delivered and upgraded over time; and should prioritise full fibre connections to existing and new developments (as these connections will, in almost all cases, provide the optimum solution). The approach would see the consideration of people's digital connectivity and that of wider environmental considerations in areas of sensitivity.
Alternative Option	Why it is not preferred
SD 9A - To introduce a policy that supports the provision of telecommunications infrastructure but does not have policy controls on sharing, siting and appearance.	National Policy suggest that certain controls should be put in place to ensure that the number of masts should be kept to a minimum and masts and equipment should be sympathetically designed.
	NPPF paragraph 113. The number of radio and electronic communications masts, and the sites for such installations, should be kept to a minimum consistent with the needs of consumers, the efficient operation of the network and providing reasonable capacity for future expansion. Use of existing masts, buildings and other structures for new electronic communications capability (including wireless) should be encouraged. Where new sites are required (such as for new 5G networks, or for connected transport and smart city applications), equipment should be sympathetically designed and camouflaged where appropriate. Not including local criteria for consideration would be a missed opportunity to reflect local considerations in decision making.

Policy SD 10 - Flood Risk & Surface Water Drainage

Preferred Approach	Why it is preferred
The policy approach sets specific requirements for	This option has positive impacts with regard to
determining planning applications and emphasises new	environment and natural resources, enables the council
guidance and practices in relation to the management	to adopt a policy that sets out the preferred approach to

and reduction of flood risk and surface water disposal.	management of surface water disposal emphasising current, newandlocalguidance and practices in relation to flood risk and surface water management.
Alternative Option	Why it is not preferred
SD 10A - Rely on national policy and guidance.	This option could mean decisions are made that do not fully reflect the local context and circumstances, having a neutral impact on local sustainability indicators. Reliance on such an approach is a missed opportunity to adopt a policy that sets out how flood risk and surface water should be managed locally. Uncertainty may result if national policy be altered.

#### Policy SD 11 - Coastal Erosion

Preferred Approach	Why it is preferred
Introduce a policy to reduce the risk from coastal change.	This option would comply with the NPPF; make clear what development will be appropriate in the risk area, it would introduce a positive approach to development that may have a social or economicbenefittoaffected coastal communities and the introduction of a requirement for applications to be accompanied by a Coastal Erosion Vulnerability Assessment will ensure an applicant is fully aware of the risks of coastal change and this will be addressed in an application. In addition, this option will ensure new development is future-proofed for the impact of coastal change.
Alternative Option	Why it is not preferred
SD 11A - Introduce a policy to reduce the risk from coastal change. "In the Coastal Change Management Area new development, or the intensification of existing development or land uses, will not be permitted, except where it can be demonstrated that it will result in no increased risk to life or significant increase in risk to property.	This option is considered less positive than the preferred option and does not address the perceived blight to coastal communities. This option does not give consideration of coastal change on development which may be affected by such change but is located outside a designated Coastal Change Management Area.
In any location, development proposals that are likely to increase coastal erosion as a result of changes in surface water run-off will not be permitted."	

#### Policy SD 12 - Coastal Adaptation

Preferred Approach	Why it is preferred
Introduce a policy to assist with coastal adaptation.	This option complies with the NPPF. It will enable coastal adaptation and roll-back of affected communities so that relocation is permitted not only on sites well-related to the settlement from which the property is moving, but also to allow for development adjacent to selected settlements to allow for a wider site search.
Alternative Option	Why it is not preferred
SD 12A - Notto introduce a policy to assist with coastal adaptation and instead rely on National policy and guidance.	This option does not comply with the NPPF. It does not enable properties at risk to address the problem of loss through coastal erosion. Does not provide support to coastal communities. The option is a missed opportunity to have a locally informed policy.

## Policy SD 13 - Pollution & Hazard Prevention and Minimisation

Preferred Approach	Why it is preferred
To provide a policy to minimise and where possible	This option complies with the NPPF and will ensure that
reduce, all emissions and other forms of pollution	all types of pollution are given due weight in the

includinglight and noise pollution and ensure no	determination of development proposals.
deterioration in waterquality.	
Alternative Option	Why it is not preferred
SD 13A - Not to provide a policy and to instead rely on	Reliance on the NPPF which provides an overarching
National policy and guidance.	approach and is supportive does not provide a specific
	criterion to base decisions around in this policy matter
	and as such could lead to inconsistent decision making
	and would result in difficulty ensuring that development
	proposals minimise pollution of the environment.

#### Policy SD 14 - Transport Impact of New Development

Preferred Approach	Why it is preferred
To introduce a policy to ensure that the public highway remains safe and convenient to use for all road users.	The preferred option policy approach will ensure that development proposals achieve a suitable connection to the highway that is safe for pedestrians, cyclists and occupants of vehicles. The preferred policy option will ensure that road safety is not jeopardised by allowing proposals that would generate levels of traffic beyond the capacity of the surrounding road network. This policy approach is in-line with paras 102 to 111 of the NPPF
Alternative Option	regarding promoting sustainable transport.  Why it is not preferred
SD 14A - Not to introduce a policy and instead rely on National policy and guidance.	The option is a missed opportunity to have a locally informed policy that reflects the principles of the NPPF and would result in difficulty in ensuring that development proposals promote sustainable transport. Reliance on National policy could not ensure that proposals wouldn't have significant transport implications.

#### Policy SD 15 - Parking Provision

Preferred Approach	Why it is preferred
Introduce a policy to ensure the provision of adequate vehicle and cycle parking within new developments and	The preferred approach will allow the Council to ensure that the parking needs of a rural district with limited
the protection of designated and existing public car	availability of public transport are met in a manner that
parks.	contributes to overall design quality and supports
	sustainable transport options.
Alternative Option	Why it is not preferred
SD 15A - Not to introduce a policy and instead rely on National policy and guidance.	This option could result in insufficient parking provision leading to inappropriate parking on streets and verges and highway safety problems. It would also result in reduced choice of transport options (e.g. a lack of secure facilities for cycle parking would discourage cycle usage) and could have a negative impact on the attractiveness of the District as a tourism destination.

## Policy SD 16 - Electric Vehicle Charging

Preferred Approach	Why it is preferred
Introduce a policy to require the specific provision of	The NPPF, reflecting Government strategy of steering a shift
electric vehicle charging infrastructure in new	to new cars and vans being effectively zero emission by
developments.	2040, requires at Paragraph 110 that development should
	"be designed to enable charging of plug-in and other ultra-
	low emission vehicles in safe, accessible and convenient
	locations". In addition Paragraph 105 states that if setting
	local parking standards then polices should take into
	account "the need to ensure an adequate provision of
	spaces for charging plug-in and other ultra-low emission
	vehicles".

	The Councils preferred approach is to require specific levels of provision in residential and non-residential developments. This option will provide an important delivery mechanism to support the Government's strategy and will assist in mitigating the impacts of climate change through reducing transport associated carbon emissions.
Alternative Option	Why it is not preferred
SD 16A - Introduce a policy that supports the provision of electric vehicle charging infrastructure.	By not requiring a specific level of provision, this option would represent a missed opportunity to have a local policy that fully reflects the NPPF and Government strategy. It
Alternative Policy	would result in piecemeal provision and would have a
"Development proposals will, where practical, promote the use of low carbon vehicles, including electric vehicles and other alternative low-carbon fuel technology, to reduce the carbon emissions resulting from the development."	negative impact on the Plan's sustainable development objectives.

Policy SD 17 - Safeguarding Land for Sustainable Transport

Preferred Approach	Why it is preferred
To introduce a policy that safeguards land for sustainable	The likely availability and use of public transport is a very
transport use, in particular the former railway track beds and railway land for potential future use as sustainable transport corridors.	important element in determining planning policies designed to reduce the need for travel by car. To this end, national policy requires local planning authorities to explore the potential, and identify any proposals, for improving public transport by rail, including the reopening of rail lines. Such routes could also provide walking and cycle routes as an interim measure prior to the introduction of rail services. This policy recognises the importance of safeguarding land for sustainable transport uses.
Alternative Option	Why it is not preferred
SD 17A - Not to introduce a policy and instead rely on National policy and guidance.	Although National policy is clear on promoting sustainable transport uses there is no direct policy on safeguarding land for sustainable transport uses. Reliance on National policy would not safeguard the specific areas as defined in the policy.

Policy ENV 1 - Norfolk Coast Area of Outstanding Natural Beauty & The Broads National Park

Preferred Approach	Why it is preferred
Provide a policy to ensure appropriate protection is given	This option will accord with the NPPF by providing a
to the conservation and enhancement of the special	positive strategy and ensuring great weight is given to
qualities of the Norfolk Coast Area of Outstanding	the conservation and enhancement of the District's
Natural Beauty and The Broads National Park.	national landscape designations.
Alternative Option	Why it is not preferred
EVN 1A - Not to provide a policy and to instead rely on	This option would not comply with the NPPF
National policy and guidance.	requirement for local plans to set out a positive strategy
	and would not allow for the principles and objectives of
	the specific areas' management plans to be given
	appropriate weight in the decision making process.

Policy ENV 2 - Protection and Enhancement of Landscape & Settlement Character

Preferred Approach	Why it is preferred
To provide a policy to ensure protection of the	This option will accord with the NPPF requirement that
distinctive landscape character, qualities and sensitivities	planning policies protect and enhance valued landscapes
of the area.	commensurate with their quality as identified in the
	development plan.

Alternative Option	Why it is not preferred
ENV 2A - Not to provide a policy and to instead rely on	This option would represent a missed opportunity to
National policy and guidance.	ensure that development proposals and decisions reflect
	on the distinctive character, qualities and sensitivities of
	the area in relation to the protection and enhancement of
	landscape character and settlement character.

#### Policy ENV 3 - Heritage & Undeveloped Coast

Preferred Approach	Why it is preferred
Introduce a policy to protect the undeveloped character and appeal of the North Norfolk coast.	This option will accord with Government policy and will provide protection against the wider impact of general development, additional transport and light pollution on the distinctive coastal area.
Alternative Option	Why it is not preferred
ENV 3A - Not to provide a policy and instead rely on National policy and guidance.	There would be no locally specific policy protection for the undeveloped and heritage coast. Decision making could be inconsistent and the character of the coastal area could be eroded.

#### Policy ENV 4 - Biodiversity & Geology

Preferred Approach	Why it is preferred
To provide a policy to protect and enhance biodiversity	This option will accord with the NPPF requirements for the
and geodiversity.	protection and enhancement of biodiversity and
	geodiversity, will assist the Council in their statutory duty
	to have regard to the purpose of conserving biodiversity
	and will align with the Government's stated ambition for
	development to deliver a biodiversity net gain.
Alternative Option	Why it is not preferred
ENV 4A - Not to provide a policy and to instead rely on	Reliance on the NPPF provides an overarching approach
National policy and guidance.	but does not allow decisions to be informed by local
	priorities and would represent a missed opportunity to
	embed the principle of environmental net gain into
	development. Not to provide a policy would not accord
	with the NPPF principles.

#### Policy ENV 5 - Green Infrastructure

Preferred Approach	Why it is preferred
To introduce a policy to protect, provide and enhance green infrastructure linking to the GI Position Statement.	This option complies with National Policy. The delivery of supporting green infrastructure evidence is in line with NPPF paragraph 20: To assist in planning positively for green infrastructure local planning authorities may wish to prepare an authority-wide green infrastructure framework or strategy. This should be evidence-based by, for example, including an assessment of current green infrastructure provision that identifies gaps in the network and the components and opportunities for improvement. The approach identifies specific place based opportunities for enhancement reflecting local requirements.
Alternative Option	Why it is not preferred
ENV 5A - Not to introduce a policy and instead rely on National policy and guidance.	This option would represent a missed opportunity to have a local policythatfullyreflectsthe NPPF Government strategy and identified local priorities. This option would not positively provide for green infrastructure in the District and would have a negative impact on the Plan's sustainable development objectives.

## Policy ENV 6 - Trees & Hedgerows

Preferred Approach	Why it is preferred
To introduce a new policy to provide specific protection	This option will accord with the NPPF and will ensure
for trees and hedgerows.	that the preference will be for existing natural features to
	be incorporated into development schemes rather than
	being lost.
Alternative Option	Why it is not preferred
ENV 6A - Not to introduce a policy and to instead rely on	This option would result in reliance on other polices in the
other policies in the local plan, legislation and National	plan and statutory protections to protect these important
policy and guidance.	natural features. This would be a missed opportunity to
	require developers to demonstrate why a loss of natural
	features is necessary for their proposal and to set out
	what the Council consider would be adequate
	replacement provision where loss is demonstrated to be
	unavoidable.

#### Policy ENV 7 - Open Space & Local Green Spaces

Preferred Approach	Why it is preferred
Introduce a new policy to protect and enhance existing	The preferred approach seeks to ensure that new
open space, including Education and Formal Recreation	qualifying developments support the creation of new and
Areas andto support the creation of new Open Spaces,	enhanced open space including Education and Formal
based on local defined requirements and their protection	Recreation Areas based on an identified up to date local
including Local Green Spaces.	need and protects existing Open Land Areas and Local
	Green Spaces. All of which will make an important
	contribution to the health and well-being of communities
	and can provide a range of benefits including for
	biodiversity, mitigating flood risk, carbon storage, food
	production and for visual amenity. The approach allows
	for the protection of these spaces whilst allowing
	improvements to their recreational and / or
	environmental value.
Alternative Option	Why it is not preferred
ENV 7A - Relyonnational policy, standards and guidance.	Given the importance of open space, including Education
	and Formal Recreation Areas (as identified within,
	amongst others, the NPPF, PPG (2014) and the Interim
	North Norfolk Draft SA Scoping Report (2018)), it is clear
	that there should be clear, locally distinctive policies for
	developers and communities in respect of the protection
	and provision of open space. Not having a specific policy
	would lead to a reliance on the interpretation,
	justification and application of a multiple of standards on
	a case by case basis of multiple standards such as those
	put forward by Fields in Trust and or the Accessible
	natural Greenspace Stands (ANGST), rather than the
	application of locally derived requirements designed to
	address deficiencies.

#### Policy ENV 8 - Public Rights of Way & Access

Preferred Approach	Why it is preferred
Introduce a new policy to protect, enhance and promote public rights of way and access and allow the creation of a continuous route around the coast.	The preferred approach specifically seeks to ensure development proposals take account of the wider connectivity to the surrounding area, improving access to the valued rural landscape and coastal areas, while at the same time protecting designated rights of way making a positive contribution towards improving health and wellbeing and the wider provision of open space and green infrastructure. It also contributes towards the aim of enabling people to walk the whole of the English Coast and

	the District's tourism.
Alternative Option	Why it is not preferred
ENV 8A - Rely on national policy and guidance.	This option would result in reliance on other policies in
	the Plan and statutory guidance in promoting wider
	connectivity and represent a missed opportunity to
	embed important local considerations into policy. It
	would result in a policy position that remains silent on
	how the council would consider proposals where there is
	an opportunity to improve wider access to the
	surrounding area and connection to public rights of way.

## ENV 9 - High Quality Design

Preferred Approach	Why it is preferred
Introduce a North Norfolk specific design policy setting out	The Council's preferred approach is a North Norfolk
local design standards.	specific design policy setting out high quality local design
	standards that all proposals should have regard to. Further
	to this, and In line with Paragraph 130 of the NPPF, the
	Council is currently producing a Design Guide
	Supplementary Planning Document (SPD). A specific North
	Norfolk Design Policy allows for reference to be made to
	the Design Guide. The result of this will be that the
	Council can ensure that new development is of a high
	quality design, achieving many of the essential wider
	aims and objectives under the umbrella of achieving
	sustainable development.
Alternative Option	Why it is not preferred
ENV 9A - Not to introduce a policy and instead rely on	This option would not allow the Council to deliver
National policy and guidance.	development that is of a high quality design in line with
	the NPPF and its vision and expectations. Furthermore,
	having no policy within the plan reduces the ability to
	refer to the emerging North Norfolk Design Guide SPD.
	The result of not having a policy within the plan will lead
	to the potential that development of poor quality design
	with no regard to local design standards, character and
	local community aspirations.

#### ENV 10 - Protection of Amenity

Preferred Approach	Why it is preferred
Introduce a new policy to protect amenity for all residents in the District.	The preferred approach seeks to ensure that all residents benefit from a high standard of amenity. This approach will lead to development having greater respect for amenity of existing residents and residents of new development, with positive impacts upon quality of life and well-being.
Alternative Option	Why it is not preferred
ENV 10A - Not to provide a policy and to instead rely on National policy and guidance.	This option would not allow the Council to apply high standards in regards to the amenity of residents. This could lead to developments of poor quality design, leading to poorer living conditions for residents of the District, with negative impacts on the quality of life and well-being. The NPPF contains insufficient detail to ensure that the potential amenity impacts of development are properly considered.

## ENV 11 - Protecting & Enhancing the Historic Environment

Preferred Approach	Why it is preferred
To introduce a policy that ensures a positive approach to	This option complies with the NPPF and will ensure that

the conservation and enhancement of the historic	the Council assesses proposals affecting heritage assets
environment.	in a manner commensurate with the type of asset
	involved and the level of harm that would result.
Alternative Option	Why it is not preferred
ENV 11A - Not to provide a policy and to instead rely on	The option is a missed opportunity to have a locally
National policy and guidance.	informed policy that reflects the principles of the NPPF
	and would result in difficulty ensuring conservation and
	enhancement of the District's historic environment.

Policy HOU 1 - Housing Targets for Market & Affordable Homes

Preferred Approach	Why it is preferred
Set the draft housing target at between 10,500 and	The National Planning Policy Framework requires that
11,000 dwellings of which 2,000 will be affordable homes.	Local Plans address all housing needs. The evidence
	suggests that around 8,000 dwellings will be required to
	address demographic growth projections. National policy
	requires that an uplift is applied to this figure as a
	measure to help address dwelling affordability. Set at
	between 10,500 and 11,000 dwellings there is a good
	prospect of providing sufficient homes, including
	affordable homes to address existing and newly arising
	needs. The approach taken to determining the draft
	target complies with the National Guidance and will
	ensure that sufficient homes are built in accordance with
	the NPPF.
Alternative Options	Why they are not preferred
HOU 1A - Set the overall housing target at 8,000	This figure would address the housing requirement based
dwellings.	solely on population and household growth projections
	but would not comply with the National Planning Policy
	Framework. If set at this level it is possible that
	insufficient homes would be built to satisfy existing and
	newly arising need and that only 1,600 affordable homes
	would be provided, which is below the 2,000 which the
	evidence indicates are likely to be required. If insufficient
	homes are built to meet identified needs this may result
	in further upward pressure on house prices and increase
	problems of dwelling affordability in the District.
HOU 1B - Set the overall housing target at 12,000	There is no evidence that this number of dwellings are
dwellings.	required in North Norfolk. Setting a target at this level
	runs the risk of unsustainable consequences as it would
	necessitate the release of substantially more greenfield
	sites for development. There is no evidence that such a
	target could be deliverable over the plan period.

#### Policy HOU 2 - Housing Mix

Preferred Approach	Why it is preferred
Introduce a housing mix policy which requires set	The mix of homes required and the threshold set in the
proportions of affordable, self-build, and specialist elderly	policy have been carefully considered to ensure that what
accommodation in a mix of unit sizes based on the	will be delivered closely matches the evidence of need,
evidence of need.	will provide for mixed inclusive communities, whilst
	retaining a degree of flexibility.
Alternative Option	Why it is not preferred
HOU 2A	Such an approach would not comply with the NPPF which
	requires that policies should identify the size, type and
	tenure of homes required for different groups in the
	community. It runs the risk that the right types of homes
	would not be provided and needs would not be
	addressed. The approach would rely on the NPPF and as
	such the threshold for affordable housing would be
	based on the definition of major development rather
	than the lower threshold allowed through the
	designation of North Norfolk as a Rural Area under

section 157(1) of the Housing Act 1985.

#### Policy HOU 3 - Affordable Homes in the Countryside

Preferred Approach	Why it is preferred
Rely on a rural exception Policy to address Local Housing	The approach allows for modest schemes of affordable
Needs.	homes which are designed to meet locally identified needs
	with controls over scale and location to ensure that
	potential impacts are managed and access to services is
	maintained. The approach also adds detail to the NPPF by
	clarifying the circumstances where cross market subsidy
	for affordable housing would be allowed.
Alternative Option	Why it is not preferred
HOU 3A - Rely on national Policy and Guidance.	This approach would not support rural communities in
	addressing local needs for affordable homes. Reliance on
	the NPPF which provides an overarching approach and is
	supportive of affordable homes as exception sites does
	not provide a specific criterion to base decisions around in
	this policy matter and as such could lead to inconsistent
	decision making. This option would result in a policy gap. It
	would not enable the Council to apply a policy in terms
	of how it responds to the local circumstances.

#### Policy HOU 4 - Agricultural & Other Key-Worker Accommodation

Preferred Approach	Why it is preferred
Introduce a specific policy that seeks to address agricultural and other key workers accommodation that provides clarity and a decision making framework.	The approach provides for modest proposals that demonstrate essential accommodation need in association with the use of land foragriculture, forestry and other key worker requirements, reflecting local circumstances. It provides a framework and clarity over the District for decision making purposes scoring well in relation to relevant sustainability issues for North Norfolk.
Alternative Option	Why it is not preferred
HOU 4A - Rely on national Policy and Guidance.	The approach would not support the local circumstances and rural nature of employment In North Norfolk. The approach would be a missed opportunity to have a locally informed policy that reflects the principles of the NPPF.

#### Policy HOU 5 - Gypsy, Traveller & Travelling Showpeople's Accommodation

Preferred Approach	Why it is preferred
Rely on a criteria based policy approach that reflects local need and circumstances on a case by case basis.	This approach will meet the requirement to provide a positive policy context to address any newly arising needs over the Plan period in relation to the locally assessed need requirements, whilst ensuring that any proposed sites are well related to settlements and services and proposals minimise any adverse impacts. The approach scores well against the relevant social objectives of the sustainability appraisal.
Alternative Option	Why it is not preferred
HOU 5A - Allocate specific sites to address the identified deed.	The need for new pitches over the Plan period is identified as very modest and arises mainly from those families already resident in the District. Intensification and expansion of existing sites is likely to be the most appropriate approach. Given the small amount of identified need the allocation of one or more specific sites would be a disproportionate approach.

Policy HOU 6 - Replacement Dwellings, Extensions & Annexed Accommodation

Preferred Approach	Why it is preferred
Introduce a policy which seeks to control the impacts of	These types of proposal can individually and cumulative
replacement dwellings on character, landscape and	have significant impacts of the character of an area. The
townscape (amenity and design considerations are dealt	suggested policy seeks to control the potential negative
with by Policies EVN9 and 10. Proposed policy requires	impacts of such development whilst allowing for
'no material increase inimpact'.	individual site circumstances to be considered.
Alternative Options	Why they are not preferred
HOU 6A - Introduce a policy which does not seek to impose	There are a wide range of situations where extension and
any size controls over replacement dwellings or house	replacement dwellings may be proposed and any policy
extensions and/orinclude more definitive criteria within	needs to be sufficiently flexible to allow for individual
the policy such as only allowing % increases in size or	circumstance to be considered. The use of fixed % or
proportions of plot coverage.	proportions within policies would not allow for the
	individual merits of proposals to be taken into account.
HOU 6B - Retain the existing policy approach in the Core	The size of an existing building on a site is only one of a
Strategy which limits the size of extensions and	number of factors to be taken into account. A more
replacement dwellings with reference to the size of	flexible approach which is focused on the potential
existing buildings on the site. Applies in Countryside	impacts of development rather than a specific size limit is
policy area only.	favoured and would allow for each proposal to be
	assessed on its individual merits.

Policy HOU 7 - Re-use of Rural Buildings in the Countryside

Preferred Approach	Why it is preferred
Allow the re-use (conversion) of good quality buildings	The policy recognises that the re-use of existing buildings
for alternative uses including residential conversion.	for a range of uses including residential conversion can contribute towards addressing development needs in a sustainable way. The policy aims to ensure that existing uses are not displaced, that proposals are for conversion rather than the erection of replacement buildings, and that conversion schemes protect character. The approach is responsive to local circumstances and provides a framework for decisions.
Alternative Option	Why it is not preferred
HOU 7A - Not allow the re-use of existing buildings in the countryside or limit the locations where such re-use would be acceptable.	Such an approach would not be consistent with the National Planning Policy Framework or the allowances to re-use some buildings without the need to secure planning permission. It would fail to make efficient use of existing buildings and may increase the need to release green field site for new development. For some buildings ensuring that they are used productively may represent the best way to secure their long term maintenance.

#### Policy HOU 8 - Accessible & Adaptable Homes

Preferred Approach	Why it is preferred
Introduce the new optional building regulations in	This option enables the Council to seek to address and
relation to accessibility and adaptability.	help meet the needs of a rapidly aging population,
	increase the proportion of housing stock that could be
	considered accessible and adaptable. It helps to provide a
	decent well designed home suitable to the needs of the
	District's demographic, improving health and well-being,
	contributing to mixed inclusive and sustainable
	communities and adapting needs.
Alternative Option	Why it is not preferred
HOU 8A - Do not introduce the optional standards.	The option would not allow the Council to seek to meet
	the housing needs of the District. It would result in less
	housing options being available with increased costs
	associated with adaptation. There would be more people
	living in unsuitable homes, increased risk of health issues

and negative impacts on the quality of life, well-being
and the costs of public health and social care.

#### Policy HOU 9 - Minimum Space Standards

Preferred Approach	Why it is preferred
Introduce the new optional described space standards.	This option enables the Council to seek to address the housing needs of the District's population. The size and layout of new dwellings have an important influence on health and well-being as well as future adaptability and with the aging population in North Norfolk is an important consideration for the Local Plan. The option allows the Council to seek to increase the dwelling sizes in relation to property sizes where there is the greatest need, ensuring that properties across the District are built to meet expectations and new dwellings continue to have a positive impact on Local plan delivery targets.
Alternative Option  HOU 9A - Do not introduce the optional described minimum space standards.	Why it is not preferred  The option would not allow the Council to seek to meet the growing social & well-being needs of the population nor would it positively address housing needs of the market or redress the current under delivery of houses that meet the national space standards in the types of tenures which are most required in the District. There would be more people living in unsuitable homes, increased risk of health issues and negative impacts on the quality of life and wellbeing.

#### Policy HOU 10 - Water Efficiency

Preferred Approach	Why it is preferred
Introduce the new optional Building Regulations in relation to water efficiency - 110 litres/person/day.	The Norfolk Authorities in conjunction with Natural England, Environment Agency and Anglian Water through the Norfolk Strategic Framework and Duty to co-operate process recognises that Local Plans should contribute to long term water resilience and evoke the optional reduced water efficiency requirements through Local Plans. The Environment Agency classify the Anglian water area as an area of serious stress. The Anglian Water River Basin Management Plan seeks demand management and water efficiency techniques in new homes so as to meet the higher water efficiency measures. Based on this and planned growth there is a clear social and environmental need for thepolicy approach.
Alternative Option	Why it is not preferred
HOU 10A - Not to introduce the optional Building Regulations water efficiency standards.	The area is an area of water stress as identified by the Environment Agency. Guidance contained in the Planning Practice Guidance advises that such an approach is justified due to the clear need. Such an approach has the ability to reduce the regions resilience to climate change and in the longer term affect the quality of people lives.

#### Policy HOU 11 - Sustainable Construction, Energy Efficiency & Carbon Reduction

Preferred Approach	Why it is preferred
Encourage the move to more energy efficient buildings	The NPPF along with Section 182 of the Planning Act
and low carbon future.	2008 puts a positive emphases and a legal duty on local
	authorities to include policies on climate change
	mitigation and adaption in Development Plan Documents.
	This option allows the Council to encourage and promote

	a proactive strategy to mitigate and adapt to climate change, to move towards a low carbon future, improve more energy efficient housing and as such contributes to sustainable development objectives.
Alternative Option	Why it is not preferred
HOU 11A - Not to introduce a policy and instead rely on National policy and guidance.	This option would represent a missed opportunity to have a local policy that fully reflects the NPPF. It would result in less clear local decision making and would have result in maintaining the status quo in relation to the Plan's sustainable development objectives.

#### Policy ECN 1 - Employment Land

Preferred Approach	Why it is preferred
The preferred option sets out a proposed allocation of 48.5	The preferred approach seeks to ensure that there is
to	flexibility and choice of employment land across the
50.5 hectares of employment land within the District.	District. The distribution and quantum of allocations
	proposed is based on the most up to date evidence of
	market demand. This is in line with the tests of soundness within the NPPF.
Alternative Options	Why they are not preferred
ECN 1A - Introduce a policy to set out the allocation of a	This approach would provide further employment land
higher allocation in excess of 50.5 hectares of	within the District offering a wider choice of sites.
employment land.	However, this approach would not be based on known
	market demand and would be in conflict with Paragraph
	120 of the NPPF. This option could potentially represent a
	soundness issue at Public Examination.
ECN 1B - Introduce a policy to set outa lower allocation	This approach would provide less range of choice and
than the 48.5 hectares of employment land within the	opportunity for businesses to expand or develop. This
District.	option would result in less job creation within the District
	over the plan period. This option would also not take into
	consideration the evidence of market demand and could
	potentially represent a sound ness is sue at Public
	Examination.

#### Policy ECN 2 - Employment Areas, Enterprise Zones & Former Airbases

Preferred Approach	Why it is preferred
This policy seeks to maintain and ensure sufficient supply of employment land and premises is available to meet local employment demands and provide flexibility and choice for business creation.	The principle purpose of the preferred approach is to protect Employment Areas for employment purposes. The preferred approach also seeks to ensure that in the first instance employment development proposals are directed towards designated sites and sets out the proposals that will be supported. A clause has also been included to support proposals on Enterprise Zones where they are in conformity with the respective Local Development Order.
Alternative Option	Why it is not preferred
ECN 2A - No Policy. Rely on the NPPF.	This approach would mean that designated Employment Sites and Proposed Employment/Mixed Use Allocations would be offered very little protection. This could lead to the loss of employment land and jobs within the District over the plan period.

#### Policy ECN 3 - Employment Development Outside of Employment Areas

Preferred Approach	Why it is preferred
The preferred option seeks to ensure that employment	This option recognises the importance of existing
development within the countryside is given some level	employment in the countryside to the rural economy. The
of policy protection. The preferred option also seeks to	policy seeks to ensure that the loss of existing

allow flexibility for existing businesses in the countryside	employment is a material consideration through the
to expand, where appropriate to do so.	decision making process. Furthermore, the policy recognises that there may be circumstances where employment operations within the countryside require expansion and seeks to provide support for this, where appropriate.
Alternative Option	Why it is not preferred
ECN 3A - No Policy. Rely on the NPPF.	This approach would mean that designated Employment Sites and Proposed Employment/Mixed Use Allocations would be offered very little protection. This could lead to the loss of employment land and the loss of jobs within the District over the plan period.

#### Policy ECN 4 - Retail & Town Centres

Preferred Approach	Why it is preferred
Adopt a policy applied to all main town centres, which	This option would enable the Council to adopt a policy that
identifies a retail hierarchy, directs the focus for investment	reflects the nature of the Districts town centres, local
on town centres, including the enactment of a locally derived impact threshold and takes account of local considerations.	circumstances and have regard to the evidence contained in the Retail and Town Centre Uses Study 2017. The approach takes into consideration the size and nature of the District's town centres ensuring decisions are made in terms of the local rather than a national context. The approach will help to provide greater transparency regarding decision making process, provides clarity and specific considerations in relation to proposals. The policy sets out a positive approach on vitality and viability of town centres, improving access to services, and seeks to improve the quality of the build environment and public realm. The preferred policy scores well against the relevant sustainability objectives.
Alternative Option	Why it is not preferred
ECN 4A - Rely on National Policy and Guidance, including the higher threshold for any impact test.	This option would not set out a positive strategy to the management of retail and town centres that reflects the nature of the District, local circumstances and identified priorities. A significant proportion of retail development that comes forward within the District is below this threshold and relying on the higher national impact thresholds may adversely impact the vitality and viability of the District's Towns.

## Policy ECN 5 - Signage & Shopfronts

Preferred Approach	Why it is preferred
Adopt a new policy with criteria and guidance.	This option would bring the current policy framework up to date and create a clear decision making framework that is easily understood. It could have positive impacts on landscape character, and protect the quality of the built environment against inappropriate advertisements and signs. It would help strike an appropriate balance between protecting the character of places and maintaining an attractive environment whilst permitting high quality signage and shop frontages to ensure appropriate promotion of local businesses and towns.
Alternative Option	Why it is not preferred
ECN 5A - Rely only on national policy and guidance.	This option would not allow for a locally tailored approach. Relying on national policy would not provide the clarity needed to offer sufficient protection to North Norfolk's landscapes and built environment.

Policy ECN 6 - New-Build Tourism Accommodation, Static Caravans & Holiday Lodges

Preferred Approach	Why it is preferred
Introduce a new policy that seeks to ensure that new-build tourist accommodation, static caravans and holiday lodges are located in appropriate locations as well as allowing flexibility for existing businesses within the countryside the opportunity to expandwhere appropriate.	The preferred approach recognises the importance of having a broad range of tourist accommodation available across the District to support the District's economy, whilst also recognising the need to sustain and conserve the environment. It will accord with the NPPF by supporting a prosperous rural economy.
Alternative Option	Why it is not preferred
ECN 6A - Rely on national policy and guidance.	Having a policy means that the response to development proposals can be locally distinctive to North Norfolk, where tourism is vital to the District's economy and where the economy is heavily reliant on the natural environment.

#### Policy ECN 7 - Use of Land for Touring Caravan and Camping Sites $\label{eq:caravan} % \begin{subarray}{ll} \end{subarray} \begin{subarra$

Preferred Approach	Why it is preferred
Introduce a new policy that seeks to ensure that the use of	The preferred approach recognises the importance of
land for touring caravan and camping sites is located in	such accommodation in supporting the tourist economy
appropriate locations.	within the District, whilst also recognising the need to
	sustain and conserve the environment. It will accord with
	the NPPF by supporting a prosperous rural economy.
Alternative Option	Why it is not preferred
ECN 7A - Rely on national policy and guidance.	Having a policy means that the response to development proposals can be locally distinctive to North Norfolk,
	where tourism is vital to the District's economy and
	where the economy is heavily reliant on the natural
	environment.

#### Policy ECN 8 - New-Build Tourist Attractions

Preferred Approach	Why it is preferred
Introduce a new policy that seeks to ensure that tourist	The preferred approach recognises the importance of
attractions that can broaden tourist opportunities across	supporting the tourist economy within appropriate
the District and can extend the tourist season are	locations, whilst also recognising the need to restrict
encouraged in appropriate locations.	development within sensitive landscapes. It will accord
	with the NPPF by encouraging sustainable rural tourism
	which respects the character of the countryside.
Alternative Option	Why it is not preferred
ECN 8A - Rely on national policy and guidance.	Having a policy means that the response to development
	proposals can be locally distinctive to North Norfolk,
	where tourism is vital to the District's economy and
	where the economy is heavily reliant on the natural
	environment, much of which is highly protected.

#### Policy ECN 9 - Retaining an Adequate Supply and Mix of Tourist Accommodation

Preferred Approach	Why it is preferred
Introduce a new policy that seeks to ensure that a broad mix of all types of tourist accommodation is retained.	The preferred approach recognises the importance of retaining a diverse range of tourist accommodation across the District, whilst recognising that there may be circumstances where the loss of tourist accommodation is acceptable.
Alternative Option	Why it is not preferred
ECN 9A - Rely on national policy and guidance.	Having a policy means that the loss of beneficial tourist accommodation (except when specific criteria are met) can be discouraged.

## 8.2. Appraisal of Alternative Site Options

For site allocation, over 280 alternative sites were considered as part of the preparation of the First Draft Local Plan (Part 1). Full appraisals of these sites are included in Appendix E.

## **Cromer Preferred Options**

Site Ref	Site Name	Proposed Use	Why it is preferred
C07/2	Land at Cromer High Station	Housing	This site is already allocated for residential development in the current adopted Plan but has not been developed. The site is located behind existing development along Norwich Road and is well related to the built area of Cromer. The area is not prominent in the landscape due to the varying land levels and is screened from view by existing development. Public transport, services and schools nearby, and the town centre is in walking distance. The site scores positively in the Sustainability Appraisal. This is considered to be one of the most sustainable and suitable of the Cromer alternatives.
C10/1	Land at Runton Road / Clifton Park	Housing, School, Open Space	The site is well positioned for access to services and to the town centre. There are good pedestrian links available and public transport is in walking distance. The site is large enough to accommodate housing, a site for a new school and plenty of open space and the proposed number of dwellings reflects this. Development of the site could offer the opportunity to enhance the hard edge at the key gateway to the town. The site scores positively in the Sustainability Appraisal. This is considered to be one of the most sustainable and suitable of the Cromer alternatives and is the Education Authority's preferred location for a new school.
C16	Golf Practice Area, Overstrand Road	Housing	The site is well positioned for access to the town centre, school and services. There are public transport options available.  Although the site is within the Area of Outstanding Natural Beauty, it is not intrusive in the wider landscape. The site is large enough to accommodate housing, plenty of open space and landscaping. The site scores positively in the Sustainability Appraisal. This is considered to be one of the most sustainable and suitable of the Cromer alternatives.
C22/1	Land West of Pine Tree Farm	Housing	Land to the south Cromer is a large site that can help to accommodate large amount of housing required for Cromer. The site is within acceptable distance to the town, schools and services. Public Transport options available from the site. Although the site is located within the Area of Outstanding Natural Beauty, due to the topography of the site and surrounding development/ landscaping it is not prominent in the wider landscape. The site scores positively in the Sustainability Appraisal. This is considered to be one of the most sustainable and suitable of the Cromer alternatives.

#### **Cromer Alternative Site Options**

Site Ref	Site Name	Proposed Use	Why it is not preferred
CO7/1	Land Gurney's Wood, Norwich Road.	Housing	Part of the site is considered suitable for allocation and has been identified as preferred option C07/2.  Site C07/1 is not considered suitable for development. As it would result in an unacceptable loss of woodland within the Area of Outstanding Natural Beauty, the potential loss of habitats and could have an adverse impact on the landscape.
CO9	Land at Burnt Hills	Housing	The site has planning permission (excluded from mapping).
C11	Land at Sandy Lane	Housing	The site is no longer available.

C15/1	Land At Harbord	Housing	The site is not considered to be suitable for development. It is in
C15/1	House, Overstrand Road	Housing	a prominent location on the approach into Cromer, containing a number of valuable trees which provide an important wooded character. Development would threaten the existing trees, which are an important part of the local landscape.
C18	Land South of Burnt Hills	Housing	The site has a number of constraints and development could adversely affect the settlement. Development of this site would have a negative effect on the quality of the landscape by reducing the rural character and extending into the open countryside and would have a greater material impact on the Area of Outstanding Natural Beauty than the preferred sites. It also has poorer access to services and facilities in Cromer and Roughton Road is considered to be sub-standard and unsuitable for further development. For these reasons the site is not considered suitable for allocation as part of the Local Plan. The preferred sites can deliver sufficient housing for Cromer.
C19	Land at Compitt Hills (Larners Plantation)	Mixed Use	The site is not considered to be suitable for development, it is located off Roughton Road and Metton Road which are considered to be sub-standard and unsuitable for further development. Furthermore, the preferred sites can deliver sufficient housing for Cromer.
C19/1	Land at Compitt Hills (Larners Plantation)	Housing	The site is not considered to be suitable for development, it is located off Roughton Road which is considered to be substandard and unsuitable for further development. Furthermore, the preferred sites can deliver sufficient housing for Cromer.
C23	Old Zoo site, land at Howards Hill	Housing	This site is not suitable for development due to the loss of open space which is very elevated in the landscape. The preferred sites can deliver sufficient housing for Cromer.
C24	Land Adjacent To Holt Road Industrial Estate	Housing	The site is not considered to be suitable for development, it is in a prominent location on the approach into Cromer.  Development would extend into the open countryside, and would have a negative effect on the quality of the landscape, and the Area of Outstanding Natural Beauty. Furthermore the preferred sites can deliver sufficient housing for Cromer.
C25	Adjacent Pine Tree Farm, Norwich Road	Housing	The site on its own is not considered to be suitable for development, the site cannot be satisfactorily accessed. The preferred sites can deliver sufficient housing for Cromer.
C26/1	Cricket Ground, Overstrand Road	Housing, Residential Care Home	The site is not considered to be suitable for development. It is adjacent to residential development and within the built up area of Cromer. Although it is contained within the wider landscape by existing development. The site is important to the local landscape. Development of this site would have a negative effect on the quality of the landscape, resulting in the loss of open space which is important for both its recreational use and contribution to settlement character and appearance. The majority of the site is at risk of surface water flooding. Furthermore the preferred sites can deliver sufficient housing for Cromer.
C27	Land West Of Holt Road Industrial Estate	Housing	The site is not considered to be suitable for development, it is in a prominent location on the approach into Cromer.  Development of this site would extend into the open countryside, and would have a negative effect on the quality of the landscape, and the Area of Outstanding Natural Beauty. Furthermore the preferred sites can deliver sufficient housing for Cromer.
C28	Land between Roughton Road and Metton Road	Housing	The site has a number of constraints and development could adversely affect the settlement. Development of this site would extend into the open countryside and have a negative effect on the quality of the landscape by reducing the rural character and would have a greater material impact on the Area of Outstanding Natural Beauty than the preferred sites.

			The site is detached from Cromer, has poorer access to services and facilities and Roughton Road is considered to be substandard and unsuitable for further development. For these reasons the site is not considered suitable for allocation as part of the Local Plan. The preferred sites can deliver sufficient housing for Cromer.
C30/1	Football Ground, Mill Road	Housing	Although the site is well related to the town centre and may be considered suitable for residential development. The site is currently occupied by the Football Club and will only be suitable for development once the football club is relocated. The preferred sites can deliver sufficient housing for Cromer.
C31	Land at Stonehill Way	Mixed Use	The site is in a designated Employment Area and proposed employment development including B1, B2 and B8 would be acceptable in principle. However retail development in this located is not preferred.
C32	Land at Furze Hill	Housing	This site is not suitable for development due to the loss of open space which is elevated in the landscape. The preferred sites can deliver sufficient housing for Cromer.
C33	Land Adjacent 69 Northrepps Road	Housing	The site is not considered to be suitable for development, the local road network is considered to be unsuitable. The preferred sites can deliver sufficient housing for Cromer.
C34	Land South of Runton Road	Housing, Hotel	The site falls within the settlement boundary of Cromer and is within the residential area. The site could therefore come forward at any time, and does not require being allocated.
C35	Land at 69A Northrepps Road	Housing	The site is discounted due to size.
C36	Land at Pine Tree Farm	Housing	The site has a number of constraints and development could adversely affect the settlement. Development of this site would extend into the open countryside and have a negative effect on the quality of the landscape by reducing the rural character and would have a greater material impact on the Area of Outstanding Natural Beauty than the preferred sites. There is currently no development on this side of Norwich Road to the south of the railway line. The site is not considered suitable for allocation as part of the Local Plan. The preferred sites can deliver sufficient housing for Cromer.
C39	Land At Hall Road	Housing	The site is not considered to be suitable for development.  Development would extend into the open countryside and would have a negative effect on the quality of the landscape by reducing the undeveloped character. There is currently limited development on this section of Hall Road.  Furthermore, the preferred sites can deliver sufficient housing for Cromer.
C40	The Meadow Car Park, Meadow Road	Housing	The site has a number of constraints and development could adversely affect the settlement. Development of this site would have a negative effect on the quality of the landscape and would result in the loss of open space which is important to the local landscape and currently provides important recreational value. The preferred sites can deliver sufficient housing for Cromer.
C41	Land south of Cromer	Housing	The site has a number of constraints and development would adversely affect the settlement. Development of this site would result in a very large extension into the open countryside within the Area of Outstanding Natural Beauty. Which would have a negative effect on the quality of the landscape and have an adverse impact on the Area of Outstanding Natural Beauty. The majority of the site is detached from Cromer and has poor access to services and facilities. Furthermore Roughton Road is considered to be unsuitable for further development and the proposed link between the proposed development on Norwich Road (43/1) and Roughton Road (C42/2) has been unproven in its

			T (C ) 1
			effectiveness and brings no strategic benefits. For these reasons the site is not considered suitable for allocation as part of the Local Plan. The preferred sites can deliver sufficient housing for Cromer.
C42	Roughton Road South	Housing	The site has a number of constraints and development would adversely affect the settlement. Development would extend into the open countryside and have a negative effect on the quality of the landscape by reducing the rural character and would have a greater material impact on the Area of Outstanding Natural Beauty than the preferred sites. The site is detached from Cromer, has poorer access to services and facilities and Roughton Road is considered to be sub-standard and unsuitable for further development. For these reasons the site is not considered suitable for allocation as part of the Local Plan. Furthermore the preferred sites can deliver sufficient housing for Cromer.
C42/1	Land West of Roughton Road	Housing	The site has a number of constraints and development would adversely affect the settlement. Development of this site would extend into the open countryside and have a negative effect on the quality of the landscape by reducing the rural character and would have a greater material impact on the Area of Outstanding Natural Beautythanthe preferred sites. The site is detached from Cromer, has poorer access to services and facilities and Roughton Road is considered to be substandard and unsuitable for further development. For these reasons the site is not considered suitable for allocation as part of the Local Plan. The preferred sites can deliver sufficient housing for Cromer.
C42/2	Land East of Roughton Road	Housing	The site has a number of constraints and development would adversely affect the settlement. Development of this site would extend into the open countryside and have a negative effect on the quality of the landscape by reducing the rural character and would have a greater material impact on the Area of Outstanding Natural Beautythanthe preferred sites. The site is detached from Cromer, has poorer access to services and facilities and Roughton Road is considered to be substandard and unsuitable for further development. For these reasons the site is not considered suitable for allocation as part of the Local Plan. The preferred sites can deliver sufficient housing for Cromer.
C43	Norwich Road	Housing	The site has a number of constraints and development would adversely affect the settlement. Development of this large site would extend into the open countryside and have a negative effect on the quality of the landscape by reducing the rural character which would have an adverse impact on the Area of Outstanding Natural Beauty. There is currently no development on this side of Norwich Road to the south of the railway line.  The site is detached from the settlement and the majority to the site is not within walking distance to the town centre. For these reasons the site is not considered suitable for allocation as part of the Local Plan. The preferred sites can deliver sufficient housing for Cromer.
C43/1	Land West of Norwich Road	Housing	The site has a number of constraints and development would adversely affect the settlement. Development of this large site would extend into the open countryside and have a negative effect on the quality of the landscape by reducing the rural character and would have an adverse impact on the Area of Outstanding Natural Beauty.
			The site is detached from the settlement and the majority to the site is not within walking distance to the town centre. For

	1	1	
			these reasons the site is not considered suitable for allocation
			as part of the Local Plan. The preferred sites can deliver
			sufficient housing for Cromer.
C43/2	Land East of Norwich	Housing	The site has a number of constraints and development would
	Road		adversely affect the settlement. Development of this large
			site would extend into the open countryside and have a
			negative effect on the quality of the landscape by reducing
			the rural character and would have an adverse impact on the
			Area of Outstanding Natural Beauty. There is currently no
			development on this side of Norwich Road to the south of the
			railway line.
			The site is detached from the settlement and the majority to
			the site is not within walking distance to the town centre. For
			these reasons the site is not considered suitable for allocation
			as part of the Local Plan. The preferred sites can deliver
			sufficient housing for Cromer.
C44	Norwich Road	Mixed Use	The site has a number of constraints and development would
			adversely affect the settlement. Development of this site
			would extend into the open countryside and have a negative
			effect on the quality of the landscape by reducing the rural
			character and would have a greater material impact on the
			Area of Outstanding Natural Beauty than the preferred sites. It
			also has poorer access to services and facilities in Cromer and
			Roughton Road is considered to be sub-standard and
			unsuitable for further development. For these reasons the
			site is not considered suitable for allocation as part of the
			Local Plan. The preferred sites can deliver sufficient housing
FLB02	Land at Metton Road	Housing /	for Cromer.  The site has a number of constraints and development could
FLBUZ	Land at Metton Road	Housing / Business &	adversely affect the settlement. Development of this site
		Offices	would extend into the open countryside and have a negative
		Offices	effect on the quality of the landscape by reducing the rural
			character and would have an adverse impact on the Area of
			Outstanding Natural Beauty. The site is detached from
			Cromer, has poor access to services and facilities. Metton
			Road is narrow and unsuitable for development. For these
			reasons the site is not considered suitable for allocation as
			part of the Local Plan. Furthermore the preferred sites can
			deliver sufficient housing for Cromer.
NOR08	Land North of Pine	Housing	The site on its own is not considered to be suitable for
	Tree Barns		development, the site cannot be satisfactorily accessed.
			Furthermore the preferred sites can deliver sufficient housing
			for Cromer.
RUN07	Land at Mill Lane	Housing	The site has a number of constraints and development of this
			site would have a negative effect on the quality of the
			landscape by reducing the rural character and extending into
			the open countryside. The site is detached from Cromer and
			from footways along Cromer Road and has poor access to
			services and facilities. For these reasons the site is not considered suitable for allocation as part of the Local Plan. The
			·
HE0012	Land at Stonehill Way	Employment	preferred sites can deliver sufficient housing for Cromer.  The availability of the site is unknown. Development of this site
11110012	Land at Stoneilli way	Linployment	would extend into the open countryside and have a negative
			effect on the quality of the landscape by reducing the rural
			character and would have an adverse impact on the Area of
			Outstanding Natural Beauty. For these reasons the site is not
			considered suitable for allocation as part of the Local Plan.
HE0013	Land South of Holt	Employment	The site is no longer available.
/H0710	Road		
-		•	

## Fakenham Preferred Options

Site Ref	Site Name	Proposed Use	Why it is preferred
F01/B	Land North of Rudham Stile Lane	Mixed Use	This site provides an opportunity to accommodate a large amount of housing required for Fakenham. The area is level and lacks any specific topographical or landscape features which are worthy of protection. The site is within acceptable distance to the town, schools and services. There are public transport options available from the site. The site scores positively in the Sustainability Appraisal. This is considered to be one of the most sustainable and suitable of the Fakenham alternatives.
F03	Land at Junction of A148 and B1146	Housing	Land to the west of Fakenham is a well contained site within the landscape, and well related to existing development. The site has suitable access and is well connected to the town, schools and services. There are public transport options available from the site. The site scores positively in the Sustainability Appraisal. This is considered to be one of the most sustainable and suitable of the Fakenham alternatives.
F10	Land South of Barons Close	Housing, Open Space	This site provides an opportunity for new housing along with a large amount of open space and connections to the River Wensum. The site will include 2.6ha of public openspace. The number of dwellings proposed has been reduced to ensure development would be located within flood zone 1. The site has good connections to the town, school and services. There are public transport options available from the site. The site scores positively in the Sustainability Appraisal. This is considered to be one of the most sustainable and suitable of the Fakenham alternatives.

## Fakenham Alternative Site Options

Site Ref	Site Name	Proposed Use	Why it is not preferred
F01/A	Land North of Rudham	Mixed Use	The site has outline planning application pending for mixed
	Stile Lane		use scheme including up to 950 dwellings.
F01/2	Land North of Rudham Stile Lane	Housing	The site is suitable to be identified as a preferred option as part of a combined site, however on its own it will not deliver the comprehensive development or infrastructure required.
			The combined sites F01/2, F01/3 and F01/4 forms site F01/B which is considered to be suitable to be allocated.
F01/3	Land North of Fakenham High School	Mixed Use	The site is suitable to be identified as a preferred option as part of a combined site, however on its own the site is not considered suitable due to the sub-standard nature of Rudham Stile Lane. Furthermore it will not deliver the comprehensive development or infrastructure required.
			The combined sites F01/2, F01/3 and F01/4 forms site F01/B which is considered to be suitable to be allocated.
F01/4	Land North of Fakenham High School	Housing	The site is suitable to be identified as a preferred option as part of a combined site, however on its own the site is not considered suitable due to the sub-standard nature of Rudham Stile Lane. Furthermore it will not deliver the comprehensive development or infrastructure required.
			The combined sites F01/2, F01/3 and F01/4 forms site F01/B which is considered to be suitable to be allocated.
F02	Land Rear of Shell Garage, Creake Road	Housing	The site is not considered to be suitable for development, the site cannot be satisfactorily accessed. The preferred sites can deliver sufficient housing for Fakenham.
F04	Land To South Of	Housing	The majority of the site is within Flood Risk Zone 2 and as

	Whitehorse Street		there are more suitable sites in a lower Flood Zone - the site
			is not considered to be suitable for residential development.
			The site is identified as a Retail Opportunity Site in the Core Strategy, an updated Retail Study has been prepared which continues to suggest a modest need for further retail development.
			The other allocated sites adequately deliver the quantum of development required.
F05	Land Between Holt Road & Greenway Lane	Housing, Retail	The site falls within the settlement boundary of Fakenham and is currently allocated for residential development.  The site could therefore come forward at any time, and does not require being allocated.
F06/1	Great Eastern Way Railway Cutting	Housing	This site is not considered to be suitable for development due to the loss of open space. The preferred sites can deliver sufficient housing for Fakenham.
F07	Land East of Clipbush Lane	Mixed Use	This is a large site, which is poorly integrated with the existing town and is very prominent in the landscape. Development on this site would result in a significant extension into the open countryside adversely affecting the character of the area. The site is detached from the settlement and the majority to the site is not within walking distance to the town centre. For these reasons the site is not considered suitable for allocation as part of this Local Plan. The preferred sites can deliver sufficient housing for Fakenham.
F08	Land rear of 41 Hayes Lane	Mixed Use	The majority of the site is within Flood Risk Zone 2 and as there are more suitable sites in a lower Flood Zone - the site is not considered to be suitable for residential development. The site cannot be satisfactorily accessed. The preferred sites can deliver sufficient housing for Fakenham.
F11	Distribution Centre, Corner Of Drift Road & Norwich Road	Housing	The site is currently occupied by a factory and is identified as an Employment Area in the Core Strategy. The preferred sites can deliver sufficient housing for Fakenham.
F12	Land off Parker Drive	Housing	Although reasonably close to key services the site is poorly related to the residential area and located amongst existing employment uses. The site is not considered to be suitable for residential development.  The site is currently designated as an Employment Area in the
			Core Strategy. The preferred sites can deliver sufficient housing for Fakenham.
F15	Land Adjacent To Baron's Hall Farm / Meadow	Housing	The site is not considered to be suitable for development, the site cannot be satisfactorily accessed. The preferred sites can deliver sufficient housing for Fakenham.
F16	Land Adjacent Football Ground	Housing	The site is not considered to be suitable for development, the site is poorly integrated with the town and cannot be satisfactorily accessed for housing development The preferred sites can deliver sufficient housing for Fakenham.
F17	Land Adjacent 72, Holt Road	Housing	The site is currently occupied by existing businesses and is identified as an Employment Area in the Core Strategy, it is therefore not considered to be suitable for housing. The preferred sites can deliver sufficient housing for Fakenham.
F18	Land at Thorpland Road	Housing, Retails, Residential Care Home	The site has a number of constraints. Development on this site would have a negative effect on the quality of the landscape by reducing the rural character and extending into the open countryside. The site is detached from Fakenham segregated by the bypass with no continuous footway available and is remote from services and facilities in the town. For these reasons the site is not considered suitable for allocation as part of this Local Plan. The preferred sites can deliver sufficient housing for Fakenham.

F19	Land Abutting Short Stay Travellers Site	Mixed Use	The site is not considered to be suitable for development, the site is poorly integrated with the town and cannot be satisfactorily accessed. The preferred sites can deliver sufficient housing for Fakenham.
НЕМРОЗ	Land East of Dereham Road	Mixed Use	The site is located in Hempton which is not a selected settlement, as there are preferable sites available in Fakenham, it is not considered to be suitable.
НЕМРО4	Land NorthEast of Back Street	Mixed Use	The site is located in Hempton which is not a selected settlement, as there are preferable sites available in Fakenham, it is not considered to be suitable.
SCU15	Land off Creake Road	Mixed Use	The site has a number of constraints. Development on this site would have a negative effect on the quality of the landscape by reducing the rural character and extending into the open countryside. The site is detached from Fakenham segregated by the bypass, remote from services and facilities in the town and cannot be satisfactorily accessed. For these reasons the site is not considered suitable for allocation as part of the Local Plan. The preferred sites can deliver sufficient housing for Fakenham.
SCU16	Land North of Creake Road	Housing	The site is located in Sculthorpe which is not a selected settlement, as there are preferable sites available in Fakenham, it is not considered to be suitable. The other allocated sites adequately deliver the quantum of development required.
SCU17	Land South of Creake Road	Housing	The site has a number of constraints. Development on this site would have a negative effect on the quality of the landscape by reducing the rural character and extending into the open countryside. The site is detached from Fakenham segregated by the bypass, remote from services and facilities in the town and cannot be satisfactorily accessed. For these reasons the site is not considered suitable for allocation as part of the Local Plan. The preferred sites can deliver sufficient housing for Fakenham.
H0702	Land at Barber's Lane	Housing	The site is not considered to be suitable for development, the local road network is considered to be unsuitable. The preferred sites can deliver sufficient housing for Fakenham.
H0705	Fakenham College	Housing	The former Fakenham College is located on this site which is no longer occupied. The site falls within the settlement boundary of Fakenham and part of the site is within the designated residential area. The rest of the site is identified as open space. At present there is no evidence that this site is available for development. The preferred sites can deliver sufficient housing for Fakenham.

# Holt Preferred Options

Site Ref	Site Name	Proposed Use	Why it is preferred
H04	Land South of Lodge Close	Mixed Use	The site is well located in relation to the town centre and services. There are no significant environmental constraints and the site is well contained in the landscape. No flooding, contamination or utilities issues have been identified. The site is suitable as a potential location for a relocated primary school. The site scores positively in the Sustainability Appraisal. This is considered to be one of the most sustainable and suitable of the Holt alternatives.
H17	Land North of Valley Lane	Housing	The site is well located in relation to the town centre and services. There are no significant environmental constraints, however, the site is close to a County Wildlife Site. It is reasonably well contained in the landscape and townscape - but is more visible from the west. No flooding, contamination or utilities issues have been identified. This is considered to

			be one of the most sustainable and suitable of the Holt alternatives.
H20	Land at Heath Farm	Mixed Use	The site has good access off the A148 and is reasonably well located to the town and services. The site would be a natural extension of the previously allocated H01 at Heath Farm. There are no significant environmental constraints and the site is reasonably well contained in the landscape. The site is adjacent to a Listed Building at Heath Farm. No flooding, contamination or utilities issues have been identified. This is considered to be one of the most sustainable and suitable of the Holt alternatives.
H27	Land at Heath Farm (Employment)	Employment	The site will be accessed off the A148 and is reasonably well located to the town and services. There are no significant environmental constraints and the southern part of site is reasonably well contained in the landscape. No flooding, contamination or utilities issues have been identified. Employment development on the land would, effectively, be an extension of the existing industrial estate in order to provide a continued supply of greenfield employment land in Holt (serving the Holt, Cromer and Sheringham cluster). The site scores positively in the Sustainability Appraisal.

## **Holt Alternative Site Options**

Site Ref	Site Name	Proposed Use	Why it is not preferred
H05	Land North Of Poultry Farm, Cley Road	Housing	The site is not considered to be in a suitable location for development. The site is highly visible in the landscape and development would be a pronounced and obvious extension into the countryside and Area of Outstanding Natural Beauty and could have an adverse impact on the landscape. The site is considered to have unsuitable highways access and network connections. The preferred sites can deliver sufficient housing for Holt.
H06	Former Poultry Farm, Cley Road	Mixed Use	The site is not considered to be in a suitable location for development. The site is highly visible in the landscape and development would be a pronounced and obvious extension into the countryside and Area of Outstanding Natural Beauty and could have an adverse impact on the landscape. The site is considered to have unsuitable highways access and network connections as traffic would be routed through the unsuitable and congested town centre roads. The preferred sites can deliver sufficient housing for Holt.
H07	Garden House, Peacock Lane	Housing	The site may be suitable for small scale development as it is within the settlement boundary, however, a Tree Preservation Order covers the entire site. The site is considered to have unsuitable highways access and network connections onto Peacock Lane. The preferred sites can deliver sufficient housing for Holt.
H08	Playing Field At Woodfield Road	Housing	The site is unsuitable for development as it forms important open space and recreation area and development would result in a loss of beneficial use. Development on the site would be a pronounced and obvious extension into the countryside and Area of Outstanding Natural Beauty and could have an adverse impact on the landscape. The site is considered to have unsuitable highways access and network connections. The preferred sites can deliver sufficient housing for Holt without requiring the loss of community facilities.
H10	Land off Swann Grove	Housing	The site is well located to the town and services and has acceptable highways access. The site forms part of the designated open space for Holt and provides landscape screening to the A148 and development would result in a loss

H16	Land Adjacent Cemetery, Cley Road	Housing	of beneficial use. The site is located on an area of informal open space adjacent to a County Wildlife Site and development of the site would require a significant removal of trees. The preferred sites can deliver sufficient housing for Holt.  The site is not considered to be in a sustainable location for development. The site is highly visible in the landscape and development would be a pronounced and obvious extension into the countryside and AONB and could have an adverse impact on the landscape. The site is considered to have unsuitable highways access and network connections as traffic would be routed through the unsuitable and congested town centre roads. The preferred sites can deliver sufficient housing for Holt.
H16/1	Land West of Cley Road	Housing	The site is not considered to be in a sustainable location for development. The site is highly visible in the landscape and development would be a pronounced and obvious extension into the countryside and partially into the Area of Outstanding Natural Beauty and could have an adverse impact on the landscape. The site is considered to have unsuitable highways access and network connections as traffic would be routed through the unsuitable and congested town centre roads. The preferred sites can deliver sufficient housing for Holt.
H18	Land at Valley Farm	Housing	The site is not considered to be in a suitable location for development. The site is highly visible in the landscape and development would be a pronounced and obvious extension into the countryside and could have an adverse impact on the landscape. The site is considered to have unsuitable highways access and network connections. The preferred sites can deliver sufficient housing for Holt.
H19	Land West Of Norwich Road	Housing	The site is no longer available.
H19/1	LandWestOfNorwich Road	Housing	The site is no longer available.
H22	Land North of Charles Road	Mixed Use	The site is within the settlement boundary. The site is currently used for a range of community facilities including community centre and sure start centre and development would result in a loss of beneficial use. The site is not considered suitable until and unless alternative community facilities are provided. The preferred sites can deliver sufficient housing for Holt without requiring the loss of community facilities.
H23	Land at Thornage Road	Mixed Use	The site is not considered to be in a suitable location for development as it is detached and reasonably remote from the town. The site is highly visible in the landscape and development would be a pronounced and obvious extension into the countryside and could have an adverse impact on the landscape. The site is considered to have unsuitable highways access and network connections into town. The preferred sites can deliver sufficient housing for Holt.
H24	Petrol Filling Station, Cromer Road	Housing	The site is no longer available.
H25	Tricorn Farm, Norwich Road	Mixed Use	The site is not considered to be in a suitable location for development as it is detached and remote from the town. The site is highly visible in the landscape and development would be a pronounced and obvious extension into the countryside and could have an adverse impact on the landscape. The site is considered to have unsuitable highways access and network connections. The preferred sites can deliver sufficient housing for Holt.
H26	Holt Primary School	Mixed Use	Site is within the settlement boundary. The site is not considered suitable until and unless an alternative school site is provided. The preferred sites can deliver sufficient housing for

			Holt. Therefore, on balance, this site is not considered suitable
			to be preferred at this time.
H27	Land at Heath Farm	Mixed Use	The site is not considered to be in a suitable location for
			residential development. The site would be a pronounced and
			obvious extension into the countryside and development of
			the whole site could have an adverse impact on the landscape.
			The site is adjacent to a Listed Building. The site is considered
			to have unsuitable highways access and network connections
			unless it is access via the new roundabout and spine road. The
			preferred sites can deliver sufficient housing for Holt.
H28	Land At Greshams	Housing	Site is within the settlement boundary. The site is unsuitable
	School		for development as it forms part of the important open space
			for Holt as part of the playing fields for Gresham's School and
			development would result in a loss of beneficial use. The
			preferred sites can deliver sufficient housing for Holt without
			requiring the loss of open space.
H29	School Playing Fields,	Housing	Site is within the settlement boundary. The site is not
	Cromer Road / Neil		considered suitable as it forms part of the designated open
	Avenue		space for Holt as part of the playing fields for the primary
			school. Development would result in a loss of this beneficial
			use. The preferred sites can deliver sufficient housing for Holt
			without requiring the loss of open space.
H20/1	Land at Heath Farm	Mixed Use	The reduced parcel was previously identified as the preferred
			option. Further consideration of the housing numbers have
			required a further 50 to 70 dwellings to be allocated in Holt and
			this smaller parcel being superseded.

## **Hoveton Preferred Options**

Site Ref	Site Name	Proposed Use	Why it is preferred
HV01/B	Land East of Tunstead Road	Housing	The site is well located in relation to the town centre and services and is adjacent to the high school. The site has acceptable highway access and good connections to public transport. The site will also facilitate the delivery of a link road between Tunstead Road and Stalham Road. The site is a natural and obvious extension to the adjacent HV03 site which has been completed. There are no significant environmental constraints and the site is reasonably well contained in the landscape. No flooding, contamination or utilities issues have been identified. The site scores positively in the Sustainability Appraisal. This is considered to be the most sustainable and suitable of the Hoveton alternatives.

# **Hoveton Alternative Site Options**

Site Ref	Site Name	Proposed Use	Why it is not preferred
HV01	Land East of Tunstead Road	Housing	This site was enlarged to form the Preferred Site Option HV01/B.  The site is well located in relation to the town centre and services and is adjacent to the high school. The site has
			acceptable highway access and good connections to public transport. The site will also facilitate the delivery of a link road between Tunstead Road and Stalham Road. The site is a natural and obvious extension to the adjacent HV03 site which has been completed. There are no significant environmental constraints and the site is reasonably well contained in the landscape. No flooding, contamination or utilities issues have been identified. The site scores positively in the Sustainability Appraisal

HV02	Site To The West Of Tunstead Road	Housing	This is a large site and the northern extent is remote from services and the village. Highways access is considered unsuitable and connections into town are poor. The site would extend into open countryside beyond the current confines of the village and could have an adverse impact on the landscape. The preferred site can deliver sufficient housing for Hoveton.
HV05	Land South of Littlewoods Lane	Housing	The site is well related to the village and services. Highways access is considered suitable for up to 100 houses. The site would be highly visible in the landscape and would extend into open countryside beyond the current confines of the village and could have an adverse impact on the landscape. The preferred site can deliver sufficient housing for Hoveton.
HV06	Land between Stalham Road and Tunstead Road	Housing	The site forms a small country side gap along the Stalham Road with residential development on both sides and across the Stalham Road. Highways access is considered suitable for frontage development only and an extra spur off the existing roundabout would not be acceptable. The preferred site can deliver sufficient housing for Hoveton.
HV07	Land Adjacent Stalham Road	Housing	This is a large site and is remote from services and the village. Highways access is considered unsuitable and connections into town are poor. The site is detached from the existing residential area and would significantly extendinto open countryside beyond the current confines of the village and could have an adverse impact on the landscape. The preferred site can deliver sufficient housing for Hoveton.
HV08	Land To East Of Stalham Road	Housing	This is a very large site and is remote from services and the village. Highways access off Littlewood Lane and Long Lane is considered unsuitable and connections into town are poor. The site is located close to the employment area at Littlewood Lane. It is set behind the existing residential area and would significantly extend into open countryside beyond the current confines of the village and could have an adverse impact on the landscape. The preferred site can deliver sufficient housing for Hoveton.
HV10	Land off Coltishall Road	Housing	The site is detached from the village being located on the western side of the railway. The site is located close to the railway station and employment area. Development would significantly extend into open countryside beyond the current confines of the village and could have an adverse impact on the landscape. Highways access is considered unsuitable as access underneath the railway bridge is challenging. The preferred site can deliver sufficient housing for Hoveton.

## North Walsham Preferred Options

Site Ref	Site Name	Proposed Use	Why it is preferred
NW01/B	Land at Norwich Road & Nursery Drive	Housing	This is a previously allocated site which has been enlarged. The site is well located in relation to the town centre and services. There are no significant environmental constraints and the site is well contained in the landscape. No flooding, contamination or utilities issues have been identified. The south east part of the site will extend into open countryside its impact on the landscape will have to be carefully considered. The site will include 3ha of public open space and retention of existing businesses. The site scores positively in the Sustainability Appraisal.  This is considered to be one of the most sustainable and suitable of the North Walsham alternatives.  It is a combined site which includes sites: NW05, NW06/1, NW07

			& NW30
NW62	Western Extension	Mixed Use	The North Walsham Western Extension is a large sustainable urban extension which, on the whole, is well located to the town, services and employment sites. There are a number of public transport options available from the site including the rail station. There are no significant environmental constraints and no significant flooding or contamination issues have been identified.
			The site is expected to deliver a range of infrastructure and community facilities including a new western link road, employment land, primary school and other key infrastructure. The site covers some 95ha of open countryside on the west of the town and would envelope a number of public rights of way and The Weavers Way. Development will be required to protect these access assets whilst delivering significant amounts of open space and green infrastructure providing enhanced access and habitat corridors. The site scores positively in the Sustainability Appraisal.  This site is considered to be one of the most suitable of the North Walsham alternatives.
			It is a combined site which includes sites: NW08/1(part), NW08/2(part), NW09, NW11, NW14/53, NW28/1, NW28/2, NW41, NW56, NW57, NW58 & NW59.
E10	Land at Cornish Way	Employment	This is a previously allocated employment site and is an extension to the existing designated employment area and is well located in relation to the town centre and services. There are no significant environmental constraints and the site is well contained in the landscape. No flooding, contamination or utilities issues have been identified. Highways access is considered acceptable. This site is to allow for the extension of the employment area in order to provide a continued supply of greenfield employment land in North Walsham. The site scores positively in the Sustainability Appraisal.

## North Walsham Alternative Site Options

Site Ref	Site Name	Proposed Use	Why it is not preferred
ED1	Playing Field, Station Road	Housing	This is a large open space site in the centre of town. it is well located to the town and services. The site is not considered suitable as it forms part of the designated open space for the town. Development would result in a loss of this beneficial use. The preferred sites can deliver sufficient housing for North Walsham without requiring the loss of this open space.
NW05	Roseland	Housing	This site is suitable to be identified as a preferred option as part of a combined site, however, on its own it will not deliver the comprehensive development or infrastructure required.  The combined sites NW05, NW06/1, NW07 & NW30 will form part of the new allocation NW01/B.
NW06/1	Land South and East of North Walsham Garden Centre	Housing	This site is suitable to be identified as a preferred option as part of a combined site, however, on its own it will not deliver the comprehensive development or infrastructure required.  The combined sites NW05, NW06/1, NW07 & NW30 will form part of the new allocation NW01/B.
NW07	North Walsham Garden Centre	Housing	This site is suitable to be identified as a preferred option as part of a combined site, however, on its own it will not deliver the comprehensive development or infrastructure required.

			The combined sites NW05, NW06/1, NW07 & NW30 will form part of the new allocation NW01/B.
NW08/1	Land at Skeyton Road	Mixed Use	This site is suitable to be identified as a preferred option as part of a combined site, however, on its own it will not deliver the comprehensive development or infrastructure required.
			The combined sites NW08/1(part), NW08/2(part), NW09, NW11, NW14/53, NW28/1, NW28/2, NW41, NW56, NW57, NW58 & NW59 will form part of the new allocation NW62.
NW08/2	Land West of Norwich Road (B1150)	Mixed Use	This site is suitable to be identified as a preferred option as part of a combined site, however, on its own it will not deliver the comprehensive development or infrastructure required.
			The combined sites NW08/1(part), NW08/2(part), NW09, NW11, NW14/53, NW28/1, NW28/2, NW41, NW56, NW57, NW58 & NW59 will form part of the new allocation NW62.
NW09	Land at South Rise	Mixed Use	This site is suitable to be identified as a preferred option as part of a combined site, however, on its own it will not deliver the comprehensive development or infrastructure required.
			The combined sites NW08/1(part), NW08/2(part), NW09, NW11, NW14/53, NW28/1, NW28/2, NW41, NW56, NW57, NW58 & NW59 will form part of the new allocation NW62.
NW11	Tungate Road	Mixed Use	This site is suitable to be identified as a preferred option as part of a combined site, however, on its own it will not deliver the comprehensive development or infrastructure required.
			The combined sites NW08/1(part), NW08/2(part), NW09, NW11, NW14/53, NW28/1, NW28/2, NW41, NW56, NW57, NW58 & NW59 will form part of the new allocation
			NW62.
NW14/53	Land at Bradfield Road & Cromer Road	Mixed Use	This site is suitable to be identified as a preferred option as part of a combined site, however, on its own it will not deliver the comprehensive development or infrastructure required.
			The combined sites NW08/1(part), NW08/2(part), NW09, NW11, NW14/53, NW28/1, NW28/2, NW41, NW56,
			NW57, NW58 & NW59 will form part of the new allocation NW62.
NW15	Land At Bradfield Road	Mixed Use	This is a large site that is reasonably remote and detached from the main town although it is well located to the
			employment area. Highways access and the local network are considered to be unsuitable. The preferred sites can deliver sufficient housing for North Walsham.
NW15/1	Land At Bradfield Road	Mixed Use	This site is a reduced part of NW15. The site is reasonably remote and detached from the main town although it is well located to the employment area. Highways access and the local network are considered to be unsuitable. The preferred
NW16	Land at End of Mundesley Road	Housing	sites can deliver sufficient housing for North Walsham.  The site is reasonably remote from the town centre and services. It would be an extension into open countryside and
			could have an adverse impact on the landscape. Highways access and the local network are considered to be unsuitable. The preferred sites can deliver sufficient housing for North Walsham.
NW17	Land West of Melbourne House, Bacton Road	Housing	The site is remote and detached from town. Highway access and the local road network are considered to be unsuitable. The preferred sites can deliver sufficient housing for North Walsham.
NW18/1	Land At Melbourne House	Housing	The site is reasonably remote from the town centre and services. Highways access and the local network are
	•		

			considered to be unsuitable. The preferred sites can deliver sufficient housing for North Walsham.
NW19	North Walsham Caravan Park	Housing	The site is no longer available.
NW20 & NW33	Land at Marshgate & Manor Road	Mixed Use	The site would be an extension into open countryside and could have an adverse impact on the landscape. Highways access and the local network are considered to be unsuitable. The preferred sites can deliver sufficient housing for North Walsham.
NW21	Land Opposite Brick Kiln Farm, Manor Road	Housing	The site is remote and detached from the town centre and services. It would be an extension into open countryside and could have an adverse impact on the landscape. Highways access and the local network are considered to be unsuitable. The preferred sites can deliver sufficient housing for North Walsham.
NW22	Land At Manor Road	Housing	The site is reasonably remote from the town center and services. It would be an extension into open countryside and could have an adverse impact on the landscape. Highways access and the local network are considered to be unsuitable. The preferred sites can deliver sufficient housing for North Walsham.
NW23	Land Between Yarmouth Road and Field Lane	Housing	The site is reasonably remote from the town centre and services. It would be a large urban extension into open countryside and could have an adverse impact on the landscape. Highways access and the local network are considered to be unsuitable. The preferred sites can deliver sufficient housing for North Walsham.
NW24 & NW43	Land Adjacent Mushroom Farm, A149	Housing	The site would be an extension into open countryside and could have an adverse impact on the landscape. Highways access and the local network are considered to be unsuitable. The preferred sites can deliver sufficient housing for North Walsham.
NW25	Land Off Laundry Loke	Housing	The site was previously allocated. However, the site falls within the settlement boundary of North Walsham. There is an extant planning application for the site.
NW26	Land Adjacent Scarborough Hill House Hotel	Housing	The site is remote and detached from the town centre and services. It would be an extension into open countryside and could have an adverse impact on the landscape. Highways access and the local network are considered to be unsuitable. The preferred sites can deliver sufficient housing for North Walsham.
NW28/1	Land at Greens Road	Housing	This site is suitable to be identified as a preferred option as part of a combined site, however, on its own it will not deliver the comprehensive development or infrastructure required.  The combined sites NW08/1(part), NW08/2(part), NW09, NW11, NW14/53, NW28/1, NW28/2, NW41, NW56, NW57, NW58 & NW59 will form part of the new allocation NW62.
NW28/2	Land at Greens Road	Housing	This site is suitable to be identified as a preferred option as part of a combined site, however, on its own it will not deliver the comprehensive development or infrastructure required.  The combined sites NW08/1(part), NW08/2(part), NW09, NW11, NW14/53, NW28/1, NW28/2, NW41, NW56, NW57, NW58 & NW59 will form part of the new allocation NW62.
NW28a	North Walsham Football Club	Housing	This is a large open space site on the western edge of town. It is well located to the town and services. The site is not considered suitable as it forms part of the designated open space for the town and is well used as part of the football club facilities. Development would result in a loss of this beneficial use. The preferred sites can deliver sufficient housing for North Walsham without requiring the loss of this open space.

NW30	Ladbrooke Engineering,	Housing	This site is suitable to be identified as a preferred option as
INVVSU	Norwich Road	поизіні	part of a combined site, however, on its own it will not deliver the comprehensive development or infrastructure required.
			The combined sites NW05, NW06/1, NW07 & NW30 will form part of the new allocation NW01/B.
NW31	Land Rear of East Coast Plastics	Mixed Use	The site is not considered a preferred location for development owing to the proximity to the industrial estate and the highway access is considered to be unsuitable. The preferred sites can deliver sufficient housing for North Walsham.
NW34	Land at Spa Common	Housing	The site is remote and detached from the town centre and services. It would be an extension into open countryside and could have an adverse impact on the landscape. Highways access and the local network are considered to be unsuitable. The preferred sites can deliver sufficient housing for North Walsham.
NW36	Land at Little London Road	Housing	The site is remote and detached from the town centre and services. It would be an extension into open countryside and could have an adverse impact on the landscape. Highways access and the local network are considered to be unsuitable. The preferred sites can deliver sufficient housing for North Walsham.
NW40	Adjacent Holmfield, Little London	Housing	The site is remote and detached from the town centre and services. It would be an extension into open countryside and could have an adverse impact on the landscape. Highways access and the local network are considered to be unsuitable. The preferred sites can deliver sufficient housing for North Walsham.
NW41	Tungate Farm, Aylsham Road	Housing	This site is suitable to be identified as a preferred option as part of a combined site, however, on its own it will not deliver the comprehensive development or infrastructure required.  The combined sites NW08/1(part), NW08/2(part), NW09, NW11, NW14/53, NW28/1, NW28/2, NW41, NW56, NW57,
NW42	Land Adjacent Happisburgh Road	Housing	NW58 & NW59 will form part of the new allocation NW62.  The site is reasonably remote from the town center and services. It would be an extension into open countryside and could have an adverse impact on the landscape. Highways access and the local network are considered to be unsuitable. The preferred sites can deliver sufficient housing for North Walsham.
NW44	Paston College Lawns Site	Housing	The site is not available as Paston College is continuing to use the site.
NW46	Land at Fernbank, West of Bacton Road	Housing	The site is remote and detached from the town centre and services. It would be an extension into open countryside and could have an adverse impact on the landscape. Highways access and the local network are considered to be unsuitable. The preferred sites can deliver sufficient housing for North Walsham.
NW47	Land Adjacent Royston Cottage, Little London	Housing	The site is remote and detached from the town centre and services. It would be an extension into open countryside and could have an adverse impact on the landscape. Highways access and the local network are considered to be unsuitable. The preferred sites can deliver sufficient housing for North Walsham.
NW48	Land North of Royston Cottage, Little London	Housing	The site is remote and detached from the town centre and services. It would be an extension into open countryside and could have an adverse impact on the landscape. Highways access and the local network are considered to be unsuitable. The preferred sites can deliver sufficient housing for North Walsham.
NW49	Land at 22 Skeyton	Housing	The site is adjacent to the settlement boundary and any

	Road		review of the boundary should take into account the new
	Noud		western extension. This is a small site that may be more
			appropriate to come forward through an application process.
NW50	Land South of Anchor	Housing	The site is remote and detached from the town centre and
	Road		services. It would be an extension into open countryside and
			could have an adverse impact on the landscape. Highways
			access and the local network are considered to be unsuitable.
			The preferred sites can deliver sufficient housing for North
			Walsham.
NW51	Land at Southcroft,	Housing	The site is remote and detached from the town centre and
	Yarmouth Road		services. It would be an extension into open countryside and
			could have an adverse impact on the landscape. Highways
			access and the local network are considered to be unsuitable.
			The preferred sites can deliver sufficient housing for North
101/52			Walsham.
NW52	Land East of Bradfield	Mixed Use	The site is remote and detached from the town centre and
	Road		services. It would be an extension into open countryside and
			could have an adverse impact on the landscape. Highways access and the local network are considered to be unsuitable.
			The preferred sites can deliver sufficient housing for North
			Walsham.
NW54	Land West of Manor	Housing	The site is remote and detached from the town centre and
	Road		services. It would be an extension into open countryside and
	1.000		could have an adverse impact on the landscape. Highways
			access and the local network are considered to be unsuitable.
			The preferred sites can deliver sufficient housing for North
			Walsham.
NW55	Land Between Manor	Housing	The site is remote and detached from the town centre and
	Road & Happisburgh		services. It would be an extension into open countryside and
	Road		could have an adverse impact on the landscape. Highways
			access and the local network are considered to be unsuitable.
			The preferred sites can deliver sufficient housing for North
NI) A / E C	Landat Donalfield Dane		Walsham.
NW56	Land at Bradfield Road	Housing	This site is suitable to be identified as a preferred option as part of a combined site, however, on its own it will not deliver
			the comprehensive development or infrastructure required.
			the comprehensive development of infrastructure required.
			The combined sites NW08/1(part), NW08/2(part), NW09,
			NW11, NW14/53, NW28/1, NW28/2, NW41, NW56, NW57,
			NW58 & NW59 will form part of the new allocation NW62.
NW08	Land To The South Of	Housing	The site is remote and detached from the town centre and
	North Walsham		services. It would be an extension into open countryside and
			could have an adverse impact on the landscape. Highways
			access and the local network are considered to be unsuitable.
			The preferred sites can deliver sufficient housing for North
			Walsham.
NW57	Land At Greens Road	Housing	This site is suitable to be identified as a preferred option as
			part of a combined site, however, on its own it will not deliver
			the comprehensive development or infrastructure required.
			The combined sites NW08/1(part), NW08/2(part), NW09,
			NW11, NW14/53, NW28/1, NW28/2, NW41, NW56, NW57,
			NW11, NW14/33, NW26/1, NW26/2, NW41, NW36, NW37, NW58 & NW59 will form part of the new allocation NW62.
NW58	Land South Cromer	Housing	Part of this site is suitable to be identified as a preferred
	Road		option as part of a combined site, however, on its own it will
			not deliver the comprehensive development or infrastructure
			required.
			The combined sites NW08/1(part), NW08/2(part), NW09,
			NW11, NW14/53, NW28/1, NW28/2, NW41, NW56, NW57,
	i e	•	
	Land West Of Bradfield		NW58 & NW59 will form part of the new allocation NW62.  This site is suitable to be identified as a preferred option as

	Road		part of a combined site, however, on its own it will not deliver the comprehensive development or infrastructure required.  The combined sites NW08/1(part), NW08/2(part), NW09, NW11, NW14/53, NW28/1, NW28/2, NW41, NW56, NW57, NW58 & NW59 will form part of the new allocation NW62.
NW60	Land Between Lyngate Road And The Street	Housing	The site is remote and detached from the town centre and services. It would be an extension into open countryside and could have an adverse impact on the landscape. Highways access and the local network are considered to be unsuitable. The preferred sites can deliver sufficient housing for North Walsham.
NW61	Wayside Farm, Skeyton Road	Mixed Use	The site is reasonably remote from town and would have an adverse impact on the landscape. The preferred sites can deliver sufficient housing for North Walsham.
NW01/A	Land at Norwich Road & Nursery Drive	Housing	Previously preferred option and the revised site is now NW01/B.

## **Sheringham Preferred Options**

Site Ref	Site Name	Proposed Use	Why it is preferred
SH04	Land adjoining Seaview Crescent	Housing	The site is well positioned for access to the town centre, school and services. There are public transport options available.  Although the site is within the Area of Outstanding Natural Beauty, it is well-contained in the landscape. The site scores positively in the Sustainability Appraisal. The site is considered to be one of the most sustainable and suitable of the Sheringham alternatives.
SH07	Former Allotments Adjacent to Splash	Housing	Land to the west of Sheringham can provide housing required for Sheringham and open space along with a landscaped buffer on this approach into town. The site is well located to the town centre, services and schools. There are public transport options available from the site. The site scores positively in the Sustainability Appraisal.
SH18/1B	Land South of Butts Lane	Housing	Land to the south of Sheringham can provide housing required for Sheringham. Although located within the Area of Outstanding Natural Beauty, the site is visually well screened by the surrounding landform and woodland to the south. The site is well located to the town centre, services and schools. There are public transport options available from the site. The site is considered to be one of the most sustainable and suitable of the Sheringham alternatives.

# Sheringham Alternative Site Options

Site Ref	Site Name	Proposed Use	Why it is not preferred
SH10	Land at Morley Hill	Housing	The site has a number of constraints and development would adversely affect the settlement. The site provides important open space with recreational value which is prominent in the landscape. Development in this location would have a greater material impact on the Area of Outstanding Natural Beauty than the preferred sites.  There is no possibility of creating suitable access to the site and the local road network is considered to be unsuitable.  Furthermore the site is not available for development. For these reasons the site is not considered suitable for allocation as part of the Local Plan. Furthermore the preferred sites can deliver sufficient housing for Sheringham.
SH11	Land Adjacent To Sheringham House	Housing	The site is not considered to be suitable for development, it forms the entrance to Sheringham House, and the main accesses

			run through the site. The site makes a contribution to the
			character of Sheringham House. Furthermore the preferred sites
			can deliver sufficient housing for Sheringham.
SH12	Land at Westcliff	Mixed Use	The site is discounted due to size.
SH13	Land South of	Housing	The site is not considered to be suitable for development, the
=	Woodfields School		site cannot be satisfactorily accessed and development would
			result in significant increase in traffic through Upper
			Sheringham. Furthermore The preferred sites can deliver
			sufficient housing for Sheringham.
SH16	Land Adjacent Beeston	Housing	The site is not considered to be suitable for development, the
	Regis Caravan Site		site is in an elevated position which is visible in the landscape.
			Development would extend into the open countryside and
			have a negative effect on the quality of the landscape and
			could have an impact on the heritage assets located to the
			south of the site. The site provides important open space with
			recreational use. Furthermore the preferred sites can deliver
CU1.C /1	Land off Nelson Road	Harraina	sufficient housing for Sheringham.
SH16/1	Land off Nelson Road	Housing	The site is not considered to be suitable for development, it is in an elevated position which is visible in the landscape.
			Development would extend into the open countryside and
			have a negative effect on the quality of the landscape and
			could have an impact on the heritage assets located to the
			south of the site. The preferred sites can deliver sufficient
			housing for Sheringham.
SH17	Land At Beeston Regis	Housing	The site is not suitable for development, it provides important
	Common		open space with recreational value and development could
			have a negative effect on the quality of the landscape.
			Furthermore the preferred sites can deliver sufficient housing
			for Sheringham.
SH18/1A	Land South of Butts	Housing	Part of the site is considered suitable for allocation and has
	Lane		been identified as a preferred option SH18/1B.
			Site SH18/1A comprises a larger area which encroaches into
			the open countryside, development would have a negative
			effect on views available of the site from Upper Sheringham.
			Furthermore the preferred sites including site SH18/1B can
SH18/2	Land South of Butts	Housing	deliver sufficient housing for Sheringham.  The site is not considered to be suitable for development, the
2H18/2	Land South of Butts	Housing	site is highly visible in the landscape. Development of this site
	Lane		would have a negative effect on the quality of the landscape
			by reducing the rural character and extending into the open
			countryside and would have a greater material impact on the
			Area of Outstanding Natural Beauty than the preferred sites.
			The preferred sites can deliver sufficient housing for
			Sheringham.
SH19	Land North Of Butts	Housing	The site is not considered to be suitable for development, the
31113	Lane	J	site is highly visible in the landscape. Development of this site
			would have a negative effect on the quality of the landscape
			by extending into the open countryside and development
			would result in significant increase in traffic through Upper
			Sheringham. The preferred sites can deliver sufficient housing
			for Sheringham.
SH20	Land Adjacent To	Housing	The site is not considered suitable for development, the site is
	Blowlands Lane		highly visible in the landscape. Development of this site
			would have a negative effect on the quality of the landscape
			by extending into the open countryside and development
			would result in significant increase in traffic through Upper
			Sheringham. The preferred sites can deliver sufficient housing
CHICA		<del> </del>	for Sheringham.
SH22	'Tradewinds',	Housing	The site is not considered to be suitable for development, the
	Weybourne Road		site is remote and detached from the town and development
			would extend into the open countryside. The site cannot be

			satisfactorily accessed. Furthermore the preferred sites can deliver sufficient housing for Sheringham.
SH23	Land Adjacent Clock Tower	Housing	The site falls within the settlement boundary of Sheringham. The site is not available during the plan period. Furthermore there are more preferable sites available in Sheringham.
SH25	Land at Weybourne Road	Housing	The site is not considered to be suitable for development, the site is highly visible in the landscape and is remote and detached from the town. Development of this site would have a negative effect on the quality of the landscape by reducing the rural character and extending into the open countryside. The preferred sites can deliver sufficient housing for Sheringham.

## **Stalham Preferred Options**

Site Ref	Site Name	Proposed Use	Why it is preferred
ST19/A	Land Adjacent Ingham Road	Housing	Land Adjacent Ingham Road can provide housing required for Stalham and open space. The site is well related to existing residential area and to the town centre, services and schools. There are public transport options available from the site. The site scores positively in the sustainability appraisal. This is considered to be one of the most sustainable and suitable of the Stalham alternatives.
ST23/2	Land North of Yarmouth Road, East of Broadbeach Gardens	Housing	Land North of Yarmouth Road can provide housing required for Stalham, open space and employment and community / commercial land. The site is well contained within the landscape. It is well connected to the town centre, schools and services. There are public transport options available from the site. This is considered to be one of the most sustainable and suitable of the Stalham alternatives.

# Stalham Alternative Site Options

Site Ref	Site Name	Proposed Use	Why it is not preferred
ST03	Site To The North Of Weaver's Close	Housing	Whilst this site could be suitable for housing, the availability of the site is unknown and therefore it cannot be considered to be deliverable at this stage.
ST04	Land at Brumstead Road / Calthorpe Close	Mixed Use	The site is not considered to be suitable for development.  Development of this site would extend into the open countryside and would have a greater impact on the quality of the landscape than the preferred sites. It is also further from the town centre and schools and includes a larger area of high grade agricultural land. The preferred sites can deliver sufficient housing for Stalham.
ST05	Land Off Campingfield Lane	Housing	The site is not considered to be suitable for development, the site cannot be satisfactorily accessed. The preferred sites can deliver sufficient housing for Stalham.
ST06	Land Adjoining Lancaster Close	Housing	The site is not considered to be suitable for development.  Development of this site would extend into the open countryside and would have a greater impact on the quality of the landscape than the preferred sites and includes a larger area of high grade agricultural land. The preferred sites can deliver sufficient housing for Stalham.
ST07	Land At Stalham Green	Housing	There are no significant issues related to this site, however, the site goes beyond what would be considered as the natural limits of the town and would only be suitable for a small number of dwellings, yielding few, if any, affordable and having no other advantages. Furthermore the preferred sites can deliver sufficient housing for Stalham.
ST10	Land At Stalham Green	Housing	The site is not considered to be suitable for development, the

ST11		<u></u>		
ST11				site cannot be satisfactorily accessed and the site has poor
ST11				
Goose Lane    Settlement, as there are preferable sites available in Stalham, it is not considered to be suitable for allocation in this local plan. The site has a number of constraints and development would adversely affect the settlement. Development of this site would be located within the open countryside which would have a negative effect on the quality of the landscape reducing the rural character. The site is detached from Stalham and has poor access to services and facilities with no safe pedestrian access.    ST12	CT44	Land At Field Land	I I a contra a	
it is not considered to be suitable for allocation in this local plan. The site has a number of constraints and development would adversely affect the settlement. Development of this site would be located within the open countryside which would have a negative effect on the quality of the landscape reducing the rural character. The site is detached from Stalham and has poor access to services and facilities with no safe pedestrian access.  The site has a number of constraints and development would adversely affect the settlement. Development of this site would have a negative effect on the quality of the landscape extending into the open countryside and would lead to the coalescence of Stalham and Sutton, harming the distinctive character of the area. The site is remote from Stalham and has poor access to services and facilities. The preferred sites can deliver sufficient housing for Stalham.  ST16  Land Adjacent Stepping Stone Lane / Brumstead Road  This is a large site, which is poorly integrated with the existing town and is very prominent in the landscape. Development on this site would result in a significant extension into the open countryside which would have a negative effect on the quality of the landscape and is remote from the town centre and services including schools. Includes a large area of high grade agricultural land. For these reasons the site is not considered suitable for allocation as part of this Local Plan. The preferred sites can deliver sufficient housing for Stalham.  ST17  Land East Of Chapel Field Road  Housing This is a large site, which is poorly integrated with the existing town and is very prominent in the landscape. Development on this site would result in a significant extension into the open countryside adversely affecting the character of the area and this sensitive landscape. The area contributes towards the setting of the Broads and development would have a significant impact on SSSI, SAC, SPA and Ramsar site. Furthermore the site cannot be astifactorily accessed, the highw	5111		Housing	
plan. The site has a number of constraints and development would adversely affect the settlement. Development of this site would be located within the open countryside which would have a negative effect on the quality of the landscape reducing the rural character. The site is detached from Staham and has poor access to services and facilities with no safe pedestrian access.  ST12 Glebe Land Housing The site has a number of constraints and development would dave selves ly affect the settlement. Development of this site would have a negative effect on the quality of the landscape extending into the open countryside and would lead to the coalescence of Staham and Sutron, harming the distinctive character of the area. The site is remote from Staham and has poor access to services and facilities. The preferred sites can deliver sufficient housing for Staham.  ST15 Glebe Land Housing Planning permission approved by Development Committee or 17 May 2018.  ST16 Staham and Sutron, harming the distinctive character of the area. The site is remote from Staham and has poor access to services and facilities. The preferred sites can deliver sufficient housing for Staham.  Planning permission approved by Development Committee or 17 May 2018.  This is a large site, which is poorly integrated with the existing town and is very prominent in the landscape. Development on this site would result in a significant extension into the open countryside which would have a negative effect on the quality of the landscape and is remote from the town centre and services including schools. Includes a large area of high grade agricultural land. For these reasons the site is not considered suitable for allocation as part of this Local Plan. The preferred sites can deliver sufficient housing for Staham.  This is a large site, which is poorly integrated with the existing of the Broads and development would have a significant extension into the open countryside adversely affecting the character of the area and this sensitive landscape. Development		Goose Lane		·
would adversely affect the settlement. Development of this site would be located within the open countryside which would have a negative effect on the quality of the landscape reducing the rural character. The site is detached from Stalham and has poor access to services and facilities with no safe pedestrian access.  ST12 Glebe Land Housing The site has a number of constraints and development would adversely affect the settlement. Development of this site would have a negative effect on the quality of the landscape extending into the open countryside and would lead to the coalescence of Stalham and Sutton, harming the distinctive character of the area. The site is remote from Stalham and has poor access to services and facilities. The preferred sites can deliver sufficient housing for Stalham.  ST15 Glebe Land Housing Planning permission approved by Development Committee or 17 May 2018.  ST16 Land Adjacent Stepping Stone Lane / Brumstead Road Road Road Road Road Road Road Ro				
would be located within the open countryside which would have a negative effect on the quality of the landscape reducing the rural character. The site is detached from Stalham and has poor access to services and facilities with no safe pedestrian access.  ST12 Glebe Land Housing The site has a number of constraints and development would adversely affect the settlement. Development of this site would have a negative effect on the quality of the landscape extending into the open countryside and would lead to the coalescence of Stalham and Sutton, harming the distinctive character of the area. The site is remote from Stalham and has poor access to services and facilities. The preferred sites can deliver sufficient housing for Stalham.  ST16 Slobe Land Housing Planning permission approved by Development Committee on 17 May 2018.  This is a large site, which is poorly integrated with the existing town and is very prominent in the landscape. Development on this site would result in a significant extension into the open countryside which would have a negative effect on the quality of the landscape and is remote from the town centre and services including schools. Includes a large area of high grade agricultural land. Forthese reasons the site not considered suitable for allocation as part of this Local Plant. The preferred sites can deliver sufficient housing for Stalham.  This is a large site, which is poorly integrated with the existing town and is very prominent in the landscape. Development on this site would result in a significant extension into the open countryside adversely affecting the character of the area and this sensitive landscape. The area continues towards the setting of the Broads and development would have a significant extension into the open countryside adversely affecting the character of the area and this sensitive landscape. The area continues towards the setting of the Broads and development would have a significant extension into the open countryside adversely affecting the character of the a				· ·
have a negative effect on the quality of the landscape reduced in the rural character. The site is detached from Stalham and has poor access to services and facilities with no safe pedestrian access.  ST12 Glebe Land Housing The site has a number of constraints and development would adversely affect the settlement. Development of this site would have a negative effect on the quality of the landscape extending into the open countryside and would lead to the coalescence of Stalham and Sutton, harming the distinctive character of the area. The site is remote from Stalham and has poor access to services and facilities. The preferred sites can deliver sufficient housing for Stalham.  ST15 Glebe Land Housing Planning permission approved by Development Committee or 17 May 2018.  ST16 Land Adjacent Stepping Stone Lane / Brumstead Road Planning permission approved by Development Committee or 17 May 2018.  This is a large site, which is poorly integrated with the existing town and is very prominent in the landscape. Development on this site would result in a significant extension into the open countryside which would have a negative effect on the quality of the landscape and is remote from the town centre and services including schools. Includes a large area of high grade agricultural land. Forthese reasons the site is not considered suitable for allocation as part of this Local Plan. The preferred sites can deliver sufficient housing for Stalham.  ST17 Land East Of Chapel Field Road Housing This is a large site, which is poorly integrated which the existing town and is very prominent in the landscape. Development on this site would result in a significant extension into the open countryside adversely affecting the character of the area and this sensitive landscape. Development on this site would result in a significant extension into the open countryside adversely affecting the character of the area and this sensitive landscape. The area contributes towards the setting of the Broads and development would have a signific				
## The rural character. The site is detached from Stalham and has poor access to services and facilities with no safe pedestrian access.  ## The site has a number of constraints and development would adversely affect the settlement. Development of this site would have a negative effect on the quality of the landscape extending into the open countryside and would lead to the coalescence of Stalham and Sutton, harming the distinctive character of the area. The site is remote from Stalham and has poor access to services and facilities. Thereferred sites can deliver sufficient housing for Stalham.  ### ST15 Glebe Land Housing Housing Flore Stalham.  ### ST16 Land Adjacent Stepping Stone Lane				
ST12   Glebe Land   Housing   The site has a number of constraints and development would adversely affect the settlement. Development of this site would have a negative effect on the quality of the landscape extending into the open countryside and would lead to the coalescence of Stalham and Sutton, harming the distinctive character of the area. The site is remote from Stalham and has poor access to services and facilities. The preferred sites can deliver sufficient housing for Stalham.    ST15				
ST12   Glebe Land				
ST12   Glebe Land   Housing   The site has a number of constraints and development would adversely affect the settlement. Development of this site would have a negative effect on the quality of the landscape extending into the open countryside and would lead to the coalescence of Stalham and Sutton, harming the distinctive character of the area. The site is remote from Stalham and has poor access to services and facilities. The preferred sites can deliver sufficient housing for Stalham.    ST15				
adversely affect the settlement. Development of this site would have a negative effect on the quality of the landscape extending into the open countryside and would lead to the coalescence of Stalham and Sutton, harming the distinctive character of the area. The site is remote from Stalham and has poor access to services and facilities. The preferred sites can deliver sufficient housing for Stalham.  ST15  Glebe Land  Housing  Flanning permission approved by Development Committee or 17 May 2018.  This is a large site, which is poorly integrated with the existing town and is very prominent in the landscape. Development on this site would result in a significant extension into the open countryside which would have a negative effect on the quality of the landscape and is remote from the town centre and services including schools. Includes a large area of high grade agricultural land. Forthese reasons the site is not considered suitable for allocation as part of this Local Plan. The preferred sites can deliver sufficient housing for Stalham.  This is a large site, which is poorly integrated with the existing town and is very prominent in the landscape. Development on this site would result in a significant extension into the open countryside adversely affecting the character of the area and this sensitive landscape. The area contributes towards the setting of the Broads and development would have a significant impact on SSSI, SAC, SPA and Ramsar site. Furthermore the site cannot be satisfactorily accessed, the highway network is considered to be sub-standard and is segregated from Stalham by the A149. For these reasons the site is not considered suitable for allocation as part of this Local Plan. The preferred sites can deliver sufficient housing for Stalham.  ST18/1  Land To North Of Teresa Road  Housing  This is te is prominent in the landscape and poorly integrated with the existing town. Development on this site would extend into the open countryside and would have a greater impact on the quality of the landsca	ST12	Glebe Land	Housing	
extending into the open countryside and would lead to the coalescence of Stalham and Sutton, harming the distinctive character of the area. The site is remote from Stalham and has poor access to services and facilities. The preferred sites can deliver sufficient housing for Stalham.  ST15 Glebe Land Housing Planning permission approved by Development Committee on 17 May 2018.  ST16 Land Adjacent Stepping Stone Lane / Brumstead Road Planning permission approved by Development Committee on 17 May 2018.  ST16 Stone Lane / Brumstead Road Planning step site, which is poorly integrated with the existing town and is very prominent in the landscape. Development on this site would result in a significant extension into the open countryside which would have a negative effect on the quality of the landscape and is remote from the town centre and services including schools. Includes a large area of high grade agricultural land. Forthese reasons the site is not considered suitable for allocation as part of this Local Plan. The preferred sites can deliver sufficient housing for Stalham.  ST17 Land East Of Chapel Field Road Housing This is a large site, which is poorly integrated with the existing town and is very prominent in the landscape. Development on this site would result in a significant extension into the open countryside adversely affecting the character of the area and this sensitive landscape. The area contributes towards the setting of the Broads and development would have a significant impact on SSSI, SAC, SPA and Ramars site. Furthermore the site cannot be satisfactorily accessed, the highway network is considered to be sub-standard and is segregated from Stalham by the A149. For these reasons the site is not considered suitable for allocation as part of this Local Plan. The preferred sites can deliver sufficient housing for Stalham.  ST18/1 Land To North Of Teresa Road Housing This is the is not considered with the existing town. Development of this site would extending the preferred sites and includes a large				
coalescence of Stalham and Sutton, harming the distinctive character of the area. The site is remote from Stalham and has poor access to services and facilities. The preferred sites can deliver sufficient housing for Stalham.  ST15 Glebe Land Housing Planning permission approved by Development Committee or 17 May 2018.  ST16 Land Adjacent Stepping Stone Lane / Brumstead Road This is a large site, which is poorly integrated with the existing town and is very prominent in the landscape. Development on this site would result in a significant extension into the open countryside which would have a negative effect on the quality of the landscape and is remote from the town centre and services including schools. Includes a large area of high grade agricultural land. For these reasons the site is not considered suitable for allocation as part of this Local Plan. The preferred sites can deliver sufficient housing for Stalham.  ST17 Land East Of Chapel Field Road This is a large site, which is poorly integrated with the existing town and is very prominent in the landscape. Development on this site would result in a significant extension into the open countryside adversely affecting the character of the area and this sensitive landscape. The area contributes towards the setting of the Broads and development would have a significant impact on SSSI, SAC, SPA and Ramsar site. Furthermore the site cannot be satisfactorily accessed, the highway network is considered suitable for allocation as part of this segregated from Stalham by the A149. For these reasons the site is not considered suitable for allocation as part of this Local Plan. The preferred sites can deliver sufficient housing for Stalham.  ST18/1 Land To North Of Teresa Road Thousing This site is prominent in the landscape and poorly integrated with the existing town. Development of this site would extend into the open countryside and would have a greater impact on the quality of the landscape than the preferred sites and includes a large area of high grade agricult				would have a negative effect on the quality of the landscape
character of the area. The site is remote from Stalham and has poor access to services and facilities. The preferred sites can deliver sufficient housing for Stalham.  ST16 Glebe Land Housing Planning permission approved by Development Committee or 17 May 2018.  ST16 Land Adjacent Stepping Stone Lane / Brumstead Road   This is a large site, which is poorly integrated with the existing town and is very prominent in the landscape. Development on this site would result in a significant extension into the open countryside which would have a negative effect on the quality of the landscape and is remote from the town centre and services including schools. Includes a large area of high grade agricultural land. For these reasons the site is not considered suitable for allocation as part of this Local Plan. The preferred sites can deliver sufficient housing for Stalham.  ST17 Land East Of Chapel Housing This is a large site, which is poorly integrated with the existing town and is very prominent in the landscape. Development on this site would result in a significant extension into the open countryside adversely affecting the character of the area and this sensitive landscape. The area contributes towards the setting of the Broads and development would have a significant impact on SSSI, SAC, SPA and Ramsar site. Furthermore the site cannot be satisfactorily accessed, the highway network is considered to be sub-standard and is segregated from Stalham by the A149. For these reasons the site is not considered suitable for allocation as part of this Local Plan. The preferred sites can deliver sufficient housing for Stalham.  ST18/1 Land To North Of Teresa Road This site is prominent in the landscape and poorly integrated with the existing town. Development of this site would extend includes a larger area of high grade agricultural land. It is also further from the town centre and schools and there is no possibility of creating suitable access. The site is not considered to be suitable for allocation and has been identified				extending into the open countryside and would lead to the
ST15 Glebe Land Housing Planning permission approved by Development Committee or 17 May 2018.  ST16 Land Adjacent Stepping Stone Lane / Brumstead Road Planning permission approved by Development Committee or 17 May 2018.  This is a large site, which is poorly integrated with the existing town and is very prominent in the landscape. Development on this site would result in a significant extension into the open countryside which would have a negative effect on the quality of the landscape and is remote from the town centre and services including schools. Includes a large area of high grade agricultural land. Forthese reasons the site is not considered suitable for allocation as part of this Local Plan. The preferred sites can deliver sufficient housing for Stalham.  This is a large site, which is poorly integrated with the existing town and is very prominent in the landscape. Development on this site would result in a significant extension into the open countryside adversely affecting the character of the area and this sensitive landscape. The area contributes towards the setting of the Broads and development would have a significant impact on SSIs, SAC, SPA and Ramsar site. Furthermore the site cannot be satisfactorily accessed, the highway network is considered to be sub-standard and is segregated from Stalham by the Alap. For these reasons the site is not considered suitable for allocation as part of this Local Plan. The preferred sites can deliver sufficient housing for Stalham.  ST18/1 Land To North Of Teresa Road Teresa Road This site is prominent in the landscape and poorly integrated with the existing town. Development of this site would extend into the open countryside and would have a greater impact on the quality of the landscape than the preferred sites and includes a larger area of high grade agricultural land. It is also further from the town centre and schools and there is no possibility of creating suitable access. The site is not considered to be suitable for development. The preferred sites can				coalescence of Stalham and Sutton, harming the distinctive
ST15 Glebe Land Housing Planning permission approved by Development Committee or 17 May 2018.  ST16 Land Adjacent Stepping Stone Lane / Brumstead Road To North Of Teresa Road Road To North Of Teresa Road To North Of Teresa Road Road To North Of Teresa Road Road Road Road Road Road Road Roa				
ST15   Glebe Land				has poor access to services and facilities. The preferred sites
ST16 Land Adjacent Stepping Stone Lane / Brumstead Road Planus and is very prominent in the landscape. Development on this site would result in a significant extension into the open countryside which would have a negative effect on the quality of the landscape and is remote from the town centre and services including schools. Includes a large area of high grade agricultural land. For these reasons the site is not considered suitable for allocation as part of this Local Plan. The preferred sites can deliver sufficient housing for Stalham.  ST17 Land East Of Chapel Field Road This is a large site, which is poorly integrated with the existing town and is very prominent in the landscape. Development on this site would result in a significant extension into the open countryside adversely affecting the character of the area and this sensitive landscape. The area contributes towards the setting of the Broads and development would have a significant impact on SSSI, SAC, SPA and Ramsar site. Furthermore the site cannot be satisfactorily accessed, the highway network is considered to be sub-standard and is segregated from Stalham by the A149. For these reasons the site is not considered suitable for allocation as part of this Local Plan. The preferred sites can deliver sufficient housing for Stalham.  ST18/1 Land To North Of Teresa Road Thousing Treesa Road Teresa Road Tere				
Stone Lane / Brumstead Road  town and is very prominent in the landscape. Development on this site would result in a significant extension into the open countryside which would have a negative effect on the quality of the landscape and is remote from the town centre and services including schools. Includes a large area of high grade agricultural land. Forthese reasons the site is not considered suitable for allocation as part of this Local Plan. The preferred sites can deliver sufficient housing for Stalham.  ST17  Land East Of Chapel Field Road  Housing Field Road  Housing Field Road  Housing Field Road  Housing Field Road  This is a large site, which is poorly integrated with the existing town and is very prominent in the landscape. Development on this site would result in a significant extension into the open countryside adversely affecting the character of the area and this sensitive landscape. The area contributes towards the setting of the Broads and development would have a significant impact on SSSI, SAC, SPA and Ramsar site. Furthermore the site cannot be satisfactorily accessed, the highway network is considered to be sub-standard and is segregated from Stalham by the A149. For these reasons the site is not considered suitable for allocation as part of this Local Plan. The preferred sites can deliver sufficient housing for Stalham.  ST18/1  Land To North Of Teresa Road  This site is prominent in the landscape and poorly integrated with the existing town. Development of this site would extend into the open countryside and would have a greater impact on the quality of the landscape than the preferred sites and includes a larger area of high grade agricultural land. It is also further from the town centre and schools and there is no possibility of creating suitable access. The site is not considered to be suitable for development. The preferred sites can deliver sufficient housing for Stalham.  Part of the site is considered suitable for allocation and has been identified as a preferred option ST19/A.	ST15	Glebe Land	Housing	
on this site would result in a significant extension into the open countryside which would have a negative effect on the quality of the landscape and is remote from the town centre and services including schools. Includes a large area of high grade agricultural land. Forthese reasons the site is not considered suitable for allocation as part of this Local Plan. The preferred sites can deliver sufficient housing for Stalham.  ST17  Land East Of Chapel Field Road  Housing This is a large site, which is poorly integrated with the existing town and is very prominent in the landscape. Development on this site would result in a significant extension into the open countryside adversely affecting the character of the area and this sensitive landscape. The area contributes towards the setting of the Broads and development would have a significant impact on SSSI, SAC, SPA and Ramsar site. Furthermore the site cannot be satisfactorily accessed, the highway network is considered to be sub-standard and is segregated from Stalham by the A149. For these reasons the site is not considered suitable for allocation as part of this Local Plan. The preferred sites can deliver sufficient housing for Stalham.  ST18/1  Land To North Of Teresa Road  This site is prominent in the landscape and poorly integrated with the existing town. Development of this site would extend into the open countryside and would have a greater impact on the quality of the landscape than the preferred sites and includes a larger area of high grade agricultural land. It is also further from the town centre and schools and there is no possibility of creating suitable access. The site is not considered to be suitable for development. The preferred sites can deliver sufficient housing for Stalham.  Part of the site is considered suitable for allocation and has been identified as a preferred option ST19/A.	ST16	Land Adjacent Stepping	Mixed Use	This is a large site, which is poorly integrated with the existing
open countryside which would have a negative effect on the quality of the landscape and is remote from the town centre and services including schools. Includes a large area of high grade agricultural land. Forthese reasons the site is not considered suitable for allocation as part of this Local Plan. The preferred sites can deliver sufficient housing for Stalham.  ST17 Land East Of Chapel Field Road  Housing Field Road  Housing This is a large site, which is poorly integrated with the existing town and is very prominent in the landscape. Development on this site would result in a significant extension into the open countryside adversely affecting the character of the area and this sensitive landscape. The area contributes towards the setting of the Broads and development would have a significant impact on SSSI, SAC, SPA and Ramsar site. Furthermore the site cannot be satisfactorily accessed, the highway network is considered to be sub-standard and is segregated from Stalham by the A149. For these reasons the site is not considered suitable for allocation as part of this Local Plan. The preferred sites can deliver sufficient housing for Stalham.  ST18/1 Land To North Of Teresa Road  This site is prominent in the landscape and poorly integrated with the existing town. Development of this site would extend the existing town. Development of this site would extend into the open countryside and would have a greater impact on the quality of the landscape than the preferred sites and includes a larger area of high grade agricultural land. It is also further from the town centre and schools and there is no possibility of creating suitable access. The site is not considered to be suitable for development. The preferred sites and includes a larger area of high grade agricultural land. It is also further from the town centre and schools and there is no possibility of creating suitable access. The site is not considered to be suitable for development. The preferred sites candeliver sufficient housing for Stalham.  Part of t		Stone Lane		town and is very prominent in the landscape. Development
quality of the landscape and is remote from the town centre and services including schools. Includes a large area of high grade agricultural land. Forthese reasons the site is not considered suitable for allocation as part of this Local Plan. The preferred sites can deliver sufficient housing for Stalham.  ST17 Land East Of Chapel Field Road  This is a large site, which is poorly integrated with the existing town and is very prominent in the landscape. Development on this site would result in a significant extension into the open countryside adversely affecting the character of the area and this sensitive landscape. The area contributes towards the setting of the Broads and development would have a significant impact on SSSI, SAC, SPA and Ramsar site. Furthermore the site cannot be satisfactorily accessed, the highway network is considered to be sub-standard and is segregated from Stalham by the A149. For these reasons the site is not considered suitable for allocation as part of this Local Plan. The preferred sites can deliver sufficient housing for Stalham.  ST18/1  Land To North Of Teresa Road  This site is prominent in the landscape and poorly integrated with the existing town. Development of this site would extend into the open countryside and would have a greater impact on the quality of the landscape than the preferred sites and includes a larger area of high grade agricultural land. It is also further from the town centre and schools and there is no possibility of creating suitable access. The site is not considered to be suitable for development. The preferred sites can deliver sufficient housing for Stalham.  ST19  Land Adjacent Ingham Road  Housing Part of the site is considered suitable for allocation and has been identified as a preferred option ST19/A.		/ Brumstead Road		on this site would result in a significant extension into the
and services including schools. Includes a large area of high grade agricultural land. Forthesereasons the site is not considered suitable for allocation as part of this Local Plan. The preferred sites can deliver sufficient housing for Stalham.  ST17 Land East Of Chapel Field Road  This is a large site, which is poorly integrated with the existing town and is very prominent in the landscape. Development on this site would result in a significant extension into the open countryside adversely affecting the character of the area and this sensitive landscape. The area contributes towards the setting of the Broads and development would have a significant impact on SSI, SAC, SPA and Ramsar site. Furthermore the site cannot be satisfactorily accessed, the highway network is considered to be sub-standard and is segregated from Stalham by the A149. For these reasons the site is not considered suitable for allocation as part of this Local Plan. The preferred sites can deliver sufficient housing for Stalham.  ST18/1 Land To North Of Teresa Road  This site is prominent in the landscape and poorly integrated with the existing town. Development of this site would extend into the open countryside and would have a greater impact on the quality of the landscape than the preferred sites and includes a larger area of high grade agricultural land. It is also further from the town centre and schools and there is no possibility of creating suitable access. The site is not considered to be suitable for development. The preferred sites can deliver sufficient housing for Stalham.  ST19 Land Adjacent Ingham Road  Housing Part of the site is considered suitable for allocation and has been identified as a preferred option ST19/A.				
grade agricultural land. Forthese reasons the site is not considered suitable for allocation as part of this Local Plan. The preferred sites can deliver sufficient housing for Stalham.  ST17 Land East Of Chapel Field Road  This is a large site, which is poorly integrated with the existing town and is very prominent in the landscape. Development on this site would result in a significant extension into the open countryside adversely affecting the character of the area and this sensitive landscape. The area contributes towards the setting of the Broads and development would have a significant impact on SSSI, SAC, SPA and Ramsar site. Furthermore the site cannot be satisfactorily accessed, the highway network is considered to be sub-standard and is segregated from Stalham by the A149. For these reasons the site is not considered suitable for allocation as part of this Local Plan. The preferred sites can deliver sufficient housing for Stalham.  ST18/1 Land To North Of Teresa Road  This site is prominent in the landscape and poorly integrated with the existing town. Development of this site would extend into the open countryside and would have a greater impact on the quality of the landscape than the preferred sites and includes a larger area of high grade agricultural land. It is also further from the town centre and schools and there is no possibility of creating suitable access. The site is not considered to be suitable for development. The preferred sites can deliver sufficient housing for Stalham.  ST19 Land Adjacent Ingham Road  Housing Part of the site is considered suitable for allocation and has been identified as a preferred option ST19/A.				
Considered suitable for allocation as part of this Local Plan. The preferred sites can deliver sufficient housing for Stalham.    ST17				
ST17 Land East Of Chapel Field Road  Housing This is a large site, which is poorly integrated with the existing town and is very prominent in the landscape. Development on this site would result in a significant extension into the open countryside adversely affecting the character of the area and this sensitive landscape. The area contributes towards the setting of the Broads and development would have a significant impact on SSSI, SAC, SPA and Ramsar site. Furthermore the site cannot be satisfactorily accessed, the highway network is considered to be sub-standard and is segregated from Stalham by the A149. For these reasons the site is not considered suitable for allocation as part of this Local Plan. The preferred sites can deliver sufficient housing for Stalham.  ST18/1 Land To North Of Teresa Road  This site is prominent in the landscape and poorly integrated with the existing town. Development of this site would extend into the open countryside and would have a greater impact on the quality of the landscape than the preferred sites and includes a larger area of high grade agricultural land. It is also further from the town centre and schools and there is no possibility of creating suitable access. The site is not considered to be suitable for development. The preferred sites can deliver sufficient housing for Stalham.  ST19 Land Adjacent Ingham Road  Housing Part of the site is considered suitable for allocation and has been identified as a preferred option ST19/A.				
ST17				
Field Road  town and is very prominent in the landscape. Development on this site would result in a significant extension into the open countryside adversely affecting the character of the area and this sensitive landscape. The area contributes towards the setting of the Broads and development would have a significant impact on SSSI, SAC, SPA and Ramsar site. Furthermore the site cannot be satisfactorily accessed, the highway network is considered to be sub-standard and is segregated from Stalham by the A149. For these reasons the site is not considered suitable for allocation as part of this Local Plan. The preferred sites can deliver sufficient housing for Stalham.  ST18/1  Land To North Of Teresa Road  This site is prominent in the landscape and poorly integrated with the existing town. Development of this site would extend into the open countryside and would have a greater impact on the quality of the landscape than the preferred sites and includes a larger area of high grade agricultural land. It is also further from the town centre and schools and there is no possibility of creating suitable access. The site is not considered to be suitable for development. The preferred sites can deliver sufficient housing for Stalham.  ST19  Land Adjacent Ingham Road  Housing  Part of the site is considered suitable for allocation and has been identified as a preferred option ST19/A.				
on this site would result in a significant extension into the open countryside adversely affecting the character of the area and this sensitive landscape. The area contributes towards the setting of the Broads and development would have a significant impact on SSSI, SAC, SPA and Ramsar site. Furthermore the site cannot be satisfactorily accessed, the highway network is considered to be sub-standard and is segregated from Stalham by the A149. For these reasons the site is not considered suitable for allocation as part of this Local Plan. The preferred sites can deliver sufficient housing for Stalham.  ST18/1  Land To North Of Teresa Road  This site is prominent in the landscape and poorly integrated with the existing town. Development of this site would extend into the open countryside and would have a greater impact on the quality of the landscape than the preferred sites and includes a larger area of high grade agricultural land. It is also further from the town centre and schools and there is no possibility of creating suitable access. The site is not considered to be suitable for development. The preferred sites can deliver sufficient housing for Stalham.  ST19  Land Adjacent Ingham Road  Housing Part of the site is considered suitable for allocation and has been identified as a preferred option ST19/A.	ST17	1	Housing	
open countryside adversely affecting the character of the area and this sensitive landscape. The area contributes towards the setting of the Broads and development would have a significant impact on SSSI, SAC, SPA and Ramsar site. Furthermore the site cannot be satisfactorily accessed, the highway network is considered to be sub-standard and is segregated from Stalham by the A149. For these reasons the site is not considered suitable for allocation as part of this Local Plan. The preferred sites can deliver sufficient housing for Stalham.  ST18/1  Land To North Of Teresa Road  Housing  This site is prominent in the landscape and poorly integrated with the existing town. Development of this site would extend into the open countryside and would have a greater impact on the quality of the landscape than the preferred sites and includes a larger area of high grade agricultural land. It is also further from the town centre and schools and there is no possibility of creating suitable access. The site is not considered to be suitable for development. The preferred sites can deliver sufficient housing for Stalham.  ST19  Land Adjacent Ingham  Road  Housing  Part of the site is considered suitable for allocation and has been identified as a preferred option ST19/A.		Fleid Road		
area and this sensitive landscape. The area contributes towards the setting of the Broads and development would have a significant impact on SSSI, SAC, SPA and Ramsar site. Furthermore the site cannot be satisfactorily accessed, the highway network is considered to be sub-standard and is segregated from Stalham by the A149. For these reasons the site is not considered suitable for allocation as part of this Local Plan. The preferred sites can deliver sufficient housing for Stalham.  ST18/1  Land To North Of Teresa Road  This site is prominent in the landscape and poorly integrated with the existing town. Development of this site would extend into the open countryside and would have a greater impact on the quality of the landscape than the preferred sites and includes a larger area of high grade agricultural land. It is also further from the town centre and schools and there is no possibility of creating suitable access. The site is not considered to be suitable for development. The preferred sites can deliver sufficient housing for Stalham.  ST19  Land Adjacent Ingham Road  Housing  Part of the site is considered suitable for allocation and has been identified as a preferred option ST19/A.				
towards the setting of the Broads and development would have a significant impact on SSSI, SAC, SPA and Ramsar site. Furthermore the site cannot be satisfactorily accessed, the highway network is considered to be sub-standard and is segregated from Stalham by the A149. For these reasons the site is not considered suitable for allocation as part of this Local Plan. The preferred sites can deliver sufficient housing for Stalham.  ST18/1  Land To North Of Teresa Road  Housing  This site is prominent in the landscape and poorly integrated with the existing town. Development of this site would extend into the open countryside and would have a greater impact on the quality of the landscape than the preferred sites and includes a larger area of high grade agricultural land. It is also further from the town centre and schools and there is no possibility of creating suitable access. The site is not considered to be suitable for development. The preferred sites can deliver sufficient housing for Stalham.  ST19  Land Adjacent Ingham Road  Housing  Part of the site is considered suitable for allocation and has been identified as a preferred option ST19/A.				
have a significant impact on SSSI, SAC, SPA and Ramsar site. Furthermore the site cannot be satisfactorily accessed, the highway network is considered to be sub-standard and is segregated from Stalham by the A149. For these reasons the site is not considered suitable for allocation as part of this Local Plan. The preferred sites can deliver sufficient housing for Stalham.  ST18/1  Land To North Of Teresa Road  Housing  This site is prominent in the landscape and poorly integrated with the existing town. Development of this site would extend into the open countryside and would have a greater impact on the quality of the landscape than the preferred sites and includes a larger area of high grade agricultural land. It is also further from the town centre and schools and there is no possibility of creating suitable access. The site is not considered to be suitable for development. The preferred sites can deliver sufficient housing for Stalham.  ST19  Land Adjacent Ingham Road  Housing  Part of the site is considered suitable for allocation and has been identified as a preferred option ST19/A.				
Furthermore the site cannot be satisfactorily accessed, the highway network is considered to be sub-standard and is segregated from Stalham by the A149. For these reasons the site is not considered suitable for allocation as part of this Local Plan. The preferred sites can deliver sufficient housing for Stalham.  ST18/1  Land To North Of Teresa Road  Housing  This site is prominent in the landscape and poorly integrated with the existing town. Development of this site would extend into the open countryside and would have a greater impact on the quality of the landscape than the preferred sites and includes a larger area of high grade agricultural land. It is also further from the town centre and schools and there is no possibility of creating suitable access. The site is not considered to be suitable for development. The preferred sites can deliver sufficient housing for Stalham.  ST19  Land Adjacent Ingham Road  Housing  Part of the site is considered suitable for allocation and has been identified as a preferred option ST19/A.				
highway network is considered to be sub-standard and is segregated from Stalham by the A149. For these reasons the site is not considered suitable for allocation as part of this Local Plan. The preferred sites can deliver sufficient housing for Stalham.  ST18/1 Land To North Of Teresa Road  Teresa Road  Housing  This site is prominent in the landscape and poorly integrated with the existing town. Development of this site would extend into the open countryside and would have a greater impact on the quality of the landscape than the preferred sites and includes a larger area of high grade agricultural land. It is also further from the town centre and schools and there is no possibility of creating suitable access. The site is not considered to be suitable for development. The preferred sites can deliver sufficient housing for Stalham.  ST19  Land Adjacent Ingham Road  Housing  Part of the site is considered suitable for allocation and has been identified as a preferred option ST19/A.				
segregated from Stalham by the A149. For these reasons the site is not considered suitable for allocation as part of this Local Plan. The preferred sites can deliver sufficient housing for Stalham.  ST18/1  Land To North Of Teresa Road  Housing  This site is prominent in the landscape and poorly integrated with the existing town. Development of this site would extend into the open countryside and would have a greater impact on the quality of the landscape than the preferred sites and includes a larger area of high grade agricultural land. It is also further from the town centre and schools and there is no possibility of creating suitable access. The site is not considered to be suitable for development. The preferred sites can deliver sufficient housing for Stalham.  ST19  Land Adjacent Ingham Road  Housing  Part of the site is considered suitable for allocation and has been identified as a preferred option ST19/A.				
site is not considered suitable for allocation as part of this Local Plan. The preferred sites can deliver sufficient housing for Stalham.  ST18/1  Land To North Of Teresa Road  Housing This site is prominent in the landscape and poorly integrated with the existing town. Development of this site would extend into the open countryside and would have a greater impact on the quality of the landscape than the preferred sites and includes a larger area of high grade agricultural land. It is also further from the town centre and schools and there is no possibility of creating suitable access. The site is not considered to be suitable for development. The preferred sites can deliver sufficient housing for Stalham.  ST19  Land Adjacent Ingham Road  Road  Road  ST19  Part of the site is considered suitable for allocation and has been identified as a preferred option ST19/A.				
Local Plan. The preferred sites can deliver sufficient housing for Stalham.  ST18/1  Land To North Of Teresa Road  Housing This site is prominent in the landscape and poorly integrated with the existing town. Development of this site would extend into the open countryside and would have a greater impact on the quality of the landscape than the preferred sites and includes a larger area of high grade agricultural land. It is also further from the town centre and schools and there is no possibility of creating suitable access. The site is not considered to be suitable for development. The preferred sites can deliver sufficient housing for Stalham.  ST19  Land Adjacent Ingham Road  Housing Part of the site is considered suitable for allocation and has been identified as a preferred option ST19/A.				
ST18/1				
ST18/1 Land To North Of Teresa Road  This site is prominent in the landscape and poorly integrated with the existing town. Development of this site would extend into the open countryside and would have a greater impact on the quality of the landscape than the preferred sites and includes a larger area of high grade agricultural land. It is also further from the town centre and schools and there is no possibility of creating suitable access. The site is not considered to be suitable for development. The preferred sites can deliver sufficient housing for Stalham.  ST19  Land Adjacent Ingham Road  Housing Part of the site is considered suitable for allocation and has been identified as a preferred option ST19/A.				
Teresa Road  with the existing town. Development of this site would extend into the open countryside and would have a greater impact on the quality of the landscape than the preferred sites and includes a larger area of high grade agricultural land. It is also further from the town centre and schools and there is no possibility of creating suitable access. The site is not considered to be suitable for development. The preferred sites can deliver sufficient housing for Stalham.  ST19  Land Adjacent Ingham Road  With the existing town. Development of this site would extend into the open countryside and would have a greater impact on the quality of the landscape than the preferred sites and includes a larger area of high grade agricultural land. It is also further from the town centre and schools and there is no possibility of creating suitable access. The site is not considered to be suitable for development. The preferred sites can deliver sufficient housing for Stalham.  ST19  Land Adjacent Ingham Road  Housing Part of the site is considered suitable for allocation and has been identified as a preferred option ST19/A.	ST18/1	Land To North Of	Housing	
into the open countryside and would have a greater impact on the quality of the landscape than the preferred sites and includes a larger area of high grade agricultural land. It is also further from the town centre and schools and there is no possibility of creating suitable access. The site is not considered to be suitable for development. The preferred sites can deliver sufficient housing for Stalham.  ST19  Land Adjacent Ingham Road  Housing Part of the site is considered suitable for allocation and has been identified as a preferred option ST19/A.		Teresa Road		
on the quality of the landscape than the preferred sites and includes a larger area of high grade agricultural land. It is also further from the town centre and schools and there is no possibility of creating suitable access. The site is not considered to be suitable for development. The preferred sites can deliver sufficient housing for Stalham.  ST19  Land Adjacent Ingham Road  Housing Part of the site is considered suitable for allocation and has been identified as a preferred option ST19/A.				
includes a larger area of high grade agricultural land. It is also further from the town centre and schools and there is no possibility of creating suitable access. The site is not considered to be suitable for development. The preferred sites can deliver sufficient housing for Stalham.  ST19  Land Adjacent Ingham Road  Housing Part of the site is considered suitable for allocation and has been identified as a preferred option ST19/A.				
further from the town centre and schools and there is no possibility of creating suitable access. The site is not considered to be suitable for development. The preferred sites can deliver sufficient housing for Stalham.  ST19  Land Adjacent Ingham Road  Housing Part of the site is considered suitable for allocation and has been identified as a preferred option ST19/A.				· · ·
to be suitable for development. The preferred sites can deliver sufficient housing for Stalham.  ST19  Land Adjacent Ingham Road  Housing  Part of the site is considered suitable for allocation and has been identified as a preferred option ST19/A.				
sufficient housing for Stalham.  ST19 Land Adjacent Ingham Road Part of the site is considered suitable for allocation and has been identified as a preferred option ST19/A.				possibility of creating suitable access. The site is not considered
ST19 Land Adjacent Ingham Housing Part of the site is considered suitable for allocation and has been identified as a preferred option ST19/A.				to be suitable for development. The preferred sites can deliver
Road identified as a preferred option ST19/A.				
	ST19	Land Adjacent Ingham	Housing	Part of the site is considered suitable for allocation and has been
Site ST19 comprises a larger area of high grade agricultural land		Road		identified as a preferred option ST19/A.
				Site ST19 comprises a larger area of high grade agricultural land
				which encroaches into the open countryside, development could
adversely affect the character of the area. The preferred sites				
including site SH19/A can deliver sufficient housing for Stalham.				
	ST20	Rear of 'Walnut Acre',	Housing	The site has a number of constraints, development of this site
Ingham Road would have a negative effect on the quality of the landscape		Ingham Road		would have a negative effect on the quality of the landscape

			by reducing the rural character and extending into the open countryside. The site is detached from Stalham and from footways along Ingham Road and has poorer access to services and facilities than the preferred sites. For these reasons the site is not considered suitable for allocation as part of this Local Plan. The preferred sites can deliver sufficient housing for Stalham.
ST21	Land East of Brumstead Road	Mixed Use	The site is visible in the landscape and development of this site would have a negative effect on the quality of the landscape by reducing the rural character and extending into the open countryside. It is detached from Stalham and has poor access to services and facilities. The site includes a larger area of high grade agricultural land than the preferred sites. For these reasons the site is not considered suitable for allocation as part of this Local Plan. The preferred sites can deliver sufficient housing for Stalham. There are concerns from the Highways Authority over scale, who have indicated that a maximum of 100 dwellings should be off a single point of access.
ST22	Land North of Teresa Road	Mixed Use	The site is not considered to be suitable for development.  Development of this site would extend into the open countryside and would have a greater impact on the quality of the landscape than the preferred sites. It is also further from the town centre and schools and includes a larger area of high grade agricultural land. The preferred sites can deliver sufficient housing for Stalham. There are concerns from the Highways Authority over scale, who have indicated that a maximum of 100 dwellings should be off a single point of access.
ST23	Land North of Yarmouth Road, East of Broadbeach Gardens	Housing	This site makes up part of the larger ST23/2 which is considered suitable for allocation and has been identified as a preferred option.  ST23 is not considered to be suitable for development, the site cannot be satisfactorily accessed. The preferred sites including
ST23/1	Land North of Yarmouth Road, East of Broadbeach Gardens	Housing	site ST23/2 can deliver sufficient housing for Stalham.  The site is suitable to be identified as a preferred option as part of the larger site ST23/2, however on its own it will not deliver the comprehensive development.
H0991	Land Adjoining Calthorpe Close	Housing	The site is visible in the landscape and development of this site would have a negative effect on the quality of the landscape by reducing the rural character and extending into the open countryside. It is detached from Stalham, has poorer access to services and facilities and includes a larger area of high grade agricultural land than the preferred sites. For these reasons the site is not considered suitable for allocation as part of the Local Plan. The preferred sites can deliver sufficient housing for Stalham. There are concerns from the Highways Authority over scale, who have indicated that a maximum of 100 dwellings should be off a single point of access.
SUT02	Land fronting Old Yarmouth Road	Housing	The site is located in Sutton which is not a selected settlement, as there are preferable sites available in Stalham, it is not considered to be suitable for allocation in the local plan. The site has a number of constraints and development would adversely affect the settlement. The site is remote from Stalham and has poor access to services and facilities. Development of this site would have a negative effect on the quality of the landscape extending into the open countryside. Furthermore the site is within Flood Risk Zone 2 and as there are more suitable sites in a lower Flood Zone - the site is not considered to be suitable for development.
SUT05	Land At Old Yarmouth	Housing	The site is located in Sutton which is not a selected

	Road		settlement, as there are preferable sites available in Stalham, it is not considered to be suitable for allocation in this local plan. The site has a number of constraints and development would adversely affect the settlement. The site is remote from Stalham and has poor access to services and facilities. Furthermore development of this site would have a negative effect on the quality of the landscape extending into the open countryside and includes a large area of high grade agricultural land.
SUT06	Land at Rectory Road / Old Yarmouth Road	Housing	The site is located in Sutton which is not a selected settlement, as there are preferable sites available in Stalham, it is not considered to be suitable for allocation in the local plan. The site has a number of constraints and development would adversely affect the settlement. Development of this site would have a negative effect on the quality of the landscape extending into the open countryside and would lead to the coalescence of Stalham and Sutton, harming the distinctive character of the area. The site is remote from Stalham and has poor access to services andfacilities.
SUT07	Land At Staithe Road	Housing	The site is located in Sutton which is not a selected settlement, as there are preferable sites available in Stalham, it is not considered to be suitable for allocation in the local plan. Furthermore the site is within Flood Risk Zone 2 and as there are more suitable sites in a lower Flood Zone - the site is not considered to be suitable for development.
SUT08	Land off Yarmouth Road (A149)	Housing	The site has a number of constraints and development would adversely affect the settlement. Development of this site would have a negative effect on the quality of the landscape extending into the open countryside and would lead to the coalescence of Stalham and Sutton, harming the distinctive character of the area.  Development might have a detrimental impact on the adjacent County Wildlife. The site is detached from Stalham and has poorer access to services and facilities than the preferred sites. The preferred sites can deliver sufficient housing for Stalham.
SUT09	Land Off New Road	Housing	The site is located in Sutton which is not a selected settlement, as there are preferable sites available in Stalham, it is not considered to be suitable for allocation in the local plan. The site has a number of constraints and development would adversely affect the settlement. The site is remote from Stalham and has poor access to services and facilities. Development of this site would have a negative effect on the quality of the landscape extending into the open countryside. The site includes high grade agricultural land. Furthermore the Highway Authority have stated that the site is not suitable for larger growth.

## Wells-next-the-Sea Preferred Options

Site Ref	Site Name	Proposed Use	Why it is preferred
W01/1	Land To Rear of Market Lane	Housing	The site is well positioned for access to the town centre, school and services. The site has acceptable highway access off the development to the north. Although the site is within the Area of Outstanding Natural Beauty, it is well-contained in the landscape. The site scores positively in the Sustainability Appraisal. The site is considered to be one of the most sustainable and suitable of the Wells alternatives.
W07/1	Land Adjacent Holkham Road	Housing	The site is well positioned for access to the town centre, school and services. Highway access can be achieved off Holkham Road or Mill Road. Although the site is within the Area of Outstanding Natural Beauty, considerate design and layout,

together with the on-site open space, will mitigate the impact
on the landscape. The site scores positively in the Sustainability
Appraisal. The site is considered to be one of the more
sustainable and suitable of the Wells alternatives.

# Wells-next-the-Sea Alternative Site Options

Site Ref	Site Name	Proposed Use	Why it is not preferred
W05	Land North Of Field View Adjacent Stiffkey Road	Housing	The site is remote and detached from the town and services. It would be a development in open countryside and could have an adverse impact on the landscape. Highways access and the local network are considered to be unsuitable. The preferred sites can deliver sufficient housing for Wells.
W06/1	The Old Coal Yard, East Quay	Mixed Use	The development would be an extension into the countryside and the port area. The site is in a Flood Risk Zone. The site is considered to have unsuitable highways access and network connections. The preferred sites can deliver sufficient housing for Wells.
W08	Land Adjacent 106 Mill Road	Housing	On balance, the site is not considered to be in a suitable location for development. The site would be a pronounced and obvious extension into the countryside and could have an adverse impact on the landscape and the Area of Outstanding Natural Beauty. The preferred sites can deliver sufficient housing for Wells.
W09	Land at Cadamy's Yard	Housing	The site is discounted due to size.
W10	Land West of Polka Road	Housing, Open Space	The site is an important designated open space in the heart of the village and development would impact on the openness and setting of the St. Nicholas' Church. Development would result in a loss of beneficial use. The site is considered to have unsuitable highways access and network connections. The preferred sites can deliver sufficient housing for Wells without requiring the loss of open space.
W11	Land at Warham Road	Mixed Use	The site is remote and detached from the town and services. It would be a development in open countryside and could have an adverse impact on the landscape and the Area of Outstanding Natural Beauty. Highways access and the local network are considered to be unsuitable. The preferred sites can deliver sufficient housing for Wells.
W07	Land Adjacent Holkham Road	Housing	This site is on the western edge of town and is well located to the town and services. Development of the whole site may have an adverse impact on landscape and the Area of Outstanding Natural Beauty. However, part of the site is considered suitable to be identified for residential development and the site will be reduced in order to reduce the impact on the landscape.

# Blakeney Preferred Options

Site Ref	Site Name	Proposed Use	Why it is preferred
BLA04/A	Land East of Langham Road	Housing	The site is well positioned for access to the village, school and services. Highways access and network connections are acceptable. Although the site is within the Area of Outstanding Natural Beauty, it is reasonably well-contained in the landscape. The site is considered to be one the most sustainable and
			suitable of the Blakeney alternatives.

#### **Alternative Site Options**

ſ	Site Ref	Site Name	Proposed Use	Why it is not preferred

BLA01	Land South of Morston Road	Housing	Highways access onto the Morston Road is considered unsuitable. The site may have a detrimental impact on the setting of the town and the Area of Outstanding Natural Beauty. The preferred site can deliver sufficient housing for Blakeney.
BLA02	Land Adjacent Blakeney Downs House, Morston Road	Housing	The site is remote and detached from the village and services. Highways access onto the Morston Road is considered unsuitable. It would be a development in open countryside and could have an adverse impact on the landscape and the Area of Outstanding Natural Beauty. The preferred site can deliver sufficient housing for Blakeney.
BLA04	Land East of Langham Road	Housing	The site is well located to the village and services. Highways access off Langham Road is considered acceptable. Development of the whole site would extend into open countryside and may have an adverse impact on the landscape and Area of Outstanding Natural Beauty. However, a reduced site which mirrors the Avocet View development would be more contained and have less of an impact.  Reduced parcel and preferred option is to be renamed BLA04/A. Site area to be reduced to 1.5ha to provide a site similar in size to previous allocation at Avocet View.
BLA05	Land West Of Saxlingham Road	Housing	Highways Access is considered unsuitable. It would be a development in open countryside and could have an adverse impact on the landscape and the Area of Outstanding Natural Beauty. The preferred site can deliver sufficient housing for Blakeney.
BLA06	Land East Of Saxlingham Road	Housing	Highways Access is considered unsuitable. It would be a development in open countryside and could have an adverse impact on the landscape and the Area of Outstanding Natural Beauty. The preferred site can deliver sufficient housing for Blakeney.
BLA07	Land off Langham Road	Housing	The site is an important designated open space in the heart of the village and development would impact on the openness and setting of Blakeney and would result in a loss of beneficial use. The preferred sites can deliver sufficient housing for Blakeney without requiring the loss of open space.
BLA08	Land North of Morston Road	Housing	Highways access onto the Morston Road is considered unsuitable. It would be a development in open countryside and could have an adverse impact on the landscape and the Area of Outstanding Natural  Beauty. The preferred site can deliver sufficient housing for Blakeney.
BLA09	Land West of Langham Road	Housing	The site is well located to the village and services. Highways access off Langham Road is considered acceptable. The site may have a detrimental impact on the setting of the town and the Area of Outstanding Natural Beauty. The preferred site can deliver sufficient housing for Blakeney.
BLA11	Land at 39 New Road	Housing	The site is an important designated open space in the heart of the village and development would impact on the openness and setting of Blakeney and would result in a loss of beneficial use. The preferred sites can deliver sufficient housing for Blakeney without requiring the loss of open space.

# **Briston Preferred Options**

Site Ref	Site Name	Proposed Use	Why it is preferred
BRI01	Land East of Astley	Housing	The site is centrally located to Briston and Melton Constable
	School		and the services in each village. It is adjacent to the primary
			school. The site has acceptable highway access and
			connections to public transport. There are no significant

			environmental constraints and the site is reasonably well contained in the landscape. No flooding, contamination or utilities issues have been identified. The site scores positively in the Sustainability Appraisal. This is considered to be one of the most sustainable and suitable of the Briston alternatives.
BRIO2	Land West of Astley School	Housing	The site is centrally located to Briston and Melton Constable and the services in each village. It is adjacent to the primary school. The site has acceptable highway access and connections to public transport. There are no significant environmental constraints and the site is reasonably well contained in the landscape. No flooding, contamination or utilities issues have been identified. The site scores positively in the Sustainability Appraisal. This is considered to be one of the most sustainable and suitable of the Briston alternatives.

## **Briston Alternative Site Options**

Site Ref	Site Name	Proposed Use	Why it is not preferred
BRI03	Land At The Lanes	Housing	The site is well located to the village and services. Highways access is considered acceptable. The site has no major constraints. On balance, this site is not preferred as the preferred sites are better located on the highway network and are closer to the key services in Briston and Melton Constable.
BRIO4	Land At Holt Road, Opposite Horseshoe Common	Housing	The site is remote and detached from the village and services. Highways access is considered unsuitable and pedestrian access to the school would have to cross the Fakenham-Norwich road. It would be a development in open countryside. The preferred sites can deliver sufficient housing for Briston.
BRI05	Land At Norwich Road (Old Vicarage To Horseshoe Lane)	Housing	The site is remote and detached from the village and services. Highways access is considered unsuitable and pedestrian access to the school would have to be along the unsuitable Fakenham-Norwich road. It would be a development in open countryside and could have an adverse impact on the landscape. The preferred sites can deliver sufficient housing for Briston.
BRI07	Lawn Farm	Housing	This is a large site that is remote and detached from the village and services. Highways access is considered unsuitable and pedestrian access to the school would have to cross the Fakenham-Norwich road. It would be a development in open countryside and could have an adverse impact on the landscape. The preferred sites can deliver sufficient housing for Briston.
BRI08	Land At Mill Road (Springfield To Horseshoe Lane)	Housing	Highways access is considered unsuitable. The preferred sites can deliver sufficient housing for Briston.
BRI10	Land To The South Of Playing Field	Housing	The site is reasonably remote from village services. Highways accessis considered unsuitable. The preferred sites can deliver sufficient housing for Briston.
BRI11	Land to The North Of Craymere Beck Road	Housing	The site is remote and detached from the village and services.  Highways access is considered unsuitable. It would be a development in open countryside. The preferred sites can deliver sufficient housing for Briston.
BRI12	Land At Craymere Road	Housing	The site is remote and detached from the village and services. Highways access is considered unsuitable. It would be a development in open countryside. The preferred sites can deliver sufficient housing for Briston.
BRI13	Land At Craymere Road (Site 8)	Housing	The site is remote and detached from the village and services. Highways access is considered unsuitable. It would be a development in open countryside. The preferred sites can deliver sufficient housing for Briston.
BRI17/1	Land At Reepham Road	Housing	The site is remote and detached from the village and services.

			Highways access is considered unsuitable. It would be a development in open countryside. The preferred sites can deliver sufficient housing for Briston.
BRI17/2	Land At Reepham Road	Housing	The site is remote and detached from the village and services. Highways access is considered unsuitable. It would be a development in open countryside. The preferred sites can deliver sufficient housing for Briston.
BRI17/3	Land At Reepham Road Scrap Yard	Housing	The site is remote and detached from the village and services. Highways access is considered unsuitable. It would be a development in open countryside. The preferred sites can deliver sufficient housing for Briston.
BRI20	Land At Reepham Road	Housing	The site is remote and detached from the village and services.  Highways access is considered unsuitable. It would be a development in open countryside. The preferred sites can deliver sufficient housing for Briston.
BRI23	Land At Reepham Road	Housing	The site is remote and detached from the village and services.  Highways access is considered unsuitable. It would be a development in open countryside. The preferred sites can deliver sufficient housing for Briston.
BR125	Land South Of Woodfield (Coal Yard)	Housing	Although this site is suitable for development, sites BRI01 & BRI02 adequately deliver the quantum of development required. Therefore, on balance, this site is not preferred.
BRI26	Land At The Loke	Housing	Highways access is considered unsuitable. It would be a development in open countryside. The preferred sites can deliver sufficient housing for Briston.
BRI28	Land at West End	Housing	The site is remote and detached from the village and services.  Highways access is considered unsuitable and pedestrian access to the school would have to cross the Fakenham-Norwich road. It would be a development in open countryside. The preferred sites can deliver sufficient housing for Briston.
BRI29	Land East of Holt Road	Housing	The site is remote and detached from the village and services. Highways access is considered unsuitable and pedestrian access to the school would have to cross the Fakenham-Norwich road. It would be a development in open countryside. The preferred sites can deliver sufficient housing for Briston.
BRI02/A	Land West of Astley School	Housing	The site is well located to the village and services. Highways access is considered acceptable. Site area to be reduced to 1.95ha to accord with previous allocation and preferred option named BRIO2.
BRI18	Land at Highfield	Housing	The site is remote and detached from the village and services. Highways access is considered unsuitable. It would be a development in open countryside. The preferred sites can deliver sufficient housing for Briston.

# **Ludham Preferred Options**

Site Ref	Site Name	Proposed Use	Why it is preferred
LUD01/A	Land South Of School Road	Housing	The site is well located to the village, services and the school.  There are public transport options available from the site.  Development would not have any significant impact on the wider landscape or overall character of the village. This is considered to be one of the most sustainable and suitable of the Ludham alternatives.
LUD06/A	Land South Of Grange Road	Housing	The site is well located to the village, services and schools.  There are public transport options available from the site. The site is not prominent in the landscape. This is considered to be one of the most sustainable and suitable of the Ludham alternatives.

## **Ludham Alternative Site Options**

Site Ref	Site Name	Proposed Use	Why it is not preferred
LUD01	Land South Of School Road	Housing	Part of the site is considered suitable for allocation and has been identified as a preferred option LUD01/A
			The preferred sites including site LUD01/A can deliver sufficient housing for Ludham.
LUD02	Land At Catfield Road	Housing	The site is not considered to be suitable for development.  Development of this site would have a negative effect on the quality of the landscape by reducing the rural character and extending into the open countryside. The preferred sites can deliver sufficient housing for Ludham.
LUD05	Land at Yarmouth Road	Housing, Healthcare	The site is not considered to be suitable for development. The site cannot be satisfactorily accessed and Latchmore Lane is narrow with no footways. Development of this site would have a negative effect on the quality of the landscape by reducing the rural character and extending into the open countryside.  The preferred sites can deliver sufficient housing for Ludham.
LUD06	Land South Of Grange Road	Housing	Part of the site is considered suitable for allocation and has been assessed separately as LUD06/A. The rest of the site is unavailable.
LUD07	Land East of Catfield Road	Housing	The site is not considered to be suitable for development.  Malthouse Lane and Grange Rd are unsuitable for further development. Development of this site would have a negative effect on the quality of the landscape by reducing the rural character and extending into the open countryside. The preferred sites can deliver sufficient housing for Ludham.
LUD09	Land South of Norwich Road, East of Lovers Lane	Housing	The site is not considered to be suitable for development. The Highway Authority do not support an additional access onto the A1062 and there is no continuous footway link to the village with no ability to provide a new footpath at sections along the road. This site provides an important open landscape in this part of Ludham.  Development of this site would have a greater impact on the quality of the landscape than the preferred sites. Furthermore the preferred sites can deliver sufficient housing for Ludham.
LUD10	Land West of Catfield Road	Housing	The site is not considered to be suitable for development.  Development of this site would have a negative effect on the quality of the landscape by reducing the rural character and extending into the open countryside. The preferred sites can deliver sufficient housing for Ludham.

# **Mundesley Preferred Options**

Site Ref	Site Name	Proposed Use	Why it is preferred
MUN03/A	Land at Cromer Road and Church Lane	Housing	The site is well located to the village and services. There are public transport options available from the site.
			The site will provide a large area of public open space and a landscape led approach to any development will be required. This is considered to be one of the most sustainable and suitable of the Mundesley alternatives. This site is a combined site with MUN03 and MUN04/1.

# Mundesley Alternative Site Options

Site Ref	Site Name	Proposed Use	Why it is not preferred
MUN03	Land West of Church	Housing	The site is well located to the village and services. There are
	Lane		public transport options available from the site.

MUN04 MUN04/1	Land Off Links Road Land Off Links Road	Housing Mixed Use	A landscape led approach to any development will be required.  Combining the site with MUN04/1 will provide an area of public open space and a landscape buffer to make the preferred option acceptable.  The site is no longer available.  The site is an important designated open space in the village and development would result in a loss of beneficial use. The site is considered a preferred location for public open space and will be combined with site MUN03 to form preferred allocation MUN03/A.
MUN05	Land At Hill Farm	Housing	The site is no longer available.
MUN08	Land South Of Hillside	Housing	The site is reasonably remote from the village and services. Highway access and network connections are considered to be unsuitable. Development of this site would have a negative effect on the quality of the landscape by reducing the rural character and extending into the open countryside. The preferred sites can deliver sufficient housing for Mundesley.
MUN09	Land South of Trunch Road	Housing	The site is well located to the southern part of the village and the primary school. Highways access is considered unsuitable. The preferred sites are better located on the highway network and are closer to the key services in Mundesley.
MUN10	Land South of Gimingham Road	Housing	The site is no longer available.
MUN11	Land at Cromer Road / Tasman Drive	Housing	The site is reasonably remote from the village and services.  The site is an important designated open space in the village and development would result in a loss of
MUN04/A	Land Off Links Road	Housing	The site is no longer available.

#### 9. Significant Effects of the First Draft Local Plan (Part 1)

#### 9.1. Prediction, Evaluation and Mitigation of the Effects of the Plan

Predicting the effects of the Local Plan is necessary in order to consider the potential changes to the identified baseline conditions, with or without strategic actions. In the context of this document, the strategic actions are the Draft policies and proposals. The prediction of effects seeks to consider the direct and indirect effects of the policies against the baseline and considers the scale, probability and impact of them. The effects have been identified through the full appraisal in appendix B and C of the local plan policies and proposals and the cumulative appraisal below.

#### 9.2. Summary / Cumulative Assessment

Summarising into one table helps to highlight the most sustainable option overall as well as the cumulative impacts and the how the different policies and options promote different aspects of sustainability.

Table 6 - Mitigation, Cumulative, Secondary and Synergistic Impacts- Policies

Policy						Susta	inabili	ity Ap	praisa	l Obje	ctives	5				
	1	2	3	4	5	6	7	8	9	10	11	12	13	14	15	16
SD 1 – Presumption in Favour of Sustainable Development	++	?	?	+	+	+	+	++	++	+	0	+	+	,	0	j
SD 2 Community Led Development	~	,	0	0	Ś	+	+	+	+	+	+	++	++	+	0	+
SD 3 Settlement Hierarchy		0	0	+	+	j	+	0	0	+	,	+	+	+	++	+
SD 4 Development in the Countryside		0	-	?	?	?	+	0	0	+	n/a	+	+	+	n/a	-
SD 5 Developer Contributions and Viability	n/a	n/a	+	0	+	+	+	n/a	n/a	+	n/a	+	n/a	+	n/a	~
SD 6 Provision & Retention of Local Facilities and Services	n/a	?	0	0	0	n/a	n/a	n/a	n/a	+	n/a	n/a	n/a	+	+	+
SD 7 Renewable energy	-	+	+	++	+	+	n/a	-	?	n/a	n/a	n/a	n/a	+	n/a	n/a
SD 8 Full Fibre to Premises	n/a	n/a	n/a	n/a	n/a	n/a	n/a	0	0	+	+	+	+	++	0	+
SD 9 Telecommunication Infrastructure	?	n/a	n/a	n/a	n/a	+	n/a	+	+	+	n/a	n/a	+	+	+	+
SD 10 Flood Risk & Surface Water Drainage	n/a	n/a	++	++	n/a	++	+	n/a	n/a	+	n/a	+	n/a	n/a	n/a	n/a
SD 11 Coastal Erosion	+	n/a	n/a	+	+	?	n/a	0	n/a	+	n/a	n/a	n/a	n/a	n/a	n/a
SD 12 Coastal Adaptation	+	+	n/a	++	+	n/a	n/a	+	n/a	+	n/a	+	n/a	+	n/a	n/a
SD 13 Pollution & Hazard prevention and Minimisation	+	+	0	n/a	++	0	n/a	0	n/a	+	n/a	0	+	n/a	n/a	0
SD 14 Transport Impact of New Development	n/a	n/a	n/a	+	+	n/a	2	n/a	n/a	+	n/a	+	+	+	n/a	++
SD 15 Parking Provision	+	n/a	n/a	+	~	n/a	n/a	n/a	n/a	+	n/a	+	+	+	+	+

SD 16 Electric Vehicle	n/a	n/a	n/a	+	+	n/a	n/a	n/a	n/a	+	n/a	n/a	+	+	n/a	+
Charging SD 17 Safeguarding Land	?	n/a	n/a	?	2/2	~		n/a	n/a		n/a	0	+	+	+	+
for Sustainable Transport	ŗ	n/a	n/a	ŗ	n/a		-	n/a	n/a	+	n/a	U	+	+	+	+
ENV1 Norfolk Coast Area of	_	n/a	n/a	n/a	0	+	0	+	?	0	n/a	~	n/a	n/a	0	_
Outstanding Natural Beauty	_	III/a	11/a	11/a	U	т	0	Т.	'	U	11/ a		11/a	II/a	U	_
& The Broads National Park																
ENV 2 Protection and	++	n/a	n/a	+	n/a	+	++	++	++	+	n/a	n/a	+	n/a	+	n/a
Enhancement of Landscape		III/a	11/a		II/a						I II/a	11/a	· ·	i ii/a		11/ a
& Settlement Character																
ENV 3 Heritage and	n/a	n/a	n/a	++	n/a	n/a	n/a	+	n/a	+	n/a	n/a	n/a	+	0	~
Undeveloped Coast	11,4	11/4	11/4	''	11/4	11/4	11/4	'	11/4	'	11/ a	11/a	11/ a	•	U	
ENV 4 Biodiversity &	n/a	n/a	+	+	n/a	++	++	++	+	+	n/a	n/a	+	n/a	n/a	n/a
Geology	11,4	11, 4	·	·	11, u						11, G	11, 4		'', a	11, 4	11/ 4
ENV 5 Green Infrastructure	0	n/a	+	+	n/a	++	++	+	+	++	n/a	n/a	n/a	n/a	+	~
Ziv s dreen initiastracture		11, 4		·	1., 4			·	·		1., 4	1., 4	, ۵	11, 4		
ENV 6 Trees & Hedgerows	0	n/a	n/a	+	n/a	++	++	++	+	+	n/a	n/a	n/a	n/a	n/a	n/a
_			·		_						,	_		Ţ,	_	,
ENV 7 Open Space & Local	0	n/a	+	+	n/a	+	++	++	++	++	n/a	n/a	n/a	n/a	n/a	~
Green Spaces																
ENV 8 Public Rights of Way	n/a	n/a	n/a	0	n/a	0	+	++	0	++	n/a	n/a	n/a	+	+	~
ENV 9 High Quality Design	++	n/a	+	++	n/a	+	+	+	+	++	++	+	n/a	+	+	0
ENV 10 Protection of	/	/	/-	/-	/	/-	/-	0	/-				/-	/		n /n
	n/a	n/a	n/a	n/a	n/a	n/a	n/a	0	n/a	++	+	+	n/a	n/a	+	n/a
Amenity	/	/	/	/	/	/	/			0	/	/	/	/		/-
ENV 11 Protecting and	n/a	n/a	n/a	n/a	n/a	n/a	n/a	++	++	0	n/a	n/a	n/a	n/a	+	n/a
enhancing the Historic																
Environment		0			n/a	?			?		n/a					
HOU 1 – Housing Target for	-	0	-	+	n/a		+	+		+	n/a	++	+	++	++	+
Market & Affordable Homes																
	n/2	n/2	n/a	n/a	n/a	n/2	n/a	0	n/a	++	n/2	++	+	n/a	0	n/2
HOU 2 Housing Mix	n/a	n/a	11/ d	11/ d	II/a	n/a	II/a	U	II/a	++	n/a	++	+	II/a	U	n/a
HOU 3 Affordable Housing	-	n/a	_	?	?	?	0	?	?	++	n/a	++	n/a	+	0	_
in the Countryside		11, 4						•			11,4		11, 4	·		
HOU 4 Agricultural & Other	-	n/a	0	0	0	?	0	0	0	++	n/a	+	n/a	+	0	0
Key Worker		,	ŭ	Ŭ	Ŭ	·	ŭ	Ŭ	ŭ		, =		, «		Ĭ	J
Accommodation																
HOU 5 Gypsy, Traveller &	-	?	0	?	?	?	n/a	+	?	+	+	+	n/a	+	n/a	0
Travelling Showpeople's				·			,						, «		, «	· ·
Accommodation																
HOU 6 Replacement	+	0	0	0	0	0	n/a	+	?	+	n/a	+	n/a	n/a	n/a	n/a
Dwellings, Extensions &			Ŭ	Ŭ	Ŭ	Ŭ	, ۵		`		, =		, «	, ۵	,	, ۵
Annexed Accommodation																
HOU 7 Re-use of Rural	+	0	0	?	0	0	n/a	-	+	+	n/a	+	+	+	n/a	_
Buildings in the							, -				'				'	
Countryside																
HOU 8 Accessible &	0	n/a	n/a	n/a	n/a	n/a	n/a	n/a	n/a	++	n/a	++	0/+	0	0	n/a
Adaptable Homes		, -	'-	'-	'-	'-	'-	'-	'-		' -		,			, .
HOU 9 Minimum Space	0	n/a	n/a	n/a	n/a	n/a	n/a	n/a	n/a	++	n/a	++	n/a	?	n/a	n/a
Standards		, -	', -	', -	', -	', -	', -	,,,	", -		"-		"-		, -	, -
HOU 10 Water Efficiency	n/a	++	++	++	n/a	n/a	n/a	n/a	n/a	+	n/a	n/a	n/a	0	n/a	n/a
HOU 11 Sustainable	n/a	+	+	++	n/a	~	n/a	n/a	n/a	++	n/a	+	n/a	0	n/a	n/a
Construction, Energy																
Efficiency & Carbon																
Reduction																
ECN 1 Employment Land	~	n/a	-/?	?	n/a	n/a	n/a	n/a	n/a	+	n/a	n/a	++	++	+	+
ECN 2 Employment Areas,	+	n/a	n/a	?	+	n/a	n/a	+	+	+	n/a	n/a	++	++	+	~
Enterprise Zones & Former																
Airbases											<u> </u>					

ECN 3 Employment Development Outside of	++	n/a	n/a	?	?	n/a	n/a	n/a	n/a	+	n/a	n/a	++	++	n/a	~
Employment Areas																
ECN 4 Retail & Town Centres	+	0	?	+	n/a	?	+	+	+	+	++	+	+	+	++	++
ECN 5 Signage & Shopfronts	n/a	++	++	n/a	n/a	n/a	n/a	+	++	n/a						
ECN 6 New-Build Tourist Accommodation, Static Caravans & Holiday Lodges	~	?	?	+	+	+	n/a	+	?	?	n/a	n/a	+	++	n/a	+
ECN 7 Use of Land for Touring Caravan & Camping Sites	~	?	?	?	+	+	n/a	+	?	+	n/a	n/a	+	++	n/a	-
ECN 8 New-Build & Extensions to Tourist Attractions	0	?	?	0	+	0	n/a	+	?	+	n/a	n/a	+	++	n/a	-
ECN 9 Retaining an Adequate Supply & Mix of Tourist Accommodation	+	?	0	0	n/a	n/a	n/a	n/a	n/a	+	n/a	n/a	+	+	n/a	n/a

Table 7 - Mitigation, Cumulative, Secondary and Synergistic Impacts - Sites

Site Ref	Settlement	Use	SA1	SA2	SA3	SA4	SA5	SA6	SA7	SA8	SA9	SA10	SA11	SA12	SA13	SA14	SA15	SA16
BLA04/A	Blakeney	Residential	-	++	+	++	0	-	?	-	0	+	+	++	0	0	+	0
BRI01	Briston	Residential	0	++	+	++	2	?	0	0	0	+	+	++	0	0	+	+
BRI02	Briston	Residential	0	++	+	++	~	?	0	0	0	+	+	++	0	0	+	+
C07/2	Cromer	Residential	+	++	+	++	++	-	0	-	0	++	+	++	+	0	++	+
C10/1	Cromer	Residential	-	++	+	++	0	-	?	-	0	+	+	++	+	0	++	+
C16	Cromer	Residential	-	++	+	++	+	-	0	-	0	++	+	++	+	0	++	+
C22/1	Cromer	Residential	-	++	+	++	0	-	?	-	-	+	+	++	+	0	++	+
F01/B [includes	Fakenham	Residential	-	++	+	++	+	?	?	-	0	++	+	++	++	0	++	+
F01/2, F01/3 &																		
F01/4]																		
F03	Fakenham	Residential	-	++	+	++	0	?	0	-	0	+	+	++	++	0	++	+
F10	Fakenham	Residential [&	+	++	+	+	0	-	+	-	0	++	+	++	++	0	++	+
		additional																
		Open Space]																
H04	Holt	Residential	0	~	+	++	0	-	+	-	0	+	+	++	+	0	++	+
H17	Holt	Residential	-	++	+	++	0	-	0	-	-	+	+	++	+	0	++	+
H20	Holt	Residential	-	++	+	++	0	-	?	-	-	+	+	++	+	0	++	+
HV01/B	Hoveton	Residential	-	++	+	++	0	?	?	-	0	++	+	++	++	0	++	++
LUD01A	Ludham	Residential	-	++	+	++	0	-	0	-	0	0	+	++	0	0	+	+
LUD06A	Ludham	Residential	-	++	+	++	0	-	0	-	0	0	+	+	0	0	+	+
MUN03/A	Mundesley	Residential	-	++	~	~	+	-	0	-	-	~	+	++	+	0	+	+
SH04	Sheringham	Residential	0	++	~	~	~	-	0	0	0	++	+	++	+	0	++	++
SH07	Sheringham	Residential	-	++	~	~	0	-	0	-	0	++	+	++	+	0	++	+
SH18/1B	Sheringham	Residential	-	++	+	++	0	-	?	-	-	++	+	++	+	0	++	+
ST19A	Stalham	Residential	-	++	+	++	0	?	?	-	0	++	+	++	+	0	++	++
W01/1	Wells	Residential	-	++	+	++	0	-	?	-	0	+	+	++	+	0	++	+
W07/1	Wells	Residential	-	++	+	+	0	-	0	-	-	++	+	++	+	0	++	+

Site Ref	Settlement	Use	SA1	SA2	SA3	SA4	SA5	SA6	SA7	SA8	SA9	SA10	SA11	SA12	SA13	SA14	SA15	SA16
NW01/B	N. Walsham	Mixed	~	++	+	++	+	?	0	-	-	++	+	++	++	+	++	+
(comprises of		[Residential &																
NW05, NW06/1		Employment]																
(part), NW07 &																		
NW30)																		
NW62	N. Walsham	Mixed	-	++	~	++	~	-	?	~	-	++	+	++	+	0	++	+
(Comprises of		[Residential,																
reduced		Employment &																
NW08/2,		Education]																
reduced																		
NW08/1,																		
NW11, NW57,																		
NW28/1,																		
NW28/2,																		
NW41, reduced																		
NW58,																		
NW14/53,																		
NW56 & NW59)																		
ST23/2	Stalham	Mixed	0	++	~	~	0	-	?	-	-	++	+	++	++	++	++	++
		[Residential &																
		Employment]																
H27/1	Holt	Employment	+	++	+	++	0	-	?	-	-	+	+	N/A	++	++	++	+
E10	N. Walsham	Employment	-	++	~	++	+	?	0	-	0	+	+	N/A	++	++	++	+
E7	Tattersett	Employment	~	++	~	~	~	-	0	~	-		+	N/A	++	++	-	

#### 9.3. Conclusion Cumulative Assessment Findings

Almost all of the policies in the First Draft Local Plan (Part 1) are predicted to have positive effects on relevant indicators.

Several of the housing policies are predicted to have significant positive effects, due to the delivery of housing in areas of need, as well as meeting specific development needs such as for elderly people. Together, the policies are therefore likely to have a major significant positive effect upon the baseline related to housing (such as Policy SD3), by setting an appropriate framework for the delivery of housing that seeks to boost supply in a sustainable way.

Many of the policies show significant positive effects with regard to the environment and climate change areas. A significant number of policies are predicted to have significant positive effects on the built environment by seeking to protect and enhance settlement character, implement high quality design, protect amenity and enhance open space, and biodiversity.

There are positive policies in favour of appropriate development, including within rural areas based on local need and employment requirements. These to help support the vitality of more rural settlements.

There are however some uncertain and potentially negative effects over the longer term. In particular, due to the lack of previously developed land (PDL) and the SA objective to optimise the use of PDL. Some negative effects are also identified in relation to the objective to reduce the need to travel and to promote the use of sustainable transport. This though is mainly due to the more permissive approach to rural development, in particular affordable housing provision, which as above bring positive benefits in relation to social indicators.

In terms of site allocations, the sites considered for housing score significantly positively against the SA Objective that relates to maintaining and improving the quality of where people live and to ensure that everyone has the opportunity of a good quality, suitable and affordable home to meet their needs.

On balance the First Draft Local Plan (Part 1) is predicted to have a significant positive effect on the social, environmental and economic aspects of sustainability.

## 10. Evaluation of Significant Effects

SA Objective: SA1: To promote the efficient use of land, minimise the loss of undeveloped land, optimise the use of previously developed land (PDL), buildings and existing infrastructure and protect the most valuable agricultural land.

Effect	Policy	Positive/ Negative	Spatial Effect District, local	Duration (short/medium/Long term)	Temporary / permanent	Probability of occurrence
Loss of Greenfield land	SD 1, SD 2, SD 3, SD 4, SD 7, SD 11, SD 12, SD 13, SD 15, ENV 1, ENV 2, ENV 9, HOU 1, HOU 3, HOU 4, HOU 5, HOU 6, HOU 7, ECN 2, ECN 3, ECN 4, ECN 6, ECN 7, ECN 9	Negative	District Wide	Long term	Permanent	Certain

Assessment: The NPPF requires Local Plans to include a target for the number of homes planned and to clearly explain how the Plan will deliver at least this amount. Within North Norfolk, there is a limited amount of previously developed land, meaning that the majority of development across the District will result in the loss of greenfield land. For development on agricultural land, Local Plans must have regard to the NPPF requirement to recognise the benefits of the best and most versatile agricultural land (NPPF, 2019 p. 49). In respect of efficiency, the NPPF requires that planning policies support development to make efficient use of land.

Mitigation proposal: The loss of greenfield land will be mitigated against by the allocating of sites for development in line with identified needs and locations. Each site allocation has undergone a detailed assessment and the individual allocation policy identifies the appropriate minimum number of dwellings balancing the requirement for the efficient use of land whilst respecting the distinctive local character. Final policies and allocations should be reviewed to ensure that excessive land is not allocated and density is optimised in relation to this Objective and its surroundings and constraints.

Effect	Policy	Positive/ Negative	Spatial Effect	Duration (short/medium/Long term)	Temporary / permanent	Probability of occurrence
Increased waste. Avoiding the sterilisation of mineral resources.	SD 7, SD 12, SD 13, HOU 10, HOU 11	Positive and Negative Effects	District Wide	Long term	Permanent	Uncertain

Assessment: The NPPF recognises that an objective of planning is to use natural resources prudently and minimise waste. Within Norfolk, 41682 tonnes of household waste were collected in 2017/18, of which 41.64% was recycles/composed/re-used (DEFRA, 2018). New development will lead to an increase in waste generated. Norfolk County Council are the Minerals and Waste Authority and have published a Norfolk Minerals and Waste Development Framework which identifies and safeguards mineral sites.

**Mitigation Proposal:** Options for mitigating against an increase in waste through the Local Plan are considered to be limited. Site Specific Decision-Making Questions consider whether development of the site result in the sterilisation of safeguarded mineral resources.

SA Objective: SA3: To limit water consumption to the capacity of natural processes and storage systems and to maintain and enhance water quality and quantity.

Effect	Policy	Positive/ Negative	Spatial Effect	Duration (short/medium/Long term)	Temporary / permanent	Probability of occurrence
Water consumption methods are encouraged, resulting in more limited	SD 4, SD 5, SD 7, SD 10, ENV 4, ENV 5, ENV 7, ENV 9, HOU 1, HOU 3, HOU 10, HOU 11, ECN 1	Positive and Negative Effects	District Wide	Long term	Permanent	Uncertain

consumption and			
water quality and			
quantity is			
maintained and			
enhanced			

Assessment: The impact of the Local Plan on this objective is currently uncertain overall with both positive and negative effects identified. A number of policies are identified as having a positive impact on this objective while others which specifically seek to deliver growth have the potential to impact negatively. New development will have a requirement for increased water resources and impact Baseline data reports that the Anglia region is the driest in the UK. In recognition of the large number of customers and the vulnerability of the region's natural resources, the Anglian region is designated as an area of serious water stress in the Anglian Water Resources Management Plan, 2015 (Anglian Water, 2015, p.26). New planned development will lead to an increased requirement for the use of water resources will have a cumulative negative impact and development on greenfield may affect replenishment of aquafers. The Anglian Water Resource Management Plan (2019) does identify sufficient supply to accommodate growth in the plan period, however once the impacts from climate change, and increased resilience measures are taken into account the management plan shows a deteriorating baseline supply – demand balance resulting in a small combined water deficit across the Norfolk Coast Water Resource Zone. The requirements of the Water Framework Directive continue to apply and NNDC will need to have regard to the Anglian River Basin Management Plan to ensure that the Local Plan does not risk delivery of the environmental objectives for each water body in the County. Through the Norfolk Strategic Framework, Norfolk authorities have identified water as being a strategic land use issue with cross boundary implications and agreed to implement a maximum policy requirement in respect of per person per day water use. The Council has worked with Anglian Water and the EA in order to identify waste water recycling centre capacity issues and site specific information received from Anglian Water has informed the site selection proce

Mitigation Proposal: General support is given to the principles of water conservation through policies within the Local Plan. As well as proposing a policy relating directly to water efficiency (including the adoption of the optional higher water efficiency standard of 110 litres/per person/per day) and a policy on flood risk and surface water drainage, the Local Plan proposes the inclusion of a number of other policies which include encouraging renewable energy, the delivery of environmental infrastructure including SuDS, protecting biodiversity and geology and providing and retaining open space and GI. Individually, there are specific positive policies designed to address the issue of water quality, and ensure developers considers the multi-functional benefits of combining water management (including surface water run-off and discharge) with open space. However, Anglian Water investment needs to be maintained in order to support growth where there is the potential to impact on water quality. The inclusion of further water saving measures within the policies is restricted however through revisions to the national planning policy guidance and the impact on the overall viability of the development.

Effect	Policy	Positive/ Negative	Spatial Effect	Duration (short/medium/Long term)	Temporary / permanent	Probability of occurrence
he reduction of	SD 1, SD 3, SD 7, SD	Positive	District Wide	Long term	Permanent	Uncertain
ontributions to	10, SD 11, SD 12,					
limate change is	SD 14, SD 15, SD					
encouraged, as it	16, ENV 2, ENV 3,					
he mitigation and	ENV 4, ENV 5, ENV					
daptation against	6, ENV 7, ENV 9,					
and its effects	HOU 1, HOU 10,					
	HOU 11, ECN 4,					
	ECN 6					

Assessment: Climate change is recognised as a significant effect locally, nationally and globally. Climate change is a cross-cutting issue with the potential to have wide-reaching effects, including on biodiversity and flooding. As a low-lying District and coastal area, North Norfolk is particularly vulnerable to sea level changes. In respect of climate change, the NPPF requires planning to mitigate and adapt to climate change, including moving to a low carbon economy. Through the Norfolk Strategic Framework, Norfolk authorities have identified climate change as being a strategic land use issue with cross boundary implications and have agreed to reduce Norfolk's greenhouse gas emissions as well as the impact from, exposure to, and effects of climate change, including by locating development so as to reduce the need to travel, effecting a major shift away from car use, maximising the energy efficiency of development and promoting the use of renewable and low carbon energy sources and managing and mitigating against the risks of adverse sea level rise and flooding. Through the Duty to Cooperate, NNDC have worked with other authorities to produce a new Level 1 Strategic Flood Risk Assessment, which assesses the extent of flooding taking into account climate change allowances as agreed with the Environment Agency.

Mitigation Proposal: The Local Plan includes policies reflecting the presumption in favour of sustainable development. Development is generally directed to being in and close to the towns and larger villages, where services can be found and access to public transport obtained. Although there are policies which seek to support growth in more rural locations for social and economic benefits the negative impacts around increased reliance on car use and Green field sites will be minimised as only limited small scale growth is envisaged. Throughout the Plan there are policies encouraging renewable energy, managing flood risk, including surface water, coastal erosion, ground water run-off and Sustainable Urban Drainage. In addition, specific policies promote

sustainable transport, support the transition from carbon based vehicles to electric power and promote increased connectivity and open space provision along with ensuring biodiversity and geodiversity remain important considerations in the development process. There are specific policies included on green infrastructure, open space, water efficiency, sustainable construction, energy efficiency and carbon. It is recognised that development could lead to additional cars and emissions, however, the approach taken in the Local Plan is to reduce contributions to climate change and mitigating and adapting against its effects.

SA Objective: SA5: T  Effect	o minimise pollution a	Positive/ Negative	Spatial Effect	Duration (short/medium/Long term)	Temporary / permanent	Probability of occurrence
Pollution is minimised and contaminated land is remediated	SD 1, SD 3, SD 5, SD 7, SD 11, SD 12, SD 13, SD 14, SD 15, SD 16, ECN 2, ECN 6, ECN 7, ECN 8	Positive	District Wide	Long term	Permanent	Uncertain

Assessment: The NPPF requires planning to minimise pollution, including preventing new and existing development from contributing to, being at unacceptable risk from, or being adversely affected by, unacceptable levels of soil, air, water or noise pollution. Further, contaminated land should be remediated and mitigated where appropriate (NPPF, 2019, p.49). In terms of air quality, North Norfolk currently meets all of the national air quality objectives. In terms of water pollution, by 2019, 5 out of 6 of the District's water bodies were rated as moderate for ecological status or potential and all 6 were rated good for chemical status (EA, 2019). The majority of the District is within an area designated as being at risk from agricultural nitrate pollution.

Mitigation Proposal: As well as proposing a policy directly relating to pollution and hazard prevention and minimisation, which required all development proposals to minimise and where possible reduce all emissions and other forms of pollution, the Local Plan proposes a number of other policies which would contribute towards the Objective, including encouraging sustainable development, directing development in or close to towns and larger villages, encouraging renewable energy, reducing the need to travel and maximising the use of sustainable transport. It is recognised that development could lead to additional cars and emissions, however, the approach taken in the Local Plan is to preventing and minimising pollution when schemes come forward. The significant proportion of the growth is on allocated sites which are located in the higher order settlements.

SA Objective: SA6: To protect and enhance the areas' biodiversity and geodiversity assets (protected and unprotected species and designated and non-designated sites).

Effect	Policy	Positive/ Negative	Spatial Effect	Duration (short/medium/Long term)	Temporary / permanent	Probability of occurrence
Protection and enhancement of the areas' biodiversity and geodiversity assets	SD 1, SD 2, SD 5, SD 7, SD 9, SD 10, SD 17, ENV 1, ENV 2, ENV4, ENV 5, ENV 6, ENV 7, ENV 9, HOU 11, ECN 6, ECN 7	Positive	District wide	Long term	Permanent	Uncertain

Assessment: The impact of the Local Plan on this objective mainly positive. A number of policies seek to ensure appropriate protection and consideration is given to the natural environment, including landscape, townscape and the historic environment. The District contains many important and protected sites and priority habitats and species and whilst legislation may help protect against individual significant negative effects, there remains the potential for significant negative effects through increased visitor pressure as a result of the cumulative amount of planned development which will could put pressure on The Designated European sites. The Plan requires visitor mitigation on these European sites to be funded through developer contributions.

Mitigation Proposal: The approach set out within the Local Plan seeks to protect and enhance these features (including ENV 4, EN V 5 and ENV 6). While policy SD5 specifically advises that developer contributions will be required to fund appropriate visitor impact mitigation, including new/ enhanced off site Green infrastructure. Through the NSF, the Council is working across local authority boundaries in order to develop a strategy to decrease pressures on European Sites, through the identification of opportunities for the enhancement of and provision of new alternative Green Infrastructure along with positive management of existing sites. The findings, due Summer 2019 will need to be incorporated within the final plan.

The implications of the Local Plan policies and Plan specifically on the European Sites has been assessed through the interim Habitats Regulations Assessment and its recommendations should be incorporated into future iterations of the Plan.

Effect	Policy	Positive/ Negative	Spatial Effect	Duration (short/medium/Long term)	Temporary / permanent	Probability of occurrence
The number of sites which contribute to GI within the District.	SD 1, SD 2, SD 3, SD 4, SD 5, SD 10, SD 14, SD 17, ENV 2, ENV 4, ENV 5, ENV 6, ENV 7, ENV 8, ENV 9, HOU 1, ECN	Positive	District wide	Long term	Permanent	Uncertain

**Assessment:** Through the Norfolk Strategic Framework, Norfolk authorities have identified GI as being a strategic land use issue with cross boundary implications. A GI Mapping Project has been completed and work on a GI opportunities and Recreation Avoidance Strategy has begun. New development has the potential to provide and enhance GI. Many policies collectively are seeking enhanced provision and improved connectivity across the District.

Mitigation Proposal: As well as proposing a policy directly relating to the safeguarding, retention and enhancement of the GI network (informed by the GI Infrastructure Position Statement), the Local Plan proposes the inclusion of a number of other policies which include reference to protecting and providing GI. A new Open Space, Sport and Recreation Study is being undertaken (due summer 2019) and findings will need to be incorporated within the final plan. The study is anticipated to provide specific requirements for open space provision in relation to qualifying residential developments. Policy ENV7 will need to be updated to reflect this study.

SA Objective: SA8: To protect, manage and where possible enhance the special qualities of the areas' landscapes, townscapes and seascapes (designated and non-designated) and their settings, maintaining and strengthening local distinctiveness and sense of place.

Effect	Policy	Positive/ Negative	Spatial Effect	Duration (short/medium/Long term)	Temporary / permanent	Probability of occurrence
New development	SD 1, SD 2, SD 7, SD	Positive	District Wide	Medium to long term	Permeant	Uncertain
maintains and	9, SD 12, ENV 1,					
strengthens the	ENV 2, ENV 3, ENV					
local	4, ENV 5, ENV 6,					
distinctiveness and	ENV 7, ENV 8, ENV					
the sense of place	9, ENV 11, HOU 1,					
of the landscape,	HOU 5, HOU 6,					
townscape and	HOU 7, ECN 2, ECN					
seascape	4, ECN 5, ECN 6,					
	ECN 7, ECN 8, ECN					
	9					

Assessment: North Norfolk is considered to be outstanding in a national context for both its geology and its landforms. The importance of the District's landscape has been assessed through a Landscape Character Assessment (2018, draft SPD) and a Landscape Sensitivity Assessment (2018, Draft SPD). Various Conservation Areas have Conservation Area Appraisal documents.

Mitigation Proposal: Many of the policies proposed within the Local Plan contribute towards this Objective, including requiring that the natural character and beauty of the AONB and the Broads National Park is conserved and where possible enhanced, the protection and enhancement of landscape and settlement character, limiting development in the Heritage and Undeveloped Coast, protecting certain trees and hedgerows, encouraging the creation, enhancement and protection of open space and the protection of Local Green Space, the protection, enhancement and promotion of Public Rights of Way, encouraging high quality design and protecting and enhancing the historic environment. Overall, these policies require developers to consider the impacts and address environmental impacts positively and help to mitigate against proposals being proposed which could harm the areas' landscapes, townscapes and seascapes.

SA Objective: SA9: T	o protect, manage an	d where possible enha	ance the historic en	vironment and their setting	gs including addressi	ng heritage at risk.
Effect	Policy	Positive/ Negative	Spatial Effect	Duration (short/medium/Long term)	Temporary / permanent	Probability of occurrence
The character of the historic environment and their settings are protected, managed and where possible enhanced. Heritage at risk is positively addressed.	SD 1, SD 2, SD 9, ENV 2, ENV 4, ENV 5, EN V 6, ENV 7, ENV 9, ENV 11, HOU 7, ECN 2, ECN 5	Positive	District Wide	Medium to long term	Permanent	Uncertain

Assessment: North Norfolk District Council over 2,200 listed buildings, 86 Scheduled Monuments and 33 Historic Parks and Gardens and 81 designated Conservation Areas. Various Conservation Areas have Conservation Area Appraisal documents. The District's historic environment is an intrinsic part of its character and demonstrates how North Norfolk has evolved over thousands of years. New development in the form of residential, economic or infrastructure has the potential to impact upon the District's Historic Environment.

**Mitigation Proposal:** As well as proposing a policy directly relating to the protection and enhancement of the Historic Environment, the Local Plan proposes the inclusion of a number of other policies which include reference to the need to protect the historic environment. These policies will help to mitigate against proposals being proposed which could harm the historic environment.

SA Objective: SA10: To maintain and improve the quality of where people live and the quality of life of the population by promoting healthy lifestyles and access to services, facilities and opportunities that promote engagement and a healthy lifestyle (including open space), including reducing deprivation and inequality.

Effect	Policy	Positive/ Negative	Spatial Effect	Duration (short/medium/Long term)	Temporary / permanent	Probability of occurrence
Directing the majority of the new	SD 1, SD 2, SD 3, SD 4, SD 5, SD 6, SD 8,	Positive	District wide	Medium – Long Term	Permanent	Uncertain

housing growth to	SD 9, SD 10, SD 11,			
the most	SD 12, SD 13, SD			
sustainable	14, SD 15, SD 16,			
settlements to	SD 17, ENV 2, ENV			
ensure that new	3, ENV 4, ENV 5,			
residents have	ENV 6, ENV 7, ENV			
access to services	8, ENV 9, ENV 10,			
and also to support	HOU 1, HOU 2,			
those existing	HOU 3, HOU 4,			
services.	HOU 5, HOU 6,			
Maximising	HOU 7, HOU 8,			
opportunities to	HOU 9, HOU 10,			
promote healthy	HOU 11, ECN 1,			
lifestyles.	ECN 2, ECN 3, ECN			
	4, ECN 7, ECN 8,			
	ECN 9			

Assessment: New development has the potential to impact upon the health and wellbeing of the population in a number of different ways. There are many opportunities through new development to deliver increases in public open space, cycle parking and increased access to green infrastructure networks. Although new development may have an impact upon the capacity at schools and doctor's surgeries, the Local Plan provides the opportunity for investment to be aligned with proposed growth to ensure that new facilities and services are provided to meet the needs of the new and existing residents.

**Mitigation Proposal:** Central to the Local Plan is ensuring that the population has good access to essential services and facilities. In general, this takes the form of promoting significant development in areas which have these services in existence already, but also can include requiring provision to be made for those services in response to new development. This can be sought through developer contributions as set out in policy in the Local Plan. Therefore, the significance of this effect is relatively high and essential to improving people's health and wellbeing across the District. The emerging Local Plan seeks to ensure that open space is provided on all new major development and seeks to improve connectivity to these open spaces through a Green Infrastructure Policy and Strategy.

Effect	Policy	Positive/ Negative	Spatial Effect	Duration (short/medium/Long term)	Temporary / permanent	Probability of occurrence
Reduction in crime and the fear of crime through design quality	SD 2, SD 8, ENV 9, ENV 10, HOU 5, ECN 4	Positive	Local	Medium term	Permanent	Uncertain

**Assessment:** Whilst crime rates within North Norfolk are lower than Norfolk and England rates, crime rates are generally higher within the District's larger towns. The design of new development can play an important part in helping to reduce crime and the fear of crime within North Norfolk.

**Mitigation Proposal:** The design policies and the North Norfolk Design Guide reflect Secure by Design principles. Some of the principles include clearly defined private and public spaces, surveillance and overlooking of the public realm from new developments, ensuring that the street scene is overlooked by active frontages where possible, etc. These principles will help to ensure that through the decision making process schemes can be delivered which conform to these principles, thereby helping to reduce crime and the fear of crime.

Effect	Policy	Positive/ Negative	Spatial Effect	Duration (short/medium/Long term)	Temporary / permanent	Probability of occurrence
	SD 1, SD 2, SD 3, SD	Positive	District wide	Long term	Permanent	Certain
	4, SD 5, SD 8, SD					
	10, SD 12, SD 14,					
	SD 15, ENV 1, ENV					
	9, ENV 10, HOU 1,					
	HOU 2, HOU 3,					
	HOU 4, HOU 5,					

HOU 6, HOU 7,			
HOU 8, HOU 9,			
HOU 11, ECN 4			

Assessment: The Central Norfolk Housing Market Assessment has assessed the affordable housing requirement within North Norfolk, based on the level of need of the population within the housing market area. There are a number of policies within the Local Plan which will have a positive impact on affordable housing provision, with all new major developments being expected to provide affordable housing. acting Some of the environmental policies have the potential to have a mixed impact on the achievement of this sustainability objective as they restrict the area where new housing can be developed.

Mitigation Proposal: Policy HOU 02 seeks to secure affordable housing on all housing development for 6 or more dwellings. This has been reduced from the previous policy requirement of 11. This will help meet the affordable housing need identified through the Central Norfolk Strategic Housing Market Assessment. The plan also allows for rural affordable exception sites, which have an important role in delivering affordable housing to areas outside of the locational strategy (the settlement hierarchy). There is a potential unknown impact arising from the proposed allocation of small scale sites within the Small Growth Villages, arising from the larger profit margins for market housing over affordable dwellings. It is proposed that the delivery of rural exception sites is monitored to ensure that the delivery of these schemes within areas of identified need continues over the plan period.

SA Objective: SA13: To encourage sustainable economic development and education/skills training covering a range of sectors and skill levels to
improve employment opportunities for residents

Effect	Policy	Positive/ Negative	Spatial Effect	Duration (short/medium/Long term)	Temporary / permanent	Probability of occurrence
Employment	SD 1, SD 2, SD 3, SD	Positive	District Wide	Medium-Long Term	Permanent	Uncertain
opportunities of	4, SD 8, SD 9, SD					
residents improved	13, SD 14, SD 15,					
through	SD 16, SD 17, ENV					
sustainable	2, ENV 4, HOU 1,					
economic	HOU 2, HOU 7,					
development and	HOU 8, ECN 1, ECN					

education/skills	2, ECN 3, ECN 4,			
training	ECN 6, ECN 7, ECN			
	8, ECN 9			

Assessment: The NPPF states that planning policies should help create the conditions in which businesses can invest, expand and adapt. The NPPF emphasises the importance of setting a clear economic vision and strategy which positively and proactively encourages sustainable economic growth, including supporting a prosperous rural economy. The Business Growth and Investment Opportunities Study (2015) identified areas for potential opportunity within the District and the key findings of this study fed into the Employment Background Paper (2019). This Background Paper, which underpins the policies within the Local Plan, synthesises this background information and takes into account past take up rates in order to establish the employment land requirement within the District over the plan period. The policies within the plan have a positive effect in promoting employment opportunities for residents within the District.

Mitigation Proposal: The policies within the Local Plan seek to ensure that Employment Areas are protected for employment use, a total of 283.54 hectares. New employment land is proposed through allocations in a number of sustainable locations within the District. Policies within the plan also allow for the development of employment opportunities within the rural areas to ensure that employment opportunities are available to all within the District. New residential development is primarily directed towards the most sustainable settlements with employment land or good transport links to higher order settlements. This will ensure that the majority of the population of the District have access to employment opportunities and education/skills training.

SA Objective: SA14: To encourage investment								
Effect	Policy	Positive/ Negative	Spatial Effect	Duration (short/medium/Long term)	Temporary / permanent	Probability of occurrence		
To encourage investment within North Norfolk	SD 2, SD 3, SD 4, SD 5, SD 6, SD 7, SD 8, SD 9, SD 12, SD 14, SD 15, SD 16, SD 17, ENV 3, ENV 8, ENV 9, HOU 1, HOU	Positive	District Wide	Medium-Long Term	Permanent	Uncertain		

2, HOU 7, HOU 8,		
ECN 1, ECN 2, ECN		
3, ECN 4, ECN6,		
ECN 7, ECN 8, ECN		
9		

**Assessment:** The NPPF sets out that planning policies should help create the condition in which business can invest, expand and adapt. As the District is largely peripheral and rural in nature, investment opportunities are encouraged through creating the opportunities for new housing, employment, retail and tourist facilities.

Mitigation Proposal: The housing policies seek to meet the required housing need of the District, encouraging people to live within the District. The economic policies seek to retain Employment Areas for employment uses and the plan promotes new employment land in sustainable locations across the District, offering the platform for investment in the District. The District has two Enterprise Zones, which seek to offer more flexible planning restrictions in order to encourage further investment. The policies in regard to new employment are considered to be flexible to ensure that new employment development can be delivered in the main towns and the rural areas to ensure that investment is promoted District wide. The retail policies within the plan encourage opportunities for investment in the Town Centres of the main market towns within the District. Tourism is vital to the District's economy and new tourism opportunities are supported through policies within the plan itself. Take up rates of housing, employment, retail and tourism are to be monitored to ensure that the approach maximises the opportunities for investment.

Effect	Policy	Positive/ Negative	Spatial Effect	Duration (short/medium/Long term)	Temporary / permanent	Probability of occurrence
Town centres are maintained and enhanced	SD 3, SD 6, SD 9, SD 15, SD 17, ENV 2, ENV 5, ENV 8, ENV 9, ENV 10, ENV 11, HOU 1, ECN 1, ECN 2, ECN 4, ECN 5	Positive	Local	Medium Term	Permanent	Uncertain

Assessment: The District's seven Market towns and the large village of Hoveton all contain town centres which provide a different range of shopping, leisure and service provision to residents of the surrounding rural communities. High streets and town centres face a significant challenge with the rise of online shopping, the continued squeeze on disposable incomes, shop closures by national retail service providers etc. The NPPF places great emphasis on the role that residential development can play in ensuring the vitality of centres and to ensure that Main Town Centre Uses are directed towards the Primary Shopping Areas where possible. The North Norfolk Retail and Main Town Centre Uses Study 2017 sets out the hierarchy of town centres within North Norfolk and provides a detailed qualitative and quantitative assessment to establish the capacity to support retail floorspace growth. The North Norfolk Employment Growth Study background paper establishes a hierarchy of employment sites within the District. Maintaining and enhancing town centres also relates to aesthetics and urban design principles, making the town centres places that people want to spend time. The Council is in the process of producing a further iteration of the North Norfolk Design Guide, which will set principles to which design can be enhanced.

Mitigation Proposal: The Local Plan establishes a settlement and retail hierarchy which ensures that the majority of the housing growth, retail growth and employment growth is directed towards the Market Towns and the large village of Hoveton. The majority of new housing is promoted directly through housing allocations to the Market Towns as the most sustainable settlements. Housing Policies are supportive of new development in the main towns within the District. Employment policies are supportive of employment development on Employment Areas within the towns and the plan seeks to promote new employment land to the market towns. Retail policies are supportive of new development that enhances the vitality and viability of the town centres and sets out a clear hierarchy of Towns within the District. The town centres are defined and Main Town Centre Uses are directed, in the first instance, towards the Primary Shopping Areas. The design policies within the Local Plan seek to ensure that any new development will maintain and enhance the aesthetics of the town centres.

SA Objective: SA16: To reduce the need to travel and to promote the use of sustainable transport.									
Effect	Policy	Positive/ Negative	Spatial Effect	Duration (short/medium/Long term)	Temporary / permanent	Probability of occurrence			
New development	SD 2, SD 3, SD 4, SD	Positive	District Wide	Medium	Permanent	Uncertain			
is located in the	6, SD8, SD 9, SD 14,								
most sustainable	SD 15, SD 16, SD								
locations,	17, ENV 1, HOU 1,								
maximising the	HOU 3, HOU 7, ECN								
opportunities for	1, ECN 4, ECN 6,								

the use of	ECN 7, ECN 8,			
sustainable				
transport options.				

Assessment: North Norfolk is a relatively peripheral, rural district, with a low population density and an aging population. The majority of the population live in the seven Market Towns within the District. Much of the existing economic travel demand is seasonal and tourism related. Public transport use is limited (2% of commuting trips). The NPPF (2019) promotes sustainable transport, setting out that significant development should be focused on locations which are or can be made sustainable. To ensure that development is promoted to the most sustainable locations, North Norfolk District Council has proposed a Distribution of Growth Background Paper, which identifies the most sustainable settlements within the District.

Mitigation Proposal: The settlement hierarchy as defined within the Local Plan seeks to ensure that the majority of the growth proposed is directed toward the most sustainable settlement i.e. those with the most services and facilities. This is based upon the findings of the Distribution of Growth Background Paper. 41% of the proposed growth is through specific allocations, which are proposed in the most sustainable locations as defined within the settlement hierarchy. Of this 41%, small scale growth is proposed within some of the villages, this is again determined by the amount of services and facilities within these villages and helps to promote social sustainability. A further 40% of growth is to be delivered prior to the adoption of the Plan (through completions and commitments), again this development is guided towards the most sustainable settlements due to the existing settlement hierarchy with the Core Strategy. Approximately 19% of the planned growth is through windfall over the plan period and although the location of this growth is unknown, other policies within the plan, including the settlement hierarchy, guide this development towards the most sustainable locations.

## 11. Summary of the Evaluation of Mitigation Measures

Where potentially significant negative effects on the SA Objectives have been identified as arising from Local Plan policies and site allocations, mitigation of these negative effects has also been identified and, where possible, should be incorporated into the next iteration of the Plan. Many of the preferred policy approaches scores well against relevant objectives and in many cases no mitigation measures are identified at this stage. Full details of mitigation measures where identified can be found in the assessment tables for each policy and Appendix B as well as in the evaluation of significant effects section 10 above. The measures will be reviewed in light of consultation feedback and emerging evidence in the final SA report.

When considering policies, potentially significant negative effects have been identified in respect of conserving natural resources such as loss of greenfield land, waste generation and the sterilisation of mineral resources and potential to limit water consumption/maintain quality.

The Local Plan aims to mitigate against the loss of greenfield land by allocating sites for development in line with identified needs and locations. Each site has undergone a detailed assessment and individual allocation policies identify the appropriate minimum number of dwellings. However, given the limited amount of previously developed land available, it is recognised that the majority of the District's development will result in the loss of greenfield land and this cannot be fully mitigated against. Any proposal in the countryside should be directed towards brownfield land and also avoid groundwater source protection zones as identified in the SFRA. Careful and consistent interpretation of "well related" and how a proposal could support local services will need to be applied in relation to Policy HOU3, Affordable Housing in the Countryside.

In respect of minimising waste generation, the SA recognises that options for mitigating against an increase in waste are limited, much is based around individuals, but where possible specific policies are included in the Plan in line with national guidelines, where supported by evidence. A specific question around the sterilisation of and safeguarding mineral resources is included in the Site Specific Decision-Making Questions of the SA framework.

In respect of limiting water consumption to the capacity of natural processes and storage systems and to maintain and enhance water quality and quantity, the Local Plan aims to mitigate against negative effects caused by the Plan by the inclusion of policies. The First Draft Local Plan (Part1) is proposing policies directly relating to water efficiency, flood risk and surface water drainage, as well as the inclusion of other policies supporting the principles of reduced water consumption, including encouraging renewable energy, the delivery of environmental infrastructure (including SuDS), protecting biodiversity and geology and providing and retaining open space and GI. Individually, specific positive policies have been included to address the issue of water quality and ensure developers considers the multi-functional benefits of combining water management (including surface water run-off and discharge) with open space. However, it is recognised that some factors are outside of the Plan's control, such as Anglian Water investment which needs to be maintained in order to support growth where there is the potential to impact on water quality and revisions to national planning policy guidance, as well as the potential impact on the overall viability of the development. The inclusion of further water saving measures is encouraged with the promotion of Anglia Water's incentive scheme, which reduces the standard fixed element of the zonal charge per property (for water Infrastructure investment) in return for built in water efficiency standards into

dwellings to achieve a lower use of 100lpppd. The policy approach adopts the maximum allowed under the NPPF of 110lpppd, (policy HOU10).

Central to the Local Plan is ensuring that the population has good access to essential services and facilities. In general, this takes the form of promoting significant development in areas which have these services in existence already, but also can include requiring provision to be made for those services in response to new development. This can be sought through developer contributions as set out in policy in the Plan. Therefore, the significance of this effect is relatively high and essential to improving people's health and wellbeing across the District. The emerging Local Plan seeks to ensure that open space is provided on all new major development and seeks to improve connectivity to these open spaces through the introduction of a Green Infrastructure Policy and Strategy.

The final distribution, locational hierarchy and numbers should continue to take into account environmental constraints. The Plan seeks to support transition from diesel and petrol fuelled cars to electric cars by requiring the provision of electric vehicle charging points in new developments and to encourage use of other sustainable forms of transport for example by requiring the provision of secure cycle parking facilities. Future iterations of the Plan could include more direct links to this requirement if deemed necessary, e.g. employment policies.

Through Policy HOU 02 the Plan seeks to secure affordable housing on all housing development for 6 or more dwellings. This will help meet the affordable housing need identified through the Central Norfolk Strategic Housing Market Assessment and as such the SA indicator is positive. The Plan also allows for rural affordable exception sites, which have an important role in delivering affordable housing to areas outside of the locational strategy (the settlement hierarchy). There is a potential unknown impact arising from the proposed allocation of small scale sites within the Small Growth Villages and the effects this will have on the future delivery of affordable housing and exception sites. It is proposed that the delivery of rural exception sites is monitored to ensure that the delivery of these schemes within areas of identified need continues over the plan period.

In relation to HOU7 Re-use of Rural Buildings in the Countryside proposals should seek to ensure suitable landscaping is incorporated into any scheme and an ecological report informed by sufficient seasonal surveys should be submitted.

In terms of renewable energy mitigation, proposals should seek to remove infrastructure after the end of their working life and restore the land to its previous condition prior to the implementation of any permission once the equipment is no longer required or has reached the end of its serviceable life.

As per the review of the Plans Vision and objectives it is recommended that the Plans Vision and Strategic Objectives make reference to ensuring development does not affect the integrity of the Districts European Sites.

On balance, the First Draft Local Plan (Part 1) is predicted to have a significant positive effect on the social, environmental and economic aspects of sustainability.

## 12. Proposals for Monitoring

The aim of monitoring is to check whether the Local Plan is having those significant effects predicted within the SA, as well as enabling the Council to consider whether any remedial action needs to be taken to deal with any unanticipated problems.

Updated key facts and figures relevant to the District will be produced within The Annual Monitoring Report. Whilst some indicators may be monitored annually (or more regularly) by the Council or external bodies, some indicators may be monitored less frequently. Therefore, it may not always be possible, practical or useful to report on every indicator every year.

**Table 8: Proposals for Monitoring** 

Sustainability Appraisal Objective/s	Proposed Monitoring Indicators		
SA1: To promote the efficient use of land, minimise the loss of undeveloped land, optimise the use of previously developed land (PDL), buildings and existing infrastructure and protect the most valuable agricultural land.	Number and percentage of dwellings completed on Previously Developed Land.  Number of permissions for the relocation and replacement of development affected by coastal erosion under Policy SD 12.  Area of Grade 1, 2, 3a or 3b agricultural land lost to development.		
SA2: To minimise waste generation and avoid the sterilisation of mineral resources.	Percentage of household waste that is recycled / re-used / composted.		
SA3: To limit water consumption to the capacity of natural processes and storage systems and to maintain and enhance water quality and quantity.	Percentage of new dwellings, including building conversions, that meet or exceed the Government's Building Regulations requirement of 110 litres water use per person per day.		
SA4: To continue to reduce contributions to	Per Capita CO2 Levels.		
climate change and mitigate and adapt against it and its effects.	Ha of new development permitted in areas at risk of flooding.		
SA5: To minimise pollution and to remediate contaminated land.	Number of Air Quality Management Areas (AQMAs).		
	Number of contaminated sites remediated through the planning process.		
SA6: To protect and enhance the areas'	Percentage of SSSI in favourable condition.		
biodiversity and geodiversity assets (protected and unprotected species and designated and non-designated sites).	Indicator to follow- GI and RAMS strategy commissioned.		
	Percentage of the District's County Wildlife Sites (CWSs) in positive conservation management.		
SA7: To increase the provision of green infrastructure.	GI provided (ha)		

SA8: To protect, manage and where possible enhance the special qualities of the areas' landscapes, townscapes and seascapes (designated and non-designated) and their settings, maintaining and strengthening local distinctiveness and sense of place.	Percentage of conservation areas with Conservation Area Appraisals and Management Plans.		
SA9: To protect, manage and where possible enhance the historic environment and their settings including addressing heritage at risk.	Number of heritage assets 'at Risk'.		
SA10: To maintain and improve the quality of where people live and the quality of life of the population by promoting healthy	Health indicators e.g. rate of diabetes diagnoses (17+) and rate of dementia diagnoses (65+).		
lifestyles and access to services, facilities and opportunities that promote engagement and a healthy lifestyle (including open space), including reducing deprivation and inequality.	Amount of new open space provided / loss of Open Space (m2).		
SA11: To reduce crime and the fear of crime.	Recorded crimes per 1,000 population.		
SA12: To ensure that everyone has the opportunity of a good quality, suitable and affordable home to meet their needs.	Amount and type of new housing, including affordable, care/sheltered housing and number of care/nursing home beds.  Number and locations of exception site permissions and housing completions.  Number of and percentage of dwellings that meet or exceed the Government's Technical Standards- Nationally described Space Standards.		
SA13: To encourage sustainable economic development and education/skills training covering a range of sectors and skill levels to improve employment opportunities for residents.	Employee jobs by industry  New employment permitted by use class (m2).		
SA14: To encourage investment.	Value of tourism and the number of tourism supported jobs.		
SA15: To maintain and enhance town centres.	Vacancy rates within town centres and floor space of A1 and A2.  Number/ floorspace of retail units lost (including through Permitted Development).  Number/floor space new retail provision per		
	town centre, edge of centre, out of centre		

	location
SA16: To reduce the need to travel and to promote the use of sustainable transport.	Accessibility to key services and facilities e.g. primary and secondary school, doctors' surgery, village shop etc, local employment opportunities, peak-time public transport service.

# Appendix A - References for Baseline Information

Anglian Water, 2015. Water Resources Management Plan 2015. http://www.anglianwater.co.uk/\_assets/media/WRMP\_2015.pdf [Last accessed 11 May 2016].

Anglian Water, 2019. Draft *Water Resources Management Plan* 2019. <a href="https://www.anglianwater.co.uk/about-us/draft-water-resources-management-plan-2019.aspx">https://www.anglianwater.co.uk/about-us/draft-water-resources-management-plan-2019.aspx</a> [Last accessed 21 March 2019].

BE Group, 2015. Business Growth and Investment Opportunities Study DRAFT Report V4.

Cambridge Econometrics, 2016. *Cambridgeshire Insight East of England Forecasting Model*. <a href="http://cambridgeshireinsight.org.uk/EEFM">http://cambridgeshireinsight.org.uk/EEFM</a>

Contains public sector information licensed under the Open Government Licence v2.0. [Last accessed 31 August 2016].

Cambridge Econometrics, 2017. Cambridgeshire Insight East of England Forecasting Model. <a href="https://cambridgeshireinsight.org.uk/EEFM/">https://cambridgeshireinsight.org.uk/EEFM/</a> Contains public sector information licensed under the Open Government Licence v2.0. [Last accessed 29 March 2019].

Commission for Rural Communities, 2010. *State of the Countryside* 2010. <a href="http://webarchive.nationalarchives.gov.uk/20110303145243/http://ruralcommunities.gov.uk/files/sotc/sotc2010.pdf">http://webarchive.nationalarchives.gov.uk/20110303145243/http://ruralcommunities.gov.uk/files/sotc/sotc2010.pdf</a> [Last accessed 19 April 2016].

Department for Communities and Local Government, 2015a. File 10: local authority district summaries.

https://www.gov.uk/government/statistics/english-indices-of-deprivation-2015 Contains public sector information licensed under the Open Government Licence v3.0. [Last accessed 19 February 2016].

Department for Communities and Local Government, 2015b. *Indices of Deprivation 2015 Explorer*. <a href="http://dclgapps.communities.gov.uk/imd/idmap.html">http://dclgapps.communities.gov.uk/imd/idmap.html</a>

Contains public sector information licensed under the Open Government Licence v3.0. [Last accessed 15 February 2016].

Department for Culture, Media & Sport. 2013, 2015 and 2019 update. Broadband Delivery UK <a href="https://www.gov.uk/guidance/broadband-delivery-uk#history">https://www.gov.uk/guidance/broadband-delivery-uk#history</a> [Last accessed 9 September 2016].

Department for Environment Food & Rural Affairs, 2018. *Local Authority Collected Waste Management*. www.gov.uk/government/statistical-data-sets/env18-local-authority-collected-waste-annual-results-tables [Last accessed 5 April 2019].

Department for Environment Food & Rural Affairs and Department of Energy and Climate Change via naei.defra.gov.uk, 2016. *North Norfolk (kt) CO2 emissions, 5 year comparison by sector*. http://naei.defra.gov.uk/data/local-authority-co2-map

© Crown 2016 copyright Defra & DECC via naei.defra.gov.uk, licenced under the Open Government Licence (OGL). [Last accessed 7 September 2016].

Department of Energy & Climate Change, 2015. Local Authority carbon dioxide emissions estimates 2013. Statistical Release.

https://www.gov.uk/government/statistics/uk-local-authority-and-regional-carbon-dioxide-emissions-national-statistics-2005-2013

© Crown copyright 2015. Contains public sector information licensed under the Open Government Licence v3.0. [Last accessed 7 September 2016].

Department of Energy & Climate Change, 2016. 2014 UK Greenhouse Gas Emissions, Final Figures. Statistical Release.

https://www.gov.uk/government/uploads/system/uploads/attachment\_data/file/496942/2014\_Fin al Emissions Statistics Release.pdf.

© Crown copyright (2016) Contains public sector information licensed under the Open Government Licence v3.0. [Last accessed 23 June 2016].

Department for Environment, Food & Rural Affairs, Department for Business, Energy & Industrial Strategy, Met Office Hadley Centre and the Environment Agency, 2018. *UKCP18 National Climate Projections Overview Slide* 

Pack. https://www.metoffice.gov.uk/research/collaboration/ukcp [Last accessed 29 March 2019].

Department for Business, Energy and Industrial Strategy, 2018. Department for Business, Energy and Industrial Strategy. *UK local and regional CO2 emissions data* 

tables. www.gov.uk/government/statistics/uk-local-authority-and-regional-carbon-dioxide-emissions-national-statistics-2005-2016 [Last accessed 21 March 2019].

Destination Research, 2014. *Economic Impact of Tourism. North Norfolk- 2014*. Manningtree: Destination Research.

Destination Research, 2017. Economic Impact of Tourism North Norfolk- 2017

Results. <a href="https://www.google.co.uk/url?sa=t&rct=j&q=&esrc=s&source=web&cd=3&ved=2ahUKEwi1">https://www.google.co.uk/url?sa=t&rct=j&q=&esrc=s&source=web&cd=3&ved=2ahUKEwi1</a> <a href="mailto:xNnK4aThAhUYSBUIHZqXCdoQFjACegQIARAC&url=https%3A%2F%2Fwww.north-norfolk.gov.uk%2Fmedia%2F3681%2Feconomic-impact-of-tourism-north-norfolk-report-2017.pdf&usg=AOvVaw3STiq0HRdGYwykqKz22EIR</a> [Last Accessed 28 March 2019].

Department for Transport, 2016b. JTS0405: Travel time, destination and origin indicators for GPs by mode of travel and local authority, England. JTS0406: Travel time, destination and origin indicators for Hospitals by mode of travel and local authority, England

https://www.gov.uk/government/statistical-data-sets/journey-time-statistics-data-tables-jts#journey-times-to-key-services-by-local-authority-jts04 [Last Accessed 29 March 2019].

Environment Agency, 2016b and 2019. North Norfolk Rivers- Summary.

http://environment.data.gov.uk/catchment-planning/ManagementCatchment/3064/Summary [Last accessed 4 April 2019].

Environment Agency, 2016c. Nitrate Vulnerable Zones (NVZ).

http://maps.environment-

 $\frac{agency.gov.uk/wiyby/wiybyController?value=north+norfolk\&lang=\_e\&ep=map\&topic=nvz\&layerGro\_ups=default\&scale=9\&textonly=off\&submit.x=0\&submit.y=0\#x=569686\&y=315458\&lg=1,10\&scale=4$ 

Contains Environment Agency information © Environment Agency and database right [Last accessed 7 September 2016].

Environmental Protection, 2016. Email providing Environmental Statistics on 1 July 2016.

Environmental Protection, 2019. Email providing Environmental Statistics on 24 April 2019.

Met Office, 2014. *UK Climate Projections 2009. Medium emissions scenario*. http://ukclimateprojections.metoffice.gov.uk © Crown Copyright 2009. [Last accessed 22 June

2016].

Neil Allen Associates, 2015. North Norfolk District Indoor Leisure Facilities Strategy.

New Anglia Local Enterprise Partnership for Norfolk and Suffolk, 201?. *New Anglia Strategic Economic Plan* 

http://www.newanglia.co.uk/wp-content/uploads/2014/03/New-Anglia-Strategic-Economic-Plan-V2.pdf

[Last accessed 19 April 2016].

Norfolk Biodiversity Information Service, 2010-2016. *Local Geodiversity Sites*. http://www.nbis.org.uk/CGS [Last accessed 12 September 2016].

Norfolk County Council, 2016. *Email providing comments on draft SA Scoping Report on 16 November 2016*.

Norfolk Insight, 201?. *Transport and Accessibility*.

http://www.norfolkinsight.org.uk/dataviews [Last accessed 19 April 2016].

North Norfolk District Council, 2006. *Local Development Framework Sustainability Appraisal Scoping Report*.

North Norfolk District Council, 2015a. *Annual Monitoring Report 2013 – 2015*. <a href="https://www.north-norfolk.gov.uk/files/Annual\_Monitoring\_Report\_2013-2015.pdf">https://www.north-norfolk.gov.uk/files/Annual\_Monitoring\_Report\_2013-2015.pdf</a> [Last accessed 28 April 2016].

North Norfolk District Council, 2016d. Annual Monitoring Report 2015 – 2016.

North Norfolk District Council, 2017a. 2017 Air Quality Annual Status Report (ASR). North Norfolk District Council. <a href="https://www.north-norfolk.gov.uk/info/environmental-protection/pollution/air-quality/">https://www.north-norfolk.gov.uk/info/environmental-protection/pollution/air-quality/</a> [Last accessed 12 April 2018].

North Norfolk District Council, 2017b. Internal Buildings at Risk in North Norfolk Register.

North Norfolk District Council, 2018. Annual Monitoring Report 2016-2018. North Norfolk District Council. <a href="https://www.north-norfolk.gov.uk/tasks/planning-policy/annual-monitoring-report/">https://www.north-norfolk.gov.uk/tasks/planning-policy/annual-monitoring-report/</a> [Last accessed 21 March 2019].

North Norfolk District Council, 2019. Background Paper No 7 Housing Construction Standards.

Oddy, L., 2015. *North Norfolk District State of the Environment Report 2015 Update*. Norfolk Biodiversity Information Service.

http://www.nbis.org.uk/reports-publications [Last accessed 13 July 2016]

Office for National Statistics, 2001a. Table KS01 Usual resident population.

http://www.google.co.uk/url?sa=t&rct=j&q=&esrc=s&source=web&cd=1&ved=0ahUKEwiDzcLrqZLK AhUHuxQKHSiRD90QFggeMAA&url=http%3A%2F%2Fwww.ons.gov.uk%2Fons%2Frel%2Fcensus%2Fcensus%2Fcensus-2001-key-statistics%2Flocal-authorities-in-england-and-wales%2Flocal-authorities-ks01-usual-resident-population.xls&usg=AFQjCNFtfn0kMYg9vSJgualkOhWXU hz1A

© Crown copyright 2003. Contains public sector information licensed under the Open Government Licence v3.0. [Last accessed 5 January 2016].

Office for National Statistics, 2001c. Table KS06 Ethnic group.

http://www.google.co.uk/url?sa=t&rct=j&q=&esrc=s&source=web&cd=1&ved=0ahUKEwj87PzQtf\_OAhXL2xoKHXNFDW8QFggeMAA&url=http%3A%2F%2Fwww.ons.gov.uk%2Fons%2Frel%2Fcensus%2Fcensus-2001-key-statistics%2Flocal-authorities-in-england-and-wales%2Flocal-authorities-ks06-ethnic-group.xls&usg=AFQjCNEto9ew1rRByAynCO6ShEYvv2RYnw

Contains public sector information licensed under the Open Government Licence v3.0 [Last accessed 8 September 2016].

Office for National Statistics, 2001d. Table KS07 Religion

http://www.google.co.uk/url?sa=t&rct=j&q=&esrc=s&source=web&cd=1&ved=0ahUKEwiOooeouf OAhXmDcAKHRI6B7AQFggeMAA&url=http%3A%2F%2Fwww.ons.gov.uk%2Fons%2Frel%2Fcensus%2 Fcensus-2001-key-statistics%2Flocal-authorities-in-england-and-wales%2Flocal-authorities-ks07--religion.xls&usg=AFQjCNHad89GJfrPgAJbU-XHUCxT-oGfCw

Contains public sector information licensed under the Open Government Licence v3.0 [Last accessed 8 September 2011]

Office for National Statistics, 201?a. 2001 and 2011 Census Analysis, Distance Travelled to Work. <a href="http://webarchive.nationalarchives.gov.uk/20160105160709/http://www.ons.gov.uk/ons/publications/re-reference-tables.html?edition=tcm%3A77-353514">http://www.ons.gov.uk/ons/publications/re-reference-tables.html?edition=tcm%3A77-353514</a>

Durham: Nomis. Office for National Statistics licensed under the Open Government Licence v.3.0. [Last accessed 5 April 2016].

Office for National Statistics, 2012a. *Table KS101EW. 2011 Census: Usual resident population, local authorities in England and Wales*.

http://www.google.co.uk/url?sa=t&rct=j&q=&esrc=s&source=web&cd=1&ved=0ahUKEwi0\_IPaopLK AhVCPxQKHTXYAl4QFggdMAA&url=http%3A%2F%2Fwww.ons.gov.uk%2Fons%2Frel%2Fcensus%2F2 011-census%2Fkey-statistics-for-local-authorities-in-england-and-wales%2Frft-tableks101ew.xls&usg=AFQjCNEH9EOmb-z0rcai6Ht6aQ3iGoxF5w

Contains public sector information licensed under the Open Government Licence v3.0. [Last accessed 5 January 2016].

Office for National Statistics, 2012e. *Table KS209EW. 2011 Census: Religion, Local Authorities in England and Wales* 

http://www.google.co.uk/url?sa=t&rct=j&q=&esrc=s&source=web&cd=2&ved=0ahUKEwjU-paUt OAhWLJsAKHWf5DMsQFgglMAE&url=http%3A%2F%2Fwww.ons.gov.uk%2Fons%2Frel%2Fcensus%2F2011-census%2Fkey-statistics-for-local-authorities-in-england-and-wales%2Frft-table-ks209ew.xls&usg=AFQjCNGIHaM3Gj-2MJ5r4nGhMzK-lzmPRQ

© Crown Copyright 2012. Contains public sector information licensed under the Open Government Licence v3.0. [Last accessed 8 September 2016].

Office for National Statistics, 2012f. *Table KS401EW. 2011 Census: Dwellings, household spaces and accommodation type, local authorities in England and Wales.* 

http://www.google.co.uk/url?sa=t&rct=j&q=&esrc=s&source=web&cd=1&ved=0ahUKEwi539yVhIDP
AhXJD8AKHSt0Bs8QFggeMAA&url=http%3A%2F%2Fwww.ons.gov.uk%2Fons%2Frel%2Fcensus%2F2
011-census%2Fkey-statistics-for-local-authorities-in-england-and-wales%2Frft-table-ks401ew.xls&usg=AFQjCNGWyLHvbFktBc08Am9a5l9m6wA7sA

© Crown Copyright 2012. Contains public sector information licensed under the Open Government Licence v3.0. [Last accessed 8 September 2016].

Office for National Statistics, 2012g. *Table KS405EW 2011 Census: Communal establishment residents, local authorities in England and Wales*.

http://www.google.co.uk/url?sa=t&rct=j&q=&esrc=s&source=web&cd=1&ved=0ahUKEwjijKPw0LXKAhWBXBoKHa4jDLoQFggeMAA&url=http%3A%2F%2Fwww.ons.gov.uk%2Fons%2Frel%2Fcensus%2F2011-census%2Fkey-statistics-for-local-authorities-in-england-and-wales%2Frft-table-ks405ew.xls&usg=AFQjCNGfR2DrnAUdvmrx3Lh PHjSNyqCuA

© Crown Copyright 2012. Contains public sector information licensed under the Open Government Licence v3.0. [Last accessed 19 January 2016].

Office for National Statistics, 2012h. 2011 Census: KS402EW Tenure, local authorities in England and Wales.

http://www.google.co.uk/url?sa=t&rct=j&q=&esrc=s&source=web&cd=1&ved=0ahUKEwjytfqbj4DP AhVYGsAKHYLcA8kQFggeMAA&url=http%3A%2F%2Fwww.ons.gov.uk%2Fons%2Frel%2Fcensus%2F2 011-census%2Fkey-statistics-for-local-authorities-in-england-and-wales%2Frft-tableks402ew.xls&usg=AFQjCNFySuQdt9QCi8 UelLmdkCBDn40GQ

© Crown Copyright 2012. Contains public sector information licensed under the Open Government Licence v3.0. [Last accessed 8 September 2016].

Office for National Statistics, 2012i. *Table KS404EW. 2011 Census: Car or van availability, local authorities in England and Wales*.

http://www.google.co.uk/url?sa=t&rct=j&q=&esrc=s&source=web&cd=4&ved=0ahUKEwiEnZ7nn77
PAhWpA8AKHa99Bo0QFggvMAM&url=http%3A%2F%2Fwww.ons.gov.uk%2Fons%2Frel%2Fcensus%
2F2011-census%2Fkey-statistics-for-local-authorities-in-england-and-wales%2Frft-table-ks404ew.xls&usg=AFQjCNEtsGgJ6FYxnBVm-xa5LqDJTblj7A

© Crown Copyright 2012. Contains public sector information licensed under the Open Government Licence v3.0. [Last accessed 3 October 2016].

Office for National Statistics, 2013a. *Table QS302EW. 2011 Census: General health, local authorities in England and Wales*.

http://www.google.co.uk/url?sa=t&rct=j&q=&esrc=s&source=web&cd=2&ved=0ahUKEwiUsYvS7f\_OAhVIKMAKHemaCM0QFggmMAE&url=http%3A%2F%2Fwww.ons.gov.uk%2Fons%2Frel%2Fcensus%2F2011-census%2Fkey-statistics-and-quick-statistics-for-wards-and-output-areas-in-england-and-wales%2Frft-qs302ew.xls&usg=AFQjCNG6YhPiTtgscU\_VFwuM1Mkoq4554A

© Crown Copyright 2013. Contains public sector information licensed under the Open Government Licence v3.0. [Last accessed 8 September 2016].

Office for National Statistics, 2013b. Age standardised percentages of self-assessed 'Good' general health for males, females and all persons including deprivation ranks, England and Wales 2011. Crown Copyright 2013.

http://www.google.co.uk/url?sa=t&rct=j&q=&esrc=s&source=web&cd=1&ved=0ahUKEwj2y9\_a7v\_OAhWJJMAKHQtlDNAQFgggMAA&url=http%3A%2F%2Fwww.ons.gov.uk%2Fons%2Frel%2Fcensus%2F2011-census-analysis%2Flocal-authority-variations-in-self-assessed-general-health-for-males-and-females--england-and-wales-2011%2Frft-agestandardised.xls&usg=AFQjCNFpMf5X-hpVmjBFOz\_IGgKJkLRikQ [Last accessed 8 September 2016].

Office for National Statistics, 2013c. *Table QS303EW. 2011 Census: Long-term health problem or disability, local authorities in England and Wales* 

http://www.google.co.uk/url?sa=t&rct=j&q=&esrc=s&source=web&cd=2&ved=0ahUKEwjO396S8P OAhXmLsAKHZe1BMkQFggmMAE&url=http%3A%2F%2Fwww.ons.gov.uk%2Fons%2Frel%2Fcensus%2F2011-census%2Fkey-statistics-and-quick-statistics-for-wards-and-output-areas-in-england-and-

#### wales%2Frft-qs303ew.xls&usg=AFQjCNHR-kEy9CV9sufgvwFNQcLgfKLr8w

© Crown Copyright 2013. Contains public sector information licensed under the Open Government Licence v3.0. [Last accessed 8 September 2016].

Office for National Statistics, 2013e. *Table CT0015EW Method of travel to work (2001 specification), local authorities in England and Wales*.

http://webarchive.nationalarchives.gov.uk/20160105160709/http://www.ons.gov.uk/ons/ons/publications/re-reference-tables.html?edition=tcm%3A77-295663

© Crown Copyright 2013. Office for National Statistics licensed under the Open Government Licence v.3.0. [Last accessed 15 April 2016]

Office for National Statistics, 2014a. *Disability-free life expectancy at birth and at ages 50 and 65*: Clinical Commissioning Groups (2010-12)

http://www.ons.gov.uk/peoplepopulationandcommunity/birthsdeathsandmarriages/lifeexpectancies/datasets/2011censusanalysisdisabilityfreelifeexpectancyatbirthatage50andatage65clinicalcommissioninggroupsccgs201012

Crown Copyright 2014. Contains public sector information licensed under the Open Government Licence v3.0. [Last accessed 11 March 2016].

Office for National Statistics, 2014b. *Sustainable Development Indicators, July 2014*. © Crown copyright 2014.

http://webarchive.nationalarchives.gov.uk/20160105160709/http://www.ons.gov.uk/ons/dcp17176 6 368169.pdf

Contains public sector information licensed under the Open Government Licence v3.0. [Last accessed 14 March 2016].

Office for National Statistics, 2014c. 2011: CT0259\_2011 Census . Tenure of dwelling by accommodation type (of dwelling).

http://www.google.co.uk/url?sa=t&rct=j&q=&esrc=s&source=web&cd=1&ved=0ahUKEwikurTanb7PAhXEIcAKHSaQAGwQFggeMAA&url=http%3A%2F%2Fwww.ons.gov.uk%2Fons%2Fabout-ons%2Fbusiness-transparency%2Ffreedom-of-information%2Fwhat-can-i-request%2Fpublished-ad-hoc-data%2Fcensus%2Fhousing-and-accommodation%2Fct0259-2011-census---tenure-of-dwelling.xls&usg=AFQjCNE7bbK66y1bcTFj74lgsxPWVWU3Fg

© Crown Copyright 2014. Contains public sector information licensed under the Open Government Licence v3.0. [Last accessed 3 October 2016]

Office for National Statistics, 2014d, Subnational population projections for England: 2014based. <a href="https://www.ons.gov.uk/peoplepopulationandcommunity/populationandmigration/populationprojections/bulletins/subnationalpopulationprojectionsforengland/2014basedprojections">https://www.ons.gov.uk/peoplepopulationandcommunity/populationandmigration/populationprojections/bulletins/subnationalpopulationprojectionsforengland/2014basedprojections</a>

Office for National Statistics, 2015. Dataset: DC1110EWla Concealed family status by family type by dependent children by age of Family Reference Person (FRP).

http://web.ons.gov.uk/ons/data/dataset-finder/-

/q/datasetView/Census/DC1110EWla?p auth=0HH9UOBc&p p auth=o6P5WCk9&p p lifecycle=1& FOFlow1 WAR FOFlow1portlet geoTypeId=2011CMLADH& FOFlow1 WAR FOFlow1portlet UUI D=0#

© Crown copyright 2015. Contains public sector information licensed under the Open Government Licence v3.0. [Last accessed 8 September 2016].

Office for National Statistics, 201?b. Labour Market Profile- North Norfolk. Durham: Nomis.

https://www.nomisweb.co.uk/reports/lmp/la/1946157236/report.aspx?town=north%20norfolk#tab empunempContains public sector information licensed under the Open Government Licence v3.0. [Last accessed 28 March 2019].

Opinion Research Services, 2016a. *Central Norfolk Strategic Housing Market Assessment Part 1.* http://www.north-norfolk.gov.uk/planning/21119.asp [Last accessed 8 September 2016].

Opinion Research Services, 2016b. *Central Norfolk Strategic Housing Market Assessment Part 2*. <a href="http://www.north-norfolk.gov.uk/planning/21119.asp">http://www.north-norfolk.gov.uk/planning/21119.asp</a> [Last accessed 8 September 2016].

Opinion Research Services, 2017. *Central Norfolk Housing Market Assessment* 2017. <a href="https://www.north-norfolk.gov.uk/tasks/planning-policy/strategic-housing-market-assessment/">https://www.north-norfolk.gov.uk/tasks/planning-policy/strategic-housing-market-assessment/</a> [Last accessed 22 February 2019].

Police UK, 201?. Compare Your Area- Crime in North Norfolk compared with crime in other similar areas.

https://www.police.uk/norfolk/C22/performance/compare-your-area

Contains public sector information licensed under the Open Government Licence v2.0. [Last accessed 11 January 2016].

Public Health England, 2014. North Norfolk District Health Profile 2014.

http://www.apho.org.uk/default.aspx?QN=HP FAQS2012

© Crown Copyright, source: Public Health England 2014.

Contains public sector information licensed under the Open Government Licence v3.0. [Last accessed 22 February 2016].

Public Health England, 2018. Local Authority Health Profile

2018. https://fingertips.phe.org.uk/profile/health-profiles/area-search-

<u>results/E12000006?search\_type=list-child-areas&place\_name=East</u> © Crown Copyright, source:

Public Health England 2018. Contains public sector information licensed under the Open Government Licence v3.0. [Last accessed 28 March 2019].

RRR Consultancy Ltd, 2017. *Norfolk Caravans and Houseboats Accommodation Needs Assessment* (ANA) including for Gypsies, Travellers and Travelling Show people, Final Report. <a href="https://www.north-norfolk.gov.uk/tasks/planning-policy/document-library/">https://www.north-norfolk.gov.uk/tasks/planning-policy/document-library/</a> [Last accessed 25 February 2019].

Scottish Executive, Llywodraeth Cynulliad Cymru Welsh Assembly Government and the Department of the Environment, 2005. *A Practical Guide to the Strategic Environmental Assessment Directive*. London: Office of the Deputy Prime

Minister. <a href="https://www.gov.uk/government/publications/strategic-environmental-assessment-directive-guidance">https://www.gov.uk/government/publications/strategic-environmental-assessment-directive-guidance</a> © Crown copyright 2005. Contains public sector information licensed under the Open Government Licence v3.0. [Last accessed 11 August 2016).

The South West Research Company Ltd. The Economic Impact of the Norfolk Visitor Economy 2012.

#### **Link to Open Government Licences:**

V2.0. <a href="http://www.nationalarchives.gov.uk/doc/open-government-licence/version/2">http://www.nationalarchives.gov.uk/doc/open-government-licence/version/2</a>

V3.0. https://www.nationalarchives.gov.uk/doc/open-government-licence/version/3

The web links included in this document were correct at the time they were accessed.

# Appendix B - Appraisals of Policies and Proposals in First Draft Local Plan (Part 1)

# **Strategic Vision**

	SA															
	1	2	3	4	5	6	7	8	9	10	11	12	13	14	15	16
Preferred Option	-	?	?	+	+	+	+	+	+	++	+	++	+	+	+	+

Comment: The Vision sets the overarching direction and foundation for the policies and alternatives considered. The issues identified score positively against the majority of the SA objectives.

SA objective	Effect	Timescale ST/MT/LT	Permanence T/P	Comments
1. To promote the efficient use of land, minimise the loss of undeveloped land, optimise the use of previously developed land (PDL), buildings and existing infrastructure and protect the most valuable agricultural land.	-	LT	P	The vision seeks the provision of new homes and employment as well as environmental improvements. Due to the rural nature of the District, there are limited amounts of previously developed land, and as such development will occur on undeveloped land.
2. To minimise waste generation and avoid the sterilisation of mineral resources.	?	?	?	The impact on waste generation is unclear, sites assessment includes a review of mineral sites.
3. To limit water consumption to the capacity of natural processes and storage systems and to maintain and enhance water quality and quantity.	?	?	?	All net new development will have an impact on water consumption. The vision seeks to develop resource & energy use efficient residential development.
4. To continue to reduce contributions to climate change and mitigate and adapt against it and its effects.	+	LT	Р	New development will have been provided and designed to minimise resource and energy use and minimise the risks arising from flooding and coastal erosion.
5. To minimise pollution and to remediate contaminated land.	+	LT	Р	The vision is to direct growth to towns which also act as transport hubs.
6. To protect and enhance the areas' biodiversity and geodiversity assets (protected and unprotected species and designated and non-designated sites).	+	LT	Р	The vision seeks to protect and enhance the natural environment.
7. To increase the provision of green infrastructure.	+	LT	Р	The vision seeks the improved access to the countryside and green spaces for local communities as well as supporting additional facilities and services.
8. To protect, manage and where possible enhance the special qualities of the areas' landscapes, townscapes and seascapes (designated and non-designated) and their settings, maintaining and strengthening local distinctiveness and sense of place.	+	LT	Р	The vision recognises the role of the natural and built environment in providing the character of the District. It also recognises the importance of enhancement. The vision scores positively.
9. To protect, manage and where possible enhance the historic environment and their settings	+	LT	Р	The vision recognises the role of the natural and built environment in providing the character of the District. It also recognises the importance of

including addressing heritage at risk.				enhancement. The vision scores positively.
10. To maintain and improve the quality of where people live and the quality of life of the population by promoting healthy lifestyles and access to services, facilities and opportunities that promote engagement and a healthy lifestyle (including open space), including reducing deprivation and inequality.	++	LT	P	The vision seeks overarching improvement in quality of life in relation to all social, environmental and economic indications.
11. To reduce crime and the fear of crime.	+	ST	Р	The vision seeks resource efficient and secure residential development.
12. To ensure that everyone has the opportunity of a good quality, suitable and affordable home to meet their needs.	++	LT	Р	The vision supports the delivery of good quality, energy efficient and climate change resilient affordable homes.
13. To encourage sustainable economic development and education/skills training covering a range of sectors and skill levels to improve employment opportunities for residents.	+	LT	P	The vision seeks overarching improvement in quality of life in relation to all social, environmental and economic indications.  Particularly the vision supports initiatives for a wider range of locally skilled and better paid jobs.
14. To encourage investment.	+	LT	Р	The vision seeks net gains in development which will be achieved through investment.
15. To maintain and enhance town centres.	+	LT	Р	The vision seeks vibrant and appealing towns.
16. To reduce the need to travel and to promote the use of sustainable transport.	+	LΤ	p	The vision seeks overarching improvement in quality of life in relation to all social, environmental and economic indications.  Although it does not specifically mention sustainable transport and requirement to reduce the need to travel, the vision seeks the concentration of growth in existing towns.

# **Sustainable Development Policies**

#### Policy SD 1 - Presumption in Favour of Sustainable Development

	SA															
	1	2	3	4	5	6	7	8	9	10	11	12	13	14	15	16
Preferred Option	++	?	?	+	+	+	+	++	++	+	0	+	+	?	0	?
Alternative Option SD 1A	++	,	?	+	+	+	+	++	++	+	0	+	+	?	0	?

Comment: When considering development proposals, the Council will take a positive approach that reflects the presumption in favour of sustainable development contained in the National Planning Policy Framework. Where there are no policies or the policies which are most important to the determination of the application are out of date at the time of making the decision, the Council will grant permission in line with the NPPF presumption of sustainable development and the NPPF as a whole.

The preferred direction of a localised definition of sustainable development and reliance on the definition set out within the NPPF score positively against the sustainability objectives. The preferred option of a localised approach allows for further clarity in

relation to the approach and the key North Norfolk sustainability issues and allows for the NPPF to be used as a material consideration when necessary, where the Plan is silent, absent or considered out of date. In some Issues the effect is uncertain against the sustainability objectives as reliance on the NPPF does not set specific detailed criteria.

SA objective	Effect	Timescale	Permanence	Comments
		ST/MT/LT	T/P	
1. To promote the efficient use of land, minimise the loss of undeveloped land, optimise the use of previously developed land (PDL), buildings and existing infrastructure and protect the most valuable agricultural land.	++	LT	P	Policy seeks to ensure development occurs in a sustainable manner on a district wide basis improving the social, economic and environmental conditions in the area. The NPPF encourages the re-use of PDL.
2. To minimise waste generation and avoid the sterilisation of mineral resources.	?	ST	P	Policy seeks a positive approach that reflects the NPPF, which has a key principle of ensuring the prudent use of natural resources.
3. To limit water consumption to the capacity of natural processes and storage systems and to maintain and enhance water quality and quantity.	?	ST	P	Policy seeks a positive approach that reflects the NPPF, which has a key principle of ensuring the prudent use of natural resources. The NPPF states that strategic policies in Local Plans should set out an overall strategy in relation to waste management and set out the level of infrastructure required in relation to water management. As such reliance on the NPPF in this instance may not provide sufficient detail.
4. To continue to reduce contributions to climate change and mitigate and adapt against it and its effects.	+	ST	P	Adapting to climate change is a key component of the NPPF, development will have to mitigate both short and longer term effects of climate change.
5. To minimise pollution and to remediate contaminated land.	+	ST	Р	The NPPF gives substantial weight to the opportunities to remediate contaminated land.
6. To protect and enhance the areas' biodiversity and geodiversity assets (protected and unprotected species and designated and non-designated sites).	+	ST	P	The policy approach defers to the NPPF presumption of Sustainable Development and in the case where policies in the Local Plan are seen as out of date only grant planning permission if there is a clear reason to do so in the NPPF or adverse impacts of granting permission would significantly and demonstrably outweigh the benefits when assessed against the NPPF as a whole.
7. To increase the provision of green infrastructure.	+	MT	P	Green Infrastructure (GI) includes broad elements of the natural environment and the NPPF promotes improved provision and access.
8. To protect, manage and where possible enhance the special qualities of the areas' landscapes, townscapes and seascapes (designated and non-designated) and their settings, maintaining and strengthening local	++	ST	P	The landscape and townscape form an important part of the environmental dimension of sustainable development. Development would have to conform to current surroundings and characteristics.

distinctiveness and sense of place.				
9. To protect, manage and where possible enhance the historic environment and their settings including addressing heritage at risk.	++	ST	P	The landscape and townscape form an important part of the environmental dimension of sustainable development. Historic buildings will be protected from development in accordance with the NPPF.
10. To maintain and improve the quality of where people live and the quality of life of the population by promoting healthy lifestyles and access to services, facilities and opportunities that promote engagement and a healthy lifestyle (including open space), including reducing deprivation and inequality.	+	LT	P	The social strand of sustainable development revolves around strong, vibrant healthy communities.
11. To reduce crime and the fear of crime.	0	LT	N/A	NPPF promotes development that does not undermine the quality of life or community cohesion but the NPPF's presumption for sustainable development must be taken as a whole and there is limited direction given to this indicator as a material consideration in this circumstance.
12. To ensure that everyone has the opportunity of a good quality, suitable and affordable home to meet their needs.	+	ST	P	The social dimension of sustainable development states that the social role will be supported by providing the range of homes required to meet the needs of present and future generations.
13. To encourage sustainable economic development and education/skills training covering a range of sectors and skill levels to improve employment opportunities for residents.	+	MT-LT	P	The economic dimension of sustainable development makes reference to a competitive economy. The NPPF places a high level of importance on job growth.
14. To encourage investment.	?	ST	P	The presumption encourages investment through the delivery of growth, however, in reliance on the NPPF presumption, the investment may not be brought forward in a planned and co-ordinated way.
15. To maintain and enhance town centres.	0	N/A	N/A	The economic dimension of sustainable development in the NPPF refers to a competitive economy but no specific reference to the role of town centres within this.
16. To reduce the need to travel and to promote the use of sustainable transport.	?	ST	P	The social dimension of sustainable development states that the social role will be supported by providing the range of homes required to meet the needs of present and future generations. The economic objectives seek to build a competitive economy and to coordinating the provision of infrastructure, however, no specific reference is made to the promotion of sustainable transport in relation to

		growth in this regard.

Potential Mitigation Measures: The policy approach ensures that sustainable development is maintained in the absence of any up to date policies and or where there are no relevant policies in the Local Plan. Careful application of the policies as a whole will need to be carried out to ensure appropriate weight is given to the most important considerations. The policy as a whole scores well against the SA indicators and no mitigation is identified as necessary.

#### **Policy SD 2 Community Led Development**

	SA															
	1	2	3	4	5	6	7	8	9	10	11	12	13	14	15	16
Preferred Option	~	?	0	0	?	+	+	+	+	+	+	++	++	+	0	+
Alternative Option SD 2A	~	?	?	?	?	+	?	+	+	+	+	?	?	-	?	-

Comment: Both the preferred option and alternative score positive against a number of sustainability objectives. The preferred approach offers the opportunity to provide clarity and to provide a further decision making framework, ensuring community aspirations and support are brought into the planning process as material considerations. As such the preferred approach goes further than the NPPF.

SA objective	Effect	Timescale	Permanence	Comments
		ST/MT/LT	T/P	
1. To promote the efficient use of land, minimise the loss of undeveloped land, optimise the use of previously developed land (PDL), buildings and existing infrastructure and protect the most valuable agricultural land.	~	MT	P	The policy applies equally to towns and countryside and therefore community led development may come forward on PDL as well as greenfield.
2. To minimise waste generation and avoid the sterilisation of mineral resources.	?	MT	P	The impact on waste generation is unclear. Any new site will produce additional waste, the exact impact and compatibility with this objective may depend on arrangements for recycling. Any sites assessment will include a review of mineral sites.
3. To limit water consumption to the capacity of natural processes and storage systems and to maintain and enhance water quality and quantity.	0	МТ	P	The impact of potential development through this policy on water consumption and quality are uncertain. Any development will need to have regard to specific water efficiency and design policies in this Local Plan. The policy is likely to bring forward limited new growth and the effects are considered to be neutral.
4. To continue to reduce contributions to climate change and mitigate and adapt against it and its effects.	0	МТ	P	New developments through this policy are likely to result in increased car journeys and increases in greenhouse gas emissions. The level of impact is envisaged to be small but will depend on the location and scale of development.
5. To minimise pollution and to remediate contaminated land.	?	МТ	Р	New developments through this policy are likely to result in increased car journeys and increases in greenhouse gas emissions. The level of impact

				is envisaged to be small but will depend on the location and scale of development.
6. To protect and enhance the areas' biodiversity and geodiversity assets (protected and unprotected species and designated and non-designated sites).	+	ST	P	The policy refers to the requirement to ensure no significant harm will be caused to the surrounding countryside. Any impact will be site specific but will need to have regard to the Landscape Character Assessment study.
7. To increase the provision of green infrastructure.	+	MT	P	The policy supports development that is needed to support the vitality and viability of the community. This includes the provision of GI and open space. Given this, the effects are considered to be positive against this objective.
8. To protect, manage and where possible enhance the special qualities of the areas' landscapes, townscapes and seascapes (designated and non-designated) and their settings, maintaining and strengthening local distinctiveness and sense of place.	+	MT	P	The policy refers to the requirement to ensure no significant harm will be caused to the character or setting of a settlement. Any impact will be site specific and will need to have regard to any conservation area appraisals and local circumstances and the Landscape Character Assessment study.
9. To protect, manage and where possible enhance the historic environment and their settings including addressing heritage at risk.	+	МТ	P	The policy refers to the requirement to ensure no significant harm will be caused to the character or setting of a settlement. Any impact will be site specific and will need to have regard to any conservation area appraisals and local circumstances and the Landscape Character Assessment study.
10. To maintain and improve the quality of where people live and the quality of life of the population by promoting healthy lifestyles and access to services, facilities and opportunities that promote engagement and a healthy lifestyle (including open space), including reducing deprivation and inequality.	+	MT	P	The policy seeks to give local communities greater say and control of locally specific development.
11. To reduce crime and the fear of crime.	+	MT	P	Facilitating the delivery of community initiatives and facilities provides the framework for the policy to score positively against the objective.
12. To ensure that everyone has the opportunity of a good quality, suitable and affordable home to meet their needs.	++	MT - LT	P	Facilitating the delivery of community initiatives and facilities provides the framework for the policy to score positively against the objective. The policy is particularly supportive of additional growth and affordable housing provision above that contained in the Local Plan in line with identified local needs. Delivery of such is seen in the medium to long terms due to the limited number of neighbourhood plan groups across the District.

13. To encourage sustainable economic development and education/skills training covering a range of sectors and skill levels to improve employment opportunities for residents.	++	MT- LT	P	Facilitating the delivery of community initiatives and facilities and local employment opportunities provides the framework for the policy to score positively against the objective. The policy is particularly supportive of additional growth. Delivery of such is seen in the medium to long terms due to the limited number of neighbourhood plan groups across the District.
14. To encourage investment.	+	MT	Р	The policy provides the framework for local investment, whether it is financial or community.
15. To maintain and enhance town centres.	0	MT	P	The policy provides the framework for local community led development. This may take the form of small scale development in town centres but the scale of the development is unlikely to be large enough to impact on the identified town centres
16. To reduce the need to travel and to promote the use of sustainable transport.	+	MT	P	The policy seeks positive contribution to the community at a whole.

Potential Mitigation Measures: The policy supports community led development as such mitigation would be brought through any subsequent neighbourhood plans and or development orders as assessed as appropriate at the time by such a plan or proposal.

#### **Policy SD 3 Settlement Hierarchy**

	SA 1	SA 2	SA 3	SA 4	SA 5	SA 6	SA 7	SA 8	SA 9	SA 10	SA 11	SA 12	SA 13	SA 14	SA 15	SA 16
Preferred Option SD 3		0	0	+	+	?	+	0	0	+	?	+	+	+	++	+
Alternative Option SD 3A		0	-	-	-	?	+	-	?	0/-	?	-	-	+	-	j
Alternative Option SD 3B		0		-	-	-	-	-	?	0/-	?	-	-	+	0	-
Alternative Option SD 3C		0	-	0	+	-	+		-	0/-	?	+	?	+	?	~

Comment: The preferred approach sees the distribution of growth focussed on those settlements that provide the broadest range of access to day to day services and facilities across the District and as such scores positive in relation to the economic indicators. By directing the majority of growth to the largest towns the approach sees the optimisation of existing infrastructure and allows providers to plan in the most efficient ways. These locations have high levels of affordable housing need and are the most accessible through a variety of modes, with the potential to reducing the Districts reliance on the private car and offer the best growth to support public transport. The approach scores well against the environmental considerations as the focused growth pattern will help preserve the rural character of the District. All options score negatively in relation to use of PDL as each option relies on the use of greenfield land.

SA objective	Effect	Timescale ST/MT/LT		Comments
1. To promote the efficient use of		LT	Р	The approach concentrates the majority of the
land, minimise the loss of				growth into defined large growth towns and

undeveloped land, optimise the use of previously developed land (PDL), buildings and existing infrastructure and protect the most valuable agricultural land.				then smaller towns followed by to a lesser extent, 4 service villages. The majority of development will be on greenfield land, due to the limited opportunities for large scale growth on brownfield sites across the District  A further 22 smaller villages are identified which in line with policy HOU1 will be required to deliver small scale growth of approx. 400 dwellings on yet to be identified sites. Along with windfall these sites will be a mix of brownfield and greenfield.
2. To minimise waste generation and avoid the sterilisation of mineral resources.	0	LT	P	Development will increase the production of waste. Through the concentration and coordination of plan led growth with the vast majority of development plan led, waste should be kept to a minimum and mineral locations avoided.
3. To limit water consumption to the capacity of natural processes and storage systems and to maintain and enhance water quality and quantity.	0	LT	P	All new development will have an impact on water consumption. The policy will have a long term impact on water supply as it allocates for growth and facilitates demand in an area of water stress. The locational strategy has been informed by Anglian Water resource capacity and the Water Resource Management Plan and seeks to direct the majority of growth to existing urban areas where there is existing head room. Although the management plan confirms there is sufficient resource to meet anticipated growth, the plan outlines investment is required to ensure supply continues through the plan period. The specific impacts are dependent on a number of parameters, not least the effective use and management of available resources, WWT capacity, network capacity and associated investment and the requirement to upgrade wider facilities in some settlements in order to address environmental concerns. Site specific factors and the design and landscaping proposed will also be important in ensuring compatibility with this objective.
4. To continue to reduce contributions to climate change and mitigate and adapt against it and its effects.	+	LT	P	The locational strategy has been prepared with regard to a number of parameters and constraints including the SFRA incorporating climate change allowances and Anglian Water Management Plan. The majority of growth is directed at existing settlements and site selection directs preferred sites to areas of low risk from all sources of flooding. The main urban areas are the better connected in relation to public transport and as such offers the best chance of promoting sustainable transport options and climate change resilience.
5. To minimise pollution and to remediate contaminated land.	+	MT	Р	By directing growth to the main areas and supporting Infill development in the main the

				policy scores positively against this objective.
6. To protect and enhance the areas' biodiversity and geodiversity assets (protected and unprotected species and designated and non-designated sites).	?	ST	P	Compatibility with the objective will be dependent on specific sites. However, the need to deliver significant volume of housing to meet housing requirements in accordance with the spatial distribution will mean pressure on both urban brownfield sites and peripheral greenfield sites that have bio-diversity value. The approach however concentrates the majority of new development in areas where there is already existing built form and as a result less impacts are anticipated on the wider district. Fewer and larger sites provide the opportunity for substantive on site recreational provision which will assist in minimising the impacts of growth on the coastal European sites. The effects of such remain uncertain; a further GI and Recreational Avoidance and Mitigation Study (RAMs) is currently being undertaken which will assist in defining any impacts and appropriate mitigation.
7. To increase the provision of green infrastructure.	+	МТ	Р	By directing significant growth to larger sites and the fringes of larger settlements there is an increased opportunity to enhance and deliver new GI. The impact and contributions to GI provision of the other settlements will depend on the future identification of opportunities, and the scale of development.
8. To protect, manage and where possible enhance the special qualities of the areas' landscapes, townscapes and seascapes (designated and non-designated) and their settings, maintaining and strengthening local distinctiveness and sense of place.	0	МТ	P	The locational strategy has been informed by the Landscape Character Assessment 2018, and has taken into account the valued features of each landscape type.  The two larger growth towns where the preferred option directs growth to, are identified as having greater capacity to accommodate growth without detrimental impact.
9. To protect, manage and where possible enhance the historic environment and their settings including addressing heritage at risk.	0	МТ	P	The historic environment includes town centres, and wider conservation areas as well as many rural buildings such as churches. The approach directs growth mainly to the fringes of the larger settlements. Impacts on historic town centres and listed buildings are site specific but the approach is considered to reduce these in the majority of allocations. In some of the smaller settlements the identification of sites could impact on the historic environment, however such impacts would be considered in the site selection process. The effects of which are unknown at this stage as smaller scale allocations will be in a later stage of the emerging Local Plan. The majority of growth can be delivered without significant harm.
10. To maintain and improve the quality of where people live and the quality of life of the	+	LT	Р	The policy sees the main growth directed towards the most sustainable locations in terms of access to services and as such provides the

population by promoting healthy lifestyles and access to services, facilities and opportunities that promote engagement and a healthy lifestyle (including open space), including reducing deprivation and inequality.				opportunity to support and enhance service provision. At the same time it seeks to provide for small scale growth in smaller growth villages reflecting the rural nature of the District.
11. To reduce crime and the fear of crime.	?	,	ý	Such design requirements will need to be assessed through the planning application stage.
12. To ensure that everyone has the opportunity of a good quality, suitable and affordable home to meet their needs.	+	ST	Р	The policy seeks to provide new housing across the District in the most sustainable locations.  The approach includes allocation of sites in service villages of high enough numbers to enable a proportion of affordable housing to be provided on site in each location.
13. To encourage sustainable economic development and education/skills training covering a range of sectors and skill levels to improve employment opportunities for residents.	+	MT	Р	By directing all growth and addressing the identified needs the approach seeks to provide for the residential needs of the District. By locating growth in the larger towns and seeking small scale growth in the settlements with small scale services the approach is supportive of employment development and provides easy access to education – secondary in the first two tiers and primary in the majority of the smaller villages.
14. To encourage investment.	+	ST	Р	The approach directs growth and hence investment into selected settlements. As such encourages more sustained investment into the larger towns in order to provide infrastructure improvements and support local services.
15. To maintain and enhance town centres.	++	MT	Р	The approach is based on service provision. By directing growth to the larger towns the approach is seeking to support the town centres. Smaller scale growth directed at locations with services helps sustain local services.
16. To reduce the need to travel and to promote the use of sustainable transport.	+	MT	Р	The policy directs significant growth to the settlements that support public transport.  Growth in the lower order settlements is less served by public transport and combined with the rural locations will lead to more reliance on the private car. The effect however remains positive as the substantial growth will support the existing public transport routes.

Potential Mitigation Measures: The policy approach scores well against relevant criteria, as such no mitigation measures are identified.

# Policy SD 4 Development in the Countryside

	SA 1	SA 2	SA 3	SA 4	SA 5	SA 6	SA 7	SA 8	SA 9	SA 10	SA 11	SA 12	SA 13	SA 14	SA 15	SA 16
Preferred Option		0	-	?	?	?	+	0	0	+	n/a	+	+	+	n/a	-
Alternative Option SD 4A		0		-	?	-	-/0	-	-	-	n/a	+	?	+	n/a	

Comment: The preferred option sets the overarching approach to developing in the countryside, whilst recognising its intrinsic character and the economic benefits of tourism to the wider economy. As such it scores positive against many economic and social sustainable objectives, while some uncertainty remains in regard to environmental considerations. The alternative however of increased growth in more areas, often without regard to services and transport would see an increase in the amount of new building in often remote areas, result in additional commuting to jobs, services and facilities, and risks undermining the rural character of the District.

SA objective	Effect	Timescale	Permanence	Comments
		ST/MT/LT	T/P	
1. To promote the efficient use of land, minimise the loss of undeveloped land, optimise the use of previously developed land (PDL), buildings and existing infrastructure and protect the most valuable agricultural land.		ST	P	There is limited PDL within North Norfolk and as such the majority of development is likely to occur on undeveloped land.
2. To minimise waste generation and avoid the sterilisation of mineral resources.	0	LT	P	Development will increase the production of waste. Through the concentration and coordination of plan led growth, waste should be kept to a minimum. The policy provides a framework to consider which sort of development potentially would be allowed in countryside locations. Development that accords with the appropriate Minerals and Waste Development Plan is one such category.
3. To limit water consumption to the capacity of natural processes and storage systems and to maintain and enhance water quality and quantity.	-	MT- LT	P	All new development will have an impact on water consumption. The specific impacts are dependent on a number of parameters, not least WWT capacity, network capacity / investment and site specific / design.
4. To continue to reduce contributions to climate change and mitigate and adapt against it and its effects.	?	LT	P	Compatibility with this objective will depend on location and type of development. The policy specifies the type of development that would be acceptable in a countryside location in accordance with other more specific policies in the Plan. Development in the countryside could lead to more reliance on private car in relation to some types of development. Overall the effects remain uncertain.
5. To minimise pollution and to remediate contaminated land.	ş	ş	ş	The approach has the potential to increase reliance on private car and increase emissions, however it also has the potential to remediate contaminated land in rural locations. The effects against the objective remain unknown and are scheme specific.

6. To protect and enhance the areas' biodiversity and geodiversity assets (protected and unprotected species and designated and non-designated sites).	?	ST- LT	P	Compatibility with this objective is likely to be dependent on location and scheme parameters.
7. To increase the provision of green infrastructure.	+	ST	P	It is unlikely that the approach would lead to additional provision in relation to the small scale nature of affordable housing schemes, however tourist and recreation development is likely to provide additional recreational opportunities including GI.
8. To protect, manage and where possible enhance the special qualities of the areas' landscapes, townscapes and seascapes (designated and non-designated) and their settings, maintaining and strengthening local distinctiveness and sense of place.	0	ST	T/P	The approach could introduce development into the countryside and as such could impact on the wider landscape through the introduction of domestic, industrial and other forms of communication paraphernalia. The approach specifically states that development must comply with other policies in the Plan and as such the impacts are assessed as being neutral.
9. To protect, manage and where possible enhance the historic environment and their settings including addressing heritage at risk.	0	ST	P	The policy allows for the provision of new housing and other forms of development in the countryside but does not identify specific sites. The approach has the potential to impact upon the historic environment, however the approach specifically states that development must comply with other policies in the Plan and as such the impacts are assessed as being neutral
10. To maintain and improve the quality of where people live and the quality of life of the population by promoting healthy lifestyles and access to services, facilities and opportunities that promote engagement and a healthy lifestyle (including open space), including reducing deprivation and inequality.	+	ST	P	The policy is likely to bring positive benefits and improve access to affordable housing, open space and tourism, thus promotes a healthy lifestyle and helps in addressing inequality in the rural areas of the District.
11. To reduce crime and the fear of crime.	N/A	N/A	N/A	
12. To ensure that everyone has the opportunity of a good quality, suitable and affordable home to meet their needs.	+	ST	P	The policy is likely to bring positive benefits and improve access to affordable housing, addressing inequality in areas outside settlements through assisting in the delivery of affordable housing in conjunction with a specific exception site policy in this Plan.
13. To encourage sustainable economic development and education/skills training covering a range of sectors and skill levels to improve employment opportunities for residents.	+	ST	P	The policy is likely to bring positive benefits by providing a framework to allow existing businesses to expand in a location where normally development would be prohibited.

14. To encourage investment.	+	ST	Р	The approach has the effect of encouraging investment into the District.
15. To maintain and enhance town centres.	N/A	N/A	N/A	
16. To reduce the need to travel and to promote the use of sustainable transport.	-	ST	Р	The policy is supportive of more dispersed growth and as such may increase reliance on private transport.

Potential Mitigation Measures: The policy is identified as having a likely adverse effect on three indicators. No mitigation is identified at this stage as it is likely to be specific to the proposal. Proposals in the countryside should be directed towards brownfield land and also avoid groundwater source protection zones as identified in the SFRA.

#### **Policy SD 5 Developer Contributions and Viability**

	SA	SA	SA	SA	SA	SA	SA	SA	SA	SA	SA	SA	SA	SA	SA	SA
	1	2	3	4	5	6	7	8	9	10	11	12	13	14	15	16
Preferred Option	n/a	n/a	+	0	+	+	+	n/a	n/a	+	n/a	+	n/a	+	n/a	2

#### No Alternative Option

Comment: The preferred approach is to include a policy on developer contributions and one that sets out the strategic approach to delivery including the requirements around viability and other infrastructure. As such the policy scores well on relevant economic and social indicators. The approach is in line with that envisaged in the NPPF and is positively prepared. It is not considered that there is a reasonable alternative to the approach proposed, as the NPPF expects Local Plans to set out the approach and does not provide an appropriate policy criteria to consider development proposals against.

SA objective	Effect	Timescale	Permanence	Comments
		ST/MT/LT	T/P	
1. To promote the efficient use of land, minimise the loss of undeveloped land, optimise the use of previously developed land (PDL), buildings and existing infrastructure and protect the most valuable agricultural land.	N/A	NA	N/A	
2. To minimise waste generation and avoid the sterilisation of mineral resources.	N/A	N/A	N/A	
3. To limit water consumption to the capacity of natural processes and storage systems and to maintain and enhance water quality and quantity.	+	ST-LT	P	The approach sets a policy framework for all new development contributing to sustainable urban drainage and the delivery of environmental infrastructure.
4. To continue to reduce contributions to climate change and mitigate and adapt against it and its effects.	0	ST-LT	Р	New developments are likely to result in increased use of resources and greenhouse gas emissions. However, investment into appropriate site specific proposals should assist in management and mitigation of the impacts of

				development.
5. To minimise pollution and to remediate contaminated land.	+	ST- LT	Р	The policy seeks to ensure appropriate developer contributions and scores positively.
6. To protect and enhance the areas' biodiversity and geodiversity assets (protected and unprotected species and designated and non-designated sites).	+	ST-LT	Р	The policy seeks to ensure appropriate developer contributions and scores positively on this indicator.
7. To increase the provision of green infrastructure.	+	ST- LT	Р	The policy seeks to ensure appropriate developer contributions and scores positively on this indicator.
8. To protect, manage and where possible enhance the special qualities of the areas' landscapes, townscapes and seascapes (designated and non-designated) and their settings, maintaining and strengthening local distinctiveness and sense of place.	N/A	N/A	N/A	
9. To protect, manage and where possible enhance the historic environment and their settings including addressing heritage at risk.	N/A	N/A	N/A	
10. To maintain and improve the quality of where people live and the quality of life of the population by promoting healthy lifestyles and access to services, facilities and opportunities that promote engagement and a healthy lifestyle (including open space), including reducing deprivation and inequality.	+	ST-LT	N/A	Where a new development requires the provision of infrastructure the policy seeks to ensure appropriate developer contributions around the provision of on and off site infrastructure, including access, education, affordable housing, health and environmental considerations and scores positively on this indicator.
11. To reduce crime and the fear of crime.	N/A	N/A	N/A	
12. To ensure that everyone has the opportunity of a good quality, suitable and affordable home to meet their needs.	+	ST-LT	P	Affordable housing will need to be secured through a planning obligation. The policy seeks the highest viable level of affordable housing.
13. To encourage sustainable economic development and education/skills training covering a range of sectors and skill levels to improve employment opportunities for residents.	N/A	N/A	N/A	
14. To encourage investment.	+	ST-LT	Р	The policy is likely to bring investment and infrastructure provision.

15. To maintain and enhance town centres.	N/A	N/A	N/A	
16. To reduce the need to travel and to promote the use of sustainable transport.	~	ST-LT	Р	The policy is likely to bring investment and infrastructure provision which could increase car use. Investment would also be in pedestrian and travel plans for alternative methods of transport.

Potential Mitigation Measures: The policy provides the strategic approach to infrastructure delivery and viability across the District, to ensure that developments are well supported by new and improved infrastructure and to ensure that there is transparency in the process. The application requires transparency in viability appraisals by developers. Collectively the relevant indictors show that the policy is likely to have a positive effect. No mitigation identified.

#### Policy SD 6 Provision & Retention of Local Facilities and Services

	SA 1	SA 2	SA 3	SA 4	SA 5	SA 6	SA 7	SA 8	SA 9	SA 10	SA 11	SA 12	SA 13	SA 14	SA 15	SA 16
Preferred Option	n/a	?	0	0	0	n/a	n/a	n/a	n/a	+	n/a	n/a	n/a	+	+	+
Alternative Option SD 6A	n/a	?	0	0	0	n/a	n/a	?	?	?	n/a	n/a	n/a	?	?	,

Comment: The preferred approach is to include a policy that supports the provision and retention of local services and facilities and sets out the criteria where the policy will apply. The policy seeks to protect valued community facilities in out of town centre locations and the rural parts of the District; this should have a positive effect on access to services by ensuring that facilities are not diminished. Community facilities can help wider community cohesion with benefits to well-being and in some cases can deliver skills and education as well as improved health provision. The approach is in line with that envisaged in the NPPF, is positively prepared, and scores well against the relevant indicators.

The alternative would not enable the Council to make informed decisions regarding the loss of a community facility in addition to national policy as there would be no ability to apply any local criteria or guidance for such decisions. The NPPF as a whole scores well on the environmental criteria and in particular biodiversity, the approach would be more uncertain around delivery and would be more vulnerable to national policy changes. Not introducing a specific policy would be a missed opportunity to have a locally informed policy that reflects the principles of the NPPF and local circumstances. Wider environmental considerations although not included in the preferred approach are included in the wider plan.

SA objective	Effect	Timescale ST/MT/LT	Permanence T/P	Comments
1. To promote the efficient use of land, minimise the loss of undeveloped land, optimise the use of previously developed land (PDL), buildings and existing infrastructure and protect the most valuable agricultural land.	N/A	N/A	N/A	
2. To minimise waste generation and avoid the sterilisation of mineral resources.	?	MT	Р	The impact on waste generation is unclear. Any new site will produce additional waste, the exact impact and compatibility with this objective may depend on arrangements for recycling. Any sites assessment will include a review of mineral sites.
3. To limit water consumption to	0	MT	Р	The impact of potential development through

the capacity of natural processes and storage systems and to maintain and enhance water quality and quantity.				this policy on water consumption and quality are uncertain. Any development will need to have regard to specific water efficiency policies and design in this Local Plan. The policy is likely to bring forward limited new growth and the effects are considered to be neutral.
4. To continue to reduce contributions to climate change and mitigate and adapt against it and its effects.	0	МТ	P	New developments through this policy are likely to result in improved facilities in selected settlements as well as smaller settlements. This could result in less car journeys and greater retention of spending in local communities. The level of impact is envisaged to be small but will depend on the location and scale of development.
5. To minimise pollution and to remediate contaminated land.	0	MT	Р	New developments through this policy are likely to result in reduction of need to travel long distances and reduce greenhouse gas emissions. The level of impact is envisaged to be small but will depend on the location and scale of development.
6. To protect and enhance the areas' biodiversity and geodiversity assets (protected and unprotected species and designated and non-designated sites).	N/A	N/A	N/A	
7. To increase the provision of green infrastructure.	N/A	N/A	N/A	
8. To protect, manage and where possible enhance the special qualities of the areas' landscapes, townscapes and seascapes (designated and non-designated) and their settings, maintaining and strengthening local distinctiveness and sense of place.	N/A	N/A	N/A	
9. To protect, manage and where possible enhance the historic environment and their settings including addressing heritage at risk.	N/A	N/A	N/A	
10. To maintain and improve the quality of where people live and the quality of life of the population by promoting healthy lifestyles and access to services, facilities and opportunities that promote engagement and a healthy lifestyle (including open space), including reducing deprivation and inequality.	+	ST	Р	The policy seeks to give local communities greater access to facilities.

11. To reduce crime and the fear of crime.	N/A	N/A	N/A	
12. To ensure that everyone has the opportunity of a good quality, suitable and affordable home to meet their needs.	N/A	N/A	N/A	
13. To encourage sustainable economic development and education/skills training covering a range of sectors and skill levels to improve employment opportunities for residents.	N/A	N/A	N/A	
14. To encourage investment.	+	ST	Р	The policy provides the framework for local investment.
15. To maintain and enhance town centres.	+	MT	Р	The policy provides the framework that supports the retention of important local services in selected settlements.
16. To reduce the need to travel and to promote the use of sustainable transport.	+	MT	Р	The policy seeks positive contribution to the community as a whole and could contribute to the reduction in the need to travel.

Potential Mitigation Measures: None Identified - The policy supports the retention of local facilities and scores well against the relevant indicators.

#### **Policy SD 7 Renewable Energy**

	SA	SA	SA	SA	SA	SA	SA	SA	SA	SA						
	1	2	3	4	5	6	7	8	9	10	11	12	13	14	15	16
Preferred Option	-	+	+	++	+	+	n/a	1	?	n/a	n/a	n/a	n/a	+	n/a	n/a
Alternative Option SD 7A		+	+	-	-	-	n/a		-	n/a	n/a	n/a	n/a	-/?	n/a	n/a

Comment: The preferred approach seeks to limit the impacts of a positive strategy on the landscape. The alternative approach although seeking greater input from local communities in line with the NPPF could lead to greater distribution/concentration of proposals, has a greater potential to impact on environmental considerations and could, given the low take up of neighbourhood plans in the District and the unwillingness of those communities that have to address this issue also result in greater uncertainty around delivery.

SA objective	Effect	Timescale	Permanence	Comments
		ST/MT/LT	T/P	
1. To promote the efficient use of	-	ST	P/T	The policy seeks to positively promote
land, minimise the loss of				agricultural land and biodiversity considerations.
undeveloped land, optimise the				However, renewable energy schemes often
use of previously developed land				require the use of undeveloped land.
(PDL), buildings and existing				
infrastructure and protect the				
most valuable agricultural land.				

2. To minimise waste generation and avoid the sterilisation of mineral resources.	+	ST	P	Proposals will be supported in the context of sustainable development. Increased provision of energy from renewable resources will assist in a reduction in energy waste, greenhouse gases and the use of finite mineral resources. Effects would be created in the short term.
3. To limit water consumption to the capacity of natural processes and storage systems and to maintain and enhance water quality and quantity.	+	MT- LT	P	Proposals for the production of renewable energy would assist in a reduction in water cooling and use of water resources at existing fossil fuel energy plants. The effects of this would be national.
4. To continue to reduce contributions to climate change and mitigate and adapt against it and its effects.	++	ST-LT	Р	The policy supports the switch to renewable energy and indirectly the reduction in fossil fuel and greenhouse gas production.
5. To minimise pollution and to remediate contaminated land.	+	ST	Р	The policy approach seeks a positive framework to support renewable energy. As such it indirectly contributes to the reduction of pollution from energy producing plants. The effects contribute to a national reduction in pollution.
6. To protect and enhance the areas' biodiversity and geodiversity assets (protected and unprotected species and designated and non-designated sites).	+	ST	Р	Compatibility with the objective will depend on specific proposals and sites however, the policy sets the framework where proposed structures will be permitted where individually, or cumulatively consideration is given to townscapes and landscapes.
7. To increase the provision of green infrastructure.	N/A	N/A	N/A	
8. To protect, manage and where possible enhance the special qualities of the areas' landscapes, townscapes and seascapes (designated and non-designated) and their settings, maintaining and strengthening local distinctiveness and sense of place.	-	ST	Т	The policy seeks to include landscape considerations and manage impacts on the landscape into the decision making process, in relation to significant harm and specifically to direct wind turbine development away from the most sensitive landscapes depending on type & scale. Development will however, potentially have a detrimental effect; the extent however, will depend on the type of renewable energy. The effect is considered to be temporary as proposals have a limited shelf life.
9. To protect, manage and where possible enhance the historic environment and their settings including addressing heritage at risk.	?	?	Т	The historic environment comprises both built heritage assets and also the environment. The policy seeks to include townscape and visual impact considerations into the decision making process, in relation to significant harm.  Development is however site specific, and in the main requires a rural location. The extent and location however, will depend on the type of renewable energy. The effect is considered to be temporary as proposals have a limited shelf life.
10. To maintain and improve the quality of where people live and	N/A	N/A	N/A	

the quality of life of the population by promoting healthy lifestyles and access to services, facilities and opportunities that promote engagement and a healthy lifestyle (including open space), including reducing deprivation and inequality.				
11. To reduce crime and the fear of crime.	N/A	N/A	N/A	
12. To ensure that everyone has the opportunity of a good quality, suitable and affordable home to meet their needs.	N/A	N/A	N/A	
13. To encourage sustainable economic development and education/skills training covering a range of sectors and skill levels to improve employment opportunities for residents.	N/A	N/A	N/A	
14. To encourage investment.	+	ST	Р	The policy encourages investment of renewable energy into the District.
15. To maintain and enhance town centres.	N/A	N/A	N/A	
16. To reduce the need to travel and to promote the use of sustainable transport.	N/A	N/A	N/A	

Potential Mitigation Measures: The policy is identified as having a likely adverse effect on two indicators, both of which effect the use of land and landscape considerations. In terms of mitigation, proposals should seek to remove infrastructure after the end of their working life and restore the land to its previous condition prior to the implementation of any permission once the equipment is no longer required or has reached the end of its serviceable life.

#### **Policy SD 8 Full Fibre to Premises**

	SA	SA	SA	SA	SA	SA	SA	SA	SA	SA						
	1	2	3	4	5	6	7	8	9	10	11	12	13	14	15	16
Preferred Option	n/a	0	0	+	+	+	+	++	0	+						

No Alternative Option

Comment: The preferred option would bring social benefits in terms of increasing people's digital connectivity, enabling them to access facilities and services online more easily. It could help reduce the need to travel and resultant carbon emissions through people being able to work at home and making more sustainable commuting choices. It could provide benefits for the economy as high quality digital connectivity is a key factor for successful businesses. Government guidance and National Policy states that the delivery of FTTP should be a priority. By not requiring a specific level of provision, would mean a missed opportunity to have a local policy that fully reflects the NPPF and Government strategy, resulting in piecemeal provision. It is not considered that there is a reasonable alternative to the approach proposed. The preferred approach builds on the NPPF and provides clarity as to the expectations from development.

SA objective	Effect	Timescale	Permanence	Comments
		ST/MT/LT	T/P	
1. To promote the efficient use of land, minimise the loss of undeveloped land, optimise the use of previously developed land (PDL), buildings and existing infrastructure and protect the most valuable agricultural land.	N/A	N/A	N/A	
To minimise waste generation and avoid the sterilisation of mineral resources.	N/A	N/A	N/A	
3. To limit water consumption to the capacity of natural processes and storage systems and to maintain and enhance water quality and quantity.	N/A	N/A	N/A	
4. To continue to reduce contributions to climate change and mitigate and adapt against it and its effects.	N/A	N/A	N/A	
5. To minimise pollution and to remediate contaminated land.	N/A	N/A	N/A	
6. To protect and enhance the areas' biodiversity and geodiversity assets (protected and unprotected species and designated and non-designated sites).	N/A	N/A	N/A	
7. To increase the provision of green infrastructure.	N/A	N/A	N/A	
8. To protect, manage and where possible enhance the special qualities of the areas' landscapes, townscapes and seascapes (designated and non-designated) and their settings, maintaining and strengthening local distinctiveness and sense of place.	0	N/A	N/A	No effect.
9. To protect, manage and where possible enhance the historic environment and their settings including addressing heritage at risk.	0	N/A	N/A	No effect.
10. To maintain and improve the quality of where people live and the quality of life of the population by promoting healthy lifestyles and access to services,	+	ST	P	The policy seeks to enable new development to provide for improved communications as standard.

facilities and opportunities that promote engagement and a healthy lifestyle (including open space), including reducing deprivation and inequality.				
11. To reduce crime and the fear of crime.	+	ST	Р	Provision of reliable and full fibre communications could go some way to reducing the fear of crime and enabling bespoke measures to be installed for the vulnerable.
12. To ensure that everyone has the opportunity of a good quality, suitable and affordable home to meet their needs.	+	ST	Р	The policy scores well against this objective enabling the whole community to benefit equally.
13. To encourage sustainable economic development and education/skills training covering a range of sectors and skill levels to improve employment opportunities for residents.	+	ST	P	The provision of full fibre in employment generating development contributes to the establishment of a good and reliable communications network to support employment and education and scores positively against this objective.
14. To encourage investment.	++	ST	Р	The rollout of such technology provides investment and also drives further investment by ensuring the wide spread provision of the necessary infrastructure.
15. To maintain and enhance town centres.	0	N/A	N/A	Likely neutral effect. Full fibre to premises will enable better communication.
16. To reduce the need to travel and to promote the use of sustainable transport.	+	ST	Р	The installation of full fibre can enable more opportunities to work from home and help to reduce peak transport.

Potential Mitigation Measures: The policy scores well against the relevant indicators. Sympathetic design of new supporting facilities could help mitigate any negative impacts that could occur on the street scene and public realm through necessary infrastructure.

#### **Policy SD 9 Telecommunication Infrastructure**

	SA 1	SA 2	SA 3	SA 4	SA 5	SA 6	SA 7	SA 8	SA 9	SA 10	SA 11	SA 12	SA 13	SA 14	SA 15	SA 16
Preferred Option	?	n/a	n/a	n/a	n/a	+	n/a	+	+	+	n/a	n/a	+	+	+	+
Alternative Option SD 9A	?	n/a	n/a	n/a	n/a	~	n/a	~	~	+	n/a	n/a	+	~	-	+

Comment: Both approaches would see the consideration of people's digital connectivity however the preferred approach would see wider environmental considerations in areas of sensitivity and more certain effects. The alternative by not considering sharing, siting and appearance still provides an overarching approach but does not allow decisions to be informed by local considerations and priorities. As such could result in uncertain effects against the objectives and could lead to inconsistent decision making.

SA objective	Effect	Timescale	Permanence	Comments
		ST/MT/LT	T/P	
1. To promote the efficient use of	?	?	?	Technical considerations and requirements of
land, minimise the loss of				some infrastructure will dictate that a

undeveloped land, optimise the use of previously developed land (PDL), buildings and existing infrastructure and protect the most valuable agricultural land.				countryside location is required. However the policy requirements seek to minimise new infrastructure and share existing platforms.
To minimise waste generation and avoid the sterilisation of mineral resources.	N/A	N/A	N/A	
3. To limit water consumption to the capacity of natural processes and storage systems and to maintain and enhance water quality and quantity.	N/A	N/A	N/A	
4. To continue to reduce contributions to climate change and mitigate and adapt against it and its effects.	N/A	N/A	N/A	
5. To minimise pollution and to remediate contaminated land.	N/A	N/A	N/A	
6. To protect and enhance the areas' biodiversity and geodiversity assets (protected and unprotected species and designated and non-designated sites).	+	ST-LT	P	The policy specifically sets criteria around the avoidance of any unacceptable impact on the North Norfolk landscape and that it is demonstrated the least environmentally intrusive option is selected.
7. To increase the provision of green infrastructure.	N/A	N/A	N/A	
8. To protect, manage and where possible enhance the special qualities of the areas' landscapes, townscapes and seascapes (designated and non-designated) and their settings, maintaining and strengthening local distinctiveness and sense of place.	+	ST-LT	Р	The policy includes criteria around unduly detrimental impacts on landscape and townscape. New technology is emerging that may require smaller and more frequent transmitters so although the policy provides compatibility with the SA objectives it remains uncertain what those impacts may be. The policy sets a positive framework around the siting and appearance in the AONB, The Broads, and the historic environment.
9. To protect, manage and where possible enhance the historic environment and their settings including addressing heritage at risk.	+	ST-LT	P	The policy includes criteria around unduly detrimental impacts on landscape and townscape. New technology is emerging that may require smaller and more frequent transmitters so although the policy provides compatibility with the SA objectives it remains uncertain what those impacts may be. The policy sets a positive framework around the siting and appearance in the AONB, The Broads, and the historic environment.
10. To maintain and improve the quality of where people live and the quality of life of the population by promoting healthy lifestyles and access to services,	+	MT- LT	P	The policy seeks to ensure that all residential and employment developments consider mobile telecommunication requirements and as such is positive towards this objective.

facilities and opportunities that promote engagement and a healthy lifestyle (including open space), including reducing deprivation and inequality.				
11. To reduce crime and the fear of crime.	N/A	N/A	N/A	
12. To ensure that everyone has the opportunity of a good quality, suitable and affordable home to meet their needs.	N/A	N/A	N/A	
13. To encourage sustainable economic development and education/skills training covering a range of sectors and skill levels to improve employment opportunities for residents.	+	МТ	Р	A good telecommunication network is essential to the development of the local economy and the policy is compatible with this objective.
14. To encourage investment.	+	ST- LT	Р	The policy provides the framework for investment.
15. To maintain and enhance town centres.	+	МТ	Р	The approach sets framework around consideration of wall mounted installations in relation to the character of a building. Many of the town centres in the District are also in conservation areas and as such this local distinction has the potential to enhance and scores positively against the objective.
16. To reduce the need to travel and to promote the use of sustainable transport.	+	MT-LT	Р	The policy allows for improvements in the network as such improved communication can enable more opportunities to work from home and help to reduce peak transport on the road network as well as allowing public transport in rural areas, investment in better communications, thus promoting sustainable transport.

Potential Mitigation Measures: No negative effects have been identified, nevertheless the potential for some impacts on townscape, given the large numbers and extent of the conservation areas across North Norfolk, has been flagged. Any mitigation would be site specific to do with specific adverse impacts at the time of installation.

#### Policy SD 10 Flood Risk & Surface Water Drainage

	SA 1	SA 2	SA 3	SA 4	SA 5	SA 6	SA 7	SA 8	SA 9	SA 10	SA 11	SA 12	SA 13	SA 14	SA 15	SA 16
Preferred Option	n/a	n/a	++	++	n/a	+	+	n/a	n/a	+	n/a	+	n/a	n/a	n/a	n/a
Alternative Option SD 10A	n/a	n/a	+	+	n/a	n/a	n/a	n/a	n/a	+	n/a	+	n/a	n/a	n/a	n/a

Comment: Both the preferred approach and reliance on national policy score positive against relevant policy specific objectives, as they seek to direct development away from areas at risk from flooding. The preferred approach however introduces a more local dimension with specific considerations in relation to lead Local Flood Authority, Sustainable Urban Drainage solutions and considerations around the incorporation of green infrastructure. Reliance on the NPPF would maintain the status quo, with a neutral

impact it will result in a missed opportunity for realising SA objectives to the fullest.

SA objective	Effect	Timescale	Permanence	Comments
		ST/MT/LT	T/P	
1. To promote the efficient use of land, minimise the loss of undeveloped land, optimise the use of previously developed land (PDL), buildings and existing infrastructure and protect the most valuable agricultural land.	N/A	N/A	N/A	
To minimise waste generation and avoid the sterilisation of mineral resources.	N/A	N/A	N/A	
3. To limit water consumption to the capacity of natural processes and storage systems and to maintain and enhance water quality and quantity.	++	MT- LT	P	The policy requires developers to address potential impact on infiltration of groundwater source protection zones and or Critical Drainage Catchments, mitigate any flood risk through design and the implementation of sustainable drainage systems. Through the promotion of multifunctional benefits of land use and materials a positive framework is presented around the management of the quality of water, infiltration rates and volume of water run-off.
4. To continue to reduce contributions to climate change and mitigate and adapt against it and its effects.	++	MT-LT	P	The policy requires all new development to have regard to flood risk and predicted flood risk extent incorporating allowances for climate change as detailed in the Strategic Flood Risk Assessment. Through their promotion of SuDS and the incorporation of multifunctional space / materials the framework is positive in encouraging solutions to peak run-off, water quality and surface water run-off and so helps adapt to climate change.
5. To minimise pollution and to remediate contaminated land.	N/A	N/A	N/A	
6. To protect and enhance the areas' biodiversity and geodiversity assets (protected and unprotected species and designated and non-designated sites).	++	MT-LT	P	The policy seeks to incorporate drainage considerations into an integral part of the green infrastructure framework of a site and requires developers to address potential impact on infiltration of groundwater source protection zones and or Critical Drainage Catchments and encourages the multifunctional use of space through use and material.
7. To increase the provision of green infrastructure.	+	MT-LT	Р	The policy seeks to incorporate drainage considerations into an integral part of the green infrastructure framework of a site.
8. To protect, manage and where possible enhance the special	N/A	N/A	N/A	

qualities of the areas' landscapes, townscapes and seascapes (designated and non-designated) and their settings, maintaining and strengthening local distinctiveness and sense of place.  9. To protect, manage and where	N/A	N/A	N/A	
possible enhance the historic environment and their settings including addressing heritage at risk.				
10. To maintain and improve the quality of where people live and the quality of life of the population by promoting healthy lifestyles and access to services, facilities and opportunities that promote engagement and a healthy lifestyle (including open space), including reducing deprivation and inequality.	+	ST	P	The policy directs development away from areas of flood risk and requires appropriate mitigation where necessary. As such it scores positively against this indicator.
11. To reduce crime and the fear of crime.	N/A	N/A	N/A	
12. To ensure that everyone has the opportunity of a good quality, suitable and affordable home to meet their needs.	+	ST	P	The policy scores positive against this objective by seeking to minimise the effects of flood risk on development and not increase flood risk in other areas.
13. To encourage sustainable economic development and education/skills training covering a range of sectors and skill levels to improve employment opportunities for residents.	N/A	N/A	N/A	
14. To encourage investment	N/A	N/A	N/A	
15. To maintain and enhance town centres	N/A	N/A	N/A	
16. To reduce the need to travel and to promote the use of sustainable transport.	N/A	N/A	N/A	

Potential Mitigation Measures: The policy provides the strategic approach to infrastructure delivery with regard to flood risk and ensures appropriate management of surface water and to reduce flood risk across the District. Collectively the relevant indicators show that the policy is likely to have a positive effect - no mitigation identified.

# **Policy SD 11 Coastal Erosion**

	SA	SA	SA	SA	SA	SA	SA	SA	SA	SA	SA	SA	SA	SA	SA	SA
	1	2	3	4	5	6	7	8	9	10	11	12	13	14	15	16
Preferred Option	+	n/a	n/a	+	+	n/a	n/a	0	n/a	+	n/a	n/a	n/a	n/a	n/a	n/a
Alternative Option SD 11A	+	n/a	n/a	0	0	n/a	n/a	?	n/a	0	n/a	n/a	n/a	n/a	n/a	n/a

Comment: The preferred approach is positively prepared, and scores well against the relevant indicators. A number of effects are positive, while a significant number of indicators are not applicable in this instance. This approach seeks to reduce the risk from coastal change by managing the types of development which will be supported in potential risk areas whilst taking into consideration the local circumstances. The alternative option, due to being negatively prepared and more restricted in terms of the geographical area of application than the preferred option, would not achieve as many positive effects as the preferred option.

SA objective	Effect	Timescale	Permanence	Comments
		ST/MT/LT	T/P	
1. To promote the efficient use of land, minimise the loss of undeveloped land, optimise the use of previously developed land (PDL), buildings and existing infrastructure and protect the most valuable agricultural land.	+	ST	P	The policy seeks the appropriate use of land in and adjacent to the Coastal Change Management Area and as such scores positively against the first part of this objective.
2. To minimise waste generation and avoid the sterilisation of mineral resources.	N/A	N/A	N/A	
3. To limit water consumption to the capacity of natural processes and storage systems and to maintain and enhance water quality and quantity.	N/A	N/A	N/A	
4. To continue to reduce contributions to climate change and mitigate and adapt against it and its effects.	+	ST	Р	The policy seeks to reduce the risk from coastal change by managing the types of development which will be supported in potential risk areas and scores positively in relation to this indicator.
5. To minimise pollution and to remediate contaminated land.	+	MT-LT	Т	By restricting inappropriate development, longer term risk of pollution caused by demolition and coastal erosion should be restricted.
6. To protect and enhance the areas' biodiversity and geodiversity assets (protected and unprotected species and designated and non-designated sites).	N/A	N/A	N/A	
7. To increase the provision of green infrastructure.	N/A	N/A	N/A	
8. To protect, manage and where possible enhance the special	0	MT-LT	Р	The policy seeks to manage and protect the seascapes in a positive way, albeit through the

qualities of the areas' landscapes, townscapes and seascapes (designated and non-designated) and their settings, maintaining and strengthening local distinctiveness and sense of place.	N/A	N/A	N/A	management of appropriate development in and adjacent to the Coastal Change Management Area. The effects of the policy are considered to be indirect, hence why the indicator is considered neutral.
9. To protect, manage and where possible enhance the historic environment and their settings including addressing heritage at risk.	N/A	N/A	N/A	
10. To maintain and improve the quality of where people live and the quality of life of the population by promoting healthy lifestyles and access to services, facilities and opportunities that promote engagement and a healthy lifestyle (including open space), including reducing deprivation and inequality.	†	ST	P	By restricting development in inappropriate locations the policy seeks to ensure residential development is located in safe and permanent locations. The policy scores positive against this objective.
11. To reduce crime and the fear of crime.	N/A	N/A	N/A	
12. To ensure that everyone has the opportunity of a good quality, suitable and affordable home to meet their needs.	N/A	N/A	N/A	
13. To encourage sustainable economic development and education/skills training covering a range of sectors and skill levels to improve employment opportunities for residents.	N/A	N/A	N/A	
14. To encourage investment.	N/A	N/A	N/A	
15. To maintain and enhance town centres.	N/A	N/A	N/A	
16. To reduce the need to travel and to promote the use of sustainable transport.	N/A	N/A	N/A	

Potential Mitigation Measures: A number of effects are uncertain and potentially not measurable, while a significant number of indicators are not applicable in this instance. The policy seeks to reduce the risk from coastal change by managing the types of development which will be supported in potential risk areas. No mitigation measures have been identified.

# **Policy SD 12 Coastal Adaptation**

	SA	SA	SA	SA	SA	SA	SA	SA	SA	SA	SA	SA	SA	SA	SA	SA
	1	2	3	4	5	6	7	8	9	10	11	12	13	14	15	16
Preferred Option	+	+	n/a	++	+	n/a	n/a	+	n/a	+	n/a	+	n/a	+	n/a	n/a
Alternative Option SD 12A	0	?	n/a	+	?	n/a	n/a	?	n/a	~	n/a	?	n/a	-	n/a	n/a

Comment: The preferred approach is positively prepared, and brings increased positive effects in relation to the relevant social, environmental and economic objectives when compared against the alternative option. It will enable coastal adaptation and roll-back of affected communities so that relocation is permitted not only on sites well-related to the settlement from which the property is moving, but will also allow for replacement development adjacent to selected settlements to enable for a wider site search with an increased likelihood of finding sites to relocate affected development to. The alternative option does not enable properties at risk to address the issue of loss through coastal erosion; as such does not provide support to coastal communities.

SA objective	Effect	Timescale	Permanence	Comments
		ST/MT/LT	T/P	
1. To promote the efficient use of land, minimise the loss of undeveloped land, optimise the use of previously developed land (PDL), buildings and existing infrastructure and protect the most valuable agricultural land.	+	ST-MT	Р	The policy seeks replacement of dwellings that are at risk from coastal erosion within a 20-year period. Dwellings should be located outside the Coastal Change Management Area. As such the policy scores positively in relation to promoting efficient use of land.
2. To minimise waste generation and avoid the sterilisation of mineral resources.	+	MT-LT	Р	The policy requires the site of the dwelling it replaces is either cleared, and the site rendered safe and managed for the benefit of the local environment or put to a temporary use that is beneficial to the well-being of the local community. As such the policy scores positively against the first part of the objective.
3. To limit water consumption to the capacity of natural processes and storage systems and to maintain and enhance water quality and quantity.	N/A	N/A	N/A	
4. To continue to reduce contributions to climate change and mitigate and adapt against it and its effects.	++	MT-LT	Р	The policy is partly in response to climate change and helps to mitigate its effects.
5. To minimise pollution and to remediate contaminated land.	+	MT-LT	Р	The policy requires the site of the dwelling it replaces is either cleared, and the site rendered safe and managed for the benefit of the local environment or put to a temporary use that is beneficial to the well-being of the local community. As such the policy scores positively against the first part of the objective.
6. To protect and enhance the areas' biodiversity and	N/A	N/A	N/A	

geodiversity assets (protected and unprotected species and designated and non-designated sites).				
7. To increase the provision of green infrastructure.	N/A	N/A	N/A	
8. To protect, manage and where possible enhance the special qualities of the areas' landscapes, townscapes and seascapes (designated and non-designated) and their settings, maintaining and strengthening local distinctiveness and sense of place.	+	MT-LT	Р	The policy specifically allows replacement dwellings in well related coastal communities and within or adjacent to a Selected Settlement. As such it scores positive against maintaining and strengthening local distinctiveness.
9. To protect, manage and where possible enhance the historic environment and their settings including addressing heritage at risk.	N/A	N/A	N/A	
10. To maintain and improve the quality of where people live and the quality of life of the population by promoting healthy lifestyles and access to services, facilities and opportunities that promote engagement and a healthy lifestyle (including open space), including reducing deprivation and inequality.	+	MT- LT	Р	The policy is to make provision for development and infrastructure that needs to be relocated away from Coastal Change Management Areas. In doing so it seeks to improve the quality of where people live and promotes opportunities for community integration.
11. To reduce crime and the fear of crime.	N/A	N/A	N/A	
12. To ensure that everyone has the opportunity of a good quality, suitable and affordable home to meet their needs.	+	MT- LT	Р	The policy is to make provision for development and infrastructure that needs to be relocated away from Coastal Change Management Areas. In doing so it seeks to ensure everyone has access to a suitable home.
13. To encourage sustainable economic development and education/skills training covering a range of sectors and skill levels to improve employment opportunities for residents.	N/A	N/A	N/A	
14. To encourage investment.	+	MT-LT	Р	The policy seeks investment into the relevant communities.
15. To maintain and enhance town centres.	N/A	N/A	N/A	
16. To reduce the need to travel and to promote the use of sustainable transport.	N/A	N/A	N/A	

Potential Mitigation Measures: The policy included the requirement for the site of the dwelling it replaces to either be cleared, and the site rendered safe and managed for the benefit of the local environment, or put to a temporary use that is beneficial to the well-being of the local community, as appropriate.

## Policy SD 13 Pollution & Hazard Prevention and Minimisation

	SA	SA	SA	SA	SA	SA	SA	SA	SA	SA	SA	SA	SA	SA	SA	SA
	1	2	3	4	5	6	7	8	9	10	11	12	13	14	15	16
Preferred Option	+	+	0	n/a	++	0	n/a	0	n/a	+	n/a	0	+	n/a	n/a	0
Alternative Option SD 13A	0	?	?	n/a	+	0	n/a	?	n/a	0	n/a	?	?	n/a	n/a	0

Comment: The preferred approach is positively prepared and scores well against the relevant indicators. It sets specific criteria against which development proposals can be judged in order to minimise, and where possible reduce, all emissions and other forms of pollution, including light and noise pollution, and ensure no deterioration in water quality. The alternative option whilst setting clear principles and an overarching approach to matters of pollution scores less favourably when compared to the preferred approach due to a lack of locally informed specific criteria on which to base decisions.

SA objective	Effect	Timescale	Permanence	Comments
		ST/MT/LT	T/P	
1. To promote the efficient use of land, minimise the loss of undeveloped land, optimise the use of previously developed land (PDL), buildings and existing infrastructure and protect the most valuable agricultural land.	+	ST	Р	The policy seeks the efficient use of land through consideration of pollution. This would indirectly contribute to the objective through the consideration of sustainable transport and traffic generation. The policy scores positively through requiring the remediation of contaminated land to allow its re-use.
2. To minimise waste generation and avoid the sterilisation of mineral resources.	+	ST	Р	The policy specifically requires development to minimise and where possible reduce forms of pollution.
3. To limit water consumption to the capacity of natural processes and storage systems and to maintain and enhance water quality and quantity.	0	MT	Р	The policy includes criterion around development having no detrimental effects on surface and ground water quality.
4. To continue to reduce contributions to climate change and mitigate and adapt against it and its effects.	N/A	N/A	N/A	
5. To minimise pollution and to remediate contaminated land.	++	ST- LT	Р	The policy relates to the minimisation and remediation of contaminated land.
6. To protect and enhance the areas' biodiversity and geodiversity assets (protected and unprotected species and designated and non-designated sites).	0	МТ	Р	The policy includes criterion around development having regard to natural environment and environmental quality standards, ensuring that there are no unacceptable impacts.
7. To increase the provision of	N/A	N/A	N/A	

green infrastructure.				
8. To protect, manage and where possible enhance the special qualities of the areas' landscapes, townscapes and seascapes (designated and non-designated) and their settings, maintaining and strengthening local distinctiveness and sense of place.	0	MT	P	The policy seeks to manage impacts of development.
9. To protect, manage and where possible enhance the historic environment and their settings including addressing heritage at risk.	N/A	N/A	N/A	
10. To maintain and improve the quality of where people live and the quality of life of the population by promoting healthy lifestyles and access to services, facilities and opportunities that promote engagement and a healthy lifestyle (including open space), including reducing deprivation and inequality.	+	МТ	P	Collectively the policy approach seeks to improve where people live. New development should minimise all types of pollution and where possible seek to reduce emissions and other pollution in order to protect the natural environment.
11. To reduce crime and the fear of crime.	N/A	N/A	N/A	
12. To ensure that everyone has the opportunity of a good quality, suitable and affordable home to meet their needs.	0	MT	Р	The policy is to make provision for development and the consideration of pollution, remediation of contaminated land. As such the approach supports this objective.
13. To encourage sustainable economic development and education/skills training covering a range of sectors and skill levels to improve employment opportunities for residents.	+	МТ	P	The purpose of this policy is to minimise, and where possible reduce, all emissions and other forms of pollution, including light and noise pollution, and ensure no deterioration in water quality. As such the policy supports the delivery of the first part of this SA objective.
14. To encourage investment.	N/A	N/A	N/A	
15. To maintain and enhance town centres.	N/A	N/A	N/A	
16. To reduce the need to travel and to promote the use of sustainable transport.	0	МТ	N/A	The criterion includes the consideration to reduce all emissions. This would indirectly contribute to the objective through the consideration of sustainable transport and traffic generation.

Potential Mitigation Measures: A number of effects are neutral and potentially not measurable. The policy seeks to manage pollution where, individually or cumulatively, there are no unacceptable impacts on a number of environmental criterion. The policy approach will require developers to incorporate appropriate design measures and appropriate practices.

## **Policy SD 14 Transport Impact of New Development**

	SA 1	SA 2	SA 3	SA 4	SA 5	SA 6	SA 7	SA 8	SA 9	SA 10	SA 11	SA 12	SA 13	SA 14	SA 15	SA 16
Preferred Option	n/a	n/a	n/a	+	+	n/a	~	n/a	n/a	+	n/a	+	+	+	n/a	++
Alternative Option SD 14A	n/a	n/a	n/a	0	?	n/a	?	n/a	n/a	0	n/a	?	0	0	n/a	+

Comment: The preferred option is positively prepared and scores well against the relevant indicators. It will better ensure that development proposals achieve a suitable connection to the highway that is safe for pedestrians, cyclists and occupants of vehicles when compared with the alternative option. The alternative option would be a missed opportunity to have fully informed and consistent decision making and would result in difficulty in ensuring that development proposals promote sustainable transport.

SA objective	Effect	Timescale	Permanence	Comments
		ST/MT/LT	T/P	
1. To promote the efficient use of land, minimise the loss of undeveloped land, optimise the use of previously developed land (PDL), buildings and existing infrastructure and protect the most valuable agricultural land.	N/A	N/A	N/A	
2. To minimise waste generation and avoid the sterilisation of mineral resources.	N/A	N/A	N/A	
3. To limit water consumption to the capacity of natural processes and storage systems and to maintain and enhance water quality and quantity.	N/A	N/A	N/A	
4. To continue to reduce contributions to climate change and mitigate and adapt against it and its effects.	+	MT	Р	The policy requires developers to incorporate measures that will encourage people to travel using non-car modes.
5. To minimise pollution and to remediate contaminated land.	+	MT	Р	The policy requires developers to incorporate measures that will encourage people to travel using non-car modes.
6. To protect and enhance the areas' biodiversity and geodiversity assets (protected and unprotected species and designated and non-designated sites).	N/A	N/A	N/A	
7. To increase the provision of green infrastructure.	~	MT	Р	The policy seeks provision of connecting infrastructure such as paths and cycle ways.
8. To protect, manage and where possible enhance the special qualities of the areas' landscapes, townscapes and seascapes (designated and non-designated)	N/A	N/A	N/A	

and their settings, maintaining and strengthening local distinctiveness and sense of place.				
9. To protect, manage and where possible enhance the historic environment and their settings including addressing heritage at risk.	N/A	N/A	N/A	
10. To maintain and improve the quality of where people live and the quality of life of the population by promoting healthy lifestyles and access to services, facilities and opportunities that promote engagement and a healthy lifestyle (including open space), including reducing deprivation and inequality.	+	ST	Р	The policy approach seeks to improve where people live by maximising the use of sustainable transport, safe access and through design encouraging non-car mode travel.
11. To reduce crime and the fear of crime.	N/A	N/A	N/A	
12. To ensure that everyone has the opportunity of a good quality, suitable and affordable home to meet their needs.	+	ST	Р	The purpose of the policy is to ensure that all development provides for the needs of people in relation to transport, access and the provision of connecting infrastructure.
13. To encourage sustainable economic development and education/skills training covering a range of sectors and skill levels to improve employment opportunities for residents.	+	ST	Р	The policy scores positive against the first part of this SA objective.
14. To encourage investment.	+	ST	Р	The policy approach seeks appropriate investment into reducing the need to travel and the use of sustainable transport measures.
15. To maintain and enhance town centres.	N/A	N/A	N/A	
16. To reduce the need to travel and to promote the use of sustainable transport.	++	ST	Р	The policy approach seeks appropriate investment into reducing the need to travel and the use of sustainable transport measures.

## **Policy SD 15 Parking Provision**

	SA 1	SA 2	SA 3	SA 4	SA 5	SA 6	SA 7	SA 8	SA 9	SA 10	SA 11	SA 12	SA 13	SA 14	SA 15	SA 16
Preferred Option	+	n/a	n/a	+	~	n/a	n/a	n/a	n/a	+	n/a	+	+	+	+	+
Alternative Option SD 15A	?	n/a	n/a	?	?	n/a	n/a	n/a	n/a	?	n/a	?	0	0	0	+

Comment: The preferred approach is positively prepared and scores well against the relevant indicators, it will allow the Council to ensure that the parking needs of a rural district with limited availability of public transport are met in a manner that contributes to overall design quality and supports sustainable transport options. The alternative option would result in a policy gap. It would not enable the Council to apply a policy in terms of how it responds to local circumstances in relation to parking or be able to apply a clear decision making framework. The preferred approach scores favourably when compared to the alternative option.

SA objective	Effect	Timescale	Permanence	Comments
		ST/MT/LT	T/P	
1. To promote the efficient use of land, minimise the loss of undeveloped land, optimise the use of previously developed land (PDL), buildings and existing infrastructure and protect the most valuable agricultural land.	+	ST	P	The policy seeks the integration of parking provision into the design element of a scheme and the use of appropriate standards. As such this scores positively against the efficient use of land.
To minimise waste generation and avoid the sterilisation of mineral resources.	N/A	N/A	N/A	
3. To limit water consumption to the capacity of natural processes and storage systems and to maintain and enhance water quality and quantity.	N/A	N/A	N/A	
4. To continue to reduce contributions to climate change and mitigate and adapt against it and its effects.	+	МТ	Р	The policy seeks to ensure the provision of public infrastructure in relation to electric vehicle charging points & cycling and as such is seeking resilience in the plan and will mitigate climate change through encouraging more sustainable modes of travel.
5. To minimise pollution and to remediate contaminated land.	~	MT	Р	The policy maintains the use of the motor vehicle, however, encourages the provision of charging points which will support the switch to cleaner travel.
6. To protect and enhance the areas' biodiversity and geodiversity assets (protected and unprotected species and designated and non-designated sites).	N/A	N/A	N/A	
7. To increase the provision of green infrastructure.	N/A	N/A	N/A	

8. To protect, manage and where possible enhance the special qualities of the areas' landscapes, townscapes and seascapes (designated and non-designated) and their settings, maintaining and strengthening local distinctiveness and sense of place.	N/A	N/A	N/A	
9. To protect, manage and where possible enhance the historic environment and their settings including addressing heritage at risk.	N/A	N/A	N/A	
10. To maintain and improve the quality of where people live and the quality of life of the population by promoting healthy lifestyles and access to services, facilities and opportunities that promote engagement and a healthy lifestyle (including open space), including reducing deprivation and inequality.	+	ST	P	The policy approach would see parking provision considerations incorporated into design and public infrastructure.
11. To reduce crime and the fear of crime.	N/A	N/A	N/A	
12. To ensure that everyone has the opportunity of a good quality, suitable and affordable home to meet their needs.	+	ST	Р	The policy approach would see parking provision considerations incorporated into design and contribute to the provision of good quality homes suitable to the occupier's need.
13. To encourage sustainable economic development and education/skills training covering a range of sectors and skill levels to improve employment opportunities for residents.	+	ST	Р	Policy seeks to maintain local parking provision that supports towns and the provision of adequate parking with new proposals and as such is a positive approach in line with the first part of this objective.
14. To encourage investment.	+	MT	Р	The approach seeks investment into appropriate sustainable transport and parking provision.
15. To maintain and enhance town centres.	+	ST	Р	Through the maintenance of parking provision that supports spaces to town centres.
16. To reduce the need to travel and to promote the use of sustainable transport.	+	ST	Р	The policy seeks to ensure the provision of public infrastructure in relation to electric vehicle charging points & cycling.
Potential Mitigation Measures: The	nolicy appro	ach scores well	against relevant	criteria, as such no mitigation measures are

## **Policy SD 16 Electric Vehicle Charging**

	SA	SA	SA	SA	SA	SA	SA	SA	SA	SA	SA	SA	SA	SA	SA	SA
	1	2	3	4	5	6	7	8	9	10	11	12	13	14	15	16
Preferred Option	n/a	n/a	n/a	+	+	n/a	n/a	n/a	n/a	+	n/a	n/a	+	+	n/a	+
Alternative Option SD 16A	n/a	n/a	n/a	~	?	n/a	n/a	n/a	n/a	0	n/a	n/a	0	0	n/a	+

Comment: The preferred approach is positively prepared and will provide an important delivery mechanism to support the Government's strategy of cars and vans being effectively zero emission by 2040. This will assist in mitigating the impacts of climate change through reducing transport associated carbon emissions. The alternative option, although appearing positive, would, by not requiring a specific level of provision represent a missed opportunity to have a local policy that fully reflects the NPPF and Government strategy. It would result in piecemeal provision and would have a negative impact on the Plan's sustainable development objectives.

SA objective	Effect	Timescale	Permanence	Comments
		ST/MT/LT	T/P	
1. To promote the efficient use of land, minimise the loss of undeveloped land, optimise the use of previously developed land (PDL), buildings and existing infrastructure and protect the most valuable agricultural land.	N/A	N/A	N/A	
2. To minimise waste generation and avoid the sterilisation of mineral resources.	N/A	N/A	N/A	
3. To limit water consumption to the capacity of natural processes and storage systems and to maintain and enhance water quality and quantity.	N/A	N/A	N/A	
4. To continue to reduce contributions to climate change and mitigate and adapt against it and its effects.	+	MT	P	The policy seeks to ensure the provision of public and private infrastructure in relation to electric vehicle charging. Recharging at home maximises the environmental and economic benefits of plug in vehicles. As such the policy is seeking resilience in the plan and will mitigate climate change through encouraging more sustainable modes of travel.
5. To minimise pollution and to remediate contaminated land.	+	MT	Р	The approach provides for the move to cleaner modes of transport in line with the Government's ambition to move towards Zero emissions.
6. To protect and enhance the areas' biodiversity and geodiversity assets (protected and unprotected species and designated and non-designated	N/A	N/A	N/A	

sites).				
7. To increase the provision of green infrastructure.	N/A	N/A	N/A	
8. To protect, manage and where possible enhance the special qualities of the areas' landscapes, townscapes and seascapes (designated and non-designated) and their settings, maintaining and strengthening local distinctiveness and sense of place.	N/A	N/A	N/A	
9. To protect, manage and where possible enhance the historic environment and their settings including addressing heritage at risk.	N/A	N/A	N/A	
10. To maintain and improve the quality of where people live and the quality of life of the population by promoting healthy lifestyles and access to services, facilities and opportunities that promote engagement and a healthy lifestyle (including open space), including reducing deprivation and inequality.	+	MT	P	The approach seeks positive measures to increase the provision of infrastructure that supports sustainable modes of transport and hence improve the quality of lives.
11. To reduce crime and the fear of crime.	N/A	N/A	N/A	
12. To ensure that everyone has the opportunity of a good quality, suitable and affordable home to meet their needs.	N/A	N/A	N/A	
13. To encourage sustainable economic development and education/skills training covering a range of sectors and skill levels to improve employment opportunities for residents.	+	MT	P	The approach seeks positive measures to increase the provision of supporting infrastructure in employment generating proposals.
14. To encourage investment.	+	MT	Р	The approach seeks investment into appropriate sustainable transport infrastructure.
15. To maintain and enhance town centres	N/A	N/A	N/A	
16. To reduce the need to travel and to promote the use of	+	MT	Р	Through the requirement for the provision of supporting charging infrastructure the policy

## **Policy SD 17 Safeguarding Land for Sustainable Transport**

	SA	SA	SA	SA	SA	SA	SA	SA	SA	SA	SA	SA	SA	SA	SA	SA
	1	2	3	4	5	6	7	8	9	10	11	12	13	14	15	16
Preferred Option	?	n/a	n/a	?	n/a	~	-	n/a	n/a	+	n/a	0	+	+	+	+
Alternative Option SD 17A	?	n/a	n/a	?	n/a	?	-	n/a	n/a	?	n/a	?	0	0	?	~

Comment: The preferred approach scores well against the economic and social indicators by recognising the importance of safeguarding land for sustainable transport uses and identifying specific locations that the requirements should be applied to. This compares favourably to the alternative option of relying on the NPPF which, although clear on the need to promote sustainable transport uses, provides no specific locally informed criteria on which to ensure appropriate land is safeguarded for this purpose.

SA objective	Effect	Timescale	Permanence	Comments
		ST/MT/LT	T/P	
1. To promote the efficient use of land, minimise the loss of undeveloped land, optimise the use of previously developed land (PDL), buildings and existing infrastructure and protect the most valuable agricultural land.	?	ST	P	The approach ensures the appropriate use of previously developed land, buildings and existing infrastructure and as such accords with part of this objective. The effects will be dependent on relevant investment and remain uncertain.
2. To minimise waste generation and avoid the sterilisation of mineral resources.	N/A	N/A	N/A	
3. To limit water consumption to the capacity of natural processes and storage systems and to maintain and enhance water quality and quantity.	N/A	N/A	N/A	
4. To continue to reduce contributions to climate change and mitigate and adapt against it and its effects.	?	LT	Р	The effects will be dependent on relevant investment and remain uncertain.
5. To minimise pollution and to remediate contaminated land.	N/A	N/A	N/A	
6. To protect and enhance the areas' biodiversity and geodiversity assets (protected and unprotected species and designated and non-designated sites).	~	LT	P	Some track beds are currently open space and as such enhance biodiversity. Development in the future may result in detrimental effects in this area.
7. To increase the provision of green infrastructure.	-	LT	Р	The approach could reduce opportunities for green infrastructure enhancement should the existing track beds be developed in the future.
8. To protect, manage and where possible enhance the special qualities of the areas' landscapes, townscapes and seascapes	N/A	N/A	N/A	

(designated and non-designated) and their settings, maintaining and strengthening local distinctiveness and sense of place.				
9. To protect, manage and where possible enhance the historic environment and their settings including addressing heritage at risk.	N/A	N/A	N/A	
10. To maintain and improve the quality of where people live and the quality of life of the population by promoting healthy lifestyles and access to services, facilities and opportunities that promote engagement and a healthy lifestyle (including open space), including reducing deprivation and inequality.	+	LT	P	The expansion of the rail network promotes access to services, re-use of railways and encourages more forms of sustainable transport.
11. To reduce crime and the fear of crime.	N/A	N/A	N/A	
12. To ensure that everyone has the opportunity of a good quality, suitable and affordable home to meet their needs.	0	LT	P	The expansion of the rail network promotes access to homes.
13. To encourage sustainable economic development and education/skills training covering a range of sectors and skill levels to improve employment opportunities for residents.	+	LT	P	The policy approach is to encourage sustainable economic development.
14. To encourage investment.	+	LT	Р	The approach seeks investment into appropriate sustainable transport infrastructure.
15. To maintain and enhance town centres.	+	LT	Р	Policy is helping to connect places through sustainable modes of transport.
16. To reduce the need to travel and to promote the use of sustainable transport.	+	LT	Р	Ensuring re-use of railways as forms of sustainable transport.

Potential Mitigation Measures: The approach is identified as having a likely adverse effect on one indicator. Any development on former track beds that are designated as open space should require the replacement of that open space elsewhere.

#### **Environmental Policies**

## Policy ENV 1 Norfolk Coast Area of Outstanding Natural Beauty & The Broads National Park

	SA	SA	SA	SA	SA	SA	SA	SA	SA	SA	SA	SA	SA	SA	SA	SA
	1	2	3	4	5	6	7	8	9	10	11	12	13	14	15	16
Preferred Option	-	n/a	n/a	n/a	0	+	0	+	?	0	n/a	~	n/a	n/a	0	-
Alternative Option ENV 1A	-	n/a	n/a	?	?	+	0	+	?	-	n/a	-	n/a	n/a	?	-

Comment: Reliance on the NPPF provides an overarching approach but does not allow decisions to be informed by local priorities. The preferred approach gives the Council flexibility in determining scale of development and introduces consideration of local priorities such as the objectives and principles of the AONB Management Plan. The preferred approach whilst incorporating the NPPF principles reflects the nature of the District and sets out a positive strategy.

SA objective	Effect	Timescale	Permanence	Comments
		ST/MT/LT	T/P	
1. To promote the efficient use of land, minimise the loss of undeveloped land, optimise the use of previously developed land (PDL), buildings and existing infrastructure and protect the most valuable agricultural land.	-	ST-LT	P	The policy supports appropriate small scale development in the AONB, setting clear parameters. Nevertheless it promotes a permissive approach to small scale development in rural areas and could result in the loss of agricultural land.
2. To minimise waste generation and avoid the sterilisation of mineral resources.	N/A	N/A	N/A	
3. To limit water consumption to the capacity of natural processes and storage systems and to maintain and enhance water quality and quantity.	N/A	N/A	N/A	
4. To continue to reduce contributions to climate change and mitigate and adapt against it and its effects.	N/A	N/A	N/A	
5. To minimise pollution and to remediate contaminated land.	0	ST	P	The small scale development anticipated in the policy seeks to minimise pollution. Given the expanses of the AONB more dispersed growth for housing could result in the increased use of the private car, due to the limited availability of public transport in significant parts of the rural area. However, the nature of the AONB is that it incorporates some of the urban fringes of the larger towns, as such public transport exists. Sites could include brownfield sites.
6. To protect and enhance the areas' biodiversity and geodiversity assets (protected and unprotected species and designated and non-designated	+	?	Р	Compatibility with this objective will be dependent on specific sites, however the policy approach requires that the natural character and beauty is conserved and where possible

sites).				enhanced.
7. To increase the provision of green infrastructure.	0	ST	Р	Proposals for small scale development are unlikely to contribute to increased provision / enhancement of GI.
8. To protect, manage and where possible enhance the special qualities of the areas' landscapes, townscapes and seascapes (designated and non-designated) and their settings, maintaining and strengthening local distinctiveness and sense of place.	+	ST	P	The AONB is extensive in North Norfolk. Most growth towns have already expanded into the designation. The landscape Character Assessment indicates that appropriately managed schemes can be delivered without significant harm in the landscape. While small scale development that meets identified local need in the main town fringes and other smaller settlements may strengthen local distinctiveness. The approach seeks to ensure appropriate protection is given to the conservation and enhancement of the special qualities of the AONB.
9. To protect, manage and where possible enhance the historic environment and their settings including addressing heritage at risk.	?	?	?	The historic environment comprises the natural environment as well as the built environment. As above, the Landscape Character Assessment indicates that development can occur without significant harm if properly managed. Further small scale development may, as the policy envisages, bring opportunities for remediation and improvement of damaged landscapes but is site specific.
10. To maintain and improve the quality of where people live and the quality of life of the population by promoting healthy lifestyles and access to services, facilities and opportunities that promote engagement and a healthy lifestyle (including open space), including reducing deprivation and inequality.	0	ST	P	Although the growth is likely to be on the fringes of many of the growth towns, there are numerous small villages in the AONB that the policy applies to; development could improve the quality of life due to its rural nature however, this may lead to restricted access to facilities and services. The small nature of envisaged growth (outside allocations) in these areas is unlikely to deliver improvements to service access or lead to establishment of new services as the planning obligations regulations restrict contributions to only those where it is directly related to a development.
11. To reduce crime and the fear of crime.	N/A	N/A	N/A	
12. To ensure that everyone has the opportunity of a good quality, suitable and affordable home to meet their needs.	2	ST	P	Small scale development is likely to be under the threshold for on-site affordable housing provision. However as growth is dependent on local need, the policy would allow development in the form of exception sites.
13. To encourage sustainable economic development and education/skills training covering a range of sectors and skill levels to improve employment opportunities for residents.	N/A	N/A	N/A	
14. To encourage investment.	N/A	N/A	N/A	

15. To maintain and enhance town centres.	0	MT	Р	With many towns already expanded into the AONB there is the potential for further fringe development. Its small scale growth though would have little effect in maintaining and enhancing the town centres. Development away from the main towns and in smaller villages introduces further choice in retail destinations with the nearest town not necessarily being the preferred choice.
16. To reduce the need to travel and to promote the use of sustainable transport.	-	МТ	Р	The policy applies to the fringes of towns that are in the AONB as well as the numerous small villages and rural areas. Although the towns are served by public transport, the potential for dispersed growth is likely to lead to increased reliance on private car use. The small nature of envisaged growth (outside allocations) in these areas is unlikely to deliver improvements to service access or lead to establishment of new services as the planning obligations regulations restrict contributions to only those where it is directly related to a development.

Potential Mitigation Measures: The approach is identified as having a likely adverse effect on two indicators. These however reflect the nature of the District and as such no specific measures are suggested.

### Policy ENV 2 Protection and Enhancement of Landscape & Settlement Character

	SA 1	SA 2	SA 3	SA 4	SA 5	SA 6	SA 7	SA 8	SA 9	SA 10	SA 11	SA 12	SA 13	SA 14	SA 15	SA 16
Preferred Option	++	n/a	n/a	+	n/a	+	++	++	++	+	n/a	n/a	+	n/a	+	n/a
Alternative Option ENV 2A	+	n/a	n/a	0	n/a	+	?	++	?	+	n/a	n/a	?	n/a	?	n/a

Comment: The preferred approach offers the opportunity to provide clarity over the geographical area and to provide a decision making framework reflecting the NPPF, but also adding local distinction, allowing for key sustainability issues of North Norfolk to be outlined and brought into consideration. Reliance on the NPPF and not having a locally distinctive policy would not allow decisions to be informed by local priorities. As such would result in uncertain effects in relation to some of the sustainability objectives.

SA objective	Effect	Timescale	Permanence	Comments
		ST/MT/LT	T/P	
1. To promote the efficient use of land, minimise the loss of undeveloped land, optimise the use of previously developed land (PDL), buildings and existing infrastructure and protect the most valuable agricultural land.	++	ST-LT	P	The policy seeks to protect the landscape and natural assets of the District in accordance with the findings of the Landscape Character Assessment and Landscape Sensitivity study.
2. To minimise waste generation and avoid the sterilisation of mineral resources.	N/A	N/A	N/A	

2. To limit water some water is	NI/A	N1 / A	N1 / A	
3. To limit water consumption to the capacity of natural processes and storage systems and to maintain and enhance water quality and quantity.	N/A	N/A	N/A	
4. To continue to reduce contributions to climate change and mitigate and adapt against it and its effects.	+	ST-LT	P	The policy provides protection and seeks enhancement for the District's landscape including ecological corridors, watercourses, woodlands and trees. As such has a positive effect on mitigation the effects of climate change especially in relation to Co2.
5. To minimise pollution and to remediate contaminated land.	N/A	N/A	N/A	
6. To protect and enhance the areas' biodiversity and geodiversity assets (protected and unprotected species and designated and non-designated sites).	+	ST- LT	P	Many different types of land within the District contribute to its biodiversity and geodiversity and this includes a significant contribution from undeveloped landscapes. The policy approach seeks proposals to demonstrate landscape protection, conservation and enhancements and as such is positive against this SA objective.
7. To increase the provision of green infrastructure.	++	ST- LT	P	Many different types of land within the District contribute to green infrastructure. The policy places a positive emphasis on protecting and enhancing landscape, directing development to lower sensitivity areas and where the impact on the landscape is minimised and requiring improved connectivity to surrounding GI.
8. To protect, manage and where possible enhance the special qualities of the areas' landscapes, townscapes and seascapes (designated and non-designated) and their settings, maintaining and strengthening local distinctiveness and sense of place.	++	ST- LT	P	The approach has direct benefits in terms of preserving the distinctiveness and diversity of the landscape, townscapes and seascapes across the District.
9. To protect, manage and where possible enhance the historic environment and their settings including addressing heritage at risk.	++	ST-LT	P	The approach recognises that the historic landscape comprises areas of landscapes as well as buildings. Where a feature of the historic environment is also an area of landscape sensitivity then the policy approach will contribute to this SA objective.
10. To maintain and improve the quality of where people live and the quality of life of the population by promoting healthy lifestyles and access to services, facilities and opportunities that promote engagement and a healthy lifestyle (including open space), including reducing deprivation and inequality.	+	ST-LT	Р	In ensuring proposals are informed by and take into consideration the distinctive character landscapes types and character in the District the policy seeks to maintain and improve the quality of where people live.

11. To reduce crime and the fear of crime.	N/A	N/A	N/A	
12. To ensure that everyone has the opportunity of a good quality, suitable and affordable home to meet their needs.	N/A	N/A	N/A	
13. To encourage sustainable economic development and education/skills training covering a range of sectors and skill levels to improve employment opportunities for residents.	+	ST	Р	In ensuring proposals are informed by and take into consideration the distinctive character landscapes types and character in the District the policy seeks to enable appropriate economic development.
14. To encourage investment	N/A	N/A	N/A	
15. To maintain and enhance town centres.	+	ST	Р	In considering conservation areas, many of which include town and village centres, the approach has direct benefits in terms of maintaining the distinctiveness and diversity of townscapes.
16. To reduce the need to travel and to promote the use of sustainable transport.	N/A	N/A	N/A	

## **Policy ENV 3 Heritage and Undeveloped Coast**

	SA 1	SA 2	SA 3	SA 4	SA 5	SA 6	SA 7	SA 8	SA 9	SA 10	SA 11	SA 12	SA 13	SA 14	SA 15	SA 16
Preferred Option	n/a	n/a	n/a	++	n/a	n/a	n/a	+	n/a	+	n/a	n/a	n/a	+	0	2
Alternative Option ENV 3A	n/a	n/a	n/a	+	n/a	n/a	n/a	?	n/a	?	n/a	n/a	n/a	0	0	,

Comment: The preferred approach is positively prepared, and scores well against the relevant indicators. Not introducing a specific policy would be a missed opportunity to have a locally informed policy that reflects the principles of the NPPF and provides certainty in decision making. Relying only on the NPPF could mean inconsistent decision making resulting in uncertain and neutral effects when compared with the preferred approach.

SA objective	Effect	Timescale	Permanence	Comments
		ST/MT/LT	T/P	
1. To promote the efficient use of land, minimise the loss of undeveloped land, optimise the use of previously developed land (PDL), buildings and existing infrastructure and protect the most valuable agricultural land.	N/A	N/A	N/A	

2. To minimise waste generation and avoid the sterilisation of mineral resources.	N/A	N/A	N/A	
3. To limit water consumption to the capacity of natural processes and storage systems and to maintain and enhance water quality and quantity.	N/A	N/A	N/A	
4. To continue to reduce contributions to climate change and mitigate and adapt against it and its effects.	++	MT	Р	This approach provides for the relocation of development affected by coastal erosion.
5. To minimise pollution and to remediate contaminated land.	N/A	N/A	N/A	
6. To protect and enhance the areas' biodiversity and geodiversity assets (protected and unprotected species and designated and non-designated sites).	N/A	N/A	N/A	
7. To increase the provision of green infrastructure.	N/A	N/A	N/A	
8. To protect, manage and where possible enhance the special qualities of the areas' landscapes, townscapes and seascapes (designated and non-designated) and their settings, maintaining and strengthening local distinctiveness and sense of place.	+	ST	P	The coastal area is extensive in North Norfolk.  The management of its special qualities is considered in this policy approach. In allowing only development that requires a coastal location the policy seeks to protect and manage the special qualities.
9. To protect, manage and where possible enhance the historic environment and their settings including addressing heritage at risk.	N/A	N/A	N/A	
10. To maintain and improve the quality of where people live and the quality of life of the population by promoting healthy lifestyles and access to services, facilities and opportunities that promote engagement and a healthy lifestyle (including open space), including reducing deprivation and inequality.	+	ST	P	In allowing development that requires a coastal location the approach scores positively in relation to the coastal communities.
11. To reduce crime and the fear of crime.	N/A	N/A	N/A	
12. To ensure that everyone has the opportunity of a good quality, suitable and affordable home to	N/A	N/A	N/A	

meet their needs.				
13. To encourage sustainable economic development and education/skills training covering a range of sectors and skill levels to improve employment opportunities for residents.	N/A	N/A	N/A	
14. To encourage investment.	+	ST	Р	Policy approach provides a framework for investment into coastal communities and locations that would otherwise be considered under more restrictive policy approaches.
15. To maintain and enhance town centres.	0	ST	Р	It is not considered that the approach would impact designated town centres.
16. To reduce the need to travel and to promote the use of sustainable transport.	~	ST	P	Supporting local coastal communities indirectly supports the coastal bus route. The Coastal Hopper however does not include all of the North Norfolk Coast, much of which is only accessible by private car.

## **Policy ENV 4 Biodiversity & Geology**

	SA	SA	SA	SA	SA	SA	SA	SA	SA	SA	SA	SA	SA	SA	SA	SA
	1	2	3	4	5	6	7	8	9	10	11	12	13	14	15	16
Preferred Option	n/a	n/a	+	+	n/a	++	++	++	+	+	n/a	n/a	+	n/a	n/a	n/a
Alternative Option ENV 4A	n/a	n/a	?	?	n/a	+	0	?	?	?	n/a	n/a	?	n/a	n/a	n/a

Comment: The preferred approach is positively prepared, sets out detailed criteria to guide decision making in relation to biodiversity and geodiversity matters and scores well against the relevant indicators. Not introducing a specific policy would be a missed opportunity to have a locally informed policy that reflects the principles of the NPPF and provides certainty in decision making. When judged against the alternative option of relying only on the NPPF, the preferred option would deliver more positive effects.

SA objective	Effect	Timescale	Permanence	Comments
		ST/MT/LT	T/P	
1. To promote the efficient use of land, minimise the loss of undeveloped land, optimise the use of previously developed land (PDL), buildings and existing infrastructure and protect the most valuable agricultural land.	N/A	N/A	N/A	
2. To minimise waste generation and avoid the sterilisation of mineral resources.	N/A	N/A	N/A	

3. To limit water consumption to the capacity of natural processes and storage systems and to maintain and enhance water quality and quantity.	+	ST	Р	By protecting biodiversity and geodiversity and through the incorporation of biodiversity measures into development schemes, such schemes should maintain and or improve the infiltration of water aiding storage and also water quality.
4. To continue to reduce contributions to climate change and mitigate and adapt against it and its effects.	+	ST	P	By incorporating biodiversity into design and minimising the fragmentation of habitats the policy is contributing to the adaptation of the effects of climate change through the protection of habitats, and through urban design the management of surface water runoff, water quality and storage.
5. To minimise pollution and to remediate contaminated land.	N/A	N/A	N/A	
6. To protect and enhance the areas' biodiversity and geodiversity assets (protected and unprotected species and designated and non-designated sites).	++	ST	P	Many different types of land within the District contribute to its biodiversity and geodiversity. The policy approach seeks management of existing European sites and seeks net gains in biodiversity appropriate to the scale of development. The policy approach as such is positive against this SA objective.
7. To increase the provision of green infrastructure.	++	ST	Р	Through seeking net gains in biodiversity, ecological networks and appropriate mitigation for increased recreational impacts associated with the new growth on the most protected European sites this policy approach scores positive in the requirements to increase GI.
8. To protect, manage and where possible enhance the special qualities of the areas' landscapes, townscapes and seascapes (designated and non-designated) and their settings, maintaining and strengthening local distinctiveness and sense of place.	++	ST	Р	Many of the District's landscapes include areas of special designation, while others contribute to the rich biodiversity and geodiversity of the District. The approach requires developers to consider positively biodiversity and geology and as such is a particularly positive approach.
9. To protect, manage and where possible enhance the historic environment and their settings including addressing heritage at risk.	+	ST	P	The historic landscape comprises areas of landscapes as well as buildings. The policy approach applies equally to this objective and includes the biodiversity of buildings.
10. To maintain and improve the quality of where people live and the quality of life of the population by promoting healthy lifestyles and access to services, facilities and opportunities that promote engagement and a healthy lifestyle (including open space), including reducing deprivation and inequality.	+	ST	P	In ensuring proposals are informed by and take into consideration the distinctive biodiversity and geology of the District the policy seeks to maintain and improve the quality of where people live. In particular the approach requires developers to mitigate the impacts of growth on European designated sites and that any such mitigation is in line with the emerging GI and Recreational Avoidance and Mitigation Strategy of the Council.

11. To reduce crime and the fear of crime.	N/A	N/A	N/A	
12. To ensure that everyone has the opportunity of a good quality, suitable and affordable home to meet their needs.	N/A	N/A	N/A	
13. To encourage sustainable economic development and education/skills training covering a range of sectors and skill levels to improve employment opportunities for residents.	+	ST	P	In ensuring proposals take into consideration biodiversity and geology in a positive way the policy seeks to encourage sustainable economic development.
14. To encourage investment	N/A	N/A	N/A	
15. To maintain and enhance town centres	N/A	N/A	N/A	
16. To reduce the need to travel and to promote the use of sustainable transport.	N/A	N/A	N/A	

### **Policy ENV 5 Green Infrastructure**

	SA 1	SA 2	SA 3	SA 4	SA 5	SA 6	SA 7	SA 8	SA 9	SA 10	SA 11	SA 12	SA 13	SA 14	SA 15	SA 16
Preferred Option	0	n/a	+	+	n/a	++	++	+	+	++	n/a	n/a	n/a	n/a	+	~
Alternative Option ENV 5A	?	n/a	0	0	n/a	0	0	?	0	0	n/a	n/a	n/a	n/a	?	?

Comment: The preferred approach is positively prepared and scores well against the relevant indicators. Not introducing a specific policy would be a missed opportunity for decisions to be locally informed and better able to deliver the principles of the NPPF. When judged against the alternative option of relying only on the NPPF, the preferred option would deliver more positive effects.

SA objective	Effect	Timescale ST/MT/LT	Permanence T/P	Comments
1. To promote the efficient use of land, minimise the loss of undeveloped land, optimise the use of previously developed land (PDL), buildings and existing infrastructure and protect the most valuable agricultural land.	0	ST- LT	P	The incorporation of GI principles into schemes could in some cases restrict the efficient use of land purely in maximising the development of housing. However, this is not the focus of the policy and the impacts are considered neutral on this indicator.
2. To minimise waste generation and avoid the sterilisation of mineral resources.	N/A	N/A	N/A	

3. To limit water consumption to the capacity of natural processes and storage systems and to maintain and enhance water quality and quantity.	+	МТ	P	The creation of enhanced networks for GI and the incorporation of GI into schemes includes the opportunity for multifunctional benefits of the land use; e.g. the use of amenity land for the combined use of SuDS and recreation. When combined with suitable permeable materials and appropriate flora, water quality, infiltration rates and water runoff are all more effectively enhanced.
4. To continue to reduce contributions to climate change and mitigate and adapt against it and its effects.	+	MT	P	Green infrastructure provision and enhancement helps counter the effects of climate change by enhancing biodiversity and providing increased recreational space reducing the pressures on more sensitive areas.
5. To minimise pollution and to remediate contaminated land.	N/A	N/A	N/A	
6. To protect and enhance the areas' biodiversity and geodiversity assets (protected and unprotected species and designated and non-designated sites).	++	ST-LT	p	The provision of and enhancement on existing GI network scores positively against this SA objective. Furthermore, the policy allows for increased opportunities to utilise alternative GI and mitigate against visitor pressure on the European sites across the District.
7. To increase the provision of green infrastructure.	++	ST	Р	The purpose of the policy approach is to safeguard, retain and enhance the GI network.
8. To protect, manage and where possible enhance the special qualities of the areas' landscapes, townscapes and seascapes (designated and non-designated) and their settings, maintaining and strengthening local distinctiveness and sense of place.	+	MT	P	The policy is compatible with the sustainability objective. GI network in the District forms a large part of the landscape in the District and its management and enhancement is a positive step.
9. To protect, manage and where possible enhance the historic environment and their settings including addressing heritage at risk.	+	MT	Р	The historic landscape comprises areas of landscapes as well as buildings. The policy approach applies equally to this objective.
10. To maintain and improve the quality of where people live and the quality of life of the population by promoting healthy lifestyles and access to services, facilities and opportunities that promote engagement and a healthy lifestyle (including open space), including reducing deprivation and inequality.	++	ST-LT	P	Provision of green infrastructure into schemes and enhanced connectivity to wider networks can improve the quality, health and lifestyle and well-being of the population.
11. To reduce crime and the fear of crime.	N/A	N/A	N/A	
12. To ensure that everyone has the opportunity of a good quality,	N/A	N/A	N/A	

suitable and affordable home to meet their needs.				
13. To encourage sustainable economic development and education/skills training covering a range of sectors and skill levels to improve employment opportunities for residents.	N/A	N/A	N/A	
14. To encourage investment.	N/A	N/A	N/A	
15. To maintain and enhance town centres.	+	ST	Р	Increasing connectivity to GI Networks includes increasing connectivity to wider routes which connect town centres and local opportunities within towns and villages.
16. To reduce the need to travel and to promote the use of sustainable transport.	~	MT	P	Although the policy supports improved connectivity to the wider GI network, it is likely to be used more for recreational purposes. This in itself may promote more walking and cycling but is unlikely to result in sustained use of sustainable transport in peak times.

### **Policy ENV 6 Trees & Hedgerows**

	SA	SA	SA	SA	SA	SA	SA	SA	SA	SA	SA	SA	SA	SA	SA	SA
	1	2	3	4	5	6	7	8	9	10	11	12	13	14	15	16
Preferred Option	0	n/a	n/a	+	n/a	++	++	++	+	+	n/a	n/a	n/a	n/a	n/a	n/a
Alternative Option ENV 6A	?	n/a	n/a	0	n/a	0	0	?	0	0	n/a	n/a	n/a	n/a	n/a	n/a

Comment: The preferred approach is positively prepared and scores well against the relevant indicators. The alternative option would result in reliance on other policies in the plan and statutory protections to protect these important natural features. This would be a missed opportunity to require developers to demonstrate why a loss of natural features is necessary for their proposal and to set out what the Council consider would be adequate replacement provision where loss is demonstrated to be unavoidable. Relying only on the NPPF could mean inconsistent decision making resulting in uncertain and neutral effects when compared with the preferred approach.

SA objective	Effect	Timescale	Permanence	Comments
		ST/MT/LT	T/P	
1. To promote the efficient use of land, minimise the loss of undeveloped land, optimise the use of previously developed land (PDL), buildings and existing infrastructure and protect the most valuable agricultural land.	0	ST-MT	P	Protection of trees and hedgerows could in some circumstances restrict the efficient use of land purely in maximising the development of housing. However, this is not the focus of the policy and the impacts are considered neutral on this indicator.
2. To minimise waste generation	NA	N/A	N/A	

and avoid the sterilisation of				
mineral resources.				
3. To limit water consumption to the capacity of natural processes and storage systems and to maintain and enhance water quality and quantity.	N/A	N/A	N/A	
4. To continue to reduce contributions to climate change and mitigate and adapt against it and its effects.	+	LT	P	Trees and vegetation have benefits in adapting to climate change by absorbing CO2, benefits to water quality and storage and ground stability. The effect envisaged though positive will be site specific and potentially minimal and longer term. Trees can also play an important role in cooling buildings and making development more adaptable to climate change.
5. To minimise pollution and to remediate contaminated land.	N/A	N/A	N/A	
6. To protect and enhance the areas' biodiversity and geodiversity assets (protected and unprotected species and designated and non-designated sites).	++	ST	Р	The policy approach will directly protect and preserve biodiversity.
7. To increase the provision of green infrastructure.	++	ST-LT	Р	Protection and consideration of trees and hedgerows provides a positive approach to Green Infrastructure and Biodiversity.
8. To protect, manage and where possible enhance the special qualities of the areas' landscapes, townscapes and seascapes (designated and non-designated) and their settings, maintaining and strengthening local distinctiveness and sense of place.	++	ST-LT	P	Protection and consideration of trees and hedgerows provides a positive approach to Green Infrastructure, Biodiversity and the landscapes/townscapes of the District.
9. To protect, manage and where possible enhance the historic environment and their settings including addressing heritage at risk.	+	ST-LT	Р	Trees and hedgerows have an important function in preserving the setting of the historic environment and landscape.
10. To maintain and improve the quality of where people live and the quality of life of the population by promoting healthy lifestyles and access to services, facilities and opportunities that promote engagement and a healthy lifestyle (including open space), including reducing deprivation and inequality.	+	ST-LT	Р	Trees and hedgerows have an important role in providing amenity and a positive impact on place setting.
11. To reduce crime and the fear	N/A	N/A	N/A	

of crime.				
12. To ensure that everyone has the opportunity of a good quality, suitable and affordable home to meet their needs.	N/A	N/A	N/A	
13. To encourage sustainable economic development and education/skills training covering a range of sectors and skill levels to improve employment opportunities for residents.	N/A	N/A	N/A	
14. To encourage investment.	N/A	N/A	N/A	
15. To maintain and enhance town centres.	N/A	N/A	N/A	
16. To reduce the need to travel and to promote the use of sustainable transport.	N/A	N/A	N/A	

#### **Policy ENV 7 Open Space & Local Green Spaces**

	SA	SA	SA	SA	SA	SA	SA	SA	SA	SA	SA	SA	SA	SA	SA	SA
	1	2	3	4	5	6	7	8	9	10	11	12	13	14	15	16
Preferred Option	0	n/a	+	+	n/a	+	++	++	++	++	n/a	n/a	n/a	n/a	n/a	~
Alternative Option ENV 7A	0	n/a	+	+	n/a	0	+	++	++	++	n/a	n/a	n/a	n/a	n/a	~

Comment: The preferred approach scores well against the relevant environmental objectives by introducing local considerations and thresholds, thus ensuring that the development would include further specific local sustainable objectives in any considerations. Reliance on the NPPF which provides an overarching approach and is supportive open space provision is mainly focused (with regard section 8) on improving access to open spaces, opportunities for sport and physical activity along with offering a high level of policy protection to <a href="mailto:existing">existing</a> open space, sports and recreational buildings. The preferred approach is to base the requirement for increased provision on local up to date evidence. As such although both approaches score positive against the relevant indicators, the preferred approach indicates greater positive effects. Revised quantitative and qualitative requirements are due summer 2019.

SA objective	Effect	Timescale	Permanence	Comments
		ST/MT/LT	T/P	
1. To promote the efficient use of land, minimise the loss of undeveloped land, optimise the use of previously developed land (PDL), buildings and existing infrastructure and protect the most valuable agricultural land.	0	ST	P	The provision of open space within developments could in some circumstances restrict the efficient use of land purely in terms of the maximisation of housing development. Development needs to be of an appropriate density reflecting multiple functions. However, such matters are not the focus of this approach and the impacts are considered neutral on this indicator.

To minimise waste generation and avoid the sterilisation of mineral resources.	N/A	N/A	N/A	
3. To limit water consumption to the capacity of natural processes and storage systems and to maintain and enhance water quality and quantity.	+	MT	P	By ensuring open space provision and restricting development on designated open spaces the policy impacts positively onto infiltration rates, water runoff and storage. This is not the focus of the policy, nevertheless is an indirect consequence and hence scores positively against this objective.
4. To continue to reduce contributions to climate change and mitigate and adapt against it and its effects.	0	M/T	Р	Open space helps counter the effects of climate change by enhancing biodiversity, providing increased recreational space, increased infiltrations and providing areas for biodiversity. Although this is not the main the focus of this policy it does sets a positive framework in relation to this objective.
5. To minimise pollution and to remediate contaminated land.	N/A	N/A	N/A	
6. To protect and enhance the areas' biodiversity and geodiversity assets (protected and unprotected species and designated and non-designated sites).	+	ST-LT	P	The provision, enhancement and mitigation on open space scores positively against this SA objective.
7. To increase the provision of green infrastructure.	++	ST	P	The approach is based on the production of up to date assessment of the need for Open Space, Sport and recreation facilities. As such it is positive to setting a strategy to deliver new Open Space provision and contribute to wider enhancements to the District's GI provision. Updated qualitative and quantitative evidence is expected in Summer 2019.
8. To protect, manage and where possible enhance the special qualities of the areas' landscapes, townscapes and seascapes (designated and non-designated) and their settings, maintaining and strengthening local distinctiveness and sense of place.	++	ST- MT	P	The policy is compatible with the sustainability objective. Open Space in the District forms a large part of the landscape and its management and enhancement is a positive step.
9. To protect, manage and where possible enhance the historic environment and their settings including addressing heritage at risk.	++	MT	P	The historic landscape comprises areas of landscapes as well as buildings. The policy approach applies equally to this objective.
10. To maintain and improve the quality of where people live and the quality of life of the population by promoting healthy lifestyles and access to services, facilities and opportunities that	++	ST- LT	P	Provision of Open Space, restricting development and enhanced connectivity to wider networks can improve the quality, health and lifestyle and well-being of the population.

promote engagement and a healthy lifestyle (including open space), including reducing deprivation and inequality.				
11. To reduce crime and the fear of crime.	N/A	N/A	N/A	
12. To ensure that everyone has the opportunity of a good quality, suitable and affordable home to meet their needs.	N/A	N/A	N/A	
13. To encourage sustainable economic development and education/skills training covering a range of sectors and skill levels to improve employment opportunities for residents.	N/A	N/A	N/A	
14. To encourage investment.	N/A	N/A	N/A	
15. To maintain and enhance town centres.	N/A	N/A	N/A	
16. To reduce the need to travel and to promote the use of sustainable transport.	~	MT	Р	Although the policy supports Open Space provision, it is likely to be used more for recreational purposes. This in itself may promote more local recreation but is unlikely to result in sustained use of sustainable transport in peak times.

Potential Mitigation Measures: The approach relies on robust up to date evidence to inform the qualitative and quantitative requirements. Such evidence is currently being commissioned, due summer 2019. Future policy iterations will need to reflect on this study's recommendations. Final approach should also be informed by the emerging of Recreational Avoidance Mitigation Strategy, (RAMs) due Summer 2019 which will inform policy development and opportunities for the creation of new GI and projects to managing visitor pressure and environmental impacts on the designated European sites.

### **Policy ENV 8 Public Rights of Way**

	SA	SA	SA	SA	SA	SA	SA	SA	SA	SA	SA	SA	SA	SA	SA	SA
	1	2	3	4	5	6	7	8	9	10	11	12	13	14	15	16
Preferred Option	n/a	n/a	n/a	0	n/a	0	+	++	0	++	n/a	n/a	n/a	n/a	+	~
Alternative Option ENV 8A	n/a	n/a	n/a	0	n/a	0	+	++	0	++	n/a	n/a	n/a	n/a	+	٧

Comment: Both approaches perform well against relevant objectives. The preferred approach however specifically seeks to set out how proposals should be determined that affect public rights of way. It enables the Council to promote a policy as part of the wider policy approach to green infrastructure and elaborate on expectations regarding increased provision. Reliance on the NPPF would mean adopting a policy position that that remains silent on how new development should be connected to the surrounding area.

SA objective	Effect	Timescale	Permanence	Comments
		ST/MT/LT	T/P	

			1	
1. To promote the efficient use of land, minimise the loss of undeveloped land, optimise the use of previously developed land (PDL), buildings and existing infrastructure and protect the most valuable agricultural land.	N/A	N/A	N/A	
2. To minimise waste generation and avoid the sterilisation of mineral resources.	N/A	N/A	N/A	
3. To limit water consumption to the capacity of natural processes and storage systems and to maintain and enhance water quality and quantity.	N/A	N/A	N/A	
4. To continue to reduce contributions to climate change and mitigate and adapt against it and its effects.	0	MT-LT	P	Green infrastructure provision, open spaces and improved public rights of way and enhancement can help counter the effects of climate change by enhancing biodiversity and providing increased recreational space reducing the pressures on more sensitive areas. This though is not the main the focus of the approach and the effects are considered neutral.
5. To minimise pollution and to remediate contaminated land.	N/A	N/A	N/A	
6. To protect and enhance the areas' biodiversity and geodiversity assets (protected and unprotected species and designated and non-designated sites).	0	MT- LT	P	This is not the main focus of the approach. In promoting new public rights of way there is the potential to impact negatively on biodiversity across the District, however by providing for the creation of public paths for leisure users the harm is managed to the most suitable routes. Overall the impacts are considered neutral.
7. To increase the provision of green infrastructure.	+	MT-LT	Р	Creation of new access routes and pathways directly contributes to GI enhancements.
8. To protect, manage and where possible enhance the special qualities of the areas' landscapes, townscapes and seascapes (designated and non-designated) and their settings, maintaining and strengthening local distinctiveness and sense of place.	++	MT- LT	P	The policy is compatible with the sustainability objective. GI network in the District forms a large part of the landscape in the District and its management and enhancement is a positive step. The approach seeks to protect, enhance and promote new links with the surrounding area and specifically seeks to enhance the provision of the managed route around the coastal area.
9. To protect, manage and where possible enhance the historic environment and their settings including addressing heritage at risk.	0	LT	P	The historic landscape comprises areas of landscapes as well as buildings. The policy approach applies equally to this objective. This this is not however the focus of the approach and as such the effects are neutral.
10. To maintain and improve the quality of where people live and the quality of life of the population by promoting healthy	++	MT-LT	P	Provision of public rights of ways and new green infrastructure into schemes and enhanced connectivity to wider networks can improve the quality, health and lifestyle and well-being of

lifestyles and access to services, facilities and opportunities that promote engagement and a healthy lifestyle (including open				the population.
space), including reducing deprivation and inequality.				
11. To reduce crime and the fear of crime.	N/A	N/A	N/A	
12. To ensure that everyone has the opportunity of a good quality, suitable and affordable home to meet their needs.	N/A	N/A	N/A	
13. To encourage sustainable economic development and education/skills training covering a range of sectors and skill levels to improve employment opportunities for residents.	N/A	N/A	N/A	
14. To encourage investment.	N/A	N/A	N/A	
15. To maintain and enhance town centres.	+	M/T	Р	Increasing public rights of way includes increasing connectivity to wider routes which connect town centres and local opportunities within towns and villages.
16. To reduce the need to travel and to promote the use of sustainable transport.	2	MT	P	Although the policy supports improved connectivity to the wider GI network, it is likely to be used more for recreational purposes. This in itself may promote more walking and cycling but is unlikely to result in sustained use of sustainable transport in peak times.

## Policy ENV 9 High Quality Design

	SA 1	SA 2	SA 3	SA 4	SA 5	SA 6	SA 7	SA 8	SA 9	SA 10	SA 11	SA 12	SA 13	SA 14	SA 15	SA 16
Preferred Option	++	n/a	+	++	n/a	+	+	+	+	++	++	+	n/a	+	+	0
Alternative Option ENV 9A	?	n/a	;	0	n/a	0	0	?	0	?	?	?	n/a	0	0	0

Comment: The preferred option scores well against all relevant objectives. As such no mitigation measures are identified, however future iterations of the policy could include direct links to policies that promote electric vehicle charging points. The result of adopting this approach will be that decision making in relation to design matters would be consistent and informed by specific criteria and local design standards (via the North Norfolk Design Guide). The alternative option would be a missed opportunity to require developers to adhere to locally derived design standards, potentially resulting in lower quality design and inconsistent decision making. The effect of this would be uncertain and neutral effects when compared with the preferred approach.

SA objective	Effect	Timescale	Permanence	Comments
		ST/MT/LT	T/P	
1. To promote the efficient use of land, minimise the loss of undeveloped land, optimise the use of previously developed land (PDL), buildings and existing infrastructure and protect the most valuable agricultural land.	++	ST	P	In requiring proposals to demonstrate general conformity with the NNDC Design Guide, which sets out minimum densities, the policy approach sets out efficient use of land principles.
2. To minimise waste generation and avoid the sterilisation of mineral resources.	N/A	N/A	N/A	
3. To limit water consumption to the capacity of natural processes and storage systems and to maintain and enhance water quality and quantity.	+	ST	Р	The policy seeks to maximise the opportunities for SuDS and as such sets a positive framework for the control, storage and quality of water.
4. To continue to reduce contributions to climate change and mitigate and adapt against it and its effects.	++	ST-LT	Р	The policy seeks to deliver sustainable development through design by incorporating emphasis on energy efficient homes, managing water through SuDS and taking into consideration multi-functional benefits of materials.
5. To minimise pollution and to remediate contaminated land.	N/A	N/A	N/A	
6. To protect and enhance the areas' biodiversity and geodiversity assets (protected and unprotected species and designated and non-designated sites).	+	ST	P	By retaining existing important landscaping and natural features the policy sets a positive framework against this objective.
7. To increase the provision of green infrastructure.	+	ST	Р	The policy sets a requirement to maximise connectivity to the wider GI network and sets a positive framework against this objective.
8. To protect, manage and where possible enhance the special qualities of the areas' landscapes, townscapes and seascapes (designated and non-designated) and their settings, maintaining and strengthening local distinctiveness and sense of place.	+	ST	P	The policy sets out a policy framework that takes account of landscapes including historic character and integrates into the surrounding area in terms of layout, form style and massing. The application of the policy will lead to positive impacts against this objective.
9. To protect, manage and where possible enhance the historic environment and their settings including addressing heritage at risk.	+			See text above.
10. To maintain and improve the quality of where people live and	++	ST	Р	The purpose of the policy is to provide a set of design principles which when followed will

the quality of life of the population by promoting healthy lifestyles and access to services, facilities and opportunities that promote engagement and a healthy lifestyle (including open space), including reducing deprivation and inequality.				result in improved design and ensure the special character and qualities of North Norfolk are maintained and enhanced. Such an approach creates better places and improves people's lives.
11. To reduce crime and the fear of crime.	++	ST	P	The approach requires the principles of Secured by Design to be incorporated and thus reduces opportunities for crime, terrorism and antisocial behaviour, creating safe, secure and accessible environments.
12. To ensure that everyone has the opportunity of a good quality, suitable and affordable home to meet their needs.	+	ST	Р	The policy is directly linked to improving the quality of design, and the accessibility for all, to decent homes.
13. To encourage sustainable economic development and education/skills training covering a range of sectors and skill levels to improve employment opportunities for residents.	N/A	N/A	N/A	
14. To encourage investment.	+	LT	Р	Well-designed places, buildings and spaces increase the attractiveness of places and sense of place that in the longer term leads to greater investment.
15. To maintain and enhance town centres.	+	ST-LT	Р	Well-designed places, buildings and spaces increase the attractiveness of places which people want to use. This helps create vital footfall and viable town centres.
16. To reduce the need to travel and to promote the use of sustainable transport.	0	ST-LT	P	The policy justification seeks the inclusion of electric charging points within schemes as part of overall design but is not a feature of the policy itself. As such there is likely to be a neutral effect against this objective.

Potential Mitigation Measures: The policy approach scores well against all relevant objectives. As such no mitigation measures are identified, however future iterations of the policy could include further links to policies that promote electric vehicle charging points. The policy approach scores well against relevant objectives.

## **Policy ENV 10 Protection of Amenity**

	SA	SA	SA	SA	SA	SA	SA	SA	SA	SA						
	1	2	3	4	5	6	7	8	9	10	11	12	13	14	15	16
Preferred Option	n/a	0	n/a	++	+	+	n/a	n/a	+	n/a						
Alternative Option ENV 10A	n/a	0	n/a	0	?	?	n/a	n/a	;	n/a						

Comment: The preferred approach provides clarification in the decision making process bringing positive social and economic effects, whereas the alternative option would result in imprecise decision making, resulting in neutral and uncertain effects when

compared with the preferred approach.

SA objective	Effect	Timescale	Permanence	Comments
		ST/MT/LT	T/P	
1. To promote the efficient use of land, minimise the loss of undeveloped land, optimise the use of previously developed land (PDL), buildings and existing infrastructure and protect the most valuable agricultural land.	N/A	N/A	N/A	
2. To minimise waste generation and avoid the sterilisation of mineral resources.	N/A	N/A	N/A	
3. To limit water consumption to the capacity of natural processes and storage systems and to maintain and enhance water quality and quantity.	N/A	N/A	N/A	
4. To continue to reduce contributions to climate change and mitigate and adapt against it and its effects.	N/A	N/A	N/A	
5. To minimise pollution and to remediate contaminated land.	N/A	N/A	N/A	
6. To protect and enhance the areas' biodiversity and geodiversity assets (protected and unprotected species and designated and non-designated sites).	N/A	N/A	N/A	
7. To increase the provision of green infrastructure.	N/A	N/A	N/A	
8. To protect, manage and where possible enhance the special qualities of the areas' landscapes, townscapes and seascapes (designated and non-designated) and their settings, maintaining and strengthening local distinctiveness and sense of place.	0	LT	P	The requirement to maintain protect and promote amenity scores positive with this indicator as it sets a framework to maintain and improve townscapes. The effects however are considered to be neutral.
9. To protect, manage and where possible enhance the historic environment and their settings including addressing heritage at risk.	N/A	N/A	N/A	

10. To maintain and improve the quality of where people live and the quality of life of the population by promoting healthy lifestyles and access to services, facilities and opportunities that promote engagement and a healthy lifestyle (including open space), including reducing deprivation and inequality.	++	ST	P	The purpose of the policy is to provide a set of principles which proposals have to have regard to that will result in improved design and amenity levels. Such an approach creates better places and improves people's lives.
11. To reduce crime and the fear of crime.	+	ST	P	The policy seeks positive consideration of over shadowing, and visual dominance and as such scores positive on reducing the fear of crime.
12. To ensure that everyone has the opportunity of a good quality, suitable and affordable home to meet their needs.	+	ST	Р	The policy is directly linked to improving the quality of design and the accessibility of all, to decent homes.
13. To encourage sustainable economic development and education/skills training covering a range of sectors and skill levels to improve employment opportunities for residents.	N/A	N/A	N/A	
14. To encourage investment.	N/A	N/A	N/A	
15. To maintain and enhance town centres.	+	MT-LT	N/A	Well-designed places, buildings and spaces increase the attractiveness of places which people want to use. This helps create vital footfall and viable town centres.
16. To reduce the need to travel and to promote the use of sustainable transport.	N/A	N/A	N/A	

# Policy ENV 11 Protecting and enhancing the Historic Environment

	SA	SA	SA	SA	SA	SA	SA	SA	SA	SA						
	1	2	3	4	5	6	7	8	9	10	11	12	13	14	15	16
Preferred Option	n/a	++	++	0	n/a	n/a	n/a	n/a	+	n/a						
Alternative Option ENV 11A	n/a	0	+	0	n/a	n/a	n/a	n/a	0	n/a						

Comment: The preferred approach brings increased positive effects in relation to the relevant social and economic objectives when compared against the alternative option. Not introducing a specific policy would be a missed opportunity to have a locally informed policy that reflects the principles of the NPPF and local circumstances.

SA objective	Effect	Timescale	Permanence	Comments
		ST/MT/LT	T/P	
1. To promote the efficient use of land, minimise the loss of undeveloped land, optimise the use of previously developed land (PDL), buildings and existing infrastructure and protect the most valuable agricultural land.	N/A	N/A	N/A	
To minimise waste generation and avoid the sterilisation of mineral resources.	N/A	N/A	N/A	
3. To limit water consumption to the capacity of natural processes and storage systems and to maintain and enhance water quality and quantity.	N/A	N/A	N/A	
4. To continue to reduce contributions to climate change and mitigate and adapt against it and its effects.	N/A	N/A	N/A	
5. To minimise pollution and to remediate contaminated land.	N/A	N/A	N/A	
6. To protect and enhance the areas' biodiversity and geodiversity assets (protected and unprotected species and designated and non-designated sites).	N/A	N/A	N/A	
7. To increase the provision of green infrastructure.	N/A	N/A	N/A	
8. To protect, manage and where possible enhance the special qualities of the areas' landscapes, townscapes and seascapes (designated and non-designated) and their settings, maintaining and strengthening local distinctiveness and sense of place.	++	ST-LT	P	A key element of the character of North Norfolk's landscape and townscapes is the historic environment and its heritage assets and conservation areas. The policy sets a framework to ensure that development proposals will not significantly harm heritage assets. It also requires proposals to supply sufficient information proportionate to the significance of the asset and the impact of the proposed development to enable the impact to be evaluated.
9. To protect, manage and where possible enhance the historic environment and their settings including addressing heritage at risk.	++	ST-LT	Р	The policy seeks to ensure the historic environment is protected, conserved and where possible enhanced. Development that results in substantial harm to a designated asset or its setting will only be allowed if there are substantial public benefits that outweigh the harm. As such the policy scores positive against this SA objective.

10. To maintain and improve the	0	MT	Р	By seeking to enhance and maintain the historic
quality of where people live and				environment the policy contributes to this
the quality of life of the				objective.
population by promoting healthy				
lifestyles and access to services,				
facilities and opportunities that				
promote engagement and a				
healthy lifestyle (including open				
space), including reducing				
deprivation and inequality.				
11. To reduce crime and the fear	N/A	N/A	N/A	
of crime.				
12. To ensure that everyone has	N/A	N/A	N/A	
the opportunity of a good quality,				
suitable and affordable home to				
meet their needs.				
13. To encourage sustainable	N/A	N/A	N/A	
economic development and				
education/skills training covering				
a range of sectors and skill levels				
to improve employment				
opportunities for residents				
14. To encourage investment	N/A	N/A	N/A	
15. To maintain and enhance	+	ST-LT	Р	The District's towns have many heritage assets
town centres				and include many conservation areas.
				Management, protection and enhancements
				will help to enrich the visitor experience and are
				a source of cultural interest which helps to
				maintain towns' vitality and viability.
16. To reduce the need to travel	N/A	N/A	N/A	
and to promote the use of				
sustainable transport.				
Potential Mitigation Measures: The	nolicy annro	ach scores well	against relevant	chiectives as such no mitigation measures are

## **Housing Policies**

### Policy HOU 1 - Housing Target for Market & Affordable Homes

	SA 1	SA 2	SA 3	SA 4	SA 5	SA 6	SA 7	SA 8	SA 9	SA 10	SA 11	SA 12	SA 13	SA 14	SA 15	SA 16
Preferred Option	-	0	1	+	n/a	?	+	+	?	+	n/a	++	+	++	++	+
Alternative Option HOU 1A	-	0	1	+	n/a	?	+	+	<b>٠</b> ٠	1	n/a	ı	0	++	+	+
Alternative Option HOU 1B		-		?	n/a	-	+	0/-		+	n/a	+	0/-	++	+	0/-

Comment: The preferred approach which distributes the majority of growth across the larger and more sustainable settlements in the District takes into account the level of services and the environmental constraints as well as being informed by evidence such as landscape Character Assessment, the SFRA, as well as infrastructure and service provision. The approach offers the opportunity to provide some limited support for more rural areas. Due to the limited amount of PDL in North Norfolk the majority of housing will be on brownfield land, the greater the number the greater the take up of greenfield land. The preferred approach has the greatest positive impacts, and seeks to address demographic projections including an uplift in relation to affordable housing as required by the now national standard methodology. Increasing the number of housing runs the risk of increasing the negative effects on some indicators, would see wider landscape impacts and has the potential to increase car dependency in comparison to the other options. Reducing the housing number impacts on social indicators as that approach would not meet the evidenced requirement for affordable Housing.

SA objective	Effect	Timescale	Permanence	Comments
		ST/MT/LT	T/P	
1. To promote the efficient use of land, minimise the loss of undeveloped land, optimise the use of previously developed land (PDL), buildings and existing infrastructure and protect the most valuable agricultural land.	-	LT	P	The policy seeks to deliver housing growth of no less than 10,200 new homes. There is limited PDL within North Norfolk and as such the majority of development is likely to occur on undeveloped land. Distribution is focused on the existing towns and the majority of large scale growth will be on greenfield land.
2. To minimise waste generation and avoid the sterilisation of mineral resources.	0	LT	P	Development will increase the production of waste. Through the concentration and coordination of plan led growth, waste should be kept to a minimum and mineral locations avoided.
3. To limit water consumption to the capacity of natural processes and storage systems and to maintain and enhance water quality and quantity.		MT	P	All new development will have an impact on water consumption. The policy will have a long term impact on water supply as it allocates for growth and facilitates demand. The specific impacts are dependent on a number of parameters, not least the effective use and management of available resources, WWT capacity, network capacity and associated investment as well as site specific factors and the design and landscaping proposed. The locational strategy and approach has been informed by Base line data in this SA, Anglian Water resource capacity, the Water Resource Management Plan, and the SFRA. The Anglian Water Resource Management Plan (2019) does identify sufficient supply to accommodate

				growth in the plan period, however, once the impacts from climate change and increased resilience measures are taken into account the management plan shows a deteriorating base line supply – demand balance, resulting in a small combined water deficit across the Norfolk Coast Water Resource Zone which drives Investment from Anglian Water. Although there is sufficient supply identified to serve growth, the effects of the housing growth are negative on the overall supply of water.
4. To continue to reduce contributions to climate change and mitigate and adapt against it and its effects.	+	LT	P	New development is likely to result in increased cars and car journeys and in the short term add to greenhouse gas. Greenhouse gas emissions from longer term reliance on cars may reduce as technology comes on stream. The location of the development and access to public transport options will also impact on this. The policy directs the larger number of dwellings to the larger settlements which have greater access to public transport, options are located away from main coastal areas and those at risk from climate change / coastal erosion and heightened flood risk. Directing growth to where services are considered to have the least impact on resources. This option is considered positive overall due to the majority of development being focussed where public transport is available.
5. To minimise pollution and to remediate contaminated land.	N/A	N/A	N/A	
6. To protect and enhance the areas' biodiversity and geodiversity assets (protected and unprotected species and designated and non-designated sites).	?	?	P	The policy seeks to direct the majority of growth to the existing towns. The majority of growth will be on greenfield locations on the fringe of settlements. Compatibility with the objective will be dependent on specific site detail. Growth will also bring with it increased visitor (local) pressure on the District's European sites, which if not carefully managed could have detrimental impacts.
7. To increase the provision of green infrastructure.	+	MT	P	Through residential development there is the opportunity to contribute to the creation of new GI, improve access to existing GI and to seek management improvements to the European sites. The urban extensions of North Walsham and Fakenham, along with the larger sites at Cromer, have the opportunity to increase GI provision due to their scale and the opportunities identified. The impact and contributions to GI provision of the other settlements will depend on the future identification of opportunities and will be informed by the emerging GI and RAMs strategies which could help in reducing pressure on European sites.

8. To protect, manage and where	+	LT	Р	The policy seeks the allocation of new housing
possible enhance the special qualities of the areas' landscapes, townscapes and seascapes (designated and non-designated) and their settings, maintaining and strengthening local distinctiveness and sense of place.				and its distribution to settlements. It does not identify specific sites. The distribution has been informed by consideration of environmental constraints, however the approach has the potential to impact upon the landscape and townscapes. Overall the approach is considered to be positive against this indicator. The distribution has been informed by the Landscape Character Assessment which indicates that housing delivery can occur without significant harm to the landscape / townscape in those larger areas. It remains that it is the specific allocations that will determine this rather than the tier of settlement where development is proposed.
9. To protect, manage and where possible enhance the historic environment and their settings including addressing heritage at risk.	ş	LT	Р	The District has a rich historic culture. All options run the risk of impacting visually but it is the specific locations and sites that will determine this rather than the tier of settlement where development is proposed or overall numbers.
10. To maintain and improve the quality of where people live and the quality of life of the population by promoting healthy lifestyles and access to services, facilities and opportunities that promote engagement and a healthy lifestyle (including open space), including reducing deprivation and inequality.	+	LT	Р	All new development will contribute to promoting healthy lifestyles and access to services. The policy sees the main growth directed towards the most sustainable locations in terms of access to services and seeks to support and enhance service provision. At the same time it seeks to provide for small scale growth in smaller growth villages reflecting the rural nature of the District.
11. To reduce crime and the fear of crime.	N/A	N/A	N/A	
12. To ensure that everyone has the opportunity of a good quality, suitable and affordable home to meet their needs.	++	ST- LT	Р	The policy seeks to provide new housing across the District. The housing target includes a significant uplift to address affordable housing requirements as per the standard methodology. The approach includes allocation of sites in service villages of high enough numbers to enable a proportion of affordable housing to be obtained.
13. To encourage sustainable economic development and education/skills training covering a range of sectors and skill levels to improve employment opportunities for residents.	+	MT-LT	Р	By providing for residential growth and addressing the identified needs the approach seeks to provide for the residential needs of the District. By its very nature residential development is economic development. By locating growth in the larger towns and seeking small scale growth in the settlements with small scale services the approach is supportive of employment development. The minimum housing target however, does not include any additional uplift for economic growth or seek to address any specific labour market shortfall. The

				growth is instead driven by inward migration and retirement living. Although the policy will boost housing supply greatly, the population is aging rapidly and the effects on employment supply will entirely depend on attracting those of economic age.
14. To encourage investment.	++	ST- LT	Р	By identifying overall housing numbers and the locations the approach is encouraging investment.
15. To maintain and enhance town centres.	++	MT- LT	P	The policy provides a supportive approach to the provision of new retail and leisure facilities across the District. These are located in a sequential way supporting town centre growth according to national policy. By directing growth to the larger towns the approach is seeking to support the town centres. Smaller scale growth directed at locations with services helps sustain local services.
16. To reduce the need to travel and to promote the use of sustainable transport.	+	MT-LT	p	The policy directs significant growth to the settlements that support public transport. Growth in the lower order settlements is less served by public transport and combined with the rural locations will lead to more reliance on the private car. The effect however remains positive as the substantial growth will support the existing public transport routes.

Potential Mitigation Measures: Site specific policies on allocations should assess landscape / townscapes as part of the site specific process and include a requirement for appropriate mitigation measures where identified. The final distribution and numbers should continue to take into account environmental constraints.

#### **Policy HOU 2 Housing Mix**

	SA	SA	SA	SA	SA	SA	SA	SA	SA	SA						
	1	2	3	4	5	6	7	8	9	10	11	12	13	14	15	16
Preferred Option	n/a	0	n/a	++	n/a	++	+	n/a	0	n/a						
Alternative Option HOU 2A	n/a	-	n/a	-	n/a	-	n/a	n/a	0	n/a						

Comment: The approach scores well against the relevant environmental objectives. The approach seeks to lower the threshold for affordable housing below that of major development in accordance with designated rural areas, as promoted by para 63 NPPF. The preferred approach clarifies the circumstances where cross market subsidy for affordable housing would be allowed. North Norfolk is Designated Rural Area as described under section 157(1) of the Housing Act 1985. In comparison the alternative approach leaves a policy gap and runs the risk that the right types of homes as informed by up to date evidence would not be provided and needs would not be addressed.

SA objective	Effect	Timescale	Permanence	Comments
		ST/MT/LT	T/P	
1. To promote the efficient use of land, minimise the loss of	N/A	N/A	N/A	

undeveloped land, optimise the use of previously developed land (PDL), buildings and existing infrastructure and protect the most valuable agricultural land.  2. To minimise waste generation and avoid the sterilisation of mineral resources.	N/A	N/A	N/A	
3. To limit water consumption to the capacity of natural processes and storage systems and to maintain and enhance water quality and quantity.	N/A	N/A	N/A	
4. To continue to reduce contributions to climate change and mitigate and adapt against it and its effects.	N/A	N/A	N/A	
5. To minimise pollution and to remediate contaminated land.	N/A	N/A	N/A	
6. To protect and enhance the areas' biodiversity and geodiversity assets (protected and unprotected species and designated and non-designated sites).	N/A	N/A	N/A	
7. To increase the provision of green infrastructure.	N/A	N/A	N/A	
8. To protect, manage and where possible enhance the special qualities of the areas' landscapes, townscapes and seascapes (designated and non-designated) and their settings, maintaining and strengthening local distinctiveness and sense of place.	0	ST	p	The approach outlines the required affordable housing percentage, market and affordable housing mix / tenure as well as setting when proposals should include self-build plots and specialist care options. As such the policy is directing the mix of homes rather than the number. The effects are neutral on the landscape and townscapes.
9. To protect, manage and where possible enhance the historic environment and their settings including addressing heritage at risk.	N/A	N/A	N/A	
10. To maintain and improve the quality of where people live and the quality of life of the population by promoting healthy lifestyles and access to services, facilities and opportunities that promote engagement and a healthy lifestyle (including open space), including reducing deprivation and inequality.	++	ST	P	The policy directly seeks to address the housing needs of the District ensuring that the appropriate type and tenure are available across the District. By seeking affordable housing, specialist accommodation and housing mix the policy is seeking a balanced approach, considering viability in order to provide appropriate housing across the District to meet people's needs.

11. To reduce crime and the fear of crime.	N/A	N/A	N/A	
12. To ensure that everyone has the opportunity of a good quality, suitable and affordable home to meet their needs.	++	ST	P	The policy directly seeks to address the housing needs of the District by ensuring that the appropriate type and tenure are available across the District in order to meet their needs. The approach seeks to lower the threshold for affordable housing below that of major development in accordance with Designated Rural Areas, as promoted by para 63 NPPF. North Norfolk is a Designated Rural Area as described under section 157(1) of the Housing Act 1985.
13. To encourage sustainable economic development and education/skills training covering a range of sectors and skill levels to improve employment opportunities for residents.	+	ST	P	The approach would provide for a range of housing types and tenures for a wider spectrum of the District's population. As such scores positive in addressing opportunities.
14. To encourage investment.	N/A	N/A	N/A	
15. To maintain and enhance town centres.	0	ST	P	The approach outlines the required affordable housing percentage, market and affordable housing mix / tenure as well as setting when proposals should include self-build plots and specialist care options. As such the policy is directing the mix of homes rather than the number. Ensuring a wide variety of people's needs will support and enhance the vitality of town centres.
16. To reduce the need to travel and to promote the use of sustainable transport.	N/A	N/A	N/A	

# Policy HOU 3 Affordable Housing in the Countryside

	SA 1	SA 2	SA 3	SA 4	SA 5	SA 6	SA 7	SA 8	SA 9	SA 10	SA 11	SA 12	SA 13	SA 14	SA 15	SA 16
Preferred Option	-	n/a	-	?	?	?	0	?	?	++	n/a	++	n/a	+	0	,
Alternative Option HOU 3A	-	n/a	-	?	?	?	0	?	?	?	n/a	?	n/a	0	0	-

Comment: The preferred approach seeks to deliver a decision making framework in relation to the social indicators and provides for the delivery of rural exception sites in relation to local housing need while at the same time providing some clarity on the considerations of proximity to services, size and location as well as deliverability, as such the approach scores well against the relevant objectives. The alternative approach, does not provide a clear decision making framework in some respects, particularly with regard to the geographical areas it applies to and would lead to uncertainty and potentially inconsistent decision making. This option would result in a policy gap. It would not enable the Council to apply a policy in terms of how it responds to the local circumstances in relation to identified affordable housing needs.

SA objective	Effect	Timescale	Permanence	Comments
		ST/MT/LT	T/P	
1. To promote the efficient use of land, minimise the loss of undeveloped land, optimise the use of previously developed land (PDL), buildings and existing infrastructure and protect the most valuable agricultural land.	-	ST	P	There is limited PDL within North Norfolk and as such the majority of development is likely to occur on undeveloped land. The approach is specifically likely to result in the loss of agricultural land in the countryside.
2. To minimise waste generation and avoid the sterilisation of mineral resources.	N/A	N/A	N/A	
3. To limit water consumption to the capacity of natural processes and storage systems and to maintain and enhance water quality and quantity.	-	LT	Р	All new development will have an impact on water consumption. The specific impacts are dependent on a number of parameters, not least WWT capacity, network capacity / investment and site specific / design.
4. To continue to reduce contributions to climate change and mitigate and adapt against it and its effects.	?	N/A	N/A	Compatibility with this objective will depend on location rather than tenure. Development in the countryside could lead to more reliance on the private car in relation to some types of development and has the potential to increase emissions. The policy however seeks to direct such growth to those well related to existing settlements and facilities. Overall the effects remain uncertain.
5. To minimise pollution and to remediate contaminated land.	?	N/A	N/A	Sites could include brownfield sites, however being located on the outskirts of rural settlements will increase reliance on private vehicle use.
6. To protect and enhance the areas' biodiversity and geodiversity assets (protected and unprotected species and designated and non-designated sites).	?	ST- LT	P	Compatibility with this objective is likely to be dependent on location and scheme parameters.
7. To increase the provision of green infrastructure.	0	LT	N/A	Given the small scale nature of schemes and their tenure it is unlikely that the approach would lead to additional provision.
8. To protect, manage and where possible enhance the special qualities of the areas' landscapes, townscapes and seascapes (designated and non-designated) and their settings, maintaining and strengthening local distinctiveness and sense of place.	?	LT	P	The policy allows for the provision of new housing in the countryside but does not identify specific sites. The approach has the potential to impact upon the landscape and townscapes, however the impacts are unclear as the policy does not directly refer to the specific site locations.
9. To protect, manage and where	?	LT	Р	The policy allows for the provision of new

possible enhance the historic environment and their settings including addressing heritage at risk.				housing in the countryside but does not identify specific sites. The approach has the potential to impact upon the historic environment, however the impacts are unclear as the policy does not directly refer to the specific site locations.
10. To maintain and improve the quality of where people live and the quality of life of the population by promoting healthy lifestyles and access to services, facilities and opportunities that promote engagement and a healthy lifestyle (including open space), including reducing deprivation and inequality.	++	ST	P	The policy is likely to bring significant positive benefits and improve access to affordable housing, addressing inequality in the rural areas of the District.
11. To reduce crime and the fear of crime.	N/A	N/A	N/A	
12. To ensure that everyone has the opportunity of a good quality, suitable and affordable home to meet their needs.	++	ST	Р	The policy is likely to bring significant positive benefits and improve access to affordable housing, addressing inequality in the rural villages subject to local need.
13. To encourage sustainable economic development and education/skills training covering a range of sectors and skill levels to improve employment opportunities for residents.	N/A	N/A	N/A	
14. To encourage investment.	+	ST	Р	The policy approach is likely to improve investment opportunities in rural communities.
15. To maintain and enhance town centres.	0	LT	P	Retention of those in need of affordable housing in the local community will help support and maintain rural services. The policy applies to the whole of the rural countryside area, and not specifically to those villages that have services.
16. To reduce the need to travel and to promote the use of sustainable transport.	-	MT- LT	Р	The policy is supportive of more dispersed growth irrespective of a village's location and transport connections.

Potential Mitigation Measures: Three indicators are seen as likely to be negative. The policy approach seeks to minimise impact on the loss of agricultural land by ensuring that the policy only addresses local need and development is in proportion to the settlement. Careful application of the policy to ensure consideration of brownfield sites outside the settlements and consistent interpretation of "well related" and how a proposal could support local services will need to be applied.

# Policy HOU 4 Agricultural & Other Key Worker Accommodation

	SA	SA	SA	SA	SA	SA	SA	SA	SA	SA	SA	SA	SA	SA	SA	SA
	1	2	3	4	5	6	7	8	9	10	11	12	13	14	15	16
Preferred Option	-	n/a	0	0	0	?	0	0	0	++	n/a	+	n/a	+	0	0
Alternative Option HOU 4A	-	n/a	0	0	0	?	?	0	?	+	n/a	+	n/a	+	0	0

Comment: The preferred approach scores better against the relevant objectives. This option complies with the NPPF and provides local detail to the definition of a rural worker expanding on the NPPF definition to include agricultural and other key workers.

SA objective	Effect	Timescale	Permanence	Comments
		ST/MT/LT	T/P	
1. To promote the efficient use of land, minimise the loss of undeveloped land, optimise the use of previously developed land (PDL), buildings and existing infrastructure and protect the most valuable agricultural land.	-	ST	Р	There is limited PDL within North Norfolk and as such the majority of development is likely to occur on undeveloped land. The approach is likely to result in the loss of agricultural land in the countryside.
2. To minimise waste generation and avoid the sterilisation of mineral resources.	N/A	N/A	N/A	
3. To limit water consumption to the capacity of natural processes and storage systems and to maintain and enhance water quality and quantity.	0	ST	Р	All new development will have an impact on water consumption. The specific impacts are dependent on a number of parameters, not least WWT capacity, network capacity / investment and site specific / design and the scale of the proposal. Given the small nature of policy the impacts are considered neutral.
4. To continue to reduce contributions to climate change and mitigate and adapt against it and its effects.	0	LT	Р	Compatibility with this objective will depend on location and individual circumstances. Given the declining economic base there is likely to be a low take up rate and hence the long term impacts are considered to the neutral in this effect.
5. To minimise pollution and to remediate contaminated land.	0	N/A	N/A	Sites could include brownfield sites. By locating on site could reduce the number of car journeys required.
6. To protect and enhance the areas' biodiversity and geodiversity assets (protected and unprotected species and designated and non-designated sites).	?	ST- LT	P	Compatibility with this objective is likely to be dependent on location and scheme parameters.
7. To increase the provision of green infrastructure.	0	LT	N/A	Given the small scale nature of schemes and their tenure it is unlikely that the approach would lead to additional provision.

8. To protect, manage and where possible enhance the special qualities of the areas' landscapes, townscapes and seascapes (designated and non-designated) and their settings, maintaining and strengthening local distinctiveness and sense of place.	0	LT	P	The policy allows for the provision of essential new housing in the countryside but does not identify specific sites. The approach has the potential to impact upon the landscape and townscapes, however the impacts are unclear as the policy does not directly refer to the specific site locations. Development, however, is likely to be small scale and as such neutral.
9. To protect, manage and where possible enhance the historic environment and their settings including addressing heritage at risk.	0	LT	Р	The policy allows for the provision of essential new housing in the countryside but does not identify specific sites. The approach has the potential to impact upon the historic environment, however, the impacts are unclear but likely to be neutral as any development is limited to that which is needed and is likely to be small scale in nature.
10. To maintain and improve the quality of where people live and the quality of life of the population by promoting healthy lifestyles and access to services, facilities and opportunities that promote engagement and a healthy lifestyle (including open space), including reducing deprivation and inequality.	++	ST	Р	The policy is likely to bring positive benefits to specific key workers including that of Rural Workers.
11. To reduce crime and the fear of crime.	N/A	N/A	N/A	
12. To ensure that everyone has the opportunity of a good quality, suitable and affordable home to meet their needs.	++	ST	Р	The policy is likely to bring positive benefits to those that need to locate next to work related activities.
13. To encourage sustainable economic development and education/skills training covering a range of sectors and skill levels to improve employment opportunities for residents.	N/A	N/A	N/A	
14. To encourage investment.	+	ST	Р	The policy approach is likely to improve investment opportunities in rural communities.
15. To maintain and enhance town centres.	0	LT	Р	The approach is likely to have no effect on town centres
16. To reduce the need to travel and to promote the use of sustainable transport.	0	MT- LT	Р	The policy is supportive of more dispersed growth however has positive benefits of living on site.

Potential Mitigation Measures: The policy approach seeks to minimise impact on the loss of agricultural land by ensuring that the policy only addresses essential need.

#### Policy HOU 5 Gypsy, Traveller & Travelling Showpeople's Accommodation

	SA	SA	SA	SA	SA	SA	SA	SA	SA	SA	SA	SA	SA	SA	SA	SA
	1	2	3	4	5	6	7	8	9	10	11	12	13	14	15	16
Preferred Option	-	n/a	0	?	?	?	n/a	+	?	+	+	+	n/a	+	n/a	0
Alternative Option HOU 5A	-	n/a	0	?	?	?	n/a	?	,	-	+	-	n/a	+	n/a	?

Comment: The preferred approach scores well against the relevant social objectives. The approach takes into consideration local circumstances and the nature and level of need over the plan period setting a criteria based approach for the assessment of applications ensuring that sites are well related to services and proposals minimise adverse effects. The approach allows for the expansion of existing sites and or modest growth to address newly arising needs at a point in time. The alternative approach of seeking allocations provides uncertainty at this time and may not address the overall needs of the dispersed family units in the District. Such an approach may lead to dispersed locations and a splintering of family groups and not meet the needs of specific family groups already resident in the District. As such the approach scores negatively on some objectives while uncertainty may arise, in relation to others.

SA objective	Effect	Timescale ST/MT/LT	Permanence T/P	Comments
1. To promote the efficient use of land, minimise the loss of undeveloped land, optimise the use of previously developed land (PDL), buildings and existing infrastructure and protect the most valuable agricultural land.	-	ST	P	The policy directs growth to sites outside settlement boundaries. These will principally be greenfield in nature.
2. To minimise waste generation and avoid the sterilisation of mineral resources.	N/A	N/A	N/A	
3. To limit water consumption to the capacity of natural processes and storage systems and to maintain and enhance water quality and quantity.	0	MT	P	The location and type of site, whether it be for an individual family or a transit use will be specific to the applications.
4. To continue to reduce contributions to climate change and mitigate and adapt against it and its effects.	ş	N/A	N/A	Compatibility with this objective will depend on location. New sites on the edge of settlements are likely to increase reliance on cars and greenfield gas emissions. The level of impact will depend on the number of sites and locations.
5. To minimise pollution and to remediate contaminated land.	?	MT	Р	All new sites will create some pollution. The policy allows development on PDL as well as greenfield. The effects are uncertain.
6. To protect and enhance the areas' biodiversity and geodiversity assets (protected and unprotected species and designated and non-designated sites).	?	N/A	P	The exact impact depends on the location of any new site. The proposed policy does not make any reference to considerations for these objectives.

7. To increase the provision of green infrastructure.	N/A	N/A	N/A	
8. To protect, manage and where possible enhance the special qualities of the areas' landscapes, townscapes and seascapes (designated and non-designated) and their settings, maintaining and strengthening local distinctiveness and sense of place.	+	MT	P	The policy refers to the need to minimise landscape impacts. The impact will be site specific.
9. To protect, manage and where possible enhance the historic environment and their settings including addressing heritage at risk.	Ş	МТ	Р	The policy approach makes no reference to the consideration of historic environment.
10. To maintain and improve the quality of where people live and the quality of life of the population by promoting healthy lifestyles and access to services, facilities and opportunities that promote engagement and a healthy lifestyle (including open space), including reducing deprivation and inequality.	+	ST-MT	P	The policy is addressing the specific needs of Gypsies and Travellers on a case by case basis. The approach supports the consideration of neighbours and amenity.
11. To reduce crime and the fear of crime.	+	МТ	Р	Providing for adequate provision of sites should limit the need and occurrence of unauthorised encampments. As such the policy scores positive against this objective.
12. To ensure that everyone has the opportunity of a good quality, suitable and affordable home to meet their needs.	+	MT	Р	The policy is supportive of applicants seeking to address their own needs through the application process. As such a clear policy direction is provided to ensure all groups have access to appropriate housing to meet their needs. The approach allows for the expansion of existing sites and or modest growth to address newly arising needs at a point in time.
13. To encourage sustainable economic development and education/skills training covering a range of sectors and skill levels to improve employment opportunities for residents.	N/A	N/A	N/A	
14. To encourage investment.	+	MT	Р	The policy approach provides the framework for appropriate investment.
15. To maintain and enhance town centres.	N/A	N/A	N/A	
16. To reduce the need to travel and to promote the use of sustainable transport.	0	N/A	N/A	The policy steers appropriate development to locations outside, but closely related to settlements, and as such is likely to encourage reliance on private vehicle use. The effects are

		likely to be neutral given the nomadic
		preferences of this group.

Potential Mitigation Measures: To mitigate the reliance on greenfield sites the policy could consider including a reference to utilisation of brownfield sites.

#### Policy HOU 6 Replacement Dwellings, Extensions & Annexed Accommodation

	SA	SA	SA	SA	SA	SA	SA	SA	SA	SA						
	1	2	3	4	5	6	7	8	9	10	11	12	13	14	15	16
Preferred Option	+	0	0	0	0	0	n/a	+	?	+	n/a	+	n/a	n/a	n/a	n/a
Alternative Option HOU 6A	+	~	?	0	0	0	n/a	-	-	?	n/a	+	n/a	n/a	n/a	n/a
Alternative Option HOU 6B	+	0	?	0	0	?	n/a	+	?	+	n/a	+	n/a	n/a	n/a	n/a

Comment: The preferred option results in more positive effects against the relevant objectives when compared to the alternative options. The preferred policy approach seeks to control the potential negative impacts of such development whilst allowing for individual site circumstances to be considered. This approach provides a framework for judging these types of development in all locations. There are a wide range of situations where extension and replacement dwellings may be proposed and any policy needs to be sufficiently flexible to allow for individual circumstance to be considered. The use of fixed % or proportions within policies would not allow for the individual merits of proposals to be taken into account. The size of an existing building on a site is only one of a number of factors to be taken into account. A more flexible approach which is focused on the potential impacts of development rather than a specific size limit is favoured and would allow for each proposal to be assessed on its individual merits.

SA objective	Effect	Timescale	Permanence	Comments
		ST/MT/LT	T/P	
1. To promote the efficient use of land, minimise the loss of undeveloped land, optimise the use of previously developed land (PDL), buildings and existing infrastructure and protect the most valuable agricultural land.	+	ST	Р	The policy involves the replacement of existing dwellings and appropriate extensions. In doing so this policy has a positive effect on the efficient use of land and potentially reduces pressure for new land.
2. To minimise waste generation and avoid the sterilisation of mineral resources.	0	ST	Р	All development will create waste however by facilitating the extension and replacement of dwellings it minimises the waste generation when compared to a new development.
3. To limit water consumption to the capacity of natural processes and storage systems and to maintain and enhance water quality and quantity.	0	N/A	N/A	The policy does not create a new dwelling. The effects on water consumption are neutral.
4. To continue to reduce contributions to climate change and mitigate and adapt against it and its effects.	0	LT	Р	The policy facilitates replacement and or enlargement of existing dwellings as such it is expected to have a neutral effect.

5. To minimise pollution and to remediate contaminated land.	0	N/A	N/A	The policy will see expansion / replacement on an existing plot so will not materially increase pollution or remediate contamination. The effects are neutral.
6. To protect and enhance the areas' biodiversity and geodiversity assets (protected and unprotected species and designated and non-designated sites).	0	N/A	N/A	No effects, as the policy will not see the creation of a new dwelling outside the existing plot.
7. To increase the provision of green infrastructure.	N/A	N/A	N/A	
8. To protect, manage and where possible enhance the special qualities of the areas' landscapes, townscapes and seascapes (designated and non-designated) and their settings, maintaining and strengthening local distinctiveness and sense of place.	+	ST	P	Well-designed buildings can have a positive effect on the landscape and townscape. The policy includes consideration of landscape and character.
9. To protect, manage and where possible enhance the historic environment and their settings including addressing heritage at risk.	?	ST	Р	The loss / replacement of dwellings, especially those of smaller more traditional properties, impacts on the objective of managing and enhancing the historic environment. However, the character and built form continues to evolve and more modern designs / contemporary designs can add to the evolution of towns and villages. The approach put forward does however ensure consideration of the prevailing character of the area. Much of this is subjective though and the effects uncertain.
10. To maintain and improve the quality of where people live and the quality of life of the population by promoting healthy lifestyles and access to services, facilities and opportunities that promote engagement and a healthy lifestyle (including open space), including reducing deprivation and inequality.	+	ST	P	By allowing existing homes to expand and provide for annexed accommodation, the policy allows for improvement in the quality of peoples / family lives.
11. To reduce crime and the fear of crime.	N/A	N/A	N/A	
12. To ensure that everyone has the opportunity of a good quality, suitable and affordable home to meet their needs.	+	ST	P	By allowing existing homes to expand and provide for annexed accommodation, the policy allows for improvement in the quality of peoples / family lives.
13. To encourage sustainable economic development and education/skills training covering a range of sectors and skill levels to improve employment	N/A	N/A	N/A	

opportunities for residents.									
14. To encourage investment.	N/A	N/A	N/A						
15. To maintain and enhance town centres.	N/A	N/A	N/A						
16. To reduce the need to travel and to promote the use of sustainable transport.	N/A	N/A	N/A						
Potential Mitigation Measures: No mitigation is identified.									

# Policy HOU 7 Re-use of Rural Buildings in the Countryside

	SA	SA	SA	SA	SA	SA	SA	SA	SA	SA						
	1	2	3	4	5	6	7	8	9	10	11	12	13	14	15	16
Preferred Option	+	0	0	?	0	0	n/a	ı	+	+	n/a	+	+	+	n/a	1
Alternative Option HOU 7A	-	-	0	?	-	0	n/a	1	-	-	n/a	-	-	-	n/a	+

Comment: The preferred approach scores well against the relevant objectives. By introducing a policy there are enhanced social and economic benefits in terms of increasing people's access to rural accommodation and employment. The preferred approach takes into consideration the rural nature of the District. The alternative approach seeks to restrict the opportunities for conversion and re use and although it would allow for some re use of buildings is a missed opportunity to have a locally informed policy that positively reflects the rural nature of the District and the key sustainability objectives. It is recognised however that the degree of impact will depend on the content and scope of proposals in conjunction with national policy and guidance.

SA objective	Effect	Timescale	Permanence	Comments
		ST/MT/LT	T/P	
1. To promote the efficient use of land, minimise the loss of undeveloped land, optimise the use of previously developed land (PDL), buildings and existing infrastructure and protect the most valuable agricultural land.	+	ST	Р	This policy allows for the re-use of suitable existing buildings for alternative uses including the conversion of buildings to dwellings and as such is a positive influence on the use of land.
2. To minimise waste generation and avoid the sterilisation of mineral resources.	0	ST	Р	All development will create waste, however by facilitating the re-use of buildings it minimises the waste generation when compared to a new development.
3. To limit water consumption to the capacity of natural processes and storage systems and to maintain and enhance water quality and quantity.	0	N/A	N/A	The effects on water consumption are neutral.
4. To continue to reduce contributions to climate change and mitigate and adapt against it and its effects.	?	LT	Р	Compatibility with this objective will depend on location. Development in the countryside could lead to more reliance on the private car in relation to some types of development. Overall

				the effects remain uncertain
5. To minimise pollution and to remediate contaminated land.	0	N/A	N/A	The policy will see expansion / replacement on an existing plot so will not materially increase pollution or remediate contamination. The effects are neutral.
6. To protect and enhance the areas' biodiversity and geodiversity assets (protected and unprotected species and designated and non-designated sites).	0	ST	P	Agricultural and other redundant buildings often provide important habitats for protected and priority habitats. Ecological surveys are required as part of the approach in order for an informed approach to be made. The approach includes consideration of affected species and adheres to the mitigation hierarchy to minimise harm and maximise benefits for biodiversity.
7. To increase the provision of green infrastructure.	N/A	N/A	N/A	
8. To protect, manage and where possible enhance the special qualities of the areas' landscapes, townscapes and seascapes (designated and non-designated) and their settings, maintaining and strengthening local distinctiveness and sense of place.		ST	P	The approach could introduce residential development into the countryside and as such could impact on the wider landscape through the introduction of domestic paraphernalia.
9. To protect, manage and where possible enhance the historic environment and their settings including addressing heritage at risk.	+	ST	P	The approach seeks to preserve and enhance the character and appearance of the building.
10. To maintain and improve the quality of where people live and the quality of life of the population by promoting healthy lifestyles and access to services, facilities and opportunities that promote engagement and a healthy lifestyle (including open space), including reducing deprivation and inequality.	+	ST	P	By allowing for the re-use of existing buildings the approach allows for the improvement in quality of life.
11. To reduce crime and the fear of crime.	N/A	N/A	N/A	
12. To ensure that everyone has the opportunity of a good quality, suitable and affordable home to meet their needs.	+	ST	P	The approach sets a clear policy approach in order to ensure all groups have access to appropriate housing to meet their needs.
13. To encourage sustainable economic development and education/skills training covering a range of sectors and skill levels to improve employment opportunities for residents.	+	ST	P	The policy seeks to bring vacant buildings or buildings no longer required for their former use back into use. This could be both commercial and or residential. As such the approach could increase the employment base and access to jobs across the District

14. To encourage investment.	+	ST	Р	The approach has the effect of encouraging investment into the District.
15. To maintain and enhance town centres.	N/A	N/A	Р	
16. To reduce the need to travel and to promote the use of sustainable transport.	-	ST	Р	The policy is supportive of more dispersed growth and as such may increase reliance on private transport.

Potential Mitigation Measures: An ecological report informed by sufficient seasonal surveys should be submitted. The policy is identified as having a likely adverse effect on two indicators. In terms of mitigation, proposals should seek to ensure suitable landscaping is incorporated into any scheme.

#### Policy HOU 8 Accessible & Adaptable Homes

	SA	SA	SA	SA	SA	SA	SA	SA	SA	SA	SA	SA	SA	SA	SA	SA
	1	2	3	4	5	6	7	8	9	10	11	12	13	14	15	16
Preferred Option	0	n/a	++	n/a	++	0/+	0	0	n/a							
Alternative Option HOU 8A	0	n/a		n/a		0	0	0	n/a							

Comment: With the population of North Norfolk aging rapidly, the above average concentration of those over 65 and the historic deficit of accessible and adaptable properties the preferred approach scores well against the relevant objectives. The approach has the potential to increase the proportion of housing stock across the District that could be considered accessible and adaptable, thus directly address the demographic needs. Not introducing a policy would be missed opportunity to have a locally informed policy that reflects the principles of the NPPF. It would result in less clear local decision making which would have a negative impact on the Plan's sustainability objectives.

SA objective	Effect	Timescale	Permanence	Comments
		ST/MT/LT	T/P	
1. To promote the efficient use of land, minimise the loss of undeveloped land, optimise the use of previously developed land (PDL), buildings and existing infrastructure and protect the most valuable agricultural land.	0	ST	P	The policy approach is to ensure the right type and quality of dwellings are built.
To minimise waste generation and avoid the sterilisation of mineral resources.	N/A	N/A	N/A	
3. To limit water consumption to the capacity of natural processes and storage systems and to maintain and enhance water quality and quantity.	N/A	N/A	N/A	
4. To continue to reduce contributions to climate change and mitigate and adapt against it and its effects.	N/A	N/A	N/A	

5. To minimise pollution and to remediate contaminated land.	N/A	N/A	N/A	
6. To protect and enhance the areas' biodiversity and geodiversity assets (protected and unprotected species and designated and non-designated sites).	N/A	N/A	N/A	
7. To increase the provision of green infrastructure.	N/A	N/A	N/A	
8. To protect, manage and where possible enhance the special qualities of the areas' landscapes, townscapes and seascapes (designated and non-designated) and their settings, maintaining and strengthening local distinctiveness and sense of place.	N/A	N/A	N/A	
9. To protect, manage and where possible enhance the historic environment and their settings including addressing heritage at risk.	N/A	N/A	N/A	
10. To maintain and improve the quality of where people live and the quality of life of the population by promoting healthy lifestyles and access to services, facilities and opportunities that promote engagement and a healthy lifestyle (including open space), including reducing deprivation and inequality.	++	ST	P	The policy directly seeks to address the housing needs of the District ensuring that the appropriate dwellings are built and that they are accessible and adaptable to meet the aging population people's needs. There is a historic deficit across all tenures and the population is aging. 39% of the population is projected to be over the age of 65 by 2036 with the over 80s increasing at the fastest rate. There will be an increase of 40% in the number of older people living on their own.
11. To reduce crime and the fear of crime.	N/A	N/A	N/A	
12. To ensure that everyone has the opportunity of a good quality, suitable and affordable home to meet their needs.	++	ST	P	The District has a historical deficit of accessible and adaptable properties and a rapidly aging population well above national averages. 39% of the population will be over 65 by the end of the Plan. The proportion of over 80s is projected to rise from 9% to 44.6% .The policy directly seeks to address the housing needs of the District ensuring that the appropriate dwellings are built and that future adaptation is more readily possible and affordable.
13. To encourage sustainable economic development and education/skills training covering a range of sectors and skill levels to improve employment opportunities for residents.	0/+	МТ	P	The policy has a positive effect by enabling greater accessibility for longer.

14. To encourage investment.	0	ST	N/A	The policy approach encourages investment to focus on the specific needs of the District.
15. To maintain and enhance town centres.	0	МТ	N/A	The policy allows people to stay in their homes longer, ensuring a wide variety of people's needs will support and enhance the vitality of town centres.
16. To reduce the need to travel and to promote the use of sustainable transport.	N/A	N/A	N/A	

Potential Mitigation Measures: The approach scores well against the relevant social objectives as such there is no requirement for any mitigation.

#### **Policy HOU 9 Minimum Space Standards**

	SA	SA	SA	SA	SA	SA	SA	SA	SA	SA	SA	SA	SA	SA	SA	SA
	1	2	3	4	5	6	7	8	9	10	11	12	13	14	15	16
Preferred Option	0	n/a	++	n/a	++	n/a	?	n/a	n/a							
Alternative Option HOU 9A	0	n/a		n/a		n/a	,	n/a	n/a							

Comment: The approach scores well against the relevant social objectives. The preferred approach enables the Council to seek to address the housing needs of the District's population. The size and layout of new dwellings have an important influence on health and wellbeing as well as future adaptability with the aging population in North Norfolk. Not introducing the optional minimum standards would not allow the Council to seek to meet the growing social & wellbeing needs of the population nor would it positively address housing needs of the market or redress the current under delivery of houses that meet the national space standards in the types of tenures which are most required in the District.

SA objective	Effect	Timescale	Permanence	Comments
		ST/MT/LT	T/P	
1. To promote the efficient use of land, minimise the loss of undeveloped land, optimise the use of previously developed land (PDL), buildings and existing infrastructure and protect the most valuable agricultural land.	0	ST	Р	The policy does not direct growth to a particular location, but seeks the appropriate design and size of dwellings to meet people's needs. 69% of dwellings currently meet or exceed the national space standard for total area, with many larger dwellings significantly in excess of the standards. Ensuring that all house sizes, including those smaller and more typically required, are built to the required standard would result in no net loss in land.
2. To minimise waste generation and avoid the sterilisation of mineral resources.	N/A	N/A	N/A	
3. To limit water consumption to the capacity of natural processes and storage systems and to maintain and enhance water quality and quantity.	N/A	N/A	N/A	

4. To continue to reduce contributions to climate change and mitigate and adapt against it and its effects.	N/A	N/A	N/A	
5. To minimise pollution and to remediate contaminated land.	N/A	N/A	N/A	
6. To protect and enhance the areas' biodiversity and geodiversity assets (protected and unprotected species and designated and non-designated sites).	N/A	N/A	N/A	
7. To increase the provision of green infrastructure.	N/A	N/A	N/A	
8. To protect, manage and where possible enhance the special qualities of the areas' landscapes, townscapes and seascapes (designated and non-designated) and their settings, maintaining and strengthening local distinctiveness and sense of place.	N/A	N/A	N/A	
9. To protect, manage and where possible enhance the historic environment and their settings including addressing heritage at risk.	N/A	N/A	N/A	
10. To maintain and improve the quality of where people live and the quality of life of the population by promoting healthy lifestyles and access to services, facilities and opportunities that promote engagement and a healthy lifestyle (including open space), including reducing deprivation and inequality.	++	ST	Р	In seeking best practice and evoking national standards for adequate internal room sizes and storage space from all development the policy sets a positive approach against this objective. Currently only 58% of swelling recently built meet one or more of the standards. The approach would also help address the requirement for adaptable and accessible properties.
11. To reduce crime and the fear of crime.	N/A	N/A	N/A	
12. To ensure that everyone has the opportunity of a good quality, suitable and affordable home to meet their needs.	++	ST	P	In seeking best practice and evoking national standards for adequate internal sizes and storage space from all development the policy sets a positive approach against this objective.
13. To encourage sustainable economic development and education/skills training covering a range of sectors and skill levels to improve employment opportunities for residents.	N/A	N/A	N/A	

14. To encourage investment.	?	LT	Р	The approach of introducing the standards could reduce risk in the market place as the products would be more attuned to home buyers' general aspirations.
15. To maintain and enhance town centres.	N/A	N/A	N/A	
16. To reduce the need to travel and to promote the use of sustainable transport.	N/A	N/A	N/A	

#### **Policy HOU 10 Water Efficiency**

	SA	SA	SA	SA	SA	SA	SA	SA	SA	SA	SA	SA	SA	SA	SA	SA
	1	2	3	4	5	6	7	8	9	10	11	12	13	14	15	16
Preferred Option	n/a	++	++	++	n/a	n/a	n/a	n/a	n/a	+	n/a	n/a	n/a	0	n/a	n/a
Alternative Option HOU 10A	n/a				n/a	n/a	n/a	n/a	n/a	-	n/a	n/a	n/a	0	n/a	n/a

Comment: The preferred approach scores well against the relevant objectives. The District and wider Anglian Water River basin is classed as an area of serious water stress. The introduction of demand management and water efficiency proposals meets clear social and environmental objectives. The alternative approach would not allow the Council to introduce measures that affect the long term resilience to climate change and would directly impact on people's quality of life in the long term.

SA objective	Effect	Timescale	Permanence	Comments
		ST/MT/LT	T/P	
1. To promote the efficient use of land, minimise the loss of undeveloped land, optimise the use of previously developed land (PDL), buildings and existing infrastructure and protect the most valuable agricultural land.	N/A	N/A	N/A	
2. To minimise waste generation and avoid the sterilisation of mineral resources.	++	MT-LT	Р	The District is an area of water stress with a worsening supply / demand balance. The policy sets a proactive approach to support greater resilience of the water supply. Beyond 2025 population growth and climate change cause the supply / demand deficit to increase. The policy approach sets the most stringent allowance allowed in planning and allows for additional lower options, building in greater resilience into the demand and as such sets a positive framework against this objective.
3. To limit water consumption to the capacity of natural processes	++	ST	Р	The District is an area of water stress with a worsening supply / demand balance. The policy
and storage systems and to				approach sets a proactive approach to support
maintain and enhance water				greater resilience of the water supply. Beyond

quality and quantity.				2025 population growth and climate change cause the supply / demand deficit to increase.
				The policy approach sets the most stringent allowance allowed in planning and allows for additional lower options building in greater resilience into the demand.
4. To continue to reduce contributions to climate change and mitigate and adapt against it and its effects.	++	ST	Р	The approach seeks to reduce water consumption to 110lpppd and sets a framework for developers to adopt lower thresholds than can be allowed through planning policy in line with Anglian Water. As such it seeks to adapt and mitigate the effects of climate change.
5. To minimise pollution and to remediate contaminated land.	N/A	N/A	N/A	
6. To protect and enhance the areas' biodiversity and geodiversity assets (protected and unprotected species and designated and non-designated sites).	N/A	N/A	N/A	
7. To increase the provision of green infrastructure.	N/A	N/A	N/A	
8. To protect, manage and where possible enhance the special qualities of the areas' landscapes, townscapes and seascapes (designated and non-designated) and their settings, maintaining and strengthening local distinctiveness and sense of place.	N/A	N/A	N/A	
9. To protect, manage and where possible enhance the historic environment and their settings including addressing heritage at risk.	N/A	N/A	N/A	
10. To maintain and improve the quality of where people live and the quality of life of the population by promoting healthy lifestyles and access to services, facilities and opportunities that promote engagement and a healthy lifestyle (including open space), including reducing deprivation and inequality.	+	LT	P	With a projected worsening supply demand deficit after 2025 the approach seeks to improve water resilience in development and ensure resource in the long term is conserved as much as practically possible within the confines of national planning policy.
11. To reduce crime and the fear of crime.	N/A	N/A	N/A	
12. To ensure that everyone has the opportunity of a good quality, suitable and affordable home to	N/A	N/A	N/A	

meet their needs.				
13. To encourage sustainable economic development and education/skills training covering a range of sectors and skill levels to improve employment opportunities for residents.	N/A	N/A	N/A	
14. To encourage investment.	0	LT	Р	Encourages appropriate investment.
15. To maintain and enhance town centres.	N/A	N/A	N/A	
16. To reduce the need to travel and to promote the use of sustainable transport.	N/A	N/A	N/A	

# Policy HOU 11 Sustainable Construction, Energy Efficiency & Carbon Reduction

	SA 1	SA 2	SA 3	SA 4	SA 5	SA 6	SA 7	SA 8	SA 9	SA 10	SA 11	SA 12	SA 13	SA 14	SA 15	SA 16
Preferred Option	n/a	+	+	++	n/a	~	n/a	n/a	n/a	++	n/a	+	n/a	0	n/a	n/a
Alternative Option HOU 11A	n/a	0	0	?	n/a	?	n/a	n/a	n/a	0	n/a	0	n/a	0	n/a	n/a

Comment: The preferred approach scores well against the relevant environmental and social objectives. The alternative approach maintains the status quo and would result in a policy gap. It would not enable the Council to apply a positive strategy that accords with the sustainability objectives or be able to apply a protocol or a clear decision making framework with regard to this policy area.

SA objective	Effect	Timescale	Permanence	Comments
		ST/MT/LT	T/P	
1. To promote the efficient use of land, minimise the loss of undeveloped land, optimise the use of previously developed land (PDL), buildings and existing infrastructure and protect the most valuable agricultural land.	N/A	N/A	N/A	
2. To minimise waste generation and avoid the sterilisation of mineral resources.	+	MT	P	The policy requires that a sustainability statement accompanies development, setting out how proposals seek to address climate change including minimising energy uses.
3. To limit water consumption to the capacity of natural processes and storage systems and to maintain and enhance water quality and quantity	+	ST	Р	The policy requires that a sustainability statement accompanies development, setting out how proposals seek to address climate change including minimising energy uses and also include measures for water efficiency.

4. To continue to reduce contributions to climate change and mitigate and adapt against it and its effects.	++	ST	P	The policy sets a positive framework to mitigate and adapt to climate change and to move towards a low carbon future in building construction and more energy efficient buildings that accords with national policy and guidance contained in the March 2015 Written Ministerial Statement.
5. To minimise pollution and to remediate contaminated land.	N/A	N/A	N/A	
6. To protect and enhance the areas' biodiversity and geodiversity assets (protected and unprotected species and designated and non-designated sites).	~	МТ	Р	The implementation of the energy hierarchy; prioritising the use of design and energy efficient measures, could have a localised positive effect on biodiversity by appropriate use of trees / shading and incorporation of measures such as green roofs.
7. To increase the provision of green infrastructure.	N/A	N/A	N/A	
8. To protect, manage and where possible enhance the special qualities of the areas' landscapes, townscapes and seascapes (designated and non-designated) and their settings, maintaining and strengthening local distinctiveness and sense of place.	N/A	N/A	N/A	
9. To protect, manage and where possible enhance the historic environment and their settings including addressing heritage at risk.	N/A	N/A	N/A	
10. To maintain and improve the quality of where people live and the quality of life of the population by promoting healthy lifestyles and access to services, facilities and opportunities that promote engagement and a healthy lifestyle (including open space), including reducing deprivation and inequality.	++	LT	P	The approach seeks resilience in development to ensure developments incorporate appropriate measures during construction and in the use of, in order to reduce reliance on finite resources and provide higher quality housing for all.
11. To reduce crime and the fear of crime.	N/A	N/A	N/A	
12. To ensure that everyone has the opportunity of a good quality, suitable and affordable home to meet their needs.	+	ST	P	The approach seeks resilience in development to ensure developments incorporate appropriate measures during construction and in the use of, in order to reduce reliance on finite resources and provide higher quality housing for all. In doing so, more energy efficient buildings will benefit all and the environment.

13. To encourage sustainable economic development and education/skills training covering a range of sectors and skill levels to improve employment opportunities for residents.	N/A	N/A	N/A	
14. To encourage investment.	0	LT	Р	Encourages appropriate investment.
15. To maintain and enhance town centres.	N/A	N/A	N/A	
16. To reduce the need to travel and to promote the use of sustainable transport.	N/A	N/A	N/A	

# **Economic Policies**

# **Policy ECN 1 Employment Land**

	SA 1	SA 2	SA 3	SA 4	SA 5	SA 6	SA 7	SA 8	SA 9	SA 10	SA 11	SA 12	SA 13	SA 14	SA 15	SA 16
Preferred Option	~	n/a	-/?	?	n/a	n/a	n/a	n/a	n/a	+	n/a	n/a	++	++	+	+
Alternative Option ECN 1A	-	n/a	1	?	n/a	n/a	n/a	n/a	n/a	2	n/a	n/a	1	2	+	-
Alternative Option ECN 1B	~	n/a	-	?	n/a	n/a	n/a	n/a	n/a	-	n/a	n/a	1		1	-

Comment: The preferred approach would bring enhanced economic benefits by setting out a clear economic strategy to meet anticipated need over the plan period. The alternative options would have negative effects with the added risk of discouraging economic growth, encouraging dispersed growth and would introduce increased risk of non-delivery.

SA objective	Effect	Timescale	Permanence	Comments
		ST/MT/LT	T/P	
1. To promote the efficient use of land, minimise the loss of undeveloped land, optimise the use of previously developed land (PDL), buildings and existing infrastructure and protect the most valuable agricultural land.	~	ST	P	Reserving land specifically for employment uses may put some additional pressure on the release of undeveloped land and agricultural land for other development types. The approach includes retaining existing designated employment land and carries forward any remaining areas not built out for future employment use and therefore promotes the re-use of PDL.
2. To minimise waste generation and avoid the sterilisation of mineral resources.	N/A	N/A	N/A	
3. To limit water consumption to the capacity of natural processes and storage systems and to maintain and enhance water quality and quantity.	-/?	MT	P	All new development will have an impact on water consumption. The policy will have a long term impact on water supply as it allocates for growth and facilitates demand. The specific impacts are dependent on a number of parameters, not least the effective use and management of available resources, WWT capacity, network capacity and associated investment as well as site specific factors and the design and landscaping proposed as well as the employment type proposed. The Anglian Water Resource Management Plan (2019) does identify sufficient supply to accommodate growth in the plan period, however once the impacts from climate change, and increased resilience measures are taken into account the management plan shows a deteriorating baseline supply / demand balance resulting in a small combined water deficit across the Norfolk Coast Water Resource Zone which drives investment from Anglian Water. The approach is one of facilitating growth, although what type remains uncertain, nevertheless is likely to have

				an adverse effect on water supply.
4. To continue to reduce contributions to climate change and mitigate and adapt against it and its effects.	?	ST-LT	Р	The impact of this approach is uncertain as although there is no specific reference to climate change the approach does largely direct employment land use to the towns and larger villages and existing designated employment sites, thereby minimising travel to work distances and the associated greenhouse gas emissions.
5. To minimise pollution and to remediate contaminated land.	N/A	N/A	N/A	
6. To protect and enhance the areas' biodiversity and geodiversity assets (protected and unprotected species and designated and non-designated sites).	N/A	N/A	N/A	
7. To increase the provision of green infrastructure.	N/A	N/A	N/A	
8. To protect, manage and where possible enhance the special qualities of the areas' landscapes, townscapes and seascapes (designated and non-designated) and their settings, maintaining and strengthening local distinctiveness and sense of place.	N/A	N/A	N/A	
9. To protect, manage and where possible enhance the historic environment and their settings including addressing heritage at risk.	N/A	N/A	N/A	
10. To maintain and improve the quality of where people live and the quality of life of the population by promoting healthy lifestyles and access to services, facilities and opportunities that promote engagement and a healthy lifestyle (including open space), including reducing deprivation and inequality.	+	ST	P	This approach seeks to ensure adequate land is available to cater for employment needs of the District which could have a positive impact towards the reduction of deprivation and inequality and the supply of land to facilitate employment growth. Allocating land helps to broaden the economic base and provide opportunities for all.
11. To reduce crime and the fear of crime.	N/A	N/A	N/A	
12. To ensure that everyone has the opportunity of a good quality, suitable and affordable home to meet their needs.	N/A	N/A	N/A	
13. To encourage sustainable economic development and	++	ST-LT	Р	This approach seeks to ensure a sufficient quantity of land is reserved for employment

education/skills training covering a range of sectors and skill levels to improve employment opportunities for residents.				generating developments across the District, with a significant proportion directed to the towns and larger villages. The distribution reflects the principles of sustainable development and will deliver flexibility and choice to meet current and future demand.
14. To encourage investment.	++	ST-LT	Р	The approach ensures certainty regarding locations considered acceptable for employment uses and reserves land to cater for future needs, thereby providing reduced risk for prospective investors.
15. To maintain and enhance town centres.	+	ST-LT	Р	Allocating and reserving land for employment uses only could help ensure that retail and other town centre uses are retained within town centres thereby supporting the vitality and viability of those centres.
16. To reduce the need to travel and to promote the use of sustainable transport.	+	LT	P	The distribution reflects the principles of sustainable development by directing the majority of employment uses to the main towns and larger villages. This approach should minimise the need to travel as employment uses will be located in those areas that are more likely to be reached by sustainable transport means.

# Policy ECN 2 Employment Areas, Enterprise Zones & Former Airbases

	SA	SA	SA	SA	SA	SA	SA	SA	SA	SA	SA	SA	SA	SA	SA	SA
	1	2	3	4	5	6	7	8	9	10	11	12	13	14	15	16
Preferred Option	+	n/a	n/a	?	+	n/a	n/a	+	+	+	n/a	n/a	++	++	+	~
·																
Alternative Option ECN 2A	-	n/a	n/a	?	?	n/a	n/a	?	?	-	n/a	n/a	?	?	?	-
·			·			,	,					·				

Comment: The preferred approach provides a clear decision making framework bringing positive effects in relation to the economic, social and environmental objectives. The alternative option of relying on the NPPF does not allow decisions to be informed by local priorities which will result in uncertainty and negative effects when compared with the preferred approach.

SA objective	Effect	Timescale	Permanence	Comments
		ST/MT/LT	T/P	
1. To promote the efficient use of land, minimise the loss of undeveloped land, optimise the use of previously developed land (PDL), buildings and existing infrastructure and protect the most valuable agricultural land.	+	ST	P	Reserving land specifically for employment uses may put some additional pressure on the release of undeveloped land and agricultural land for other development types. The approach includes reserving land for employment that has already been developed for this purpose and promotes re-use of PDL (buildings) at former airbase sites.

2. To minimise waste generation and avoid the sterilisation of mineral resources.	N/A	N/A	N/A	
3. To limit water consumption to the capacity of natural processes and storage systems and to maintain and enhance water quality and quantity.	N/A	N/A	N/A	
4. To continue to reduce contributions to climate change and mitigate and adapt against it and its effects.	?	ST-LT	P	The impact of this approach is uncertain as although there is no specific reference to climate change, the approach, due to the distribution of employment areas, ensures the majority of employment opportunities will be located within or adjacent the towns and larger villages thereby minimising travel to work distances and the associated greenhouse gas emissions.
5. To minimise pollution and to remediate contaminated land.	+	ST-LT	P	The approach seeks to ensure that there are no significant detrimental health impacts, by virtue of increased levels of noise, odour, emissions or dust and light pollution, introduced by the accommodation of new employment development. In addition, the proposal seeks to direct less acceptable forms of employment use to a specific location thereby minimising the overall impact of pollution generation. The approach does not address remediation of contaminated land.
6. To protect and enhance the areas' biodiversity and geodiversity assets (protected and unprotected species and designated and non-designated sites).	N/A	N/A	N/A	
7. To increase the provision of green infrastructure.	N/A	N/A	N/A	
8. To protect, manage and where possible enhance the special qualities of the areas' landscapes, townscapes and seascapes (designated and non-designated) and their settings, maintaining and strengthening local distinctiveness and sense of place.	+	LT	P	The approach seeks to ensure that employment development is of a scale and appearance that is compatible with the character of the surroundings including landscape, thereby offering protection and having a likely positive effect in relation to this objective.
9. To protect, manage and where possible enhance the historic environment and their settings including addressing heritage at risk.	+	LT	P	The approach does not specifically reference the historic environment but does seek to ensure that employment development is of a scale and appearance that is compatible with the character of the surroundings thereby offering indirect protection to the historic environment.
10. To maintain and improve the quality of where people live and	+	LT	Р	This approach seeks to ensure that land identified for employment uses is protected for

the quality of life of the population by promoting healthy lifestyles and access to services, facilities and opportunities that promote engagement and a healthy lifestyle (including open space), including reducing deprivation and inequality.				that purpose and used in a flexible manner. This approach could have a positive impact on the reduction of deprivation and inequality by ensuring that land suitable for employment usage is not lost to other uses that may not address deprivation and inequality. The policy approach identifies sites throughout the District, in association with main residential areas and addresses potential development on former airbase sites.
11. To reduce crime and the fear of crime.	N/A	N/A	N/A	
12. To ensure that everyone has the opportunity of a good quality, suitable and affordable home to meet their needs.	N/A	N/A	N/A	
13. To encourage sustainable economic development and education/skills training covering a range of sectors and skill levels to improve employment opportunities for residents	++	ST-LT	Р	This approach seeks to ensure a sufficient quantity of land is reserved for employment generating developments across the District, with a significant proportion directed to the towns and larger villages. The distribution reflects the principles of sustainable development and will deliver flexibility and choice to meet current and future demand.
14. To encourage investment	++	ST-LT	P	The approach seeks to permit employment generating uses in a flexible manner and provides certainty to those looking to invest.
15. To maintain and enhance town centres	+	ST-LT	P	The approach seeks to ensure that town centre uses are informed first by the sequential test that puts town centres first. As such the approach scores in a positive way against this objective.
16. To reduce the need to travel and to promote the use of sustainable transport.	~	LT	P	This approach supports the reduction in the need to travel as the majority of employment uses will be permitted in those areas that are more likely to be reached by sustainable transport means. However, by allowing re-use of buildings etc. on former airbase sites and within identified enterprise zones the approach may also increase travel to locations not easily reached by sustainable transport means.

# **Policy ECN 3 Employment Development Outside of Employment Areas**

	SA	SA	SA	SA	SA	SA	SA	SA	SA	SA	SA	SA	SA	SA	SA	SA
	1	2	3	4	5	6	7	8	9	10	11	12	13	14	15	16
Preferred Option	++	n/a	n/a	?	?	n/a	n/a	n/a	n/a	+	n/a	n/a	++	++	n/a	~

Alternative Option ECN 3A	?/-	n/a	n/a	?	?	n/a	n/a	n/a	n/a	0	n/a	n/a	0	-	n/a	-

Comment: The preferred approach provides a clear decision making framework bringing positive effects in relation to the relevant economic, social and environmental objectives. The alternative option of relying only on the NPPF would not provide detailed criteria to ensure consistent decision making which will result in uncertainty and negative effects when compared with the preferred approach.

SA objective	Effect	Timescale	Permanence	Comments
		ST/MT/LT	T/P	
1. To promote the efficient use of land, minimise the loss of undeveloped land, optimise the use of previously developed land (PDL), buildings and existing infrastructure and protect the most valuable agricultural land.	++	ST-LT	P	The approach favours the re-use of PDL and where this is not possible the approach requires that strict criteria are met before allowing employment development outside of designated areas, thereby promoting the efficient use of land.
2. To minimise waste generation and avoid the sterilisation of mineral resources.	N/A	N/A	N/A	
3. To limit water consumption to the capacity of natural processes and storage systems and to maintain and enhance water quality and quantity.	N/A	N/A	N/A	
4. To continue to reduce contributions to climate change and mitigate and adapt against it and its effects.	?	LT	P	The impact of this approach is uncertain as it allows for employment generating development to be situated outside of designated areas which could increase travel to work distances but it also requires such development to demonstrate sustainability advantages to locating outside of the designated areas, such as a reduced need to travel. As such the approach could have positive outcomes in relation to climate change, however overall the effects remain uncertain.
5. To minimise pollution and to remediate contaminated land.	?	LT	P	The impact of this approach is uncertain as although it provides opportunities to locate employment uses, which would be detrimental to local amenity, away from sensitive receptors thereby minimising pollution, it does not directly address pollution or remediation of contaminated land.
6. To protect and enhance the areas' biodiversity and geodiversity assets (protected and unprotected species and designated and non-designated sites).	N/A	N/A	N/A	
7. To increase the provision of green infrastructure.	N/A	N/A	N/A	

8. To protect, manage and where possible enhance the special qualities of the areas' landscapes, townscapes and seascapes (designated and non-designated) and their settings, maintaining and strengthening local distinctiveness and sense of place.	N/A	N/A	N/A	
9. To protect, manage and where possible enhance the historic environment and their settings including addressing heritage at risk.	N/A	N/A	N/A	
10. To maintain and improve the quality of where people live and the quality of life of the population by promoting healthy lifestyles and access to services, facilities and opportunities that promote engagement and a healthy lifestyle (including open space), including reducing deprivation and inequality.	+	MT	Р	The approach allows, in specified circumstances, employment development to be located away from the designated employment areas and it seeks to retain existing employment uses outside of those areas. This could contribute to the reduction of deprivation and inequality by allowing/retaining employment generating uses near to what would otherwise be more isolated rural communities. The approach also scores positively against this objective as it could lead to facilitating the expansion of existing employment.
11. To reduce crime and the fear of crime.	N/A	N/A	N/A	
12. To ensure that everyone has the opportunity of a good quality, suitable and affordable home to meet their needs.	N/A	N/A	N/A	
13. To encourage sustainable economic development and education/skills training covering a range of sectors and skill levels to improve employment opportunities for residents.	++	ST-LT	P	The approach seeks to encourage sustainable economic development and the improvement of employment opportunities by providing for existing employment uses outside of the main towns and larger villages subject to criteria that include 'sustainability advantages' and evidence of 'economic viability'.
14. To encourage investment.	++	ST-LT	Р	The approach seeks to permit and retain employment generating uses in a flexible manner and provides certainty to those looking to invest.
15. To maintain and enhance town centres.	N/A	N/A	N/A	
16. To reduce the need to travel and to promote the use of sustainable transport.	~	MT-LT	Р	This approach may have mixed effects as it allows for employment generating development to be situated outside of designated areas which could increase travel to work distances and reliance on less sustainable transport means; but it also requires such development to demonstrate sustainability advantages to locating outside of the designated areas, such as a reduced need to travel, for example by the

		employment use being within close proximity to
		the market it serves.

#### **Policy ECN 4 Retail & Town Centres**

	SA 1	SA 2	SA 3	SA 4	SA 5	SA 6	SA 7	SA 8	SA 9	SA 10	SA 11	SA 12	SA 13	SA 14	SA 15	SA 16
Preferred Option	+	0	?	+	n/a	?	+	+	+	+	++	+	+	+	++	++
Alternative Option ECN 4A	+	0	?	?	n/a	?	?	?	?	-	n/a	0	?	+	-	~

Comment: The preferred approach scores well against the relevant social and economic objectives. The preferred policy has been developed with regard to the findings of the Retail and Main Town Centres Study and takes into consideration the size, nature of the existing centres and retail offer and projected expenditure available to support new retail growth. The policy approach sets out a positive approach on vitality and viability of town centres reflecting local circumstances and priorities and seeks to improve access to services and improve the quality of the build environment and public realm. The alternative option is reliance on the broad requirements of the NPPF and higher Impact test threshold. This is a significantly higher threshold than recommended within the preferred policy and does not reflect local circumstances. Relying on a higher threshold may adversely impact the vitality and viability of the town centres. The alternative option is a missed opportunity to have a locally informed policy that reflects the principles of the NPPF. It would result in less clear local decision making and would have a negative impact on the Plan's sustainability objectives.

SA objective	Effect	Timescale	Permanence	Comments
		ST/MT/LT	T/P	
1. To promote the efficient use of land, minimise the loss of undeveloped land, optimise the use of previously developed land (PDL), buildings and existing infrastructure and protect the most valuable agricultural land.	+	ST	P	The policy directs retail and other town centre uses to the large and then medium town centres followed by small village centres. The use of the sequential test directs proposals to the town centre then edge and then out of centre and sets a positive framework against this objective. In such an approach it is more likely that proposals will be on PDL, where it exists. Larger proposals are more likely to develop on edge of centre locations and as a consequence use greenfield land, nevertheless the policy approach seeks to protect agricultural land and the approach is positive against this objective.
2. To minimise waste generation and avoid the sterilisation of mineral resources.	0	ST	Р	Development will increase the production of waste. Through the concentration and coordination of plan led growth, waste should be kept to a minimum and mineral locations avoided.
3. To limit water consumption to the capacity of natural processes and storage systems and to maintain and enhance water quality and quantity.	Ş	ST	P	All new development will have an impact on water consumption. The specific impacts are dependent on a number of parameters, not least WWT capacity, network capacity / investment and site specific / design and the proposed use. The approach directs appropriate levels of growth to the main town centres.

[ a =		~=	_	
4. To continue to reduce contributions to climate change and mitigate and adapt against it and its effects.	+	ST	Р	The location of the development and access to public transport options will also impact on this. The policy directs the larger number of retail and main town centre uses to the more sustainable locations and the larger settlements which have greater access to public transport options. This option is considered positive overall due to the majority of development being focussed where public transport is available and the positive benefits from improved connectivity.
5. To minimise pollution and to remediate contaminated land.	N/A	N/A	N/A	
6. To protect and enhance the areas' biodiversity and geodiversity assets (protected and unprotected species and designated and non-designated sites).	?	ST	P	The policy seeks to direct the majority of growth to the existing towns. The majority of larger scale growth potentially will be on out of town, greenfield locations, as such there will be significant pressure on greenfield sites. The policy approach does seek landscaping enhancements. Compatibility with the objective will be dependent on specific sites.
7. To increase the provision of green infrastructure.	+	MT	P	The approach seeks positive benefits to connectivity, public realm and green infrastructure. As such is positive against this objective.
8. To protect, manage and where possible enhance the special qualities of the areas' landscapes, townscapes and seascapes (designated and non-designated) and their settings, maintaining and strengthening local distinctiveness and sense of place.	+	МТ	P	The approach seeks positive benefits to townscapes, public realm and green infrastructure and as such seeks to manage and bring positive benefits to town environments.
9. To protect, manage and where possible enhance the historic environment and their settings including addressing heritage at risk.	+	MT	P	The approach seeks positive benefits to townscapes, public realm and green infrastructure and as such seeks to manage and bring positive benefits to town environments. Compatibility with the objective will be dependent on specific sites and proposals.
10. To maintain and improve the quality of where people live and the quality of life of the population by promoting healthy lifestyles and access to services, facilities and opportunities that promote engagement and a healthy lifestyle (including open space), including reducing deprivation and inequality.	+	MT	P	The policy directs appropriate levels of growth to appropriate town centres and seeks a plan led approach. In doing so it seeks to expand the retail and main town centre offer in the District's towns, improving the public realm and bringing other positive benefits.
11. To reduce crime and the fear of crime.	++	ST	Р	In relation to residential development the policy seeks appropriate secure design for dwellings above retail and other main town centre

				premises. The policy also sets consideration of connectivity and appropriate lighting
12. To ensure that everyone has the opportunity of a good quality, suitable and affordable home to meet their needs.	+	ST	Р	The policy is likely to bring positive effects to the provision of accommodation by supporting residential development above ground floor level in town centres.
13. To encourage sustainable economic development and education/skills training covering a range of sectors and skill levels to improve employment opportunities for residents.	+	MT	Р	By directing growth to the appropriate locations the policy is likely to bring positive sustainable economic benefits.
14. To encourage investment.	+	MT	Р	The approach sets the framework for investment with regard retail and main town centre uses and as such scores positive against this objective. Given the limited expenditure capacity identified to support growth, the effects are expected over the medium term.
15. To maintain and enhance town centres.	++	ST	Р	The policy provides a supportive approach to the provision of new retail and leisure facilities across the District. These are located in a sequential way supporting town centre growth according to national policy. By directing growth to the larger towns the approach is seeking to support the town centres. Smaller scale growth directed at locations with services helps sustain local services.
16. To reduce the need to travel and to promote the use of sustainable transport.	++	ST	Р	The policy directs growth to the settlements that support public transport and acts as the focus for retail and office provision.

# **Policy ECN 5 Signage & Shopfronts**

	SA	SA	SA	SA	SA	SA	SA	SA	SA	SA						
	1	2	3	4	5	6	7	8	9	10	11	12	13	14	15	16
Preferred Option	n/a	++	++	n/a	n/a	n/a	n/a	+	++	n/a						
Alternative Option ECN 5A	n/a	?	?	n/a	n/a	n/a	n/a	?	0	n/a						

Comment: The preferred approach provides clarification in the decision making process bringing positive environmental and economic effects, whereas the alternative option would result in imprecise decision making, resulting in uncertain effects when compared with the preferred approach.

SA objective	Effect	Timescale	Permanence	Comments
		ST/MT/LT	T/P	

1. To promote the efficient use of land, minimise the loss of undeveloped land, optimise the use of previously developed land (PDL), buildings and existing infrastructure and protect the most valuable agricultural land.	N/A	N/A	N/A	
To minimise waste generation and avoid the sterilisation of mineral resources.	N/A	N/A	N/A	
3. To limit water consumption to the capacity of natural processes and storage systems and to maintain and enhance water quality and quantity.	N/A	N/A	N/A	
4. To continue to reduce contributions to climate change and mitigate and adapt against it and its effects.	N/A	N/A	N/A	
5. To minimise pollution and to remediate contaminated land.	N/A	N/A	N/A	
6. To protect and enhance the areas' biodiversity and geodiversity assets (protected and unprotected species and designated and non-designated sites).	N/A	N/A	N/A	
7. To increase the provision of green infrastructure.	N/A	N/A	N/A	
8. To protect, manage and where possible enhance the special qualities of the areas' landscapes, townscapes and seascapes (designated and non-designated) and their settings, maintaining and strengthening local distinctiveness and sense of place.	++	ST-LT	Р	The approach seeks to protect and where possible enhance the visual amenity of the area by ensuring that signage and shopfronts are sensitively designed and visually appropriate to their setting. This will have a positive impact on this objective.
9. To protect, manage and where possible enhance the historic environment and their settings including addressing heritage at risk.	++	ST-LT	Р	The approach seeks to protect and where possible enhance the visual amenity of the historic environment by ensuring that signage and shopfronts are sensitively designed and visually appropriate to their settings with particular reference to areas of historic value. This will have a positive impact on this objective.
10. To maintain and improve the quality of where people live and the quality of life of the population by promoting healthy lifestyles and access to services, facilities and opportunities that promote engagement and a	N/A	N/A	N/A	

healthy lifestyle (including open space), including reducing deprivation and inequality.				
11. To reduce crime and the fear of crime.	N/A	N/A	N/A	
12. To ensure that everyone has the opportunity of a good quality, suitable and affordable home to meet their needs.	N/A	N/A	N/A	
13. To encourage sustainable economic development and education/skills training covering a range of sectors and skill levels to improve employment opportunities for residents.	N/A	N/A	N/A	
14. To encourage investment.	+	ST-LT	P	By specifying what is required to deliver acceptable signage and shopfronts more certainty is available to those wishing to invest in development that relies on advertisement and street presence.
15. To maintain and enhance town centres.	++	ST-LT	P	The approach seeks to protect and where possible enhance the visual amenity of the area by ensuring that signage and shopfronts are sensitively designed and visually appropriate to their setting which will have a positive impact on this objective, particularly as it is likely that the majority of this type of proposal will be located within town centres.
16. To reduce the need to travel and to promote the use of sustainable transport.	N/A	N/A	N/A	

# Policy ECN 6 New-Build Tourist Accommodation, Static Caravans & Holiday Lodges

	SA	SA	SA	SA	SA	SA	SA	SA	SA	SA						
	1	2	3	4	5	6	/	8	9	10	11	12	13	14	15	16
Preferred Option	~	?	?	+	+	+	n/a	+	?	~	n/a	n/a	+	++	n/a	+
Alternative Option ECN 6A	?	?	?	?	?	+	n/a	?	?	?	n/a	n/a	0	-	n/a	-

Comment: The preferred approach sets out detailed criteria to guide decision making in relation to new-build tourist accommodation static caravans and holiday lodges. The policy is positively prepared, and scores well against the relevant indicators. Not introducing a specific policy would be a missed opportunity to have a locally informed policy that reflects the principles of the NPPF and local circumstances. Relying only on the NPPF could mean inconsistent decision making resulting in uncertainty and negative effects when compared with the preferred approach.

SA objective	Effect	Timescale	Permanence	Comments					
		ST/MT/LT	T/P						
1. To promote the efficient use of land, minimise the loss of undeveloped land, optimise the use of previously developed land (PDL), buildings and existing infrastructure and protect the most valuable agricultural land.	~	ST-LT	P	The approach may have mixed effects as it directs tourist accommodation development firstly to selected settlements, and would not usually permit such development within the designated countryside, thereby promoting the efficient use of land and minimising the loss of undeveloped land. However, by supporting the relocation of certain types of development for reasons of visual impact and reduction in risk from coastal erosion it may result in loss of undeveloped land including the most valuable agricultural land.					
2. To minimise waste generation and avoid the sterilisation of mineral resources.	?	ST	P	All development will increase waste. The exact impacts and compatibility with this objective will depend on site location and recycling arrangements.					
3. To limit water consumption to the capacity of natural processes and storage systems and to maintain and enhance water quality and quantity.	?	LT	Р	The impact of potential development, through this policy, on water consumption and quality are uncertain. Any development will need to have regard to specific water efficiency policies and design in this Local Plan. The policy is likely to bring forward limited new growth, some occupied on a permanent basis while others temporary. The effects are considered to be seasonal and remain uncertain.					
4. To continue to reduce contributions to climate change and mitigate and adapt against it and its effects.	+	LT	Р	The approach accommodates relocation of development away from coastal change management areas and flood risk zone 3 thereby allowing adaptation against some effects of climate change.					
5. To minimise pollution and to remediate contaminated land.	+	ST-LT	P	The approach seeks to ensure that there are no significant detrimental amenity impacts, in particular by virtue of increased levels of noise, thereby scoring positively against this objective.					
6. To protect and enhance the areas' biodiversity and geodiversity assets (protected and unprotected species and designated and non-designated sites).	+	ST-LT	Р	The approach scores positively against this objective as it requires demonstration of a net benefit in respect of ecology in the case of business expansions and replacement developments.					
7. To increase the provision of green infrastructure.	N/A	N/A	N/A						
8. To protect, manage and where possible enhance the special qualities of the areas' landscapes, townscapes and seascapes (designated and non-designated) and their settings, maintaining	+	ST-LT	Р	By requiring a sequential approach to location of tourism development, encouraging the relocation of visually damaging clifftop static caravan development, avoiding detrimental impact on character of an area and requiring certain proposals to demonstrate net benefit in					

and strengthening local distinctiveness and sense of place.				terms of landscape, the approach is considered positive against this objective.
9. To protect, manage and where possible enhance the historic environment and their settings including addressing heritage at risk.	è	ST-LT	Р	The effects of this approach on this objective are unclear as although protection of the character of an area is referenced this is not in direct relation to the historic environment.
10. To maintain and improve the quality of where people live and the quality of life of the population by promoting healthy lifestyles and access to services, facilities and opportunities that promote engagement and a healthy lifestyle (including open space), including reducing deprivation and inequality.	2	ST-LT	P	The policy sees new-build tourist accommodation development directed towards the most sustainable locations in the first instance, thereby promoting access to services, facilities and opportunities but it also potentially allows for development in the countryside away from services and therefore the effects on this objective are considered to be mixed.
11. To reduce crime and the fear of crime.	N/A	N/A	N/A	
12. To ensure that everyone has the opportunity of a good quality, suitable and affordable home to meet their needs.	N/A	N/A	N/A	
13. To encourage sustainable economic development and education/skills training covering a range of sectors and skill levels to improve employment opportunities for residents	+	ST-LT	Р	The policy seeks to encourage sustainable economic development by supporting tourism related development using a sequential locational approach.
14. To encourage investment	++	ST-LT	Р	The approach seeks to permit and retain tourist accommodation in a flexible manner and by doing so provides certainty to those looking to invest.
15. To maintain and enhance town centres	N/A	N/A	N/A	
16. To reduce the need to travel and to promote the use of sustainable transport.	+	ST-LT	Р	The policy takes a sustainable approach in terms of location of the specific type of development thereby reducing the need to travel.

Potential Mitigation Measures: The policy approach scores well against relevant Indicators, as such no mitigation measures are identified.

## **Policy ECN 7 Use of Land for Touring Caravan & Camping Sites**

	SA	SA	SA	SA	SA	SA	SA	SA	SA	SA						
	1	2	3	4	5	6	7	8	9	10	11	12	13	14	15	16
Preferred Option	~	?	?	?	+	+	n/a	+	?	+	n/a	n/a	+	++	n/a	-
Alternative Option ECN 7A	?	?	?	?	?	+	n/a	?	?	?	,	n/a	0	-	n/a	-

Comment: The preferred approach sets out detailed criteria to guide decision making in relation to the use of land for touring caravans and camping sites. Although there is uncertainty identified in relation to some of the environmental indicators and a negative effect is shown in relation to the need to travel, when judged against the alternative option of relying only on the NPPF, the preferred option would deliver more positive effects.

SA objective	Effect	Timescale	Permanence	Comments
		ST/MT/LT	T/P lain's opinion needed	
1. To promote the efficient use of land, minimise the loss of undeveloped land, optimise the use of previously developed land (PDL), buildings and existing infrastructure and protect the most valuable agricultural land.	~	ST	Т	The approach may have mixed effects as although it directs the sites firstly to selected settlements and provides locational restrictions outside of the settlements, it does not prevent dispersed development or use of undeveloped land. Effects could be temporary as the approach is related to land use rather than operational development.
2. To minimise waste generation and avoid the sterilisation of mineral resources.	?	ST	Р	All development will increase waste. The exact impacts and compatibility with this objective will depend on site location and recycling arrangements.
3. To limit water consumption to the capacity of natural processes and storage systems and to maintain and enhance water quality and quantity.	?	ST	Р	The impact of potential development through this policy on water consumption and quality are uncertain. Any permanent development will need to have regard to specific water efficiency and design policies in this Local Plan. The policy is likely to bring forward increased demand in association with new sites, however the effects are considered to be seasonal and remain uncertain.
4. To continue to reduce contributions to climate change and mitigate and adapt against it and its effects.	Ş	ST-LT	P	This approach supports development within settlements and the expansion of existing businesses which could be positive in respect of this objective, however, it also allows for development away from settlements which could increase car travel and resultant carbon emissions. Some adaptation against the effects of climate change by not allowing development within flood risk zone 3.
5. To minimise pollution and to remediate contaminated land.	+	ST	Р	The approach seeks to ensure that there are no significant detrimental amenity impacts, in particular by virtue of increased levels of noise

				and on light impacts, thereby scoring positively against this objective.
6. To protect and enhance the areas' biodiversity and geodiversity assets (protected and unprotected species and designated and non-designated sites).	+	ST-LT	Т	The approach is positive against this objective as it directs proposals to consider landscape and ecology and development will only be allowed provided there is no significantly detrimental impact on ecology.
7. To increase the provision of green infrastructure.	N/A	N/A	N/A	
8. To protect, manage and where possible enhance the special qualities of the areas' landscapes, townscapes and seascapes (designated and non-designated) and their settings, maintaining and strengthening local distinctiveness and sense of place.	+	ST	Р	The approach requires consideration of the protection of landscape and character of the area.
9. To protect, manage and where possible enhance the historic environment and their settings including addressing heritage at risk.	ş	ST-LT	P	The effects of this approach on this objective are unclear as although protection of the character of an area is referenced this is not in direct relation to the historic environment.
10. To maintain and improve the quality of where people live and the quality of life of the population by promoting healthy lifestyles and access to services, facilities and opportunities that promote engagement and a healthy lifestyle (including open space), including reducing deprivation and inequality.	+	ST	P	The policy allows touring caravan and camping sites within settlements, thereby promoting access to services, facilities and opportunities but it also allows for sites in the countryside away from services. However, the approach is linked to recreation in the outdoors which is associated with healthy lifestyles and provides for additional lower cost holiday options for tourists which may reduce inequality of opportunity. Overall the approach is likely to bring positive effects in relation to this objective.
11. To reduce crime and the fear of crime.	N/A	N/A	N/A	objective.
12. To ensure that everyone has the opportunity of a good quality, suitable and affordable home to meet their needs.	N/A	N/A	N/A	
13. To encourage sustainable economic development and education/skills training covering a range of sectors and skill levels to improve employment opportunities for residents.	+	ST-LT	P	The policy seeks to encourage sustainable economic development by supporting low impact tourism related development.
14. To encourage investment.	++	ST-LT	P	The approach seeks to permit and retain tourist accommodation in a flexible manner and by doing so provides certainty to those looking to invest.

15. To maintain and enhance town centres.	N/A	N/A	N/A	
16. To reduce the need to travel and to promote the use of sustainable transport.	-	LT	Р	The policy is supportive of development outside of settlements and away from the coast which may increase the need for travel by less sustainable means.

Potential Mitigation Measures: The approach is identified as having a likely adverse effect on one indicator. In terms of mitigation, other policies in the Plan will seek to support a transition from diesel and petrol fuelled cars to electric cars by requiring the provision of electric vehicle charging points in new developments and to encourage use of other sustainable forms of transport; for example, by requiring the provision of secure cycle parking facilities. Future iterations of this policy could include explicit links to those policies if deemed necessary.

#### **Policy ECN 8 New-Build & Extensions to Tourist Attractions**

	SA	SA	SA	SA	SA	SA	SA	SA	SA	SA						
	1	2	3	4	5	6	7	8	9	10	11	12	13	14	15	16
Preferred Option	0	?	?	0	+	0	n/a	+	?	+	n/a	n/a	+	++	n/a	-
Alternative Option ECN 8A	?	?	?	?	?	0	n/a	?	?	?	n/a	n/a	0	-	n/a	-

Comment: The preferred approach sets out detailed criteria to guide decision making in relation to new-build and extensions to tourist attractions. Although there is uncertainty identified in relation to some of the environmental indicators and a negative effect is shown in relation to the need to travel, when judged against the alternative option of relying only on the NPPF, the preferred option would deliver more positive effects.

SA objective	Effect	Timescale	Permanence	Comments
		ST/MT/LT	T/P	
1. To promote the efficient use of land, minimise the loss of undeveloped land, optimise the use of previously developed land (PDL), buildings and existing infrastructure and protect the most valuable agricultural land.	0	ST	P	The policy supports proposals both within and outside of settlements and whilst it is supportive of the use of PDL and requires a sequential approach to the re-use of existing buildings before allowing new-build, the approach would allow for new-build on greenfield land.
2. To minimise waste generation and avoid the sterilisation of mineral resources.	?	ST-LT	Р	All development will increase waste. The exact impacts and compatibility with this objective will depend on site location and recycling arrangements.
3. To limit water consumption to the capacity of natural processes and storage systems and to maintain and enhance water quality and quantity.	?	ST-LT	P	All new development will have an impact on water consumption. Any permanent development will need to have regard to specific water efficiency and design policies in this Local Plan. The policy is likely to bring forward increased demand in association with new sites, however the effects are remain uncertain.
4. To continue to reduce contributions to climate change and mitigate and adapt against it	0	LT	Р	This approach supports development within settlements and re-use of buildings which could be positive in respect of this objective however

and its effects.				it also allows for new-build development away from settlements which could be negative in respect of this objective.
5. To minimise pollution and to remediate contaminated land.	+	ST-LT	P	The approach seeks to ensure that there are no significant detrimental amenity impacts, in particular by virtue of increased levels of noise and on light impacts, thereby scoring positively against this objective.
6. To protect and enhance the areas' biodiversity and geodiversity assets (protected and unprotected species and designated and non-designated sites).	0	ST-LT	P	The approach is neutral against this objective as it allows the development provided there is no significantly detrimental impact on ecology.
7. To increase the provision of green infrastructure.	N/A	N/A	N/A	
8. To protect, manage and where possible enhance the special qualities of the areas' landscapes, townscapes and seascapes (designated and non-designated) and their settings, maintaining and strengthening local distinctiveness and sense of place.	+	ST	P	The approach requires consideration of the protection of landscape and character of the area.
9. To protect, manage and where possible enhance the historic environment and their settings including addressing heritage at risk.	Ş	ST-LT	P	The effects of this approach on this objective are unclear as although protection of the character of an area is referenced this is not in direct relation to the historic environment.
10. To maintain and improve the quality of where people live and the quality of life of the population by promoting healthy lifestyles and access to services, facilities and opportunities that promote engagement and a healthy lifestyle (including open space), including reducing deprivation and inequality.	+	LT	P	The approach is supportive of tourist attractions thereby increasing opportunities that promote engagement. The approach is likely to bring positive effects in relation to this objective.
11. To reduce crime and the fear of crime.	N/A	N/A	N/A	
12. To ensure that everyone has the opportunity of a good quality, suitable and affordable home to meet their needs.	N/A	N/A	N/A	
13. To encourage sustainable economic development and education/skills training covering a range of sectors and skill levels to improve employment	+	ST-LT	Р	The policy seeks to encourage sustainable economic development by supporting development within selected settlements and by requiring a sequential approach to the re-use of existing buildings before allowing new-build attractions. Tourism is a key employment sector

opportunities for residents.				for the District.
14. To encourage investment.	++	ST-LT	Р	By specifying where and in what manner tourist attraction development will be permitted more certainty is available to those wishing to invest.
15. To maintain and enhance town centres.	N/A	N/A	N/A	
16. To reduce the need to travel and to promote the use of sustainable transport.	-	LT	Р	The policy is supportive of development outside of settlements which may increase the need for travel by less sustainable means.

Potential Mitigation Measures: The approach is identified as having a likely adverse effect on one indicator. In terms of mitigation, other policies in the Plan will seek to support a transition from diesel and petrol fuelled cars to electric cars by requiring the provision of electric vehicle charging points in new developments and to encourage use of other sustainable forms of transport; for example, by requiring the provision of secure cycle parking facilities. Future iterations of this policy could include explicit links to those policies if deemed necessary.

### Policy ECN 9 Retaining an Adequate Supply & Mix of Tourist Accommodation

	SA 1	SA 2	SA 3	SA 4	SA 5	SA 6	SA 7	SA 8	SA 9	SA 10	SA 11	SA 12	SA 13	SA 14	SA 15	SA 16
Preferred Option	+	?	0	0	n/a	n/a	n/a	n/a	n/a	+	n/a	n/a	+	+	n/a	n/a
Alternative Option ECN 9A	0	?	?	?	n/a	n/a	n/a	n/a	n/a	?	n/a	n/a	?	-	n/a	n/a

Comment: The preferred approach sets out detailed criteria to guide decision making in relation to retaining an adequate supply and mix of tourist accommodation. The policy is positively prepared, and scores well against the relevant indicators. Not introducing a specific policy would be a missed opportunity to have a locally informed policy that reflects the principles of the NPPF and local circumstances. Relying only on the NPPF could mean inconsistent decision making resulting in uncertainty and negative effects when compared with the preferred approach.

SA objective	Effect	Timescale	Permanence	Comments
		ST/MT/LT	T/P	
1. To promote the efficient use of land, minimise the loss of undeveloped land, optimise the use of previously developed land (PDL), buildings and existing infrastructure and protect the most valuable agricultural land.	+	MT-LT	Р	The approach relates to land/buildings that is/are previously developed and supports maintaining the use where viable or allowing reuse for another purpose. The approach is therefore positive in relation to this objective.
2. To minimise waste generation and avoid the sterilisation of mineral resources.	?	ST-LT	P	This policy may result in an increase in waste depending on the type of development allowed it may also result in no change. The exact impacts and compatibility with this objective will depend on site location and recycling arrangements.
3. To limit water consumption to the capacity of natural processes and storage systems and to maintain and enhance water	0	ST-LT	Р	By allowing the existing use to change there may be impact (positive or negative) on water consumption.

quality and quantity.				
4. To continue to reduce contributions to climate change and mitigate and adapt against it and its effects.	0	ST-LT	Р	The approach supports re-use of existing development which could be positive in respect of this objective however it may also allow for re-development of a site which could be negative in respect of this objective.
5. To minimise pollution and to remediate contaminated land.	N/A	N/A	N/A	
6. To protect and enhance the areas' biodiversity and geodiversity assets (protected and unprotected species and designated and non-designated sites).	N/A	N/A	N/A	
7. To increase the provision of green infrastructure.	N/A	N/A	N/A	
8. To protect, manage and where possible enhance the special qualities of the areas' landscapes, townscapes and seascapes (designated and non-designated) and their settings, maintaining and strengthening local distinctiveness and sense of place.	N/A	N/A	N/A	
9. To protect, manage and where possible enhance the historic environment and their settings including addressing heritage at risk.	N/A	N/A	N/A	
10. To maintain and improve the quality of where people live and the quality of life of the population by promoting healthy lifestyles and access to services, facilities and opportunities that promote engagement and a healthy lifestyle (including open space), including reducing deprivation and inequality.	+	MT-LT	P	The approach seeks to prevent the loss of viable businesses and to retain important local facilities and services.
11. To reduce crime and the fear of crime.	N/A	N/A	N/A	
12. To ensure that everyone has the opportunity of a good quality, suitable and affordable home to meet their needs.	N/A	N/A	N/A	
13. To encourage sustainable economic development and education/skills training covering a range of sectors and skill levels to improve employment	+	ST-LT	Р	Retaining an adequate supply and mix of tourist accommodation relates positively to this objective.

opportunities for residents.				
14. To encourage investment.	+	ST-LT	Р	Retaining an adequate supply and mix of tourist accommodation relates positively to this objective.
15. To maintain and enhance town centres.	N/A	N/A	N/A	
16. To reduce the need to travel and to promote the use of sustainable transport.	N/A	N/A	N/A	

Potential Mitigation Measures: The policy approach scores well against relevant Indicators, as such no mitigation measures are identified.

# Appendix C - Appraisal of Site Proposals in the First Draft Local Plan (Part 1)

								Su	stain	abilit	y Apr	raisa	al Sun	nmar	y - Al	Pref	erred	Sites	5
Site Ref	Settlement	Use	SA1	SA2	SA3	SA4	SA5	SA6	SA7	SA8	SA9	SA10	SA11	SA12	SA13	SA14	SA15	SA16	Overall Conclusion
BLA04/A	Blakeney	Residential	-	++	+	++	0	-	?	-	0	+	+	++	0	0	+	0	Overall the site scores as <b>neutral</b> Environmental – Scores neutral; edge of settlement, FZ1, low susceptibility GWF, not considered at risk of SWF (CC). Potential negative biodiversity impact; close proximity to SSSI & local geodiversity site (Wiveton Downs), arable land with mature hedgerow / trees to majority of boundaries. Localised potential to contribute to and / or impact on GI network. Loss of agricultural (1-3) land.  Social – Scores positive; edge of settlement, good access to local healthcare service and primary education facilities, limited leisure and cultural opportunities, public transport links mainly rely on Coastal Hopper.  Economic – Scores neutral; edge of settlement, some access to employment, educational facilities, services / facilities. High speed broadband in vicinity, limited transport links. Could support local services.
BRI01	Briston	Residential	0	++	+	++	~	?	0	0	0	+	+	++	0	0	+	+	Overall the site scores as <b>positive</b> Environmental – Scores positively; within settlement, FZ1, low susceptibility GWF, not considered at risk of SWF (CC). Biodiversity impact uncertain; arable land, mature hedgerow / trees to 3 boundaries, pond. Loss of agricultural (1-3) land.  Social – Scores positively; within settlement, good access to local healthcare service, primary education facilities, peak time public transport links and limited leisure and cultural opportunities.  Economic – Scores mixed; within settlement, some access to employment, educational facilities, transport links and services / facilities. High speed broadband in vicinity. Could support local services.
BRIO2	Briston	Residential	0	++	+	++	~	?	0	0	0	+	+	++	0	0	+	+	Overall the site scores as <b>positive</b> Environmental – Scores positively; within settlement, FZ1, low susceptibility GWF, not considered at risk of SWF (CC). Biodiversity impact uncertain; arable land, mature hedgerow to majority of boundaries. Loss of agricultural (1-3) land.  Social – Scores positively; within settlement, good access to local healthcare service, primary education facilities, peak time public transport links and limited leisure and cultural opportunities.  Economic – Scores mixed; within settlement, some access to employment, educational facilities, transport links and services / facilities. High speed broadband in vicinity. Could support local services.
C07/2	Cromer	Residential	+	++	+	++	++	-	0	-	0	++	+	++	+	0	++	+	Overall the site scores as <b>positive</b> Environmental – Scores mixed; edge of settlement, FZ1, low susceptibility GWF, not considered at risk of SWF (CC). Potential for remediation of contamination. Potential negative biodiversity impact; adjacent AONB, arable / grazing, adjacent woodland. No loss of agricultural (1-3) land.  Social – Scores positively; edge of settlement, good access to local healthcare service, education facilities, peak time public transport links, leisure and cultural opportunities.  Economic – Scores positively; edge of settlement, good access to employment, educational facilities, services / facilities, transport links. High speed broadband in vicinity. Town centre easily accessible from the site.

Site Ref	Settlement	Use	SA1	SA2	SA3	SA4	SA5	SA6	SA7	SA8	SA9	SA10	SA11	SA12	SA13	SA14	SA15	SA16	Overall Conclusion
C10/1	Cromer	Residential	-	++	+	++	0		?	-	0	+	+	++	+	0	++		Overall the site scores as <b>positive</b> Environmental – Scores mixed; edge of settlement, FZ1, low susceptibility GWF, small area potentially susceptible to SWF (CC). Potential negative biodiversity impact; adjacent AONB, close proximity CWSs (Cromer Sea Front, Hall Wood & Cromer Old Cemetery), SSSI & local geodiversity site (East Runton Cliffs), scrub, dry grassland. Localised potential to contribute to and / or impact on GI network. Loss of agricultural (1-3) land.  Social – Scores positively; edge of settlement, good access to peak time public transport links, leisure and cultural opportunities, access to local healthcare service, education facilities.  Economic – Scores positively; edge of settlement, good access to employment, services / facilities, transport links, access to educational facilities. High speed broadband in vicinity. Town centre easily accessible from the site.
C16	Cromer	Residential	-	++	+	++	+		0	-	0	++	+	++	+	0	++		Overall the site scores as <b>positive</b> Environmental – Scores mixed; edge of settlement, FZ1, low susceptibility GWF, small area potentially susceptible to SWF (CC). Potential for remediation of contamination. Potential negative biodiversity impact; within AONB, close proximity CWS (Happy Valley), SAC & SSSI (Overstrand Cliffs), rough grass, mature hedgerow / trees around and within site. Part loss of agricultural (1-3) land.  Social – Scores positively; edge of settlement, good access to local healthcare service, education facilities, peak time public transport links, leisure and cultural opportunities.  Economic – Scores positively; edge of settlement, good access to employment, educational facilities, services / facilities, transport links. High speed broadband in vicinity. Town centre easily accessible from the site.
C22/1	Cromer	Residential	-	++	+	++	0	-	?	-	-	+	+	++	+	0	++		Overall the site scores as <b>positive</b> Environmental – Scores mixed; edge of settlement, FZ1, low susceptibility GWF, not considered at risk of SWF (CC). Potential to affect setting of Grade II Listed Building (Pine Tree Farmhouse). Potential for remediation of contamination. Potential negative biodiversity impact; within AONB, arable, mature trees / hedgerow to boundaries, adjacent woodland. Localised potential to contribute to and / or impact on GI network. Loss of agricultural (1-3) land.  Social – Scores positively; edge of settlement, good access to local healthcare service, education facilities, peak time public transport links, access to leisure and cultural opportunities.  Economic – Scores positively; edge of settlement, good access to educational facilities, transport links, access to employment, services / facilities. High speed broadband in vicinity. Town centre accessible from the site.

Site Ref	Settlement	Use	SA1	SA2	SA3	SA4	SA5	SA6	SA7	SA8	SA9	SA10	SA11	SA12	SA13	SA14	SA15	SA16	Overall Conclusion
F01/B [includes	Fakenham	Residential	-	++	+	++	+	?	?	-	0	++	+	++	++	0	++	+	Overall the site scores as <b>positive</b>
F01/2, F01/3 &																			Environmental – Scores mixed; edge of settlement, FZ1, low susceptibility GWF,
F01/4]																			insignificant areas potentially susceptible to SWF (CC). Potential for remediation of
																			contamination. Localised potential to contribute to and / or impact on GI network.
																			Biodiversity impact uncertain; arable land & sports fields, parts of boundary comprised
																			of mature hedgerow / trees. Part agricultural (1-3) land.
																			Social – Scores positively; edge of settlement with good access to peak time public
																			transport links, local healthcare service, education facilities, leisure and cultural
																			opportunities. Could provide significant public open space.
																			Economic – Scores positively; edge of settlement, good access to employment,
																			educational facilities, transport links and services / facilities. High speed broadband in
																			vicinity. Town centre accessible from the site.
F03	Fakenham	Residential	-	++	+	++	0	?	0	-	0	+	+	++	++	0	++	+	Overall the site scores as <b>positive</b>
																			Environmental – Scores positively; edge of settlement, FZ1, low susceptibility GWF, not
																			considered at risk of SWF (CC). Biodiversity impact uncertain; arable land, surrounded
																			by mature hedgerow / trees. Loss of agricultural (1-3) land.
																			Social – Scores positively; edge of settlement, access to local healthcare service,
																			education facilities, peak time public transport links and leisure and cultural
																			opportunities.
																			Economic – Scores positively; edge of settlement, good access to employment,
																			educational facilities, transport links and services / facilities. High speed broadband in
																			vicinity. Town centre accessible from the site.
F10	Fakenham	Residential [&	+	++	+	+	0	-	+	-	0	++	+	++	++	0	++	+	Overall the site scores as <b>positive</b>
		additional																	Environmental – Scores mixed; edge of settlement, area of site proposed for housing is
		Open Space]																	part within FZ2 and adjacent to FZ3a & 3b, low to moderate susceptibility GWF,
																			insignificant area potentially susceptible to SWF (CC). Majority of area of site proposed
																			for public open space is within FZ3a & 3b, majority of that area potentially susceptible
																			to SWF (CC). Potential negative biodiversity impact; area of site proposed for housing
																			within close proximity CWS (adj. Fakenham Sewage Works), SAC and SSSI (River Wensum), wider site immediately adjacent SAC and SSSI (River Wensum). Part of area
																			proposed by housing and majority of area proposed for open space is indicated as
																			'floodplain grazing marsh' habitat. Localised potential to contribute to GI network. No
																			loss of agricultural (1-3) land.
																			Social – Scores positively; edge of settlement, good access to local healthcare service,
																			education facilities, peak time public transport links, leisure and cultural opportunities.
																			Could provide significant public open space.
																			Economic – Scores positively; edge of settlement, good access to employment,
																			educational facilities, transport links and services / facilities. Access to high speed
																			broadband uncertain. Town centre easily accessible from the site.

Site Ref	Settlement	Use	SA1	SA2	SA3	SA4	SA5	SA6	SA7	SA8	SA9	SA10	SA11	SA12	SA13	SA14	SA15	SA16	Overall Conclusion
H04	Holt	Residential	0	~	+	++	0	-	+	-	0	+	+	++	+	0	++	+	Overall the site scores as positive  Environmental – Scores mixed; edge of settlement, FZ1, low susceptibility GWF, insignificant area potentially susceptible to SWF (CC). Potential negative biodiversity impact; immediately adjacent CWS (Holt Country Park), close proximity CWS (Gravel Pit Lane), SAC & SSSI (Norfolk Valley Fens), arable land, mature hedgerow / trees around and within site, woodland to east & south boundaries. Could impact on safeguarded mineral resources. Localised potential to contribute to GI network. Part loss of agricultural (1-3) land.  Social – Scores positively; edge of settlement with good access to peak time public transport links & primary education facilities, limited leisure and cultural opportunities, local healthcare service in adjacent settlement.  Economic – Scores positively; edge of settlement, access to employment, educational facilities, services / facilities, transport links. High speed broadband in vicinity. Town centre easily accessible from the site.
н17	Holt	Residential	-	++	+	++	0	-	0	-	-	+	+	++	+	0	++	+	Overall the site scores as <b>negative</b> and <b>positive</b> Environmental – Scores negatively; edge of settlement, FZ1, low susceptibility GWF, not considered at risk of SWF (CC). Potential to affect setting of CAs and grade II listed buildings (Methodist Church & Hill House). Potential negative biodiversity impact; adjacent CWS (Spout Common), close proximity AONB, ancient woodland (Pereers Wood), grazing land, mature trees and hedgerow surrounding. Loss of agricultural (1-3) land.  Social – Scores positively; edge of settlement with good access to peak time public transport links & primary education facilities, limited leisure and cultural opportunities, local healthcare service in adjacent settlement.  Economic – Scores positively; edge of settlement, access to employment, educational facilities, services / facilities, transport links. High speed broadband in vicinity. Town centre easily accessible from the site.
H20	Holt	Residential	-	++	+	++	0	-	?	-	-	+	+	++	+	0	++	+	Overall the site scores as <b>negative and positive</b> Environmental – Scores negatively; edge of settlement, FZ1, low susceptibility GWF, small area potentially susceptible to SWF (CC). Potential to affect setting of Grade II Listed Buildings (Heath Farm House & barn). Potential negative biodiversity impact; close proximity AONB, CWSs (Holt Country Park, Land South of High Kelling, Hempstead Woods, Gravel Pit Lane), SAC (Norfolk Valley Fens), SSSI (Holt Lowes), arable land, mature hedgerow / trees to part of boundary. Localised potential to contribute to and / or impact on GI network. Loss of agricultural (1-3) land.  Social – Scores positively; edge of settlement with good access to peak time public transport links & primary education facilities, limited leisure and cultural opportunities, local healthcare service in adjacent settlement (within 2km).  Economic – Scores positively; edge of settlement, access to employment, educational facilities, services / facilities, transport links. High speed broadband in vicinity. Town centre accessible from the site.

Site Ref	Settlement	Use	SA1	SA2	SA3	SA4	SA5	SA6	SA7	SA8	SA9	SA10	SA11	SA12	SA13	SA14	SA15	SA16	Overall Conclusion
HV01/B	Hoveton	Residential	-	++	+	++	0	?	?	-	0	++	+	++	++	0	++	++	Overall the site scores as <b>positive</b> Environmental – Scores neutral; edge of settlement, FZ1, low susceptibility GWF, not considered at risk of SWF (CC). Biodiversity impact uncertain; arable, mature hedgerow / trees to majority of boundary. Localised potential to contribute to and / or impact on GI network. Loss of agricultural (1-3) land.  Social – Scores positively; edge of settlement, good access to local healthcare service, education facilities, peak time public transport links, leisure and cultural opportunities.  Economic – Scores positively; edge of settlement, good access to employment, educational facilities, transport links and services / facilities. High speed broadband in vicinity. Town centre easily accessible from the site.
LUD01/A	Ludham	Residential	-	++	+	++	0		0	-	0	0	+	++	0	0	+	+	Overall the site scores as <b>negative</b> and <b>positive Environmental</b> – Scores mixed; edge of settlement, mostly within FZ1, FZ2 touches part east boundary, low susceptibility GWF, not considered at risk of SWF (CC). Potential negative biodiversity impact; close proximity The Broads, arable, mature hedgerow / trees to some boundaries. Loss of agricultural (1-3) land. <b>Social</b> – Scores neutral; edge of settlement, good access to local healthcare service and primary education facilities, limited leisure and cultural opportunities and limited peak time public transport links. <b>Economic</b> – Scores mixed; edge of settlement, good access to services / facilities, some access to employment, educational facilities. High speed broadband in vicinity, limited transport links. Could support local services.
LUD06/A	Ludham	Residential	-	++	+	++	0		0	-	0	0	+	+	0	0	+	+	Overall the site scores as <b>negative and positive Environmental</b> – Scores mixed; edge of settlement, FZ1, low susceptibility GWF, not considered at risk of SWF (CC). Potential negative biodiversity impact; close proximity The Broads, arable, surrounded by mature hedgerow / trees. Loss of agricultural (1-3) land. <b>Social</b> – Scores neutral; edge of settlement, good access to local healthcare service and primary education facilities, limited leisure and cultural opportunities and limited peak time public transport links. <b>Economic</b> – Scores mixed; edge of settlement, good access to services / facilities, some access to employment, educational facilities. High speed broadband in vicinity, limited transport links. Could support local services.
MUN03/A	Mundesley	Residential	-	++	~	~	+		0	-	-	~	+	++	+	0	+	+	Overall the site scores as <b>negative and positive Environmental</b> – Scores mixed; edge of settlement, FZ1, low susceptibility GWF, small area potentially susceptible to SWF (CC). Adjacent CERZ (northern boundary). Potential to affect setting of Grade II Listed Building (Church of All Saints) and CA. Potential for remediation of contamination. Potential negative biodiversity impact; close proximity CWS (Mundesley Cliffs), arable / grazing land, part of boundary comprised of mature hedgerow / trees. Loss of agricultural (1-3) land. <b>Social</b> – Scores mixed; edge of settlement, good access to peak time public transport links, local healthcare service, education facilities, some leisure and cultural opportunities. Could result in loss of designated open land area. <b>Economic</b> – Scores positively; edge of settlement, good access to employment and transport links and to some educational facilities and other services / facilities. Access to high speed broadband uncertain. Could support local services.

Site Ref	Settlement	Use	SA1	SA2	SA3	SA4	SA5	SA6	SA7	SA8	SA9	SA10	SA11	SA12	SA13	SA14	SA15	SA16	Overall Conclusion
SH04	Sheringham	Residential	0	++	~	~	~		0	0	0	++	+	++	+	0	++	++	Overall the site scores as <b>positive</b> Environmental – Scores neutral; within settlement, FZ1, low susceptibility GWF, approximately one quarter of site potentially susceptible to SWF (CC). Potential negative biodiversity impact; within AONB, close proximity CWS (Pretty Corner & The Plains), scrub, mature trees around and within site. Loss of agricultural (1-3) land.  Social – Scores positively; within settlement, good access to local healthcare service, education facilities, peak time public transport links, leisure and cultural opportunities.  Economic – Scores positively; within settlement, good access to employment, educational facilities, services / facilities, transport links. High speed broadband in vicinity. Town centre easily accessible from the site.
SH07	Sheringham	Residential	-	++	~	~	0	-	0	-	0	++	+	++	+	0	++	+	Overall the site scores as <b>positive</b> Environmental – Scores neutral; edge of settlement, FZ1, low susceptibility GWF, approximately one third of site potentially susceptible to SWF (CC). Potential negative biodiversity impact; close proximity AONB, SSSI & local geodiversity site (Weybourne Cliffs), arable, surrounded by mature hedgerow / trees. Loss of agricultural (1-3) land.  Social – Scores positively; edge of settlement, good access to local healthcare service, education facilities, peak time public transport links, leisure and cultural opportunities.  Economic – Scores positively; edge of settlement, good access to employment, educational facilities, services / facilities, transport links. High speed broadband in vicinity. Town centre easily accessible from the site.
SH18/1B	Sheringham	Residential	-	++	+	++	0		?	-	-	++	+	++	+	0	++	+	Overall the site scores as <b>negative and positive</b> Environmental – Scores negatively; edge of settlement, FZ1, low susceptibility GWF, not considered at risk of SWF (CC). Potential to affect setting of CA. Potential negative biodiversity impact; within AONB, close proximity CWS (Pretty Corner & The Plains), arable, adjacent woodland. Localised potential to contribute to and / or impact on GI network. Loss of agricultural (1-3) land.  Social – Scores positively; edge of settlement, good access to local healthcare service, education facilities, peak time public transport links, leisure and cultural opportunities.  Economic – Scores positively; edge of settlement, good access to employment, educational facilities, services / facilities, transport links. High speed broadband in vicinity. Town centre easily accessible from the site.
ST19/A	Stalham	Residential	-	++	+	++	0	?	?	-	0	++	+	++	+	0	++	++	Overall the site scores as <b>positive</b> Environmental – Scores positively; edge of settlement, FZ1, low susceptibility GWF, not considered at risk of SWF (CC). Biodiversity impact uncertain; arable land, part of boundary comprised of mature hedgerow / trees. Localised potential to contribute to and / or impact on GI network. Loss of agricultural (1-3) land.  Social – Scores positively; edge of settlement, good access to peak time public transport links, local healthcare service, education facilities, leisure and cultural opportunities.  Economic – Scores positively; edge of settlement, good access to employment, educational facilities, transport links and services / facilities. High speed broadband in vicinity. Town centre easily accessible from the site.

Site Ref	Settlement	Use	SA1	SA2	SA3	SA4	SA5	SA6	SA7	SA8	SA9	SA10	SA11	SA12	SA13	SA14	SA15	SA16	Overall Conclusion
W01/1	Wells	Residential	-	++	+	++	0	-	?	-	0	+	+	++	+	0	++		Overall the site scores as <b>positive</b> Environmental – Scores mixed; edge of settlement, FZ1, low susceptibility GWF, not considered at risk of SWF (CC). Potential negative biodiversity impact; within AONB, arable land, part of boundary comprised of mature hedgerow / trees. Localised potential to contribute to and / or impact on GI network. Loss of agricultural (1-3) land.  Social – Scores positively; edge of settlement with good access local healthcare service, education facilities, leisure and cultural opportunities. Public transport links mainly rely on Coastal Hopper.  Economic – Scores positively; edge of settlement, good access to educational facilities, services / facilities, some access to employment. High speed broadband in vicinity, limited transport links. Town centre easily accessible from the site.
W07/1	Wells	Residential	-	++	+	+	0		0	-	-	++	+	++	+	0	++		Overall the site scores as <b>positive</b> Environmental – Scores mixed; Holkham Road and edge of north boundary (area proposed for open space) within FZ2, FZ3a, 0.5% & 0.1 % AEP Tidal (CC), low / low to moderate susceptibility GWF, not considered at risk of SWF (CC). Potential to affect setting of CA. Potential negative biodiversity impact; within AONB, arable / grazing land, part of boundary comprised of mature hedgerow / trees. Loss of agricultural (1-3) land.  Social – Scores positively; edge of settlement, good access local healthcare service, education facilities, leisure and cultural opportunities. Public transport links mainly rely on Coastal Hopper.  Economic – Scores positively; edge of settlement, good access to educational facilities, services / facilities, some access to employment. High speed broadband in vicinity, limited transport links. Town centre easily accessible from the site.
NW01/B (comprises of NW05, NW06/1 (part), NW07 & NW30)	N. Walsham	Mixed [Residential & Employment]	~	++	+	**	+	?	0	-	-	**	+	**	++	+	++		Overall the site scores as positive  Environmental – Scores mixed; edge of settlement, part PDL, FZ1, low susceptibility  GWF, insignificant area potentially susceptible to SWF (CC). Potential to affect setting of Scheduled Ancient Monument / Grade II Listed Cross (Stump Cross). Potential for remediation of contamination. Biodiversity impact uncertain; part PDL / part arable, part mown / rough grass, part cultivated, mature trees / hedgerow around and within boundary (TPO alongside access). Loss of agricultural (1-3) land.  Social – Scores positively; edge of settlement, good access to local healthcare service, education facilities, peak time public transport links, leisure and cultural opportunities. Potential to provide new services.  Economic – Scores positively; edge of settlement, good access to employment, potential employees, educational facilities, services / facilities, transport links. Potential to accommodate a range of uses and to improve existing employment opportunities. High speed broadband in vicinity. Town centre easily accessible from the site.

Site Ref	Settlement	Use	SA1	SA2	SA3	SA4	SA5	SA6	SA7	SA8	SA9	SA10	SA11	SA12	SA13	SA14	SA15	SA16	Overall Conclusion
NW62		Mixed	-	++	~	++	~	-	?	~	-	++	+	++	+	0	++	+	Overall the site scores as <b>positive</b>
(Comprises of		[Residential,																	Environmental – Scores mixed; edge of settlement, FZ1, majority of area low
reduced		Employment &																	susceptibility GWF, part within moderate to high susceptibility GWF, insignificant area
NW08/2,		Education]																	potentially susceptible to SWF (CC). Potential to impact setting of Grade II Listed
reduced																			Buildings (Bradmoor Farmhouse & two barns) and Scheduled Ancient Monument &
NW08/1, NW11,																			Grade II Listed Cross (Stump Cross. Scale of site; potential to increase light pollution,
NW57, NW28/1,																			potential for significant detrimental landscape impact but potential for significant
NW28/2, NW41,																			landscaping mitigation and cohesive design / master planning. Potential for
reduced NW58,																			remediation of contamination. Potential negative biodiversity impact; parts of site
NW14/53,																			within close proximity / adjacent CWS (Weavers Way), majority of site arable, mature
NW56 & NW59)																			trees / hedgerow to boundaries (& within site), scrub, grassland and close proximity
																			small woodland and pond. Localised potential to contribute to and / or impact on GI
																			network. Loss of agricultural (1-3) land.
																			Social – Scores positively; edge of settlement, majority of the site has good access to
																			local healthcare service, education facilities, peak time public transport links, leisure
																			and cultural opportunities. In addition, the scale of the site would potentially enable,
																			through masterplanning, additional school, employment, open space, green
																			infrastructure and improved road infrastructure opportunities.
																			Economic – Scores positively; edge of settlement, good access to employment (some
																			potential loss of small area of designated employment land), access to educational facilities, services / facilities, transport links. High speed broadband in vicinity. Town
																			centre easily accessible from the site. In addition, the scale of the site would potentially
																			enable, through masterplanning, additional school, employment, open space, green
																			infrastructure and improved road infrastructure opportunities.
																			initiastructure una improvea roda initiastructure opportunities.
ST23/2	Stalham	Mixed	0	++	٧	~	0	-	?	-	-	++	+	++	++	++	++	++	Overall the site scores as negative and positive
		[Residential &																	Environmental – Scores negatively; edge of settlement, FZ1, low susceptibility GWF,
		Employment]																	part of site potentially susceptible to SWF (CC). Potential to affect settings of Grade II*
																			Listed Building (Stalham Hall) and Grade II Listed Buildings (barn at Stalham Hall Farm,
																			Church Farmhouse and stable block at Church Farm). Potential negative biodiversity
																			impact; close proximity The Broads, CWS (Stalham Fen), arable / grazing land, part of
																			boundary comprised of mature hedgerow / trees. Localised potential to contribute to
																			and / or impact on GI network. Part loss of agricultural (1-3) land.
																			Social – Scores positively; edge of settlement, good access to peak time public
																			transport links, local healthcare service, education facilities, leisure and cultural
																			opportunities. Potential to provide new services.
																			Economic – Scores positively; edge of settlement, good access to employment,
																			potential employees, educational facilities, transport links and services / facilities.
																			Potential to accommodate a range of uses. High speed broadband in vicinity. Town
																			centre easily accessible from the site.

Site Ref	Settlement	Use	SA1	SA2	SA3	SA4	SA5	SA6	SA7	SA8	SA9	SA10	SA11	SA12	SA13	SA14	SA15	SA16	Overall Conclusion
Site Ref H27/1		Use Employment	+	++	5A3 +	++	0	- -	?	- -	-	+		N/A	++	++	++	+ +	Overall the site scores as <b>positive</b> Environmental – Scores neutral; edge of settlement, FZ1, low susceptibility GWF, not considered at risk of SWF (CC). Potential detrimental impact on landscape. Potential to affect setting of CA. Potential negative biodiversity impact; adjacent CWSs (Holt Country Park, Land south of High Kelling), close proximity CWS (Gravel Pit Lane), SAC (Norfolk Valley Fens), SSSI (Holt Lowes), arable, part of boundary comprised of mature hedgerow / trees. Localised potential to contribute to and / or impact on GI network. No loss of agricultural (1-3) land.  Social – Scores positively; edge of settlement.  Economic – Scores positively; edge of settlement, potential to provide a range of employment opportunities, good access to potential employees and transport links.
E10	N. Walsham	Employment	-	++	~	++	+	?	0	-	0	+	+	N/A	++	++	++	+	High speed broadband in vicinity.  Overall the site scores as positive Environmental – Scores positively; edge of settlement, FZ1, low / moderate to high susceptibility GWF, insignificant area potentially susceptible to SWF (CC). Could impact on allocated waste sites. Potential for remediation of contamination. Biodiversity impact uncertain; arable land, mature hedgerow / trees around and within site. Loss of agricultural (1-3) land.  Social – Scores positively; edge of settlement. Economic – Scores positively; edge of settlement, potential to provide a range of employment opportunities, good access to potential employees and transport links. High speed broadband in vicinity.
E7	Tattersett	Employment	~	++	~	2	2		0	~	-		+	N/A	++	++	-		Overall the site scores as negative  Environmental – Scores mixed; rural location, part PDL, FZ1, low susceptibility GWF, small areas potentially susceptible SWF (CC). Rural; potential to increase light / noise / odour pollution, possible significant detrimental impact on landscape but potential for improved screening of existing units. Potential for remediation of contamination. Potential to affect setting of Scheduled Ancient Monument. Potential negative biodiversity impact; close proximity SSSI (Syderstone Common), part PDL, part arable/grazing/scrub, some trees / hedgerow to parts of boundary. Part loss of agricultural (1-3) land.  Social – Scores negatively; remote from settlement.  Economic – Scores negatively; potential to provide a range of employment opportunities, access to potential employees, poor transport links. Not in area of fast broadband coverage. Likely to result in reliance on the car.

# Appendix D - Appraisal of Alternative Policy Options in the First Draft Local Plan (Part 1).

# **Sustainable Development Alternative Options**

Policy SD 1A Presumption in Favour of Sustainable Development – Rely on national policy and guidance.

SA objective	Effect	Timescale ST/MT/LT	Permanence T/P	Comments
1. To promote the efficient use of land, minimise the loss of undeveloped land, optimise the use of previously developed land (PDL), buildings and existing infrastructure and protect the most valuable agricultural land.	++	LT	P	The NPPF encourages the re-use of PDL and recognises the intrinsic value of the most versatile agricultural land.
2. To minimise waste generation and avoid the sterilisation of mineral resources.	?	ST	Р	The NPPF requires that mineral resources are safeguarded through defined Mineral Safeguarding Areas and weight is given to the economic benefits of extraction.
3. To limit water consumption to the capacity of natural processes and storage systems and to maintain and enhance water quality and quantity.	?	ST	Р	The NPPF states that strategic policies in Local Plans should set out an overall strategy in relation to waste management and set out the level of infrastructure required in relation to water management. As such reliance on the NPPF in this instance may not provide sufficient detail.
4. To continue to reduce contributions to climate change and mitigate and adapt against it and its effects.	+	ST	Р	Meeting the challenge to climate change is a key component of the NPPF and it sets out high level criteria that development should follow in relation to this objective.
5. To minimise pollution and to remediate contaminated land.	+	ST	Р	The NPPF gives substantial weight to the opportunities to remediate contaminated land.
6. To protect and enhance the areas' biodiversity and geodiversity assets (protected and unprotected species and designated and non-designated sites).	+	ST	P	The NPPF includes the presumption of Sustainable Development and in the case where policies in the Local Plan are seen as out of date only grant planning permission if there is a clear reason to do so in the NPPF, or adverse impacts of granting permission would significantly and demonstrably outweigh the benefits when assessed against the NPPF as a whole.
7. To increase the provision of green infrastructure.	+	MT	Р	Green Infrastructure (GI) includes broad elements of the natural environment and the NPPF promotes improved provision and access.
8. To protect, manage and where possible enhance the special qualities of the areas' landscapes, townscapes and seascapes (designated and non-designated) and their settings, maintaining and strengthening local distinctiveness and sense of place.	++	ST	P	The landscape and townscape form an important part of the environmental dimension of sustainable development. Development would have to conform to current surroundings and characteristics.
9. To protect, manage and where possible enhance the historic environment and their settings including addressing heritage at risk.	++	ST	Р	The landscape and townscape form an important part of the environmental dimension of sustainable development. Historic buildings will be protected from development in accordance with the NPPF. The NPPF sets out high level criteria that development should follow in relation to this objective.

10. To maintain and improve the quality of where people live and the quality of life of the population by promoting healthy lifestyles and access to services, facilities and opportunities that promote engagement and a healthy lifestyle (including open space), including reducing deprivation and inequality.	+	LT	Р	The social strand of sustainable development revolves around strong, vibrant healthy communities.
11. To reduce crime and the fear of crime.	0	LT	N/A	NPPF promotes development that does not undermine the quality of life or community cohesion but the NPPF's presumption for sustainable development must be taken as a whole and there is limited direction given to this indicator as a material consideration in this circumstance.
12. To ensure that everyone has the opportunity of a good quality, suitable and affordable home to meet their needs.	+	ST	Р	The social dimension of sustainable development states that the social role will be supported by providing the range of homes required to meet the needs of present and future generations.
13. To encourage sustainable economic development and education/skills training covering a range of sectors and skill levels to improve employment opportunities for residents.	+	MT-LT	Р	The economic dimension of sustainable development makes reference to a competitive economy. The NPPF places a high level of importance on job growth.
14. To encourage investment.	ý	ST	Р	The presumption encourages investment through the delivery of growth, however, in reliance on the NPPF presumption, the investment may not be brought forward in a planned and co-ordinated way.
15. To maintain and enhance town centres.	0	N/A	N/A	The economic dimension of sustainable development in the NPPF refers to a competitive economy but no specific reference to the role of town centres within this.
16. To reduce the need to travel and to promote the use of sustainable transport.	?	ST	Р	The social dimension of sustainable development states that the social role will be supported by providing the range of homes required to meet the needs of present and future generations. The economic objectives seek to build a competitive economy and to coordinating the provision of infrastructure, however, no specific reference is made to the promotion of sustainable transport in relation to growth in this regard.

Policy SD 2A - Community Led Development - Rely on national policy and guidance.

SA objective	Effect	Timescale	Permanence	Comments
		ST/MT/LT	T/P	
1. To promote the efficient use of land, minimise the loss of undeveloped land, optimise the use of previously developed land (PDL), buildings and existing	~	MT	Р	The NPPF encourages the re-use of PDL and recognises the intrinsic value of the most versatile agricultural land. The policy applies equally to towns and countryside and therefore community led development may come forward on PDL as well as on greenfield land.

infrastructure and protect the				
most valuable agricultural land.				
To minimise waste generation and avoid the sterilisation of mineral resources.	?	MT	P	The impact on waste generation is unclear. Any new site will produce additional waste, the exact impact and compatibility with this objective may depend on arrangements for recycling. Any sites assessment will include a review of mineral sites, which should be safeguarded in accordance with the NPPF.
3. To limit water consumption to the capacity of natural processes and storage systems and to maintain and enhance water quality and quantity.	?	LT	P	The NPPF requires Plans to address water supply issues and new development should be planned to avoid increase in vulnerability to the range of impacts arising from climate change. Reliance on the NPPF provides an overarching approach but does not allow decisions to be informed by local priorities. As such could result in uncertain effects against this objective.
4. To continue to reduce contributions to climate change and mitigate and adapt against it and its effects.	?	МТ	P	New developments, through reliance on the NPPF, are likely to result in increased car journeys and wider types of development as such there is the potential for increases in greenhouse gas emissions. The level of impact is uncertain but will depend on the location and scale of development.
5. To minimise pollution and to remediate contaminated land.	?	MT	Р	The NPPF gives substantial weight to the opportunities to remediate contaminated land.
6. To protect and enhance the areas' biodiversity and geodiversity assets (protected and unprotected species and designated and non-designated sites).	+	ST	P	The NPPF includes the presumption in favour of Sustainable Development and in the case where policies in the Local Plan are seen as out of date only grant planning permission if there is a clear reason to do so in the NPPF or adverse impacts of granting permission would significantly and demonstrably outweigh the benefits when assessed against the NPPF as a whole.
7. To increase the provision of green infrastructure.	?	MT	Р	Reliance on the NPPF includes the consideration of GI.
8. To protect, manage and where possible enhance the special qualities of the areas' landscapes, townscapes and seascapes (designated and non-designated) and their settings, maintaining and strengthening local distinctiveness and sense of place.	+	МТ	P	The landscape and townscape form an important part of the environmental dimension of sustainable development. The NPPF requires that planning policies should contribute to and enhance the natural and local environment including values landscapes, site of biodiversity and geodiversity, recognise the intrinsic character of the countryside and coastline. As such reliance on the NPPF would score positively against this objective.
9. To protect, manage and where possible enhance the historic environment and their settings including addressing heritage at risk.	+	MT	Р	As above.

10. To maintain and improve the quality of where people live and the quality of life of the population by promoting healthy lifestyles and access to services, facilities and opportunities that promote engagement and a healthy lifestyle (including open space), including reducing deprivation and inequality.	?	MT	P	The social strand of sustainable development revolves around strong, vibrant healthy communities. Reliance on the NPPF which provides an overarching approach could lead to inconsistent decision making.
11. To reduce crime and the fear of crime.	+	MT	Р	Safe and accessible development is promoted by the NPPF.
12. To ensure that everyone has the opportunity of a good quality, suitable and affordable home to meet their needs.	?	LT	Р	Reliance on the NPPF which provides an overarching approach and is supportive of affordable homes does not provide a specific criteria to base decisions around in this policy matter and as such could lead to inconsistent decision making and restrict the ability of local communities to bring forward specific schemes for their benefit based on local need.
13. To encourage sustainable economic development and education/skills training covering a range of sectors and skill levels to improve employment opportunities for residents.	?	LT	Р	This option would result in a policy gap. It would not enable the Council to apply a policy in terms of how it responds to the local circumstances in relation to employment or be able to apply a protocol or a clear decision making framework.
14. To encourage investment.	-	MT	Р	Reliance on the NPPF which provides an overarching approach and is supportive of investment does not provide a specific criterion to base decisions around in this policy matter and as such could lead to inconsistent decision making and a lack of investment in community facilities.
15. To maintain and enhance town centres.	?	MT	Р	Reliance on the NPPF provides an overarching approach but does not allow decisions to be informed by local priorities. As such could result in uncertain effects against this objective.
16. To reduce the need to travel and to promote the use of sustainable transport.	-	MT	Р	By not setting clear criteria for the types of development to be allowed through community development this approach could allow dispersed growth of land uses other than employment, thereby resulting in increased need to travel by unsustainable means.

# Policy SD 3A - Settlement Hierarchy – New settlement.

SA objective	Effect	Timescale	Permanence	Comments
		ST/MT/LT	T/P	
1. To promote the efficient use of land, minimise the loss of		LT	Р	Such an approach would require substantial use of greenfield land and may impact on the
undeveloped land, optimise the				potential of the limited existing brownfield sites

				Teal Branch III and the second
use of previously developed land (PDL), buildings and existing infrastructure and protect the most valuable agricultural land.				in the District. It could however include the re- use of former airbases, such an approach is highly likely to involve both brownfield and greenfield.
2. To minimise waste generation and avoid the sterilisation of mineral resources.	0	LT	Р	Development will increase the production of waste.
3. To limit water consumption to the capacity of natural processes and storage systems and to maintain and enhance water quality and quantity.	-	LT	Р	All new development will have an impact on water consumption. Anglian Water Management Plan confirms there is sufficient water capacity to meet growth, the plan outlines investment is required to ensure supply continues through the plan period. A new settlement is likely to involve significant development on greenfield land and would require significant upgrades in related infrastructure which are not currently planned through. Site specific factors and the design and landscaping proposed will also be important in ensuring compatibility with this objective.
4. To continue to reduce contributions to climate change and mitigate and adapt against it and its effects.	-	LT	Р	A new settlement would require significant new infrastructure and as such increase the requirement for resources in comparison to building adjacent to existing towns. It would however offer the opportunity to incorporate more modern layouts and adopt clear sustainability aims and allow greater reliance to future impacts of climate change. The size of the town required would likely be too small to become self-sufficient and as such lead to a reliance on services and employment elsewhere.
5. To minimise pollution and to remediate contaminated land.		МТ	P	Due to the predicted use of greenfield land, higher demand for resources and the potential for the reliance of services elsewhere, given the relatively small scale of growth this option would score poorly against this objective.
6. To protect and enhance the areas' biodiversity and geodiversity assets (protected and unprotected species and designated and non-designated sites).	?	LT	P	Compatibility with the objective will be dependent on specific site circumstances.
7. To increase the provision of green infrastructure.	+	LT	Р	By directing significant growth to a specific larger site there is the opportunity to incorporate open space requirements within the development from the design stage.
8. To protect, manage and where possible enhance the special qualities of the areas' landscapes, townscapes and seascapes (designated and non-designated) and their settings, maintaining	-	МТ	Р	The delivery of a new town would have a negative impact on the landscape. The degree of impact would depend on the location and in which landscape character area it is located.

and strengthening local distinctiveness and sense of place.				
9. To protect, manage and where possible enhance the historic environment and their settings including addressing heritage at risk.	?	MT-LT	Р	The historic environment includes town centres, and wider conservation areas as well as many rural buildings such as churches. The approach would direct growth to a new rural area. Impacts on listed buildings / rural settings are site specific but the approach is considered to have the potential to impact on the wider historic environment in relation to considerations around the dispersed nature of the historic environment across North Norfolk. The effects are however not known.
10. To maintain and improve the quality of where people live and the quality of life of the population by promoting healthy lifestyles and access to services, facilities and opportunities that promote engagement and a healthy lifestyle (including open space), including reducing deprivation and inequality.	0/-	LT	Р	The approach would see the ability to design from scratch a settlement and include such considerations as the provision of infrastructure such as schools, health services and affordable housing. However, the scale required to address the allocated need is considered not large enough to support the provision of a range of services and would still result in a reliance on services across the District. Delivery could also be slow and may follow residential development.
11. To reduce crime and the fear of crime.	?	?	?	Such design requirements will need to be assessed through the planning application stage.
12. To ensure that everyone has the opportunity of a good quality, suitable and affordable home to meet their needs.		LT	P	The approach would seek to concentrate growth in one part of the District, thus limiting access to new homes across the 373sq miles of the District (excluding the Broads Authority Area). The approach would also require a longer time frame to deliver homes by its very nature.
13. To encourage sustainable economic development and education/skills training covering a range of sectors and skill levels to improve employment opportunities for residents.	-	LT	P	By directing all of the new residential growth to one location the needs of the dispersed population may not be served in relation to this objective. Delivery would also be over a long term and not help address immediate and short term needs.
14. To encourage investment.	+	ST	P	The approach would lead to investment in the District, however this would be concentrated into one area and may have knock on (negative) effects elsewhere in the District.
15. To maintain and enhance town centres.	•	MT	Р	The approach would see the requirement for more local provision to support residential growth. However, given the scale of the development it may not be sufficient to support the full range of services and lead to a variety of destinations being chosen, spreading customer support across a number of towns. The quantitative and qualitative assessment undertaken in the 2017 retail study identified limited spending capacity to support new

		growth across the majority of the existing town centres. A concentration of retail investment in one location is likely to impact on investment in existing centres.
16. To reduce the need to travel and to promote the use of sustainable transport.	Ş	The size of the town required would likely be too small to become self-sufficient and as such lead to a reliance on services and employment elsewhere. Delivery would be spread over a longer time period resulting in short term reliance on unsustainable modes of transport. However, this may be avoided if the location is on an existing rail network. Public transport provision should improve over the longer period. Location would be a significant factor here as many rural locations including former airbases are remote and lack suitable road networks.

Policy SD 3B- Settlement Hierarchy – Rural dispersal.

SA objective	Effect	Timescale	Permanence	Comments
		ST/MT/LT	T/P	
1. To promote the efficient use of land, minimise the loss of undeveloped land, optimise the use of previously developed land (PDL), buildings and existing infrastructure and protect the most valuable agricultural land.		LT	Р	A dispersed approach to housing delivery would see development in a significant number of small rural communities and hamlets. Due to the limited amount of brownfield opportunities within most rural settlements, it is likely that development would require to be on agricultural land.
2. To minimise waste generation and avoid the sterilisation of mineral resources.	0	LT	Р	Development will increase the production of waste.
3. To limit water consumption to the capacity of natural processes and storage systems and to maintain and enhance water quality and quantity.		LT	Р	A dispersed approach is likely to require significant investment in water infrastructure and the upgrading of facilities in settlements. It may also require a reliance on soakaway rather than disposal and has the potential to impact on important groundwater source protection zones and principle aquifers.
4. To continue to reduce contributions to climate change and mitigate and adapt against it and its effects.	-	LT	P	A more dispersed strategy would lead to an increased number of smaller scale development across the District and could lead to greater requirements for resources and not benefit from economies of scale. It would also likely lead to an increased reliance and number of journeys in private car. It may also lead to greater pressure to build in areas which are currently identifies as areas of flood and impact on resilience measures.
5. To minimise pollution and to remediate contaminated land.	-	MT	Р	Due to the predicted use of greenfield land, higher demand for resources and the potential

				for the reliance on private car, given the relatively scale of growth this option would score poorly against this objective.
6. To protect and enhance the areas' biodiversity and geodiversity assets (protected and unprotected species and designated and non-designated sites).	-	LT	P	Compatibility with the objective will be dependent on the specific site, however the increased reliance on greenfield sites and more dispersed development has the potential for more sporadic impacts.
7. To increase the provision of green infrastructure.	-	LT	P	A more dispersed strategy would lead to an increased number of smaller scale development across the District. Such development is unlikely to be able to contribute to the enhanced off site provision or deliver on site provision.
8. To protect, manage and where possible enhance the special qualities of the areas' landscapes, townscapes and seascapes (designated and non-designated) and their settings, maintaining and strengthening local distinctiveness and sense of place.	-	МТ	Р	A more dispersed strategy would lead to an increased number of smaller scale development across the District. Such an approach would need to take into consideration the different landscape classifications and the varying valued features. The approach has the potential of delivering growth across significantly more of the landscape.
9. To protect, manage and where possible enhance the historic environment and their settings including addressing heritage at risk.	?	MT-LT	Р	The historic environment includes town centres, and wider conservation areas as well as many rural buildings such as churches. The approach would direct growth to significantly more locations across the District with the potential for harm to the historic environment, impacts on listed buildings / rural settings are site specific but the approach is considered to have the potential to impact on the wider historic environment in relation to considerations around the dispersed nature of the historic environment across North Norfolk. The effects are however not known.
10. To maintain and improve the quality of where people live and the quality of life of the population by promoting healthy lifestyles and access to services, facilities and opportunities that promote engagement and a healthy lifestyle (including open space), including reducing deprivation and inequality.	0/-	LT	P	The approach could see new development across a wide variety of settlements and provide opportunities for living in the countryside. Due to the anticipate smaller nature of schemes they are unlikely to contribute to the delivery of affordable homes due to the thresholds required and as such not improve the District's affordability ratio.
11. To reduce crime and the fear of crime.	ý	Ş	?	Such design requirements will need to be assessed through the planning application stage.
12. To ensure that everyone has the opportunity of a good quality, suitable and affordable home to meet their needs.	-	LT	Р	Due to the anticipate smaller nature of schemes they are unlikely to contribute to the delivery of affordable homes due to the thresholds required and as such not improve the District's delivery of affordable housing.

13. To encourage sustainable economic development and education/skills training covering a range of sectors and skill levels to improve employment opportunities for residents.	-	LT	Р	By directing all of the new residential growth across the District in a dispersed way the opportunity to access services and employment are diminished.
14. To encourage investment.	+	ST	Р	The approach would lead to investment in the District.
15. To maintain and enhance town centres.	0	МТ	P	The approach would see the requirement for more local provision to support residential growth. However, given the small scale of the developments in rural communities it may not be sufficient to support the full range of services and lead to a variety of destinations being chosen, spreading customer support across a number of towns.
16. To reduce the need to travel and to promote the use of sustainable transport.	-	ST	Р	The approach would lead to greater reliance on private car.

Policy SD 3C - Settlement Hierarchy – Settlement expansion with alternative distributions between places.

SA objective	Effect	Timescale	Permanence	Comments
		ST/MT/LT	T/P	
1. To promote the efficient use of land, minimise the loss of undeveloped land, optimise the use of previously developed land (PDL), buildings and existing infrastructure and protect the most valuable agricultural land.		LT	Р	The approach concentrates the majority of the growth into defined large growth towns and then smaller towns followed by to a lesser extent 4 service villages. The majority of development, whatever the numbers, will be on greenfield land, due to the limited opportunities for large scale growth on brownfield sites across the District.
2. To minimise waste generation and avoid the sterilisation of mineral resources.	0	LT	Р	Development will increase the production of waste.
3. To limit water consumption to the capacity of natural processes and storage systems and to maintain and enhance water quality and quantity.	-	LT	P	All new development will have an impact on water consumption. The policy will have a long term impact on water supply as it allocates for growth and facilitates demand in an area of water stress. The locational strategy has been informed by Anglian Water resource capacity and the Water Resource Management Plan and seeks to direct the majority of growth to existing urban areas where there is existing headroom. Altering the distribution may lead to a miss match between available capacity and would disregard the evidence.

4. To continue to reduce contributions to climate change	0	LT	Р	The locational strategy has been prepared with regard to a number of parameters and
and mitigate and adapt against it and its effects.				constraints including the SFRA incorporating climate change allowances and Anglian Water Management Plan. The majority of growth is directed at existing settlements and site selection directs preferred sites to areas of low risk from all sources of flooding. The main urban areas are the better connected in relation to public transport and as such offers the best change of promoting sustainable transport options and climate change resilience. Altering the numbers could have both positive and negative effects on the specific locations with regard climate change.
5. To minimise pollution and to remediate contaminated land.	+	MT	Р	By directing growth to the main areas and supporting Infill development in the main the policy scores positively against this objective.
6. To protect and enhance the areas' biodiversity and geodiversity assets (protected and unprotected species and designated and non-designated sites).	-	МТ	P	A number of settlements are heavily constrained by environmental, landscape and heritage considerations. Compatibility with the objective will be dependent on specific sites. The distribution of development has been carefully informed by consideration of landscape and environmental constraints and this approach which would see higher numbers to the more constrained areas of the District could result in the release of land which is considered to be environmentally constrained.
7. To increase the provision of green infrastructure.	+	LT	P	By directing significant growth to larger sites and the fringes of larger settlements there is an increased opportunity to enhance and deliver new GI. The impact and contributions to GI provision of the other settlements will depend on the future identification of opportunities, and the scale of development.
8. To protect, manage and where possible enhance the special qualities of the areas' landscapes, townscapes and seascapes (designated and non-designated) and their settings, maintaining and strengthening local distinctiveness and sense of place.		MT	P	A number of settlements are heavily constrained by environmental, landscape and heritage considerations. Compatibility with the objective will be dependent on specific sites. The distribution of development has been carefully informed by consideration of landscape and environmental constraints and this approach which would see higher numbers to the more constrained areas of the District could result in the release of land which is considered to be environmentally constrained.
9. To protect, manage and where possible enhance the historic environment and their settings including addressing heritage at risk.	-	MT	Р	A number of settlements are heavily constrained by environmental, landscape and heritage considerations. Compatibility with the objective will be dependent on specific sites. The distribution of development has been carefully informed by consideration of landscape and environmental constraints and this approach which would see higher numbers to the more constrained areas of the District

				could result in the release of land which is considered to be environmentally constrained.
10. To maintain and improve the quality of where people live and the quality of life of the population by promoting healthy lifestyles and access to services, facilities and opportunities that promote engagement and a healthy lifestyle (including open space), including reducing deprivation and inequality.	0/-	LΤ	P	The distribution of growth has been carefully informed by a number of considerations and evidence, including pipeline developments. The approach sees the main growth directed towards the most sustainable locations in terms of access to services and as such provides the opportunity to support and enhance service provision. Significantly altering the distribution numbers has the potential to create a mismatch between the capacity of places to support growth in relation to jobs, infrastructure, and services and as such the potential to impact negatively on access to services and inequality.
11. To reduce crime and the fear of crime.	Ş	?	?	Such design requirements will need to be assessed through the planning application stage.
12. To ensure that everyone has the opportunity of a good quality, suitable and affordable home to meet their needs.	+	LT	Р	The policy seeks to provide new housing across the District in the most sustainable locations. The approach includes allocation of sites in service villages of high enough numbers to enable a proportion of affordable housing to be provided on site in each location. Altering the numbers across the District in the same locations could reduce provision in the smaller settlements but at the same time increase elsewhere. The effects although uncertain at settlement level remain positive in a broad sense.
13. To encourage sustainable economic development and education/skills training covering a range of sectors and skill levels to improve employment opportunities for residents.	?	LT	Р	The approach could see a mismatch between capacity of places to support growth and the available services.
14. To encourage investment.	+	ST	Р	The approach would lead to investment in the District.
15. To maintain and enhance town centres.	?	MT	Р	The approach would not be based on service provision and could lead to a mismatch between capacity of places to support growth having regard to the available services.
16. To reduce the need to travel and to promote the use of sustainable transport.	~	МТ	Р	The approach directs growth to the larger settlements with services but also a number of smaller settlements with varying degree of services. Higher numbers in the lower order settlements which are less served by public transport will lead to more reliance on the private car. Whereas higher numbers in the larger settlements could lead to less reliance on private car.

SD 4A - Development in the Countryside - Allow for more growth in the countryside policy area including the building of new homes in a more extensive range of locations.

SA objective	Effect	Timescale	Permanence	Comments
		ST/MT/LT	T/P	
1. To promote the efficient use of land, minimise the loss of undeveloped land, optimise the use of previously developed land (PDL), buildings and existing infrastructure and protect the most valuable agricultural land.		ST	P	There is limited PDL within North Norfolk and as such the majority of development is likely to occur on undeveloped land.
2. To minimise waste generation and avoid the sterilisation of mineral resources.	0			Development will increase the production of waste. Through the concentration and coordination of plan led growth, waste should be kept to a minimum. The policy provides a framework to consider which sort of development potentially would be allowed in countryside locations. Development that accords with the appropriate Minerals and Waste Development Plan is one such category.
3. To limit water consumption to the capacity of natural processes and storage systems and to maintain and enhance water quality and quantity.				All new development will have an impact on water consumption. The specific impacts are dependent on a number of parameters, not least WWT capacity, network capacity / investment and site specific / design. Allowing more development over increased rural areas increases the potential to score negatively against this criteria.
4. To continue to reduce contributions to climate change and mitigate and adapt against it and its effects.	-	ST	P	Compatibility with this objective will depend on location and type of development. The approach would increase the amount of new building in often remote areas, result in additional commuting to jobs, services and facilities, and could lead to more reliance on private car in relation to some types of development. Overall the effects remain negative in relation to mitigate and adopt to climate change.
5. To minimise pollution and to remediate contaminated land.	ş	?	?	The approach has the potential to increase reliance on private car and increase emissions however it also has the potential to remediate contaminated land in rural locations. The effects against the objective remain unknown and are scheme specific.
6. To protect and enhance the areas' biodiversity and geodiversity assets (protected and unprotected species and designated and non-designated sites).	-	ST- LT	Р	Compatibility with this objective is likely to be dependent on location and scheme parameters however given that the approach would increase the amount and distribution of new building in often remote areas of the District the approach scores negatively in this case.
7. To increase the provision of green infrastructure.	-/0	ST	Р	It is unlikely that the approach would lead to additional provision in relation to increased

				distribution of small scale development in rural locations.
8. To protect, manage and where possible enhance the special qualities of the areas' landscapes, townscapes and seascapes (designated and non-designated) and their settings, maintaining and strengthening local distinctiveness and sense of place.	-	ST	T/P	The approach could introduce development into the countryside on an increased scale and sporadic in nature.
9. To protect, manage and where possible enhance the historic environment and their settings including addressing heritage at risk.		ST	P	The approach allows for the provision of additional new housing and other forms of development in the countryside but does not identify specific sites. The approach would increase the amount and distribution of new building in often remote areas of the District and as such given the wide spread historic environment scores negatively against this objective.
10. To maintain and improve the quality of where people live and the quality of life of the population by promoting healthy lifestyles and access to services, facilities and opportunities that promote engagement and a healthy lifestyle (including open space), including reducing deprivation and inequality.	-	ST	P	The policy is likely to improve access to countryside housing, however result in additional commuting to jobs, services and facilities, and risks undermining the rural character of the District.
11. To reduce crime and the fear of crime.	N/A	N/A	N/A	
12. To ensure that everyone has the opportunity of a good quality, suitable and affordable home to meet their needs.	+	ST	P	The policy is likely to bring positive benefits and improve access to affordable housing, addressing inequality in areas outside settlements through assisting in the delivery of affordable housing in conjunction with specific exception site policy in this Plan.
13. To encourage sustainable economic development and education/skills training covering a range of sectors and skill levels to improve employment opportunities for residents.	?	MT- LT	Р	The approach is unlikely to result in substantial growth in relation to this objective however the effects are uncertain.
14. To encourage investment.	+	ST	Р	The approach has the effect of encouraging investment into the District.
15. To maintain and enhance town centres.	N/A	N/A	N/A	
16. To reduce the need to travel and to promote the use of sustainable transport.		ST	Р	The approach is supportive of more dispersed growth and as such may increase reliance on private transport as many rural locations are not supported by sustainable transport options and

		are too distant from settlements with services. It would result in additional commuting to jobs, services and facilities.

#### Policy SD 5 - Developer Contributions and Viability.

It is not considered that there is a reasonable alternative to the approach proposed. The NPPF requires the Council to consider viability and set out the strategic approach to infrastructure delivery in order to ensure that developments are well supported and that there is transparency in the process. As such the approach is in line with that envisaged in the NPPF, adds local distinction and is positively prepared. Not setting out such a policy would result in an uncertain outcome.

Policy SD 6A - Provision & Retention of Local Facilities & Services – Rely on national policy and guidance.

SA objective	Effect	Timescale	Permanence	Comments
		ST/MT/LT	T/P	
1. To promote the efficient use of land, minimise the loss of undeveloped land, optimise the use of previously developed land (PDL), buildings and existing infrastructure and protect the most valuable agricultural land.	N/A	N/A	N/A	
2. To minimise waste generation and avoid the sterilisation of mineral resources.	?	MT	Р	The impact on waste generation is unclear. Any new site will produce additional waste, the exact impact and compatibility with this objective may depend on arrangements for recycling. Any sites assessment will include a review of mineral sites.
3. To limit water consumption to the capacity of natural processes and storage systems and to maintain and enhance water quality and quantity.	0	MT	P	The impact of potential development through this policy on water consumption and quality are uncertain. Any development will need to have regard to specific water efficiency policies and design in this Local Plan. The policy is likely to bring forward limited new growth and the effects are considered to be neutral.
4. To continue to reduce contributions to climate change and mitigate and adapt against it and its effects.	0	MT	P	The NPPF gives support for a prosperous rural economy and the retention of accessible local services and community facilities. Reliance is likely to result in further growth pressures for residential housing and other developments such as rural tourism. This approach may restrict development to those more accessible communities, however there is scope in the NPPF to recognise the need to support rural communities beyond existing settlements. The level of impact on this objective is envisaged to

				be small but will depend on the location and scale of development.
5. To minimise pollution and to remediate contaminated land.	0	MT	P	New developments through this policy are likely to result in reduction of need to travel long distances and reduce greenhouse gas emissions. The level of impact is envisaged to be small but will depend on the location and scale of development.
6. To protect and enhance the areas' biodiversity and geodiversity assets (protected and unprotected species and designated and non-designated sites).	N/A	N/A	N/A	Planning policies and decisions should ensure that new development is appropriate. The NPPF sets out clear principles for decision making in relation to matters of biodiversity and geodiversity. This approach scores positively in this respect. However, this is not the focus of this specific topic and therefore the indicator is considered not applicable in this instance.
7. To increase the provision of green infrastructure.	N/A	N/A	N/A	
8. To protect, manage and where possible enhance the special qualities of the areas' landscapes, townscapes and seascapes (designated and non-designated) and their settings, maintaining and strengthening local distinctiveness and sense of place.	?	ST	P	Overarching decisions should ensure that new development is appropriate for its location taking into account the likely effects of pollution on health, living conditions and the natural environment, as well as the potential sensitivity of the site or the wider area to impacts that could arise from the development. However reliance on the NPPF may not provide a specific criterion to base decisions around in this policy matter and as such could lead to inconsistent decision making and uncertain effects.
9. To protect, manage and where possible enhance the historic environment and their settings including addressing heritage at risk.	?	N/A	N/A	The landscape and townscape form an important part of the environmental dimension of sustainable development. Historic buildings will be protected from development in accordance with the NPPF. The NPPF sets out high level criteria that development should follow in relation to this objective, however by not taking into consideration specific local considerations the approach could lead to inconsistent decision making in relation to this objective.
10. To maintain and improve the quality of where people live and the quality of life of the population by promoting healthy lifestyles and access to services, facilities and opportunities that promote engagement and a healthy lifestyle (including open space), including reducing deprivation and inequality.	?	ST	P	This option would result in an uncertain outcome in terms of performance against sustainability objectives. The approach would be more vulnerable to national policy changes and does not create a clear decision making framework at a local level. Although the NPPF requires a positive planning around local services including to guard against unnecessary loss it does not set out detailed local criteria or priorities for decision making in this instance. Reliance is therefore uncertain.
11. To reduce crime and the fear of crime.	N/A	N/A	N/A	

12. To ensure that everyone has the opportunity of a good quality, suitable and affordable home to meet their needs.	N/A	N/A	N/A	
13. To encourage sustainable economic development and education/skills training covering a range of sectors and skill levels to improve employment opportunities for residents.	N/A	N/A	N/A	
14. To encourage investment.	?	ST	Р	The approach provides the broad framework for investment but provides little direction
15. To maintain and enhance town centres.	?	MT	P	The approach provides a broad framework that supports the retention of important local services. However reliance on the NPPF may not provide a specific criterion to base decisions around in this policy matter and as such could lead to inconsistent decision making and uncertain effects.
16. To reduce the need to travel and to promote the use of sustainable transport.	?	MT	P	The approach provides a broad framework that supports the use of sustainable transport.  However reliance on the NPPF may not provide a specific criterion to base decisions around in this policy matter and as such could lead to inconsistent decision making and uncertain effects.

Policy SD 7A - Renewable Energy - Devolve the identification of suitable areas for onshore wind to neighbourhood planning groups and not to restrict wind energy development to areas outside those classed as high sensitivity in the landscape sensitivity study.

SA objective	Effect	Timescale	Permanence	Comments
		ST/MT/LT	T/P	
1. To promote the efficient use of land, minimise the loss of undeveloped land, optimise the use of previously developed land (PDL), buildings and existing infrastructure and protect the most valuable agricultural land.		ST	P/T	Renewable energy schemes often require the use of undeveloped land. The approach would not provide certainty in approach for the majority of District.
2. To minimise waste generation and avoid the sterilisation of mineral resources.	+	ST	Р	Any policy approach would still have to have required to the NPPF and avoid the sterilisation of mineral resources.
3. To limit water consumption to the capacity of natural processes and storage systems and to maintain and enhance water quality and quantity.	+	MT- LT	Р	Proposals for the production of renewable energy would assist in a reduction in water cooling and use of water resources at existing fossil fuel energy plants. The effects of this would be national.
4. To continue to reduce contributions to climate change	-	ST-LT	Р	The approach could lead to a variety of approaches being taken across the District. This

and mitigate and adapt against it and its effects.				option would result in a policy gap. It would not enable the Council to apply a policy in terms of how it responds to the local circumstances in relation to wind energy or be able to apply a protocol or a clear decision making framework. Given the low take up of Neighbourhood Planning across the District and the absence to date of those who are bringing forward neighbourhood plans to positively address this issue it is considered the approach would not be positive against this objective.
5. To minimise pollution and to remediate contaminated land	-	ST	Р	The approach would see more uncertainty in this area result in a policy gap.
6. To protect and enhance the areas' biodiversity and geodiversity assets (protected and unprotected species and designated and non-designated sites).	-	ST	P	Compatibility with the objective will depend on specific proposals, sites and neighbourhood plans however by not restricting wind development across all areas of the District the approach has the potential to score negatively against this objective.
7. To increase the provision of green infrastructure.	N/A	N/A	N/A	No effect.
8. To protect, manage and where possible enhance the special qualities of the areas' landscapes, townscapes and seascapes (designated and non-designated) and their settings, maintaining and strengthening local distinctiveness and sense of place.	-	ST	Т	Compatibility with the objective will depend on specific proposals, sites and neighbourhood plans however by not restricting wind development across all areas of the District the approach has the potential to score negatively against this objective.
9. To protect, manage and where possible enhance the historic environment and their settings including addressing heritage at risk.	-	?	Т	Compatibility with the objective will depend on specific proposals, sites and neighbourhood plans however by not restricting wind development across all areas of the District the approach has the potential to score negatively against this objective.
10. To maintain and improve the quality of where people live and the quality of life of the population by promoting healthy lifestyles and access to services, facilities and opportunities that promote engagement and a healthy lifestyle (including open space), including reducing deprivation and inequality.	N/A	N/A	N/A	
11. To reduce crime and the fear of crime.	N/A	N/A	N/A	
12. To ensure that everyone has the opportunity of a good quality, suitable and affordable home to meet their needs.	N/A	N/A	N/A	

13. To encourage sustainable economic development and education/skills training covering a range of sectors and skill levels to improve employment opportunities for residents.	N/A	N/A	N/A	
14. To encourage investment.	-/?	ST	Р	The approach would introduce considerable uncertainty over the long term and negatively in the short term.
15. To maintain and enhance town centres.	N/A	N/A	N/A	
16. To reduce the need to travel and to promote the use of sustainable transport.	N/A	N/A	N/A	

Policy SD 8A - Full Fibre to Premises - Introduce a policy that supports the provision of Full Fibre to Premises but stops short of requiring a specific level of provision.

It is not considered that there is a reasonable alternative to the approach proposed.

Government guidance and National Policy states that the delivery of FTTP should be a priority. By not requiring a specific level of provision would mean a missed opportunity to have a local policy that fully reflects the NPPF and Government strategy, resulting in piecemeal provision. It is not considered that there is a reasonable alternative to the approach proposed. The preferred approach builds on the NPPF and provides clarity as to the expectations from development.

Policy SD 9A - Telecommunication Infrastructure - Introduce a policy that supports the provision of telecommunications infrastructure but does not have policy controls on sharing, siting and appearance.

SA objective	Effect	Timescale	Permanence	Comments
		ST/MT/LT	T/P	
1. To promote the efficient use of land, minimise the loss of undeveloped land, optimise the use of previously developed land (PDL), buildings and existing infrastructure and protect the most valuable agricultural land.	?	?	?	Technical considerations and requirements of some infrastructure will dictate that a countryside location is required. However the approach requirements seek to minimise new infrastructure, share existing platforms and keep new masts to a minimum.
2. To minimise waste generation and avoid the sterilisation of mineral resources.	N/A	N/A	N/A	
3. To limit water consumption to the capacity of natural processes and storage systems and to maintain and enhance water quality and quantity.	N/A	N/A	N/A	

4. To continue to reduce contributions to climate change and mitigate and adapt against it and its effects.	N/A	N/A	N/A	
5. To minimise pollution and to remediate contaminated land.	N/A	N/A	N/A	
6. To protect and enhance the areas' biodiversity and geodiversity assets (protected and unprotected species and designated and non-designated sites).	~	ST	Р	The approach would not specifically provide a framework to assess this objective. There will be a reliance on non-locally specific considerations with the potential that the approach would impact on the Council's ability to deliver on the Plans overarching objectives adequately.
7. To increase the provision of green infrastructure.	N/A	N/A	N/A	
8. To protect, manage and where possible enhance the special qualities of the areas' landscapes, townscapes and seascapes (designated and non-designated) and their settings, maintaining and strengthening local distinctiveness and sense of place.	2	ST	P	Such an approach would not allow local considerations of sharing, siting and appearance to be considered in relation to the specific environmental considerations of the District. As such could result in uncertain effects against this objective.
9. To protect, manage and where possible enhance the historic environment and their settings including addressing heritage at risk.	2	ST	Р	Such an approach would not allow local considerations of sharing, siting and appearance to be considered in relation to the specific environmental considerations of the District. As such could result in uncertain effects against this objective.
10. To maintain and improve the quality of where people live and the quality of life of the population by promoting healthy lifestyles and access to services, facilities and opportunities that promote engagement and a healthy lifestyle (including open space), including reducing deprivation and inequality.	+	MT- LT	Р	The approach seeks to ensure that all residential and employment developments consider mobile telecommunication requirements and as such is positive towards this objective.
11. To reduce crime and the fear of crime.	N/A	N/A	N/A	
12. To ensure that everyone has the opportunity of a good quality, suitable and affordable home to meet their needs.	N/A	N/A	N/A	
13. To encourage sustainable economic development and education/skills training covering a range of sectors and skill levels	+	МТ	Р	A good telecommunication network is essential to the development of the local economy and the approach is compatible with this objective.

to improve employment opportunities for residents.				
14. To encourage investment.	2	ST- LT	P	Reliance on the NPPF provides an overarching approach but does not allow decisions to be informed by local priorities. As such could result in uncertain effects against this objective.
15. To maintain and enhance town centres.	-	ST	Р	By not considering the siting, sharing and appearance, installation could have a negative effect on the appearance of town centres and the many conservation areas across the District.
16. To reduce the need to travel and to promote the use of sustainable transport.	+	MT-LT	P	The approach allows for improvements in the network, as such improved communication can enable more opportunities to work from home and help to reduce peak transport on the road network as well as allowing public transport in rural areas invest in better communications, thus promoting sustainable transport.

## Policy SD 10A – Flood Risk & Surface Water Drainage – Rely on national policy and guidance.

SA objective	Effect	Timescale	Permanence	Comments
		ST/MT/LT	T/P	
1. To promote the efficient use of land, minimise the loss of undeveloped land, optimise the use of previously developed land (PDL), buildings and existing infrastructure and protect the most valuable agricultural land.	N/A	N/A	N/A	
2. To minimise waste generation and avoid the sterilisation of mineral resources.	N/A	N/A	N/A	
3. To limit water consumption to the capacity of natural processes and storage systems and to maintain and enhance water quality and quantity.	+	MT- LT	Р	Reliance on the NPPF requires developers to, mitigate any flood risk through design and the implementation of sustainable drainage systems taking account of advice from the Lead Local Flood Authority.
4. To continue to reduce contributions to climate change and mitigate and adapt against it and its effects.	+	MT-LT	Р	Reliance on the NPPF would include the requirement to take into account current and future impacts of climate change, avoid flood risk where possible and manage any residual risk.
5. To minimise pollution and to remediate contaminated land.	N/A	N/A	N/A	
6. To protect and enhance the areas' biodiversity and geodiversity assets (protected and unprotected species and	N/A	N/A	N/A	

designated and non-designated sites).				
7. To increase the provision of green infrastructure.	N/A	N/A	N/A	
8. To protect, manage and where possible enhance the special qualities of the areas' landscapes, townscapes and seascapes (designated and non-designated) and their settings, maintaining and strengthening local distinctiveness and sense of place.	N/A	N/A	N/A	
9. To protect, manage and where possible enhance the historic environment and their settings including addressing heritage at risk.	N/A	N/A	N/A	
10. To maintain and improve the quality of where people live and the quality of life of the population by promoting healthy lifestyles and access to services, facilities and opportunities that promote engagement and a healthy lifestyle (including open space), including reducing deprivation and inequality.	+	ST	Р	The approach would direct development away from areas of flood risk and requires appropriate mitigation where necessary. As such it scores positively against this indicator.
11. To reduce crime and the fear of crime.	N/A	N/A	N/A	
12. To ensure that everyone has the opportunity of a good quality, suitable and affordable home to meet their needs.	+	ST	P	The policy scores positive against this objective by seeking to minimise the effects of flood risk on development and not increase flood risk in other areas.
13. To encourage sustainable economic development and education/skills training covering a range of sectors and skill levels to improve employment opportunities for residents.	N/A	N/A	N/A	
14. To encourage investment.	N/A	N/A	N/A	
15. To maintain and enhance town centres.	N/A	N/A	N/A	
16. To reduce the need to travel and to promote the use of sustainable transport.	N/A	N/A	N/A	

Policy SD 11A - Coastal Erosion - Introduce a policy to reduce the risk from coastal change that specifies how development proposals within the Coastal Change Management Area will be resisted and seeks to prevent increases in coastal erosion from changes in surface water run-off.

SA objective	Effect	Timescale	Permanence	Comments
		ST/MT/LT	T/P	
1. To promote the efficient use of land, minimise the loss of undeveloped land, optimise the use of previously developed land (PDL), buildings and existing infrastructure and protect the most valuable agricultural land.	+	ST	P	By seeking to prevent development in the Coastal Change Management Area (CCMA), except where it results in no increased risk to life or significant increase in risk to property, this approach scores positively against the first part of this objective.
To minimise waste generation and avoid the sterilisation of mineral resources.	N/A	N/A	N/A	
3. To limit water consumption to the capacity of natural processes and storage systems and to maintain and enhance water quality and quantity.	N/A	N/A	N/A	
4. To continue to reduce contributions to climate change and mitigate and adapt against it and its effects.	0	ST	P	The impact of this approach which seeks to prevent development within the CCMA would have a positive effect on this indicator by limiting risk of new development being located in at risk areas. However, this option does not give consideration of coastal change on development which may be affected by such change but is located outside a designated CCMA. The overall effect is neutral.
5. To minimise pollution and to remediate contaminated land.	0	MT-LT	Т	By restricting inappropriate development within the CCMA, longer term risk of pollution caused by demolition and coastal erosion should be restricted but the approach does not address this objective outside of the designated areas. The overall effect is neutral.
6. To protect and enhance the areas' biodiversity and geodiversity assets (protected and unprotected species and designated and non-designated sites).	N/A	N/A	N/A	
7. To increase the provision of green infrastructure.	N/A	N/A	N/A	
8. To protect, manage and where possible enhance the special qualities of the areas' landscapes, townscapes and seascapes (designated and non-designated) and their settings, maintaining	?	MT-LT	P	The policy seeks to protect and manage areas identified as at risk of coastal erosion, the extent to which this approach would effect this objective is uncertain due to its limited area of application.

and strengthening local distinctiveness and sense of place.				
9. To protect, manage and where possible enhance the historic environment and their settings including addressing heritage at risk.	N/A	N/A	N/A	
10. To maintain and improve the quality of where people live and the quality of life of the population by promoting healthy lifestyles and access to services, facilities and opportunities that promote engagement and a healthy lifestyle (including open space), including reducing deprivation and inequality.	0	ST	P	The restrictive nature of the policy will operate to direct development away from high risk areas. The limited area of application (within the CCMA) in this approach would result in a neutral impact against this objective.
11. To reduce crime and the fear of crime.	N/A	N/A	N/A	
12. To ensure that everyone has the opportunity of a good quality, suitable and affordable home to meet their needs.	N/A	N/A	N/A	
13. To encourage sustainable economic development and education/skills training covering a range of sectors and skill levels to improve employment opportunities for residents.	N/A	N/A	N/A	
14. To encourage investment.	N/A	N/A	N/A	
15. To maintain and enhance town centres.	N/A	N/A	N/A	
16. To reduce the need to travel and to promote the use of sustainable transport.	N/A	N/A	N/A	

### Policy SD 12A - Coastal Adaptation - Rely on national policy and guidance.

SA objective	Effect	Timescale	Permanence	Comments
		ST/MT/LT	T/P	
1. To promote the efficient use of land, minimise the loss of undeveloped land, optimise the use of previously developed land (PDL), buildings and existing infrastructure and protect the most valuable agricultural land.	0	ST-MT	Р	Reliance on the NPPF provides an overarching approach to matters of coastal change which could, in part, have positive effects in relation to this objective. Lack of specific detail could result in inconsistent decision making and uncertain outcomes. Overall the effect would be neutral.

To minimise waste generation and avoid the sterilisation of mineral resources.	?	MT-LT	Р	The impact of development through this approach on water consumption and quality are uncertain due to a lack of specific criteria against which to judge proposals.
3. To limit water consumption to the capacity of natural processes and storage systems and to maintain and enhance water quality and quantity.	N/A	N/A	N/A	
4. To continue to reduce contributions to climate change and mitigate and adapt against it and its effects.	+	MT-LT	Р	The NPPF sets out clear principles for decision making in relation to matters of coastal change which can be climate related and thereby scores positively against this objective. However the lack of specific locally informed criteria limits the ability of this approach.
5. To minimise pollution and to remediate contaminated land	?	MT-LT	Р	Reliance on the NPPF which provides an overarching approach could lead to inconsistent decision making. The effects of which are uncertain.
6. To protect and enhance the areas' biodiversity and geodiversity assets (protected and unprotected species and designated and non-designated sites).	N/A	N/A	N/A	
7. To increase the provision of green infrastructure.	N/A	N/A	N/A	
8. To protect, manage and where possible enhance the special qualities of the areas' landscapes, townscapes and seascapes (designated and non-designated) and their settings, maintaining and strengthening local distinctiveness and sense of place.	?	MT-LT	Р	Reliance on the NPPF provides an overarching approach but does not give detail of how to ensure local distinctiveness is maintained and strengthened, this could result in inconsistent decision making. The effects of which are uncertain.
9. To protect, manage and where possible enhance the historic environment and their settings including addressing heritage at risk.	N/A	N/A	N/A	
10. To maintain and improve the quality of where people live and the quality of life of the population by promoting healthy lifestyles and access to services, facilities and opportunities that promote engagement and a healthy lifestyle (including open space), including reducing deprivation and inequality.	~	ST- LT	Р	Reliance on the NPPF does not detail how development and infrastructure at risk from coastal change could be relocated. This creates uncertainty and could result in inconsistent decision making resulting in deprivation and inequality. The effect in relation to this indicator is mixed.

11. To reduce crime and the fear of crime.	N/A	N/A	N/A	
12. To ensure that everyone has the opportunity of a good quality, suitable and affordable home to meet their needs.	?	MT- LT	Р	Reliance on the NPPF does not detail how dwellings at risk from coastal change could be relocated, this could have some negative impact against this indicator. Overall the effect in relation to this indicator is uncertain.
13. To encourage sustainable economic development and education/skills training covering a range of sectors and skill levels to improve employment opportunities for residents.	N/A	N/A	N/A	
14. To encourage investment.	-	MT-LT	Р	By not specifying detailed criteria for how properties at risk from coastal change will be managed, this approach does not encourage investment due to lack of certainty. The effect against this indicator is negative.
15. To maintain and enhance town centres.	N/A	N/A	N/A	
16. To reduce the need to travel and to promote the use of sustainable transport.	N/A	N/A	N/A	

#### Policy SD 13A - Pollution & Hazard Prevention and Minimisation - Rely on national policy and guidance.

SA objective	Effect	Timescale	Permanence	Comments
		ST/MT/LT	T/P	
1. To promote the efficient use of land, minimise the loss of undeveloped land, optimise the use of previously developed land (PDL), buildings and existing infrastructure and protect the most valuable agricultural land.	0	ST	Р	Reliance on the NPPF would in part have a positive effect on this objective by requiring the remediation of contaminated land thereby optimising the use of PDL. Lack of specific detail on which to base decisions results in a neutral effect.
2. To minimise waste generation and avoid the sterilisation of mineral resources.	Ş	ST	Р	Reliance on the NPPF which provides an overarching approach could result in inconsistent decision making. The results of which are uncertain.
3. To limit water consumption to the capacity of natural processes and storage systems and to maintain and enhance water quality and quantity.	?	МТ	Р	This approach includes a requirement to prevent new and existing development from contributing to, being put at unacceptable risk from, or being adversely affected by, unacceptable levels of water pollution but lacks specific criteria to guide decision making the effects of which are uncertain.
4. To continue to reduce contributions to climate change	N/A	N/A	N/A	

and mitigate and adapt against it and its effects.				
5. To minimise pollution and to remediate contaminated land.	+	ST- LT	P	The NPPF sets out clear principles for decision making in relation to matters of pollution but lacks specific detail of how to deliver in relation to local priorities / circumstances, introducing uncertainty. Nevertheless this approach would have a positive effect on this indicator.
6. To protect and enhance the areas' biodiversity and geodiversity assets (protected and unprotected species and designated and non-designated sites).	0	MT	Р	The NPPF sets out clear principles for decision making in relation to matters of pollution including requiring decision making to ensure that new development is appropriate for its location taking into account the effects of pollution on the natural environment. Lack of specific detail of how to deliver in relation to local priorities / circumstances results in inconsistent decision making. This approach would have a neutral effect on this indicator.
7. To increase the provision of green infrastructure.	N/A	N/A	N/A	
8. To protect, manage and where possible enhance the special qualities of the areas' landscapes, townscapes and seascapes (designated and non-designated) and their settings, maintaining and strengthening local distinctiveness and sense of place.	?	MT	P	The NPPF sets out clear principles for decision making in relation to matters of pollution which contributes positively to the protection of the area but this overarching approach does not allow decisions to be informed by local priorities. As such could result in uncertain effects against this objective.
9. To protect, manage and where possible enhance the historic environment and their settings including addressing heritage at risk.	N/A	N/A	N/A	
10. To maintain and improve the quality of where people live and the quality of life of the population by promoting healthy lifestyles and access to services, facilities and opportunities that promote engagement and a healthy lifestyle (including open space), including reducing deprivation and inequality.	0	MT	P	The overarching approach of the NPPF scores positively against this objective. However, a lack of specific detail on which to base decisions in order to achieve the objectives results in a neutral effect.
11. To reduce crime and the fear of crime.	N/A	N/A	N/A	
12. To ensure that everyone has the opportunity of a good quality, suitable and affordable home to meet their needs.	?	MT	P	Reliance on the NPPF which provides an overarching approach could lead to inconsistent decision making. As such could result in uncertain effects against this objective.
13. To encourage sustainable economic development and	?	MT	Р	This approach requires that development should, wherever possible, help to improve local

education/skills training covering a range of sectors and skill levels to improve employment opportunities for residents.				environmental conditions; this would apply to economic development. However, a lack of specific detail on which to base decisions could result in uncertain effects against this objective.
14. To encourage investment.	N/A	N/A	N/A	
15. To maintain and enhance town centres.	N/A	N/A	N/A	
16. To reduce the need to travel and to promote the use of sustainable transport.	0	MT	N/A	Reliance on the NPPF which provides an overarching approach but lacks specific criteria against which to make decisions could lead to inconsistent decision making. This approach is considered to have a neutral effect on this indicator.

Policy SD 14A - Transport Impact of New Development - Rely on national policy and guidance.

SA objective	Effect	Timescale	Permanence	Comments
		ST/MT/LT	T/P	
1. To promote the efficient use of land, minimise the loss of undeveloped land, optimise the use of previously developed land (PDL), buildings and existing infrastructure and protect the most valuable agricultural land.	N/A	N/A	N/A	
2. To minimise waste generation and avoid the sterilisation of mineral resources.	N/A	N/A	N/A	
3. To limit water consumption to the capacity of natural processes and storage systems and to maintain and enhance water quality and quantity.	N/A	N/A	N/A	
4. To continue to reduce contributions to climate change and mitigate and adapt against it and its effects.	0	MT	P	Reliance on the NPPF provides an overarching approach that could have positive effects in relation to this objective, but does not provide specific criteria to ensure delivery of wider environmental benefits which could lead to inconsistent decision making. This approach would have a neutral effect on this indicator.
5. To minimise pollution and to remediate contaminated land.	?	MT	P	Reliance on the NPPF which provides an overarching approach could lead to inconsistent decision making. The effects of which are uncertain.
6. To protect and enhance the areas' biodiversity and geodiversity assets (protected and unprotected species and	N/A	N/A	N/A	

designated and non-designated sites).				
7. To increase the provision of green infrastructure.	?	MT	P	Reliance on the NPPF which provides an overarching approach could lead to inconsistent decision making which would not ensure increased provision of GI. The effects of which are uncertain.
8. To protect, manage and where possible enhance the special qualities of the areas' landscapes, townscapes and seascapes (designated and non-designated) and their settings, maintaining and strengthening local distinctiveness and sense of place.	N/A	N/A	N/A	
9. To protect, manage and where possible enhance the historic environment and their settings including addressing heritage at risk.	N/A	N/A	N/A	
10. To maintain and improve the quality of where people live and the quality of life of the population by promoting healthy lifestyles and access to services, facilities and opportunities that promote engagement and a healthy lifestyle (including open space), including reducing deprivation and inequality.	0	ST	P	The overarching approach of the NPPF scores positively against this objective. However, a lack of specific detail on which to base decisions in order to achieve this objective results in a neutral effect.
11. To reduce crime and the fear of crime.	N/A	N/A	N/A	
12. To ensure that everyone has the opportunity of a good quality, suitable and affordable home to meet their needs.	Ş	ST	Р	Reliance on the NPPF which provides an overarching approach could lead to inconsistent decision making. As such could result in uncertain effects against this objective.
13. To encourage sustainable economic development and education/skills training covering a range of sectors and skill levels to improve employment opportunities for residents.	0	ST	Р	This approach requires that development proposals should ensure that appropriate opportunities to promote sustainable transport modes are incorporated into developments which would contribute to sustainable economic development. Lack of specific criteria could lead to inconsistent decision making resulting in neutral effects against this objective.
14. To encourage investment.	0	ST	Р	Reliance on the NPPF which provides an overarching approach could lead to inconsistent decision making. Investment may be discouraged by this uncertainty. As such this approach would have a neutral effect on this indicator.

15. To maintain and enhance town centres.	N/A	N/A	N/A	
16. To reduce the need to travel and to promote the use of sustainable transport.	+	ST	P	This approach requires that development proposals should ensure that appropriate opportunities to promote sustainable transport modes are incorporated into developments.  Lack of specific criteria could lead to inconsistent decision making which could reduce the effectiveness of this approach against this objective leading to a likely positive effect rather than a likely strong positive effect.

## Policy SD 15A - Parking Provision - Rely on national policy and guidance.

SA objective	Effect	Timescale	Permanence	Comments
		ST/MT/LT	T/P	
1. To promote the efficient use of land, minimise the loss of undeveloped land, optimise the use of previously developed land (PDL), buildings and existing infrastructure and protect the most valuable agricultural land.	?	ST	Р	The overarching approach of the NPPF lacks the locally informed criteria to ensure that parking provision is delivered in such a way as to promote the efficient use of land. The effect of which is uncertain.
2. To minimise waste generation and avoid the sterilisation of mineral resources.	N/A	N/A	N/A	
3. To limit water consumption to the capacity of natural processes and storage systems and to maintain and enhance water quality and quantity.	N/A	N/A	N/A	
4. To continue to reduce contributions to climate change and mitigate and adapt against it and its effects.	?	MT	Р	The overarching approach of the NPPF lacks the locally informed criteria to ensure that parking provision is delivered in such a way as to contribute to the mitigation of the effects of climate change, for example by encouraging more sustainable modes of travel. The effect of which is uncertain.
5. To minimise pollution and to remediate contaminated land.	?	MT	Р	Reliance on the NPPF which provides an overarching approach could lead to inconsistent decision making. The effects of which are uncertain.
6. To protect and enhance the areas' biodiversity and geodiversity assets (protected and unprotected species and designated and non-designated sites).	N/A	N/A	N/A	

7. To increase the provision of green infrastructure.	N/A	N/A	N/A	
8. To protect, manage and where possible enhance the special qualities of the areas' landscapes, townscapes and seascapes (designated and non-designated) and their settings, maintaining and strengthening local distinctiveness and sense of place.	N/A	N/A	N/A	
9. To protect, manage and where possible enhance the historic environment and their settings including addressing heritage at risk.	N/A	N/A	N/A	
10. To maintain and improve the quality of where people live and the quality of life of the population by promoting healthy lifestyles and access to services, facilities and opportunities that promote engagement and a healthy lifestyle (including open space), including reducing deprivation and inequality.	?	ST	P	The overarching approach of the NPPF lacks the locally informed criteria to ensure that parking provision is delivered in such a way as to positively contribute to the maintenance and improvement of the quality of where people live in a consistent manner. Overall the effect of which is uncertain.
11. To reduce crime and the fear of crime.	N/A	N/A	N/A	
12. To ensure that everyone has the opportunity of a good quality, suitable and affordable home to meet their needs.	?	ST	P	Reliance on the NPPF would not ensure that parking needs are appropriately incorporated into development layouts which could impact on the provision of good quality homes that are suitable to the occupier's needs.
13. To encourage sustainable economic development and education/skills training covering a range of sectors and skill levels to improve employment opportunities for residents.	0	ST	P	Whilst the overarching approach of the NPPF seeks to encourage sustainable economic development in relation to parking provision the lack of detailed criteria on which to judge proposals does not ensure positive effects against this objective.
14. To encourage investment.	0	МТ	Р	Reliance on the NPPF which provides an overarching approach could lead to inconsistent decision making. Investment may be discouraged by this uncertainty. As such this approach would have a neutral effect on this indicator.
15. To maintain and enhance town centres.	0	ST	Р	Whilst the overarching approach of the NPPF seeks to encourage maintenance and enhancement of town centres, in relation to parking provision the lack of detailed criteria on which to judge proposals does not ensure positive effects against this objective.

16. To reduce the need to travel	+	ST	Р	This approach requires that development
and to promote the use of				proposals should ensure that appropriate
sustainable transport.				opportunities to promote sustainable transport
				modes are incorporated into developments. In
				relation to parking provision lack of specific
				criteria could lead to inconsistent decision
				making which could reduce the effectiveness of
				this approach against this objective leading to a
				likely positive effect rather than a likely strong
				positive effect.

### Policy SD 16A - Electric Vehicle Charging – Introduce a policy that supports the provision of electric vehicle charging infrastructure.

SA objective	Effect	Timescale	Permanence	Comments
		ST/MT/LT	T/P	
1. To promote the efficient use of land, minimise the loss of undeveloped land, optimise the use of previously developed land (PDL), buildings and existing infrastructure and protect the most valuable agricultural land.	N/A	N/A	N/A	
2. To minimise waste generation and avoid the sterilisation of mineral resources.	N/A	N/A	N/A	
3. To limit water consumption to the capacity of natural processes and storage systems and to maintain and enhance water quality and quantity.	N/A	N/A	N/A	
4. To continue to reduce contributions to climate change and mitigate and adapt against it and its effects.	~	MT	P	This approach seeks to support the provision of electric vehicle charging infrastructure in order to reduce carbon emissions resulting from development, but lacks specific details of the level of provision required. This would result in piecemeal provision with mixed effects against this objective.
5. To minimise pollution and to remediate contaminated land.	?	MT	Р	The approach seeks to provide for the move to cleaner modes of transport in line with the Government's ambition to move towards zero emissions but does not set out clear expectations for the level of provision needed. Overall the effect of which is uncertain.
6. To protect and enhance the areas' biodiversity and geodiversity assets (protected and unprotected species and designated and non-designated sites).	N/A	N/A	N/A	

7. To increase the provision of green infrastructure.	N/A	N/A	N/A	
8. To protect, manage and where possible enhance the special qualities of the areas' landscapes, townscapes and seascapes (designated and non-designated) and their settings, maintaining and strengthening local distinctiveness and sense of place.	N/A	N/A	N/A	
9. To protect, manage and where possible enhance the historic environment and their settings including addressing heritage at risk.	N/A	N/A	N/A	
10. To maintain and improve the quality of where people live and the quality of life of the population by promoting healthy lifestyles and access to services, facilities and opportunities that promote engagement and a healthy lifestyle (including open space), including reducing deprivation and inequality.	0	МТ	P	The approach seeks the provision of infrastructure that supports sustainable modes of transport which scores positively against this objective; however, the lack of specific criteria on which to base decisions and hence improve the quality of lives could lead to inconsistent decision making which would negatively impact the effectiveness of this approach. Overall the effect of which is neutral against this indicator.
11. To reduce crime and the fear of crime.	N/A	N/A	N/A	
12. To ensure that everyone has the opportunity of a good quality, suitable and affordable home to meet their needs.	N/A	N/A	N/A	
13. To encourage sustainable economic development and education/skills training covering a range of sectors and skill levels to improve employment opportunities for residents.	0	MT	Р	The approach could operate to increase the provision of supporting infrastructure in employment generating proposals but without specific criteria to consistently guide development the effects are neutral.
14. To encourage investment.	0	MT	Р	Lack of specific requirements in this approach may discourage investment because of uncertainty. As such this approach would have a neutral effect on this indicator.
15. To maintain and enhance town centres.	N/A	N/A	N/A	
16. To reduce the need to travel and to promote the use of sustainable transport.	+	MT	P	This approach, through the requirement for the provision of electric vehicle charging infrastructure scores positive against the promotion of sustainable transport.

Policy SD 17A - Safeguarding Land for Sustainable Transport - Rely on national policy and guidance.

SA objective	Effect	Timescale	Permanence	Comments
		ST/MT/LT	T/P	
1. To promote the efficient use of land, minimise the loss of undeveloped land, optimise the use of previously developed land (PDL), buildings and existing infrastructure and protect the most valuable agricultural land.	?	ST	P	The overarching approach of the NPPF lacks the locally informed criteria to ensure that appropriate land will be safeguarded for sustainable transport use. This lack of certainty will not ensure the efficient use of land. The effect of which is uncertain.
2. To minimise waste generation and avoid the sterilisation of mineral resources.	N/A	N/A	N/A	
3. To limit water consumption to the capacity of natural processes and storage systems and to maintain and enhance water quality and quantity.	N/A	N/A	N/A	
4. To continue to reduce contributions to climate change and mitigate and adapt against it and its effects.	?	LT	Р	This approach lacks the locally informed criteria to ensure that land is safeguarded for sustainable transport use in such a way as to ensure a positive contribution to the mitigation of the effects of climate change. The effect of which is uncertain.
5. To minimise pollution and to remediate contaminated land.	N/A	N/A	N/A	
6. To protect and enhance the areas' biodiversity and geodiversity assets (protected and unprotected species and designated and non-designated sites).	?	LT	Р	The NPPF sets out clear principles for decision making in relation to matters of biodiversity and geodiversity but in respect of safeguarding land for sustainable transport use is not tailored to the local circumstances which could result in inconsistent decision making. This approach would have an uncertain effect on this indicator.
7. To increase the provision of green infrastructure.	-	LT	P	Safeguarding land for sustainable transport use under this approach could reduce the opportunities to provide green infrastructure resulting in a negative impact on this indicator.
8. To protect, manage and where possible enhance the special qualities of the areas' landscapes, townscapes and seascapes (designated and non-designated) and their settings, maintaining and strengthening local distinctiveness and sense of place.	N/A	N/A	N/A	
9. To protect, manage and where possible enhance the historic environment and their settings	N/A	N/A	N/A	

including addressing heritage at risk.				
10. To maintain and improve the quality of where people live and the quality of life of the population by promoting healthy lifestyles and access to services, facilities and opportunities that promote engagement and a healthy lifestyle (including open space), including reducing deprivation and inequality.	?	LT	P	This approach lacks the locally informed criteria to ensure that land is safeguarded for sustainable transport use in such a way as to ensure a positive effect against this objective. The effect of which is uncertain.
11. To reduce crime and the fear of crime.	N/A	N/A	N/A	
12. To ensure that everyone has the opportunity of a good quality, suitable and affordable home to meet their needs.	?	LT	Р	Reliance on the NPPF would not ensure that appropriate land is safeguarded for sustainable transport use which could indirectly impact on the provision of good quality homes that are suitable to the occupier's need. The effect is uncertain.
13. To encourage sustainable economic development and education/skills training covering a range of sectors and skill levels to improve employment opportunities for residents.	0	LT	P	The approach could operate to increase the provision of sustainable transport links but without specific criteria to ensure that appropriate land is safeguarded the effects are neutral.
14. To encourage investment.	0	LT	Р	Lack of specific requirements in this approach may discourage investment because of uncertainty. As such this approach would have a neutral effect on this indicator.
15. To maintain and enhance town centres.	?	LT	Р	Reliance on the NPPF would not ensure that appropriate land is safeguarded for sustainable transport use, which could indirectly impact on town centres by uncertainty in connections for sustainable transport. The effect is uncertain.
16. To reduce the need to travel and to promote the use of sustainable transport.	~	LT	Р	This approach requires that development proposals should ensure that appropriate opportunities to promote sustainable transport modes and to safeguard land for sustainable transport use are incorporated into developments. Lack of specific criteria against which to judge proposals could lead to inconsistent decision making which reduces the effectiveness of this approach against this objective leading to a mixed effect.

### **Environment Alternative Options**

## Policy ENV 1A - Norfolk Coast Area of Outstanding Natural Beauty & The Broads National Park – Rely on national policy and guidance.

SA objective	Effect	Timescale	Permanence	Comments
		ST/MT/LT	T/P	
1. To promote the efficient use of land, minimise the loss of undeveloped land, optimise the use of previously developed land (PDL), buildings and existing infrastructure and protect the most valuable agricultural land.	-	ST-LT	Р	The NPPF seeks to protect valued landscapes rather than promote the efficient use of land in these locations.
2. To minimise waste generation and avoid the sterilisation of mineral resources.	N/A	N/A	N/A	
3. To limit water consumption to the capacity of natural processes and storage systems and to maintain and enhance water quality and quantity.	N/A	N/A	N/A	
4. To continue to reduce contributions to climate change and mitigate and adapt against it and its effects.	?	ST-LT	P	AONB in North Norfolk also includes extensive coastal areas. Plans should direct development away from these areas which are vulnerable to climate change impact. Reliance on the NPPF provides an overarching approach but does not specify how decisions are to be informed by local priorities. As such reliance on the NPPF could result in uncertain effects against this objective.
5. To minimise pollution and to remediate contaminated land.	?	ST	Р	Reliance on the NPPF which provides an overarching approach to matters of pollution but lacks local criterion to base decisions on, could lead to inconsistent decision making. The effects of which are uncertain.
6. To protect and enhance the areas' biodiversity and geodiversity assets (protected and unprotected species and designated and non-designated sites).	+	?	P	The approach requires that the natural character and beauty is conserved and where possible enhanced recognising its intrinsic character, beauty and wider benefits from natural capital and ecosystems services. As such it lays out an overarching approach which although positive does not specify how decisions are to be informed by local priorities.
7. To increase the provision of green infrastructure.	0	ST	Р	The approach is one of limited development in these valued areas, as such proposals for small scale development are unlikely to contribute to increased provision / enhancement of GI.
8. To protect, manage and where possible enhance the special qualities of the areas' landscapes, townscapes and seascapes (designated and non-designated)	+	ST	P	The NPPF places great weight to conserving and enhancing landscape and scenic beauty in areas that have the highest status of protection in relation to these issues. This includes land

and their settings, maintaining and strengthening local distinctiveness and sense of place.				designated as AONB and the setting of the Broads.
9. To protect, manage and where possible enhance the historic environment and their settings including addressing heritage at risk.	?	?	?	The NPPF gives weight to considerations in relation to this objective through references to cultural heritage. Reliance on the NPPF provides an overarching approach but does not allow decisions to be informed by local priorities. As such could result in uncertain effects against this objective.
10. To maintain and improve the quality of where people live and the quality of life of the population by promoting healthy lifestyles and access to services, facilities and opportunities that promote engagement and a healthy lifestyle (including open space), including reducing deprivation and inequality.	-	ST	P	The NPPF although promoting healthy lifestyle places great weight on conserving and enhancing the natural elements of the landscape in these designations. Major development should be refused unless exceptional circumstances prevail. As such there is the potential that reliance on the NPPF could lead to inconsistent decisions but also impact on the Council's ability to deliver growth in areas of identified local need.
11. To reduce crime and the fear of crime.	N/A	N/A	N/A	
12. To ensure that everyone has the opportunity of a good quality, suitable and affordable home to meet their needs.	-	ST	P	The NPPF restricts development in areas of AONB. Given many of the Districts growth towns are constrained by this designation, reliance on this approach could result in restricted growth and a failure to meet identified needs.
13. To encourage sustainable economic development and education/skills training covering a range of sectors and skill levels to improve employment opportunities for residents.	N/A	N/A	N/A	
14. To encourage investment.	N/A	N/A	N/A	
15. To maintain and enhance town centres.	ş	MT	P	Reliance on the NPPF would restrict growth in many of the growth locations that fall under the appropriate designations. The effect against this objective remains uncertain.
16. To reduce the need to travel and to promote the use of sustainable transport.	-	MT	Р	The approach could cause displacement and as such more dispersed growth.

# Policy ENV 2A - Protection and Enhancement of Landscape & Settlement Character – Rely on national policy and guidance.

SA objective	Effect	Timescale	Permanence	Comments
		ST/MT/LT	T/P	

1. To promote the efficient use of land, minimise the loss of undeveloped land, optimise the use of previously developed land (PDL), buildings and existing infrastructure and protect the most valuable agricultural land.	+	ST-LT	P	The NPPF includes guidance on making effective use of land and promotes the appropriate use of brownfield and undeveloped land. The re-use of brownfield land, the development of underutilised land and buildings is supported, as is the optimisation of land.  Planning policies should also recognise the intrinsic character of the countryside including the economic benefits of the most versatile agricultural land. Reliance on the NPPF which provides an overarching approach is generally supportive of this objective.
2. To minimise waste generation and avoid the sterilisation of mineral resources.	N/A	N/A	N/A	
3. To limit water consumption to the capacity of natural processes and storage systems and to maintain and enhance water quality and quantity.	N/A	N/A	N/A	
4. To continue to reduce contributions to climate change and mitigate and adapt against it and its effects.	0	ST-LT	P	Meeting the challenge to climate change is a key component of the NPPF. In relation to this objective however the NPPF sets out broad approach by requiring policies to take into account local circumstances such as to reflect the character, needs and opportunities of an area. This option would have neutral impact on this objective, as it maintains the status quo.
5. To minimise pollution and to remediate contaminated land.	N/A	N/A	N/A	
6. To protect and enhance the areas' biodiversity and geodiversity assets (protected and unprotected species and designated and non-designated sites).	+	ST- LT	P	The NPPF sets out a set of high level principles which should be applied. It also specifically states that the overriding presumption in sustainable development does not apply where a plan or project is likely to have a significant effect on a habitat unless an appropriate assessment has concluded there will be no adverse effect to the integratory of the habitat's site.
7. To increase the provision of green infrastructure.	?	ST- LT	P	The NPPF places a positive emphasis delivery of green infrastructure for variety of reasons and calls for Plans to set out an overall strategy and to plan positively for the provision of shared space. Reliance on The NPPF although supportive would result in an uncertain outcome in terms of performance against this sustainability objectives
8. To protect, manage and where possible enhance the special qualities of the areas' landscapes, townscapes and seascapes (designated and non-designated) and their settings, maintaining and strengthening local	++	ST- LT	Р	Although national planning policy seeks to promote the delivery of housing the NPPF also does recognise that the countryside itself is worth protecting and in particular seeks that decisions enhance the natural environment by protecting and enhancing valued landscapes. It lays out high level criteria / considerations in relation to this objective.

distinctiveness and sense of				
place.				
9. To protect, manage and where possible enhance the historic environment and their settings including addressing heritage at risk.	?	ST-LT	P	The NPPF gives weight to considerations in relation to this objective through references to cultural heritage. Reliance on the NPPF provides an overarching approach but does not allow decisions to be informed by local priorities. As such could result in uncertain effects against this objective.
10. To maintain and improve the quality of where people live and the quality of life of the population by promoting healthy lifestyles and access to services, facilities and opportunities that promote engagement and a healthy lifestyle (including open space), including reducing deprivation and inequality.	+	ST-LT	Р	The NPPF gives weight to considerations in relation to this objective through many interrelated references. It sets out a positive framework, influence decisions and considerations. However the degree of impact through reliance on the NPPF will depend on the content and scope of the other policies in conjunction with national policy and guidance.
11. To reduce crime and the fear of crime.	N/A	N/A	N/A	
12. To ensure that everyone has the opportunity of a good quality, suitable and affordable home to meet their needs.	N/A	N/A	N/A	
13. To encourage sustainable economic development and education/skills training covering a range of sectors and skill levels to improve employment opportunities for residents.	?	ST	Р	The NPPF gives weight to considerations in relation to this objective. Reliance on the NPPF provides an overarching approach but does not allow decisions to be informed by local priorities. As such could result in uncertain effects against this objective.
14. To encourage investment.	N/A	N/A	N/A	
15. To maintain and enhance town centres.	?	ST	Р	The NPPF gives weight to considerations in relation to this objective through references to viability and vitality of town centres. Reliance on the NPPF provides an overarching approach which would include consideration of landscape and townscape matters however it does not provide specific criteria to ensure consistent decision making in relation to these objectives
16. To reduce the need to travel and to promote the use of sustainable transport.	N/A	N/A	N/A	

## Policy ENV 3A - Heritage and Undeveloped Coast - Rely on national policy and guidance.

SA objective	Effect	Timescale	Permanence	Comments
		ST/MT/LT	T/P	

1. To promote the efficient use of	N/A	N/A	N/A	
land, minimise the loss of undeveloped land, optimise the use of previously developed land (PDL), buildings and existing	IN/A	N/A	IV/A	
infrastructure and protect the most valuable agricultural land.				
To minimise waste generation and avoid the sterilisation of mineral resources.	N/A	N/A	N/A	
3. To limit water consumption to the capacity of natural processes and storage systems and to maintain and enhance water quality and quantity.	N/A	N/A	N/A	
4. To continue to reduce contributions to climate change and mitigate and adapt against it and its effects.	+	MT	Р	Reliance on the NPPF which provides an overarching approach would bring positive effects but could result in lack of consistency in decision making.
5. To minimise pollution and to remediate contaminated land.	N/A	N/A	N/A	
6. To protect and enhance the areas' biodiversity and geodiversity assets (protected and unprotected species and designated and non-designated sites).	N/A	N/A	N/A	
7. To increase the provision of green infrastructure.	N/A	N/A	N/A	
8. To protect, manage and where possible enhance the special qualities of the areas' landscapes, townscapes and seascapes (designated and non-designated) and their settings, maintaining and strengthening local distinctiveness and sense of place.	?	ST	Р	Reliance on the overarching approach of the NPPF is likely to result in inconsistent decision making and lack of protection for local priorities / characteristics. The effects of such an approach are uncertain.
9. To protect, manage and where possible enhance the historic environment and their settings including addressing heritage at risk.	N/A	N/A	N/A	
10. To maintain and improve the quality of where people live and the quality of life of the population by promoting healthy lifestyles and access to services, facilities and opportunities that promote engagement and a healthy lifestyle (including open	?	ST	Р	This approach would be a missed opportunity to have a locally informed policy that enhances the principles of the NPPF. The effects of which are uncertain.

space), including reducing deprivation and inequality.				
11. To reduce crime and the fear of crime.	N/A	N/A	N/A	
12. To ensure that everyone has the opportunity of a good quality, suitable and affordable home to meet their needs.	N/A	N/A	N/A	
13. To encourage sustainable economic development and education/skills training covering a range of sectors and skill levels to improve employment opportunities for residents.	N/A	N/A	N/A	
14. To encourage investment.	0	ST	P	Reliance on the NPPF provides an overarching approach which restricts development in these designated areas without defining any specific local priorities / strategies. This approach does not encourage investment.
15. To maintain and enhance town centres.	0	ST	Р	This approach would have a neutral effect on this indicator. It is not considered that the approach would impact designated town centres.
16. To reduce the need to travel and to promote the use of sustainable transport.	ý	ST	Р	Reliance on the NPPF which provides an overarching approach could lead to inconsistent decision making. The effects of which are uncertain.

### Policy ENV 4A - Biodiversity & Geology - Rely on national policy and guidance.

SA objective	Effect	Timescale	Permanence	Comments
		ST/MT/LT	T/P	
1. To promote the efficient use of land, minimise the loss of undeveloped land, optimise the use of previously developed land (PDL), buildings and existing infrastructure and protect the most valuable agricultural land.	N/A	N/A	N/A	
2. To minimise waste generation and avoid the sterilisation of mineral resources.	N/A	N/A	N/A	
3. To limit water consumption to the capacity of natural processes and storage systems and to maintain and enhance water quality and quantity.	?	ST	P	The impact of potential development through this approach on water consumption and quality are uncertain.
4. To continue to reduce contributions to climate change	?	ST	Р	Reliance on the NPPF provides an overarching approach but does not allow decisions to be

and mitigate and adapt against it and its effects.				informed by local circumstances. The effects of which are uncertain.
5. To minimise pollution and to remediate contaminated land.	N/A	N/A	N/A	
6. To protect and enhance the areas' biodiversity and geodiversity assets (protected and unprotected species and designated and non-designated sites).	+	ST	Р	The NPPF sets out clear principles for decision making in relation to matters of biodiversity and geodiversity. This approach scores positively in this respect albeit lacking specific criteria to ensure consistent decision making.
7. To increase the provision of green infrastructure.	0	ST	P	Reliance on the NPPF scores positive in the overarching approach to increase green infrastructure but lacks specific detail of how to deliver, introducing uncertainty. Overall the effects of this approach against this objective is neutral.
8. To protect, manage and where possible enhance the special qualities of the areas' landscapes, townscapes and seascapes (designated and non-designated) and their settings, maintaining and strengthening local distinctiveness and sense of place.	?	ST	P	Reliance on the overarching approach of the NPPF is likely to result in inconsistent decision making and lack of protection for local priorities / characteristics. The effects of such an approach are uncertain.
9. To protect, manage and where possible enhance the historic environment and their settings including addressing heritage at risk.	?	ST	Р	Reliance on the NPPF provides an overarching approach but does not allow decisions to be informed by local priorities. As such could result in uncertain effects against this objective.
10. To maintain and improve the quality of where people live and the quality of life of the population by promoting healthy lifestyles and access to services, facilities and opportunities that promote engagement and a healthy lifestyle (including open space), including reducing deprivation and inequality.	?	ST	P	This approach would be a missed opportunity to have a locally informed policy that enhances the principles of the NPPF. The effects of which are uncertain.
11. To reduce crime and the fear of crime.	N/A	N/A	N/A	
12. To ensure that everyone has the opportunity of a good quality, suitable and affordable home to meet their needs.	N/A	N/A	N/A	
13. To encourage sustainable economic development and education/skills training covering a range of sectors and skill levels	?	ST	Р	The NPPF gives weight to considerations in relation to this objective. Reliance on the NPPF provides an overarching approach but does not allow decisions to be informed by local

to improve employment opportunities for residents.				priorities. As such could result in uncertain effects against this objective.
14. To encourage investment.	N/A	N/A	N/A	
15. To maintain and enhance town centres.	N/A	N/A	N/A	
16. To reduce the need to travel and to promote the use of sustainable transport.	N/A	N/A	N/A	

### Policy ENV 5A - Green Infrastructure - Rely on national policy and guidance.

SA objective	Effect	Timescale	Permanence	Comments
		ST/MT/LT	T/P	
1. To promote the efficient use of land, minimise the loss of undeveloped land, optimise the use of previously developed land (PDL), buildings and existing infrastructure and protect the most valuable agricultural land.	?	ST- LT	P	The NPPF requires consideration to be given to the provision of GI which could in some cases restrict the efficient use of land. The effects of this approach are considered uncertain against this objective.
2. To minimise waste generation and avoid the sterilisation of mineral resources.	N/A	N/A	N/A	
3. To limit water consumption to the capacity of natural processes and storage systems and to maintain and enhance water quality and quantity.	0	MT	Р	Whilst the NPPF requires consideration to be given to the provision of GI, which could have positive effects in relation to this objective, it does not provide specific criteria to guide development sufficiently in order to ensure delivery of wider environmental benefits. This approach would have a neutral effect on this indicator.
4. To continue to reduce contributions to climate change and mitigate and adapt against it and its effects.	0	МТ	P	Whilst the NPPF requires consideration to be given to the provision of GI, which could have positive effects in relation to this objective, it does not provide specific criteria to guide development sufficiently to ensure delivery of wider environmental benefits. This approach would have a neutral effect on this indicator.
5. To minimise pollution and to remediate contaminated land.	N/A	N/A	N/A	
6. To protect and enhance the areas' biodiversity and geodiversity assets (protected and unprotected species and designated and non-designated sites).	0	ST-LT	Р	The NPPF sets out clear principles for decision making in relation to matters of biodiversity and geodiversity and scores positive in the overarching approach to green infrastructure but lacks specific detail of how to deliver in relation to local priorities / circumstances, introducing uncertainty. This approach would have a neutral effect on this indicator.

7. To increase the provision of green infrastructure.	0	ST	Р	Reliance on the NPPF scores positive in the overarching approach to increase green infrastructure but lacks specific detail of how to deliver, introducing uncertainty. Overall the effects of this approach against this objective is neutral.
8. To protect, manage and where possible enhance the special qualities of the areas' landscapes, townscapes and seascapes (designated and non-designated) and their settings, maintaining and strengthening local distinctiveness and sense of place.	?	MT	P	Whilst the NPPF requires consideration to be given to the provision of GI, which could have positive effects in relation to this objective, it does not provide specific criteria to guide decisions in order to ensure delivery in relation to local priorities / circumstances. The effects of this approach are considered uncertain against this objective.
9. To protect, manage and where possible enhance the historic environment and their settings including addressing heritage at risk.	0	MT	P	The NPPF sets out clear principles for decision making in relation to matters of the historic environment and scores positive in the overarching approach to green infrastructure but lacks the specific detail of how to deliver in relation to local priorities / circumstances, introducing uncertainty. This approach would have a neutral effect on this indicator.
10. To maintain and improve the quality of where people live and the quality of life of the population by promoting healthy lifestyles and access to services, facilities and opportunities that promote engagement and a healthy lifestyle (including open space), including reducing deprivation and inequality.	0	ST-LT	P	Reliance on the NPPF scores positive in the overarching approach to increase green infrastructure which can improve the quality, health and lifestyle and well-being of the population. However, this approach lacks specific detail of how to deliver in relation to local concerns thereby introducing uncertainty. Overall the effects of this approach against this objective is neutral.
11. To reduce crime and the fear of crime.	N/A	N/A	N/A	
12. To ensure that everyone has the opportunity of a good quality, suitable and affordable home to meet their needs.	N/A	N/A	N/A	
13. To encourage sustainable economic development and education/skills training covering a range of sectors and skill levels to improve employment opportunities for residents.	N/A	N/A	N/A	
14. To encourage investment.	N/A	N/A	N/A	
15. To maintain and enhance town centres.	?	ST	P	Increasing connectivity to GI Networks includes increasing connectivity to wider routes which connect town centres and local opportunities within towns and villages, but reliance on the NPPF, which does not provide detailed decision making criteria, could result in inconsistent decision making and missed opportunities to

				deliver against this objective. The effect is uncertain.
16. To reduce the need to travel and to promote the use of sustainable transport.	?	MT	P	The NPPF requires consideration to be given to the provision of GI which could have limited positive effects in relation to this objective, by for example promoting more walking and cycling but would be unlikely to result in sustained use of sustainable transport in peak times. The effects of this approach are considered uncertain against this objective.

## Policy ENV 6A - Trees & Hedgerows - Rely on national policy and guidance.

SA objective	Effect	Timescale	Permanence	Comments
		ST/MT/LT	T/P	
1. To promote the efficient use of land, minimise the loss of undeveloped land, optimise the use of previously developed land (PDL), buildings and existing infrastructure and protect the most valuable agricultural land.	?	ST-MT	P	The NPPF requires consideration to be given to the protection of trees (it does not specifically refer to hedgerows) which could in some cases restrict the efficient use of land. The effects of this approach are considered uncertain against this objective.
2. To minimise waste generation and avoid the sterilisation of mineral resources.	NA	N/A	N/A	
3. To limit water consumption to the capacity of natural processes and storage systems and to maintain and enhance water quality and quantity.	N/A	N/A	N/A	
4. To continue to reduce contributions to climate change and mitigate and adapt against it and its effects.	0	LT	P	Whilst the NPPF requires consideration to be given to the protection of trees (it does not specifically refer to hedgerows), which could have positive effects in relation to this objective, it does not provide specific criteria to guide development sufficiently to ensure delivery of wider environmental benefits. This approach would have a neutral effect on this indicator.
5. To minimise pollution and to remediate contaminated land.	N/A	N/A	N/A	
6. To protect and enhance the areas' biodiversity and geodiversity assets (protected and unprotected species and designated and non-designated sites).	0	ST	P	The NPPF sets out clear principles for decision making in relation to matters of biodiversity and geodiversity including protection of trees but lacks specific detail of how to deliver in relation to local priorities / circumstances, introducing uncertainty. This approach would have a neutral effect on this indicator.
7. To increase the provision of green infrastructure.	0	ST-LT	Р	Reliance on the NPPF scores positive in the overarching approach to the protection of trees (it does not specifically refer to hedgerows),

				which could result in increased provision of green infrastructure but it lacks specific detail of how to deliver thereby introducing uncertainty. Overall the effects of this approach against this objective is neutral.
8. To protect, manage and where possible enhance the special qualities of the areas' landscapes, townscapes and seascapes (designated and non-designated) and their settings, maintaining and strengthening local distinctiveness and sense of place.	?	ST-LT	P	Whilst the NPPF requires consideration to be given to the protection of trees, which could indirectly have positive effects in relation to this objective, it does not provide specific criteria to guide decisions in order to ensure delivery in relation to local priorities / circumstances. The effects of this approach are considered uncertain against this objective.
9. To protect, manage and where possible enhance the historic environment and their settings including addressing heritage at risk.	0	ST-LT	P	The NPPF sets out clear principles for decision making in relation to matters of the historic environment and scores positive in the overarching approach to protection of trees (which could indirectly have positive effects in relation to this objective) but lacks the specific detail of how to deliver in relation to local priorities / circumstances, introducing uncertainty. This approach would have a neutral effect on this indicator.
10. To maintain and improve the quality of where people live and the quality of life of the population by promoting healthy lifestyles and access to services, facilities and opportunities that promote engagement and a healthy lifestyle (including open space), including reducing deprivation and inequality.	0	ST-LT	P	Reliance on the NPPF scores positive in the overarching approach to the protection of trees which have an important role in providing amenity and a positive impact on place setting. However, this approach lacks specific detail of how to deliver in relation to local concerns thereby introducing uncertainty. Overall the effects of this approach against this objective is neutral.
11. To reduce crime and the fear of crime.	N/A	N/A	N/A	
12. To ensure that everyone has the opportunity of a good quality, suitable and affordable home to meet their needs.	N/A	N/A	N/A	
13. To encourage sustainable economic development and education/skills training covering a range of sectors and skill levels to improve employment opportunities for residents.	N/A	N/A	N/A	
14. To encourage investment.	N/A	N/A	N/A	
15. To maintain and enhance town centres.	N/A	N/A	N/A	

16. To reduce the need to travel	N/A	N/A	N/A	
and to promote the use of				
sustainable transport.				

### Policy ENV 7A - Open Space & Local Green Spaces – Rely on national policy, standards and guidance.

SA objective	Effect	Timescale	Permanence	Comments
		ST/MT/LT	T/P	
1. To promote the efficient use of land, minimise the loss of undeveloped land, optimise the use of previously developed land (PDL), buildings and existing infrastructure and protect the most valuable agricultural land.	0	ST	Р	Development needs to reflect and incorporate the multiple functions of land into proposals and the NPPF requires that Plans plan positively for recreation and open space. Reliance on the NPPF would provide overarching support but would not provide a specific criterion to base decisions around. However, this is not the focus of the policy and the impacts are considered neutral on this indicator.
2. To minimise waste generation and avoid the sterilisation of mineral resources.	N/A	N/A	N/A	
3. To limit water consumption to the capacity of natural processes and storage systems and to maintain and enhance water quality and quantity.	+	MT	Р	By promoting open space provision, reliance on the NPPF as a whole impacts positively on to infiltration rates, water run-off and storage and hence this objective.
4. To continue to reduce contributions to climate change and mitigate and adapt against it and its effects.	+	M/T	P	Open space helps counter the effects of climate change by providing increased recreational space, increased infiltrations and providing areas for biodiversity. Although this is not the main focus of the approach in this policy the NPPF sets a positive framework in relation to this objective.
5. To minimise pollution and to remediate contaminated land.	N/A	N/A	N/A	
6. To protect and enhance the areas' biodiversity and geodiversity assets (protected and unprotected species and designated and non-designated sites).	0	ST-LT	P	The NPPF promotes access to open spaces, and opportunities for sport and physical activity. A high level of policy protection is given to existing open space, sports and recreational buildings by NPPF paragraph 97 and public rights of way should be protected through decisions and policies. Utilising the broader NPPF requirements, reliance would require that the natural character and beauty is conserved and where possible enhanced, recognising its intrinsic character, beauty and wider benefits from natural capital and ecosystems services. However this this is not the main focus of the approach in regard to this policy / indicator and reliance on the approach would result in less

				clear local decision making and would have a neutral impact on this indicator.
7. To increase the provision of green infrastructure.	+	ST	P	The NPPF promotes access to open spaces, and opportunities for sport and physical activity as well as requiring decisions to protect rights of way and sets high-level principles in regard to recreational buildings on open space, including sports fields. Reliance on the NPPF includes a requirement to base decisions and plans on up to date assessment of need and as such is positive against this objective.
8. To protect, manage and where possible enhance the special qualities of the areas' landscapes, townscapes and seascapes (designated and non-designated) and their settings, maintaining and strengthening local distinctiveness and sense of place.	++	ST- MT	Р	The policy is compatible with the sustainability objective. A high level of policy protection is given to <a href="existing">existing</a> open space, sports and recreational buildings by NPPF paragraph 97 and public rights of way should be protected through decisions and policies. The NPPF and guidance provides for identification of, and gives protection to, Local Green Space.
9. To protect, manage and where possible enhance the historic environment and their settings including addressing heritage at risk.	++	МТ	P	A high level policy approach is provided in regard to the historic environment in the NPPF.
10. To maintain and improve the quality of where people live and the quality of life of the population by promoting healthy lifestyles and access to services, facilities and opportunities that promote engagement and a healthy lifestyle (including open space), including reducing deprivation and inequality.	++	ST- LT	Р	The NPPF promotes access to open spaces, and opportunities for sport and physical activity as well as requiring decisions to protect public rights of way and sets high-level principles in regard recreational buildings on open space including sports fields. As such it is positive against this objective.
11. To reduce crime and the fear of crime.	N/A	N/A	N/A	
12. To ensure that everyone has the opportunity of a good quality, suitable and affordable home to meet their needs.	N/A	N/A	N/A	
13. To encourage sustainable economic development and education/skills training covering a range of sectors and skill levels to improve employment opportunities for residents.	N/A	N/A	N/A	
14. To encourage investment.	N/A	N/A	N/A	
15. To maintain and enhance town centres.	N/A	N/A	N/A	

16. To reduce the need to travel	~	MT	Р	Promoting provision, improved networks and
and to promote the use of				access to open space on the one hand may
sustainable transport.				increase use of sustainable transport but may
				also encourage further reliance on private
				transport given the rural nature of the District.

## Policy ENV 8 - Public Rights of Way - Rely on national policy and guidance.

SA objective	Effect	Timescale	Permanence	Comments
		ST/MT/LT	T/P	
1. To promote the efficient use of land, minimise the loss of undeveloped land, optimise the use of previously developed land (PDL), buildings and existing infrastructure and protect the most valuable agricultural land.	N/A	N/A	N/A	
2. To minimise waste generation and avoid the sterilisation of mineral resources.	N/A	N/A	N/A	
3. To limit water consumption to the capacity of natural processes and storage systems and to maintain and enhance water quality and quantity.	N/A	N/A	N/A	
4. To continue to reduce contributions to climate change and mitigate and adapt against it and its effects.	0	MT-LT	P	Reliance on the NPPF provides an overarching approach to this objective and seeks enhanced access. However, this is not the main focus of the approach in regard to this policy / indicator and the effects are considered neutral.
5. To minimise pollution and to remediate contaminated land	N/A	N/A	N/A	
6. To protect and enhance the areas' biodiversity and geodiversity assets (protected and unprotected species and designated and non-designated sites).	0	MT- LT	Р	Reliance on the NPPF provides an overarching approach to this objective and seeks enhanced access. However this is not the main focus of the approach in regard to this policy / indicator and the effects are considered neutral.
7. To increase the provision of green infrastructure.	+	MT-LT	P	Promoting new access routes and pathways directly contributes to GI enhancements. Public rights of way are the subject of NPPF paragraph 98; policies and decisions should protect and enhance such rights of way and access. The local planning authority should take into account the possibility of adding links to existing rights of way networks. Paragraph 168 seeks to protect coastal managed routes. As such the NPPF provides a positive framework against this indicator.
8. To protect, manage and where possible enhance the special	++	MT- LT	Р	The approach is compatible with the sustainability objective. The District contains

qualities of the areas' landscapes, townscapes and seascapes (designated and non-designated) and their settings, maintaining and strengthening local distinctiveness and sense of place.				extensive rural and coastal areas. The NPPF encourages the enhancement of access and public rights of ways and the maintenance and protection of managed coastal paths.
9. To protect, manage and where possible enhance the historic environment and their settings including addressing heritage at risk.	0	LT	P	A high level of policy approach is provided in regard to the historic environment in the NPPF The historic landscape comprises areas of landscapes as well as buildings. However, this is not the main focus of the approach in regard to this policy / indicator and the effects are considered neutral.
10. To maintain and improve the quality of where people live and the quality of life of the population by promoting healthy lifestyles and access to services, facilities and opportunities that promote engagement and a healthy lifestyle (including open space), including reducing deprivation and inequality.	++	MT-LT	Р	Provision of public rights of ways and new green infrastructure into schemes and enhanced connectivity to wider networks can improve the quality, health and lifestyle and well-being of the population and is supported by the NPPF.
11. To reduce crime and the fear of crime.	N/A	N/A	N/A	
12. To ensure that everyone has the opportunity of a good quality, suitable and affordable home to meet their needs.	N/A	N/A	N/A	
13. To encourage sustainable economic development and education/skills training covering a range of sectors and skill levels to improve employment opportunities for residents.	N/A	N/A	N/A	
14. To encourage investment.	N/A	N/A	N/A	
15. To maintain and enhance town centres.	+	M/T	Р	Protecting and enhancing rights of way includes increasing connectivity to wider routes which connect town centres and local opportunities within towns and villages.
16. To reduce the need to travel and to promote the use of sustainable transport.	~	MT	Р	Promoting provision, improved networks and access to open space on the one hand may increase use of sustainable transport but may also encourage further reliance on private transport given the rural nature of the District.

Policy ENV9A - High Quality Design - Rely on national policy and guidance.

SA objective	Effect	Timescale	Permanence	Comments
		ST/MT/LT	T/P	
1. To promote the efficient use of land, minimise the loss of undeveloped land, optimise the use of previously developed land (PDL), buildings and existing infrastructure and protect the most valuable agricultural land.	?	ST	P	Reliance on the NPPF provides an overarching approach to high quality design which could have positive effects in relation to this objective. Lack of specific detail could result in inconsistent decision making and uncertain outcomes.
2. To minimise waste generation and avoid the sterilisation of mineral resources.	N/A	N/A	N/A	
3. To limit water consumption to the capacity of natural processes and storage systems and to maintain and enhance water quality and quantity.	?	ST	Р	Reliance on the NPPF provides an overarching approach but does not allow decisions to be informed by local priorities. As such could result in uncertain effects against this objective.
4. To continue to reduce contributions to climate change and mitigate and adapt against it and its effects.	0	ST-LT	P	Reliance on the NPPF which provides an overarching approach that could have positive effects in relation to this objective but does not provide specific criteria to ensure delivery of wider environmental benefits, could lead to inconsistent decision making. This approach would have a neutral effect on this indicator.
5. To minimise pollution and to remediate contaminated land.	N/A	N/A	N/A	
6. To protect and enhance the areas' biodiversity and geodiversity assets (protected and unprotected species and designated and non-designated sites).	0	ST	P	The NPPF sets out clear principles for decision making in relation to matters of biodiversity and geodiversity but is not tailored to the local circumstances which could result in inconsistent decision making. This approach would have a neutral effect on this indicator.
7. To increase the provision of green infrastructure.	0	ST	P	Reliance on the NPPF scores positive in the overarching approach to design and the provision of GI but it lacks specific detail of how to deliver at the local level, thereby introducing uncertainty. Overall the effects of this approach against this objective is neutral.
8. To protect, manage and where possible enhance the special qualities of the areas' landscapes, townscapes and seascapes (designated and non-designated) and their settings, maintaining and strengthening local distinctiveness and sense of place.	?	ST	P	Whilst the NPPF places great emphasis on the importance of high quality design, which scores positively against this indicator, it does not provide specific criteria to guide decisions in order to ensure delivery in relation to local priorities / characteristics. The effects of this approach are considered uncertain against this objective.
9. To protect, manage and where possible enhance the historic	0			The NPPF sets out clear principles for decision making in relation to matters of the historic

environment and their settings including addressing heritage at risk.				environment and scores positive in the overarching approach to achieving high quality design but lacks the specific detail of how to deliver in relation to local priorities / circumstances, introducing uncertainty. This approach would have a neutral effect on this indicator.
10. To maintain and improve the quality of where people live and the quality of life of the population by promoting healthy lifestyles and access to services, facilities and opportunities that promote engagement and a healthy lifestyle (including open space), including reducing deprivation and inequality.	?	ST	P	Whilst the NPPF places great emphasis on the importance of high quality design, which scores positively against this indicator, it does not provide specific criteria to guide decisions in order to ensure delivery in relation to local priorities / characteristics. The effects of this approach are considered uncertain against this objective.
11. To reduce crime and the fear of crime.	?	ST	P	Reliance on the NPPF provides an overarching approach but does not allow decisions to be informed by local priorities. As such could result in uncertain effects against this objective.
12. To ensure that everyone has the opportunity of a good quality, suitable and affordable home to meet their needs.	?	ST	Р	Reliance on the NPPF which provides an overarching approach could lead to inconsistent decision making. As such could result in uncertain effects against this objective.
13. To encourage sustainable economic development and education/skills training covering a range of sectors and skill levels to improve employment opportunities for residents.	N/A	N/A	N/A	
14. To encourage investment.	0	LT	P	Well-designed places, buildings and spaces increase the attractiveness of places and sense of place that in the longer term leads to greater investment but a lack of specific detail to fully inform decision making could result in inconsistent design standards. Investment may be discouraged by this uncertainty. As such this approach would have a neutral effect on this indicator.
15. To maintain and enhance town centres.	0	ST-LT	P	Reliance on the NPPF should result in well-designed places, buildings and spaces that people want to use but a lack of specific detail to fully inform decision making could result in inconsistent design standards. As such this approach would have a neutral effect on this indicator.
16. To reduce the need to travel and to promote the use of sustainable transport.	0	ST-LT	P	Reliance on the NPPF which provides an overarching approach but lacks specific criteria against which to make decisions could lead to inconsistent decision making. This approach is considered to have a neutral effect on this indicator.

Policy ENV 10A - Protection of Amenity - Rely on national policy and guidance.

SA objective	Effect	Timescale	Permanence	Comments
		ST/MT/LT	T/P	
1. To promote the efficient use of land, minimise the loss of undeveloped land, optimise the use of previously developed land (PDL), buildings and existing infrastructure and protect the most valuable agricultural land.	N/A	N/A	N/A	
2. To minimise waste generation and avoid the sterilisation of mineral resources.	N/A	N/A	N/A	
3. To limit water consumption to the capacity of natural processes and storage systems and to maintain and enhance water quality and quantity.	N/A	N/A	N/A	
4. To continue to reduce contributions to climate change and mitigate and adapt against it and its effects.	N/A	N/A	N/A	
5. To minimise pollution and to remediate contaminated land	N/A	N/A	N/A	
6. To protect and enhance the areas' biodiversity and geodiversity assets (protected and unprotected species and designated and non-designated sites).	N/A	N/A	N/A	
7. To increase the provision of green infrastructure.	N/A	N/A	N/A	
8. To protect, manage and where possible enhance the special qualities of the areas' landscapes, townscapes and seascapes (designated and non-designated) and their settings, maintaining and strengthening local distinctiveness and sense of place.	0	LT	P	Whilst the NPPF requires consideration to be given to the protection of amenity, which provides an overarching approach in respect of this indicator, it does not provide specific criteria to guide decisions in order to ensure delivery in relation to local priorities / circumstances. The effects of this approach are considered neutral against this objective.
9. To protect, manage and where possible enhance the historic environment and their settings including addressing heritage at risk.	N/A	N/A	N/A	
10. To maintain and improve the quality of where people live and the quality of life of the	0	ST	Р	Whilst the NPPF requires consideration to be given to the protection of amenity, which scores positively against this indicator, it does not

population by promoting healthy lifestyles and access to services, facilities and opportunities that promote engagement and a healthy lifestyle (including open space), including reducing deprivation and inequality.				provide specific criteria to guide decisions in order to ensure delivery in relation to local priorities / circumstances. The effects of this approach are considered neutral against this objective.
11. To reduce crime and the fear of crime.	?	ST	Р	Reliance on the NPPF does not provide specific criteria to guide decisions in order to ensure delivery against this objective. The effects of such an approach are uncertain.
12. To ensure that everyone has the opportunity of a good quality, suitable and affordable home to meet their needs.	?	ST	P	Reliance on the NPPF which provides an overarching approach could lead to inconsistent decision making. As such could result in uncertain effects against this objective.
13. To encourage sustainable economic development and education/skills training covering a range of sectors and skill levels to improve employment opportunities for residents.	N/A	N/A	N/A	
14. To encourage investment.	N/A	N/A	N/A	
15. To maintain and enhance town centres.	?	MT-LT	N/A	Reliance on the NPPF, which does not provide detailed decision making criteria in relation to protection of amenity, could result in inconsistent decision making and missed opportunities to deliver against this objective. The effect is uncertain.
16. To reduce the need to travel and to promote the use of sustainable transport.	N/A	N/A	N/A	

## Policy ENV 11A - Protecting and Enhancing the Historic Environment - Rely on national policy and guidance.

SA objective	Effect	Timescale	Permanence	Comments
		ST/MT/LT	T/P	
1. To promote the efficient use of land, minimise the loss of undeveloped land, optimise the use of previously developed land (PDL), buildings and existing infrastructure and protect the most valuable agricultural land.	N/A	N/A	N/A	
2. To minimise waste generation and avoid the sterilisation of mineral resources.	N/A	N/A	N/A	

3. To limit water consumption to the capacity of natural processes and storage systems and to maintain and enhance water quality and quantity.	N/A	N/A	N/A	
4. To continue to reduce contributions to climate change and mitigate and adapt against it and its effects.	N/A	N/A	N/A	
5. To minimise pollution and to remediate contaminated land.	N/A	N/A	N/A	
6. To protect and enhance the areas' biodiversity and geodiversity assets (protected and unprotected species and designated and non-designated sites).	N/A	N/A	N/A	
7. To increase the provision of green infrastructure.	N/A	N/A	N/A	
8. To protect, manage and where possible enhance the special qualities of the areas' landscapes, townscapes and seascapes (designated and non-designated) and their settings, maintaining and strengthening local distinctiveness and sense of place.	0	ST-LT	Р	The NPPF sets out clear principles for decision making in relation to matters of the historic environment which could indirectly result in a positive effects against this indicator but lacks the specific detail of how to deliver in relation to local circumstances, introducing uncertainty. The effect is neutral.
9. To protect, manage and where possible enhance the historic environment and their settings including addressing heritage at risk.	+	ST-LT	Р	The NPPF sets out clear principles for decision making in relation to matters of the historic environment but lacks the specific detail of how to ensure the historic environment is protected, managed and where possible enhanced which introduces uncertainty. Nevertheless, this approach would have a positive effect on this indicator.
10. To maintain and improve the quality of where people live and the quality of life of the population by promoting healthy lifestyles and access to services, facilities and opportunities that promote engagement and a healthy lifestyle (including open space), including reducing deprivation and inequality.	0	MT	P	Whilst the NPPF places great emphasis on the importance of the historic environment, which could score positively against this indicator, it does not provide specific criteria to guide decisions in order to ensure delivery in relation to local priorities / characteristics. The effects of this approach are considered neutral against this objective.
11. To reduce crime and the fear of crime.	N/A	N/A	N/A	
12. To ensure that everyone has the opportunity of a good quality,	N/A	N/A	N/A	

suitable and affordable home to meet their needs.				
13. To encourage sustainable economic development and education/skills training covering a range of sectors and skill levels to improve employment opportunities for residents.	N/A	N/A	N/A	
14. To encourage investment.	N/A	N/A	N/A	
15. To maintain and enhance town centres.	0	ST-LT	P	The District's towns have many heritage assets and include many conservation areas.  Management, protection and enhancements will help to maintain the vitality and viability of town centres. The NPPF sets out clear principles for decision making in relation to matters of the historic environment but lacks the specific detail of how to ensure the historic environment is protected, managed and where possible enhanced which introduces uncertainty. The effect is neutral.
16. To reduce the need to travel and to promote the use of sustainable transport.	N/A	N/A	N/A	

### **Housing Alternative Options**

# Policy HOU 1A – Housing Target for Market & Affordable Homes - Set the overall housing target at 8,000 dwellings

SA objective	Effect	Timescale	Permanence	Comments
		ST/MT/LT	T/P	
1. To promote the efficient use of land, minimise the loss of undeveloped land, optimise the use of previously developed land (PDL), buildings and existing infrastructure and protect the most valuable agricultural land.	-	LT	P	There is limited PDL within North Norfolk and as such the majority of development is likely to occur on undeveloped land even if the overall target is lowered.
2. To minimise waste generation and avoid the sterilisation of mineral resources.	0	LT	Р	Development will increase the production of waste. Through the concentration and coordination of plan led growth, waste should be kept to a minimum and mineral locations avoided.
3. To limit water consumption to the capacity of natural processes and storage systems and to maintain and enhance water quality and quantity.		MT	P	All new development will have an impact on water consumption. The specific impacts are dependent on a number of parameters, not least the effective use and management of available resources, WWT capacity, network capacity and associated investment as well as site specific factors and the design and landscaping proposed. The Anglian Water Resource Management Plan (2019) does identify sufficient supply to accommodate growth in the plan period, however, once the impacts from climate change and increased resilience measures are taken into account the management plan shows a deteriorating base line supply. Setting a lower target could improve the situation but would still have a negative impact on this indicator.
4. To continue to reduce contributions to climate change and mitigate and adapt against it and its effects.	+	LT	P	New development is likely to result in increased cars and car journeys and in the short term add to greenhouse gas. Greenhouse gas emissions from longer term reliance on cars may reduce as technology comes on stream. The location of the development and access to public transport options will also impact on this. The approach would still direct the larger number of dwellings to the larger settlements which have greater access to public transport options, and away from areas at risk of coastal erosion and heightened flood risk. This option is considered positive overall due to the majority of development being focussed where public transport is available.
5. To minimise pollution and to remediate contaminated land	N/A	N/A	N/A	

6. To protect and enhance the areas' biodiversity and geodiversity assets (protected and unprotected species and designated and non-designated sites).	?	?	Р	The approach would still direct the majority of growth to the existing towns. The majority of growth will be on greenfield locations on the fringe of settlements. Compatibility with the objective will be dependent on specific site detail. Growth will also bring with it increased visitor (local) pressure on the District's European sites, which if not carefully managed could have detrimental impacts. Reducing the overall target by up to 25% has the potential to reduce the overall number of sites required, however the effects remain site specific and uncertain.
7. To increase the provision of green infrastructure.	+	LT	P	Through residential development there is the opportunity to contribute to the creation of new GI, improve access to existing GI and seeks management improvements to the European sites. Reducing the overall numbers may impact on the timescale of delivery of new open space and also result in smaller sites / contributions to this objective. Overall the approach would remain positive towards this indicator.
8. To protect, manage and where possible enhance the special qualities of the areas' landscapes, townscapes and seascapes (designated and non-designated) and their settings, maintaining and strengthening local distinctiveness and sense of place.	+	LT	P	The approach seeks the allocation of new housing and its distribution to settlements. It does not identify specific sites. The distribution has been informed by consideration of environmental constraints, however the approach has the potential to impact upon the landscape and townscapes. Overall the approach is considered to be positive against this indicator. The distribution has been informed by the Landscape Character Assessment which indicates that housing delivery can occur without significant harm to the landscape / townscape in those larger areas. It remains that it is the specific allocations will determine this rather than the tier of settlement where development is proposed.
9. To protect, manage and where possible enhance the historic environment and their settings including addressing heritage at risk.	?	MT	Р	The District has a rich historic culture. All options run the risk of impacting visually but it is the specific site locations that will determine this rather than the tier of settlement where development is proposed or the overall numbers.
10. To maintain and improve the quality of where people live and the quality of life of the population by promoting healthy lifestyles and access to services, facilities and opportunities that promote engagement and a healthy lifestyle (including open space), including reducing deprivation and inequality.	-	LT	Р	All new development will contribute to promoting healthy lifestyles and access to services. Lowering the housing target has the effect of not fully meeting the housing requirements of the District. If set at this level it is possible that insufficient homes would be built to satisfy existing and newly arising need. The figure would meet the SHMA and demographic projections but fail to address affordable need. Only 1,600 affordable homes would be provided, which is below the 2,000 required. If insufficient homes are built to meet identified needs this may result in further

				upward pressure on house prices and increase problems of dwelling affordability and inequality in the District.
11. To reduce crime and the fear of crime.	N/A	N/A	N/A	
12. To ensure that everyone has the opportunity of a good quality, suitable and affordable home to meet their needs.	•	МТ	P	The approach seeks to provide new housing across the District, however lowering the target would impact on the ability of the Council to meet the identified need for affordable housing. Relying on an approach that delivers insufficient affordable homes scores negatively against this indicator.
13. To encourage sustainable economic development and education/skills training covering a range of sectors and skill levels to improve employment opportunities for residents.	0	MT-LT	P	The approach would meet housing requirements based solely on population and household projections. By locating growth in the larger towns and seeking small scale growth in the settlements with small scale services the approach still delivers economic growth in the housing sector. The approach however does not include any additional uplift for economic growth or address the affordable housing need in full. Although the approach will boost housing supply, the population is aging rapidly and the effects on employment supply will entirely depend on attracting those of economic age. The alternative would maintain the status quo.
14. To encourage investment.	++	ST- LT	Р	By identifying overall housing numbers and the locations the approach is encouraging investment.
15. To maintain and enhance town centres.	+	MT- LT	P	The approach provides a supportive approach to the provision of new retail and leisure facilities across the District. These are located in a sequential way supporting town centre growth according to national policy. By directing growth to the larger towns the approach is still seeking to support the town centres. Smaller scale growth directed at locations with services helps sustain local services.
16. To reduce the need to travel and to promote the use of sustainable transport.	+	MT-LT	p	The approach would still direct significant growth to the settlements that support public transport. Growth in the lower order settlements is less served by public transport and combined with the rural locations will lead to more reliance on the private car. The effect however remains positive as the substantial

		growth will support the existing public transport
		routes.

# Policy HOU 1B – Housing Target for Market & Affordable Homes - Set the overall housing target at 12,000 dwellings

SA objective	Effect	Timescale	Permanence	Comments
		ST/MT/LT	T/P	
1. To promote the efficient use of land, minimise the loss of undeveloped land, optimise the use of previously developed land (PDL), buildings and existing infrastructure and protect the most valuable agricultural land.		LT	P	There is limited PDL within North Norfolk and as such the majority of development is likely to occur on undeveloped land even if the overall target is lowered. Increasing the number of homes would increase the pressure on the use of greenfield sites.
2. To minimise waste generation and avoid the sterilisation of mineral resources.	-	LT	Р	Development will increase the production of waste. Through the concentration and coordination of plan led growth mineral locations will be avoided. In seeking to deliver additional growth the approach would not be seeking to minimise waste.
3. To limit water consumption to the capacity of natural processes and storage systems and to maintain and enhance water quality and quantity.		МТ	P	All new development will have an impact on water consumption. The specific impacts are dependent on a number of parameters, not least the effective use and management of available resources, WWT capacity, network capacity and associated investment as well as site specific factors and the design and landscaping proposed. The Anglian Water Resource Management Plan (2019) does identify sufficient supply to accommodate growth in the plan period, however, once the impacts from climate change and increased resilience measures are taken into account the management plan shows a deteriorating base line supply. Setting a higher target would require more investment and result in higher demands for water as well as greater pressures on greenfield land. As such the approach would have a significant effect on this indicator.
4. To continue to reduce contributions to climate change and mitigate and adapt against it and its effects.	?	LT	P	A higher than required target could result in increased reliance on more remote sites including isolated airfields and or result in a different strategy such as a new settlement. As such is likely to result in increased cars and car journeys and in the short term add to greenhouse gas. Greenhouse gas emissions from longer term reliance on cars may reduce as technology comes on stream. The location of the development and access to public transport options will also impact on this. A greater requirement for resources and increased demand for energy over and above the

				evidenced need could impact negatively on adaption to climate change. The overall effects are considered uncertain.
5. To minimise pollution and to remediate contaminated land.	N/A	N/A	N/A	
6. To protect and enhance the areas' biodiversity and geodiversity assets (protected and unprotected species and designated and non-designated sites).	-	LT	Р	The exact impact will depend on sites location, however the impact on this indicator is likely to increase with the higher numbers as this will result in a higher take up rate of land.
7. To increase the provision of green infrastructure.	+	LT	P	Through residential development there is the opportunity to contribute to the creation of new GI, improve access to existing GI and seeks management improvements to the European sites.
8. To protect, manage and where possible enhance the special qualities of the areas' landscapes, townscapes and seascapes (designated and non-designated) and their settings, maintaining and strengthening local distinctiveness and sense of place.	0/-	LT	P	The approach seeks the allocation of increased numbers of new housing. It does not identify specific sites. The approach has the potential to impact upon the landscape and townscapes, however the impacts are likely to be greater based on the higher housing numbers and the impact this may have on the take up of land.
9. To protect, manage and where possible enhance the historic environment and their settings including addressing heritage at risk.	?	MT	P	The District has a rich historic culture. All options run the risk of impacting visually but it is the specific site locations that will determine this rather than the tier of settlement where development is proposed or the overall numbers.
10. To maintain and improve the quality of where people live and the quality of life of the population by promoting healthy lifestyles and access to services, facilities and opportunities that promote engagement and a healthy lifestyle (including open space), including reducing deprivation and inequality.	+	LT	P	All new development will contribute to promoting healthy lifestyles access to services. Increasing the housing target would provide greater choice and help to reduce deprivation and inequality.
11. To reduce crime and the fear of crime.	N/A	N/A	N/A	
12. To ensure that everyone has the opportunity of a good quality, suitable and affordable home to meet their needs.	+	MT	P	The approach seeks to provide new housing across the District. Increasing the supply would be a positive impact on this indicator.
13. To encourage sustainable economic development and education/skills training covering a range of sectors and skill levels	0/-	MT-LT	P	The approach would exceed housing requirements. By its very nature residential development is economic development, however the growth may lead to the

to improve employment opportunities for residents.				requirements for more dispersed growth and or result in a different strategy such as a new settlement. The approach runs the risk of delivering higher residential growth without job creation, access to employment will become harder.
14. To encourage investment.	++	ST- LT	Р	By identifying overall housing numbers the approach is encouraging investment.
15. To maintain and enhance town centres.	+	LT	P	The approach provides a supportive approach to the provision of new retail and leisure facilities across the District by increasing population numbers and available spend.
16. To reduce the need to travel and to promote the use of sustainable transport.	0/-	MT-LT	р	The approach would exceed housing requirements and could result in increased reliance on more remote sites including isolated airfields and or result in a different strategy such as a new settlement. As such is likely to result in increased cars and car journeys and in the short term add to greenhouse gas.

# Policy HOU 2A - Housing Mix – Do not include a housing mix policy and rely on the housing market to determine the types of homes built.

SA objective	Effect	Timescale	Permanence	Comments
		ST/MT/LT	T/P	
1. To promote the efficient use of land, minimise the loss of undeveloped land, optimise the use of previously developed land (PDL), buildings and existing infrastructure and protect the most valuable agricultural land.	N/A	N/A	N/A	
2. To minimise waste generation and avoid the sterilisation of mineral resources.	N/A	N/A	N/A	
3. To limit water consumption to the capacity of natural processes and storage systems and to maintain and enhance water quality and quantity.	N/A	N/A	N/A	
4. To continue to reduce contributions to climate change and mitigate and adapt against it and its effects.	N/A	N/A	N/A	
5. To minimise pollution and to remediate contaminated land	N/A	N/A	N/A	
6. To protect and enhance the areas' biodiversity and geodiversity assets (protected	N/A	N/A	N/A	

and unprotected species and designated and non-designated sites).				
7. To increase the provision of green infrastructure.	N/A	N/A	N/A	
8. To protect, manage and where possible enhance the special qualities of the areas' landscapes, townscapes and seascapes (designated and non-designated) and their settings, maintaining and strengthening local distinctiveness and sense of place.	,	ST	p	The approach advocates leaving the type and tenure of development to the market and individual developers rather than seeking a mix that is informed by appropriate evidence. Such an approach would have negative impacts on local distinctiveness and sense of place.
9. To protect, manage and where possible enhance the historic environment and their settings including addressing heritage at risk.	N/A	N/A	N/A	
10. To maintain and improve the quality of where people live and the quality of life of the population by promoting healthy lifestyles and access to services, facilities and opportunities that promote engagement and a healthy lifestyle (including open space), including reducing deprivation and inequality.		ST	P	The approach runs the risk that the right types of homes would not be provided and needs would not be addressed. It runs the risk that larger higher valued homes are developed instead of the required smaller homes and not provide for the different groups of the local communities.
11. To reduce crime and the fear of crime.	N/A	N/A	N/A	
12. To ensure that everyone has the opportunity of a good quality, suitable and affordable home to meet their needs.		ST	P	The District has an aging population, not only does evidence support the provision of affordable housing and a concentration of 2 / 3 bed properties and a high level of affordable rent the over 65 age group is the fastest growing group in the District and have specific requirements that require addressing. Reliance on the market alone runs the risk that the right types of homes would not be provided and the full needs of the population would not be addressed. The NPPF requires policy to identify size, type and tenure of homes required. The approach would not allow the lowering of the threshold to below that of major development in line with the District's rural designation under section 157 of the Housing Act 1985.
13. To encourage sustainable economic development and education/skills training covering a range of sectors and skill levels to improve employment opportunities for residents.	N/A	N/A	N/A	

14. To encourage investment.	N/A	N/A	N/A	
15. To maintain and enhance town centres.	0	ST	Р	Leaving the housing mix to the market would have a neutral effect on this indicator.
16. To reduce the need to travel and to promote the use of sustainable transport.	N/A	N/A	N/A	

## Policy HOU 3A - Affordable Housing in the Countryside – Rely on national policy and guidance.

SA objective	Effect	Timescale	Permanence	Comments
		ST/MT/LT	T/P	
1. To promote the efficient use of land, minimise the loss of undeveloped land, optimise the use of previously developed land (PDL), buildings and existing infrastructure and protect the most valuable agricultural land.	-	ST	Р	There is limited PDL within North Norfolk and as such the majority of development is likely to occur on undeveloped land. The approach is likely to result in the loss of agricultural land in the countryside.
2. To minimise waste generation and avoid the sterilisation of mineral resources.	N/A	N/A	N/A	
3. To limit water consumption to the capacity of natural processes and storage systems and to maintain and enhance water quality and quantity.	-	LT	Р	All new development will have an impact on water consumption. The specific impacts are dependent on a number of parameters, not least WWT capacity, network capacity / investment and site specific / design.
4. To continue to reduce contributions to climate change and mitigate and adapt against it and its effects.	?	N/A	N/A	Compatibility with this objective will depend on location rather than tenure. Development in the countryside could lead to more reliance on the private car in relation to some types of development and has the potential to increase emissions. The policy however seeks to direct such growth to those sites well related to existing settlements and facilities. Overall the effects remain uncertain.
5. To minimise pollution and to remediate contaminated land.	Ş	N/A	N/A	Sites could include brownfield sites, however reliance on the NPPF could put pressure on the more rural parts of the District and will increase reliance on private vehicle use.
6. To protect and enhance the areas' biodiversity and geodiversity assets (protected and unprotected species and designated and non-designated sites).	?	ST- LT	Р	Compatibility with this objective is likely to be dependent on location and scheme parameters.
7. To increase the provision of green infrastructure.	0	LT	N/A	Given the small scale nature of schemes and their tenure it is unlikely that the approach would lead to additional provision.

8. To protect, manage and where possible enhance the special qualities of the areas' landscapes, townscapes and seascapes (designated and non-designated) and their settings, maintaining and strengthening local distinctiveness and sense of place.	?	LT	Р	The policy allows for the provision of new housing in the countryside but does not identify specific sites. Reliance on the NPPF which provides overarching support for rural exception policies does not provide a specific criterion to base decisions around in this policy matter and as such could lead to inconsistent decision making.
9. To protect, manage and where possible enhance the historic environment and their settings including addressing heritage at risk.	ş	LT	Р	The policy allows for the provision of new housing in the countryside but does not identify specific sites. Reliance on the NPPF which provides overarching support for rural exception policies does not provide a specific criterion to base decisions around in this policy matter and as such could lead to inconsistent decision making.
10. To maintain and improve the quality of where people live and the quality of life of the population by promoting healthy lifestyles and access to services, facilities and opportunities that promote engagement and a healthy lifestyle (including open space), including reducing deprivation and inequality.	?	ST	P	Reliance on the NPPF provides an overarching approach but does not provide a framework to base decisions on or allow decisions to be informed by local priorities. As such could result in uncertain effects against this objective.
11. To reduce crime and the fear of crime.	N/A	N/A	N/A	
12. To ensure that everyone has the opportunity of a good quality, suitable and affordable home to meet their needs.	?	ST	P	Reliance on the NPPF provides an overarching approach but does not provide a framework to base decisions on or allow decisions to be informed by local priorities. As such could result in uncertain effects against this objective.
13. To encourage sustainable economic development and education/skills training covering a range of sectors and skill levels to improve employment opportunities for residents.	N/A	N/A	N/A	
14. To encourage investment.	0	ST	Р	Reliance on the NPPF encourages investment in relation to affordable housing but does not set a framework for decisions to be taken.
15. To maintain and enhance town centres.	0	LT	Р	This alternative would maintain the status quo, it does not provide a clear decision making framework in some respects, particularly with regard to the geographical areas it applies to.

16. To reduce the need to travel	-	MT- LT	Р	The policy is supportive of more dispersed
and to promote the use of				growth irrespective of a village's location and
sustainable transport.				transport connections.

### Policy HOU 4A - Agricultural & Other Key Worker Accommodation – Reliance on national policy and guidance.

SA objective	Effect	Timescale	Permanence	Comments
		ST/MT/LT	T/P	
1. To promote the efficient use of land, minimise the loss of undeveloped land, optimise the use of previously developed land (PDL), buildings and existing infrastructure and protect the most valuable agricultural land.	-	ST	Р	There is limited PDL within North Norfolk and as such the majority of development is likely to occur on undeveloped land. The approach is likely to result in the loss of agricultural land in the countryside.
To minimise waste generation and avoid the sterilisation of mineral resources.	N/A	N/A	N/A	
3. To limit water consumption to the capacity of natural processes and storage systems and to maintain and enhance water quality and quantity.	0	ST	P	All new development will have an impact on water consumption. The specific impacts are dependent on a number of parameters, not least WWT capacity, network capacity / investment and site specific / design and the scale of the proposal. Given the small nature of policy the impacts are considered neutral.
4. To continue to reduce contributions to climate change and mitigate and adapt against it and its effects.	0	LT	Р	The impact is considered to be neutral in relation to this objective.
5. To minimise pollution and to remediate contaminated land.	0	N/A	N/A	The NPPF provided support for rural workers with an essential need to live in the countryside. Sites could include brownfield sites. By locating on site could reduce the number of car journeys required.
6. To protect and enhance the areas' biodiversity and geodiversity assets (protected and unprotected species and designated and non-designated sites).	?	ST- LT	Р	Compatibility with this objective is likely to be dependent on location and scheme parameters.
7. To increase the provision of green infrastructure.	0	LT	N/A	Given the small scale nature of schemes and their tenure it is unlikely that the approach would lead to additional provision.
8. To protect, manage and where possible enhance the special qualities of the areas' landscapes, townscapes and seascapes (designated and non-designated) and their settings, maintaining	0	LT	p	The approach allows for the provision of essential new housing in the countryside for rural workers but does not identify specific sites. The approach has the potential to impact upon the landscape and townscapes, however the impacts are unclear as the policy does not

and strengthening local distinctiveness and sense of place.				directly refer to the specific site locations.  Development, however, is likely to be small scale and as such neutral.
9. To protect, manage and where possible enhance the historic environment and their settings including addressing heritage at risk.	?	LT	Р	The approach allows for the provision of essential new housing in the countryside but does not identify specific sites. The approach has the potential to impact upon the historic environment, however, the impacts are unclear but likely to be neutral as any development is limited to that which is needed and is likely to be small scale in nature.
10. To maintain and improve the quality of where people live and the quality of life of the population by promoting healthy lifestyles and access to services, facilities and opportunities that promote engagement and a healthy lifestyle (including open space), including reducing deprivation and inequality.	+	ST	Р	The policy is likely to bring positive benefits to specific rural workers.
11. To reduce crime and the fear of crime.	N/A	N/A	N/A	
12. To ensure that everyone has the opportunity of a good quality, suitable and affordable home to meet their needs.	+	ST	Р	The policy is likely to bring positive benefits to those that need to locate next to work related rural activities.
13. To encourage sustainable economic development and education/skills training covering a range of sectors and skill levels to improve employment opportunities for residents.	N/A	N/A	N/A	
14. To encourage investment.	+	ST	Р	The approach is supportive of investment opportunities in rural communities.
15. To maintain and enhance town centres.	0	LT	Р	The approach is likely to have no effect on town centres.
16. To reduce the need to travel and to promote the use of sustainable transport.	0	MT- LT	Р	The policy is supportive of more dispersed growth however has positive benefits of living on site.

#### Policy HOU 5A - Gypsy, Traveller & Travelling Showpeople's Accommodation – Allocation of specific sites.

SA objective	Effect	Timescale ST/MT/LT	Permanence T/P	Comments
1. To promote the efficient use of	-	ST	Р	The approach would see the review of sites on
land, minimise the loss of				the outside of settlement boundaries, including
undeveloped land, optimise the				any previously developed sites. There is

use of previously developed land (PDL), buildings and existing infrastructure and protect the most valuable agricultural land.				however limited PDL across the District. The 2017 needs assessment identified that need is derived from individual family units. As such the specific allocation of a site / sites in the local plan now may not address the individual needs of each family group or be the most effective way of utilising land.
2. To minimise waste generation and avoid the sterilisation of mineral resources.	N/A	N/A	N/A	
3. To limit water consumption to the capacity of natural processes and storage systems and to maintain and enhance water quality and quantity.	0	МТ	Р	The approach would result in a specific site assessment in relation to this indicator.
4. To continue to reduce contributions to climate change and mitigate and adapt against it and its effects.	?	N/A	N/A	Compatibility with this objective will depend on location. New sites on the edge of settlements are likely to increase reliance on cars and add to greenhouse emissions. The level of impact will depend on the location of the site or sites.
5. To minimise pollution and to remediate contaminated land.	?	MT	Р	All new sites will create some pollution. The approach would consider suitability of development on PDL as well as greenfield. The effects are uncertain.
6. To protect and enhance the areas' biodiversity and geodiversity assets (protected and unprotected species and designated and non-designated sites).	ş	N/A	Р	The exact impact depends on the location and size of any new site. Through allocation all site options would be assessed in relation to this objective.
7. To increase the provision of green infrastructure.	N/A	N/A	N/A	
8. To protect, manage and where possible enhance the special qualities of the areas' landscapes, townscapes and seascapes (designated and non-designated) and their settings, maintaining and strengthening local distinctiveness and sense of place.	?	МТ	Р	Through allocation all site options would be assessed in relation to this objective.
9. To protect, manage and where possible enhance the historic environment and their settings including addressing heritage at risk.	?	МТ	Р	Through allocation all site options would be assessed in relation to this objective.
10. To maintain and improve the quality of where people live and the quality of life of the population by promoting healthy lifestyles and access to services, facilities and opportunities that	-	ST-MT	Р	The identified need arises from a small number of families present in the District. The 2017 needs assessment identified a low requirement for up to 8 pitches spread equally over the plan period in 5 year cohorts. The need is derived for individual family units. As such the specific

promote engagement and a healthy lifestyle (including open space), including reducing deprivation and inequality.				allocation of a site / sites may not address the needs of each family group. In these circumstances this approach is considered negative against this objective.
11. To reduce crime and the fear of crime.	+	MT	Р	Providing specific site(s) should limit the need and occurrence of unauthorised encampments.  As such the policy scores positive against this objective.
12. To ensure that everyone has the opportunity of a good quality, suitable and affordable home to meet their needs.	-	MT	Р	The identified need arises from a small number of families present in the District. The 2017 needs assessment identified a low requirement for up to 8 pitches spread equally over the plan period in 5 year cohorts. The need is derived for individual family units. As such the specific allocation of a site / sites may not address the needs of each family group. In these circumstances this approach is considered negative against this objective.
13. To encourage sustainable economic development and education/skills training covering a range of sectors and skill levels to improve employment opportunities for residents.	N/A	N/A	N/A	
14. To encourage investment.	+	MT	Р	The allocation process provides the framework for appropriate investment.
15. To maintain and enhance town centres.	N/A	N/A	N/A	
16. To reduce the need to travel and to promote the use of sustainable transport.	?	N/A	N/A	The nature of need in the District is based around existing family units. By seeking to allocate a site(s) development may not be located near to existing family connections. This could result in the generation of further trips.

Policy HOU 6A - Replacement Dwellings, Extensions & Annexed Accommodation – do not seek to impose any size controls over replacement dwellings or house extensions and/or include more definitive criteria within the policy such as only allowing % increases in size or proportions of plot coverage.

SA objective	Effect	Timescale	Permanence	Comments
		ST/MT/LT	T/P	
1. To promote the efficient use of land, minimise the loss of undeveloped land, optimise the use of previously developed land (PDL), buildings and existing infrastructure and protect the most valuable agricultural land.	+	ST	Р	This approach involves the replacement of existing dwellings and as such promotes the efficient use of land by reducing the need for release of undeveloped land.

2. To minimise waste generation and avoid the sterilisation of mineral resources.	~	ST	Р	All development will create waste, however by facilitating the extension and replacement of dwellings it minimises the waste generation when compared to a new development. Lack of controls over size of the development could result in additional waste generation. The effect is mixed.
3. To limit water consumption to the capacity of natural processes and storage systems and to maintain and enhance water quality and quantity.	?	N/A	N/A	Lack of restriction on the size of extensions and replacement dwellings could result in unnecessary increase in water consumption.
4. To continue to reduce contributions to climate change and mitigate and adapt against it and its effects.	0	LT	Р	The policy facilitates replacement and or enlargement of existing dwellings as such it is expected to have a neutral effect.
5. To minimise pollution and to remediate contaminated land.	0	N/A	N/A	The policy will see expansion / replacement on an existing plot so will not materially increase pollution or remediate contamination. The effects are neutral.
6. To protect and enhance the areas' biodiversity and geodiversity assets (protected and unprotected species and designated and non-designated sites).	0	N/A	N/A	Unrestricted increase in the size of this type of development could result in negative effects against this objective, however as the approach is restricted to sites of existing dwellings this is considered minimal. The overall effect is considered neutral.
7. To increase the provision of green infrastructure.	N/A	N/A	N/A	
8. To protect, manage and where possible enhance the special qualities of the areas' landscapes, townscapes and seascapes (designated and non-designated) and their settings, maintaining and strengthening local distinctiveness and sense of place.	-	ST	P	This approach for unrestricted increase in size of the existing dwelling or use of fixed % or proportion increases would hinder the ability to allow for the individual merits of proposals to be taken into account. The effect could be negative.
9. To protect, manage and where possible enhance the historic environment and their settings including addressing heritage at risk.	-	ST	P	This approach for unrestricted increase in size of the existing dwelling or use of fixed % or proportion increases would hinder the ability to allow for the individual merits of proposals to be taken into account. The effect could be negative.
10. To maintain and improve the quality of where people live and the quality of life of the population by promoting healthy lifestyles and access to services, facilities and opportunities that promote engagement and a healthy lifestyle (including open	?	ST	P	Lack of restriction on the size of extensions and replacement dwellings could be viewed as improving the quality of life by supporting individual's desires for their homes, however over time this could result in the loss of smaller properties thereby creating inequality. The effect is considered uncertain overall.

space), including reducing deprivation and inequality.				
11. To reduce crime and the fear of crime.	N/A	N/A	N/A	
12. To ensure that everyone has the opportunity of a good quality, suitable and affordable home to meet their needs.	+	ST	P	By allowing existing homes to expand and provide for annexed accommodation, the policy allows for improvement in the quality of peoples / family lives.
13. To encourage sustainable economic development and education/skills training covering a range of sectors and skill levels to improve employment opportunities for residents.	N/A	N/A	N/A	
14. To encourage investment.	N/A	N/A	N/A	
15. To maintain and enhance town centres.	N/A	N/A	N/A	
16. To reduce the need to travel and to promote the use of sustainable transport.	N/A	N/A	N/A	

Policy HOU 6B - Replacement Dwellings, Extensions & Annexed Accommodation – limit the size of extensions and replacement dwellings with reference to the size of existing buildings on the site, apply in designated countryside area only.

SA objective	Effect	Timescale	Permanence	Comments
		ST/MT/LT	T/P	
1. To promote the efficient use of land, minimise the loss of undeveloped land, optimise the use of previously developed land (PDL), buildings and existing infrastructure and protect the most valuable agricultural land.	+	ST	P	The policy involves the replacement of existing dwellings and appropriate extensions in the countryside. In doing so this policy has a positive effect on the efficient use of land and potentially reduces pressure for release of new land.
2. To minimise waste generation and avoid the sterilisation of mineral resources.	0	ST	P	All development will create waste, however by facilitating the extension and replacement of dwellings it minimises the waste generation when compared to a new development.
3. To limit water consumption to the capacity of natural processes and storage systems and to maintain and enhance water quality and quantity.	?	N/A	N/A	The policy does not create a new dwelling but could allow inconsistent decision making in relation to annexe proposals which could result in permitting detached annexes in the countryside thereby indirectly adding to water consumption. The effects are uncertain.
4. To continue to reduce contributions to climate change	0	LT	Р	The policy facilitates replacement and or enlargement of existing dwellings in the

and mitigate and adapt against it and its effects.				countryside as such it is expected to have a neutral effect.
5. To minimise pollution and to remediate contaminated land.	0	N/A	N/A	The policy will see expansion / replacement on an existing plot so will not materially increase pollution or remediate contamination. The effects are neutral.
6. To protect and enhance the areas' biodiversity and geodiversity assets (protected and unprotected species and designated and non-designated sites).	?	N/A	N/A	This approach will not see the creation of a new dwelling outside an existing plot but could permit detached annexes in the countryside thereby could result in some negative effects against this objective. However, as the approach is restricted to sites of existing dwellings this is considered minimal. The overall effect is considered uncertain.
7. To increase the provision of green infrastructure.	N/A	N/A	N/A	
8. To protect, manage and where possible enhance the special qualities of the areas' landscapes, townscapes and seascapes (designated and non-designated) and their settings, maintaining and strengthening local distinctiveness and sense of place.	+	ST	P	Well-designed buildings can have a positive effect on the landscape and townscape. This approach includes consideration of character of the area.
9. To protect, manage and where possible enhance the historic environment and their settings including addressing heritage at risk.	?	ST	P	The loss / replacement of dwellings, especially those of smaller more traditional properties, impacts on the objective of managing and enhancing the historic environment. The approach ensures consideration of the prevailing character of the area. Much of this is subjective though and the effects uncertain.
10. To maintain and improve the quality of where people live and the quality of life of the population by promoting healthy lifestyles and access to services, facilities and opportunities that promote engagement and a healthy lifestyle (including open space), including reducing deprivation and inequality.	+	ST	P	By allowing existing homes to expand and or be replaced, subject to specific restrictive criteria, the policy allows for improvement in the quality of peoples / family lives.
11. To reduce crime and the fear of crime.	N/A	N/A	N/A	
12. To ensure that everyone has the opportunity of a good quality, suitable and affordable home to meet their needs.	+	ST	Р	By allowing existing homes to expand the policy allows for improvement in the quality of peoples / family lives.
13. To encourage sustainable economic development and education/skills training covering a range of sectors and skill levels	N/A	N/A	N/A	

to improve employment opportunities for residents.				
14. To encourage investment.	N/A	N/A	N/A	
15. To maintain and enhance town centres.	N/A	N/A	N/A	
16. To reduce the need to travel and to promote the use of sustainable transport.	N/A	N/A	N/A	

# Policy HOU 7A - Re-use of Rural Buildings in the Countryside - Not allow the re-use of existing buildings in the countryside or limit the locations where such re-use would be acceptable.

SA objective	Effect	Timescale	Permanence	Comments
		ST/MT/LT	Т/Р	
1. To promote the efficient use of land, minimise the loss of undeveloped land, optimise the use of previously developed land (PDL), buildings and existing infrastructure and protect the most valuable agricultural land.	-	ST	P	The approach seeks to limit the re-use of existing buildings as such it would fail to make efficient use of land.
2. To minimise waste generation and avoid the sterilisation of mineral resources.	-	ST	Р	All development will create waste, however by reducing the opportunities for conversion and re-use of buildings this approach could result in the need for new development thereby increasing the creation of waste.
3. To limit water consumption to the capacity of natural processes and storage systems and to maintain and enhance water quality and quantity.	0	N/A	N/A	The effects on water consumption are neutral.
4. To continue to reduce contributions to climate change and mitigate and adapt against it and its effects.	?	LT	Р	Compatibility with this objective will depend on location. Development in the countryside could lead to more reliance on the private car in relation to some types of development and is dependent on location. Overall the effects remain uncertain.
5. To minimise pollution and to remediate contaminated land.	-	N/A	N/A	The approach would fail to make efficient use of existing buildings and may increase the need to release greenfield sites for new development.
6. To protect and enhance the areas' biodiversity and geodiversity assets (protected and unprotected species and designated and non-designated sites).	0	ST	Р	Agricultural and other redundant buildings often provide important habitats for protected and priority habitats. By restricting development in these circumstances the status quo is maintained.
7. To increase the provision of green infrastructure.	N/A	N/A	N/A	

8. To protect, manage and where possible enhance the special qualities of the areas' landscapes, townscapes and seascapes (designated and non-designated) and their settings, maintaining and strengthening local distinctiveness and sense of place.	-	ST	P	The approach could introduce some residential and employment development into the countryside based on specific locations, equally the option of not allowing conversions and reuse could rule out the opportunity to improve landscapes and townscapes. Overall the restrictive approach is considered to score negatively against this objective.
9. To protect, manage and where possible enhance the historic environment and their settings including addressing heritage at risk.	-	ST	P	The approach could introduce some residential and employment development into the countryside based on specific locations, equally the option of not allowing conversions and reuse could rule out the opportunity to improve the historic environment including the immediate setting. Overall the restrictive approach is considered to score negatively against this objective.
10. To maintain and improve the quality of where people live and the quality of life of the population by promoting healthy lifestyles and access to services, facilities and opportunities that promote engagement and a healthy lifestyle (including open space), including reducing deprivation and inequality.	-	ST	P	By restricting re-use of existing buildings the approach scores negatively. For some buildings ensuring that they are used productively may represent the best way to secure their long term maintenance and help provide for the housing and economic needs of the District.
11. To reduce crime and the fear of crime.	N/A	N/A	N/A	
12. To ensure that everyone has the opportunity of a good quality, suitable and affordable home to meet their needs.	-	ST	P	By restricting re-use of existing buildings the approach scores negatively. For some buildings ensuring that they are used productively may represent the best way to secure their long term maintenance and help provide for the housing and economic needs of the District.
13. To encourage sustainable economic development and education/skills training covering a range of sectors and skill levels to improve employment opportunities for residents.	-	ST	P	By restricting re-use of existing buildings the approach scores negatively. For some buildings ensuring that they are used productively may represent the best way to secure their long term maintenance and help provide the economic needs of the District and increase employment opportunities across the District.
14. To encourage investment.	-	ST	Р	The approach has the effect of not supporting investment into the rural District.
15. To maintain and enhance town centres.	N/A	N/A	Р	
16. To reduce the need to travel and to promote the use of sustainable transport.	+	ST	Р	The approach would restrict development in the countryside and as such supports growth in more sustainable locations.

#### Policy HOU 8A - Accessible and Adaptable Homes - Do not introduce the optional technical standards.

SA objective	Effect	Timescale	Permanence	Comments
		ST/MT/LT	T/P	
1. To promote the efficient use of land, minimise the loss of undeveloped land, optimise the use of previously developed land (PDL), buildings and existing infrastructure and protect the most valuable agricultural land.	0	ST	P	The policy approach is to ensure the right type and quality of dwellings are built.
2. To minimise waste generation and avoid the sterilisation of mineral resources.	N/A	N/A	N/A	
3. To limit water consumption to the capacity of natural processes and storage systems and to maintain and enhance water quality and quantity.	N/A	N/A	N/A	
4. To continue to reduce contributions to climate change and mitigate and adapt against it and its effects.	N/A	N/A	N/A	
5. To minimise pollution and to remediate contaminated land	N/A	N/A	N/A	
6. To protect and enhance the areas' biodiversity and geodiversity assets (protected and unprotected species and designated and non-designated sites).	N/A	N/A	N/A	
7. To increase the provision of green infrastructure.	N/A	N/A	N/A	
8. To protect, manage and where possible enhance the special qualities of the areas' landscapes, townscapes and seascapes (designated and non-designated) and their settings, maintaining and strengthening local distinctiveness and sense of place.	N/A	N/A	N/A	
9. To protect, manage and where possible enhance the historic environment and their settings including addressing heritage at risk.	N/A	N/A	N/A	
10. To maintain and improve the quality of where people live and		ST	Р	Not enacting the optional technical standards would impact on the quality of life across the

the quality of life of the population by promoting healthy lifestyles and access to services, facilities and opportunities that promote engagement and a healthy lifestyle (including open space), including reducing deprivation and inequality.				District. The Plan would not be addressing the historical backlog of lack of accessible and adaptable housing or the increasing needs of the aging population.
11. To reduce crime and the fear of crime.	N/A	N/A	N/A	
12. To ensure that everyone has the opportunity of a good quality, suitable and affordable home to meet their needs.		ST	P	Not enacting the optional technical standards would impact on the quality of life across the District. The Plan would not be addressing the historical backlog of lack of accessible and adaptable housing or the increasing needs of the aging population. 39% of the population is projected to be over the age of 65 by 2036 with the over 80s increasing at the fastest rate.
13. To encourage sustainable economic development and education/skills training covering a range of sectors and skill levels to improve employment opportunities for residents.	0	МТ	Р	
14. To encourage investment.	0	ST	N/A	The approach is about the quality of homes rather than the quantity.
15. To maintain and enhance town centres.	0	MT	N/A	The approach would not support people to stay in their own homes for longer.
16. To reduce the need to travel and to promote the use of sustainable transport.	N/A	N/A	N/A	

## Policy HOU 9A - Minimum Space Standards – Do not introduce the minimum space standards.

SA objective	Effect	Timescale ST/MT/LT	Permanence T/P	Comments
1. To promote the efficient use of land, minimise the loss of undeveloped land, optimise the use of previously developed land (PDL), buildings and existing infrastructure and protect the most valuable agricultural land.	0	ST	P	The policy does not direct growth to a particular location, but seeks the appropriate design and size of dwelling to meet people's needs. 69% of dwellings currently meet or exceed the national space standard for total area, with many larger dwellings significantly in excess of the standards. Ensuring that all house sizes, including those smaller and more typically required, are built to the required standard would result in no net loss in land.
2. To minimise waste generation and avoid the sterilisation of mineral resources.	N/A	N/A	N/A	

3. To limit water consumption to the capacity of natural processes and storage systems and to maintain and enhance water quality and quantity.	N/A	N/A	N/A	
4. To continue to reduce contributions to climate change and mitigate and adapt against it and its effects.	N/A	N/A	N/A	
5. To minimise pollution and to remediate contaminated land	N/A	N/A	N/A	
6. To protect and enhance the areas' biodiversity and geodiversity assets (protected and unprotected species and designated and non-designated sites).	N/A	N/A	N/A	
7. To increase the provision of green infrastructure.	N/A	N/A	N/A	
8. To protect, manage and where possible enhance the special qualities of the areas' landscapes, townscapes and seascapes (designated and non-designated) and their settings, maintaining and strengthening local distinctiveness and sense of place.	N/A	N/A	N/A	
9. To protect, manage and where possible enhance the historic environment and their settings including addressing heritage at risk.	N/A	N/A	N/A	
10. To maintain and improve the quality of where people live and the quality of life of the population by promoting healthy lifestyles and access to services, facilities and opportunities that promote engagement and a healthy lifestyle (including open space), including reducing deprivation and inequality.		ST	P	Not introducing a policy would not allow the Council to seek to meet the growing social & wellbeing needs of the population nor would it positively address housing needs of the market or redress the current under delivery of houses that meet the national space standards in the types of tenures which are most required in the District. The background paper shows that on average 58 % of dwellings recently completed did not meet one or more of the standards.
11. To reduce crime and the fear of crime.	N/A	N/A	N/A	
12. To ensure that everyone has the opportunity of a good quality, suitable and affordable home to meet their needs.		LT	P	Not introducing a policy scores negatively against this objective. With approximately only 58 % meeting one or more of the standards current building practices are shown not to comply on average to the standards. Although smaller homes in general may match the historical character of some villages, such

				properties may also have a narrow appeal and are less desirable and socially sustainable in the longer term. The introduction of the minimum space standards could help reduce risk in the market place and ensure that the general aspirations of homebuyers for internal space and storage is met.
13. To encourage sustainable economic development and education/skills training covering a range of sectors and skill levels to improve employment opportunities for residents.	N/A	N/A	N/A	
14. To encourage investment.	?	LT	P	Not introducing the standards could increase the risk in the market place and affect the long term delivery of homes and creation of sustainable places.
15. To maintain and enhance town centres.	N/A	N/A	N/A	
16. To reduce the need to travel and to promote the use of sustainable transport.	N/A	N/A	N/A	

# Policy HOU 10A - Water Efficiency - Do not introduce the optional building regulations water efficiency standards.

SA objective	Effect	Timescale	Permanence	Comments
		ST/MT/LT	T/P	
1. To promote the efficient use of land, minimise the loss of undeveloped land, optimise the use of previously developed land (PDL), buildings and existing infrastructure and protect the most valuable agricultural land.	N/A	N/A	N/A	
2. To minimise waste generation and avoid the sterilisation of mineral resources.		MT- LT	Р	The District is an area of water stress with a worsening supply / demand balance. Not introducing the lower optional limits through building regulations has the potential to score negatively on this indicator by not controlling water usage.
3. To limit water consumption to the capacity of natural processes and storage systems and to maintain and enhance water quality and quantity.		ST	Р	The District is an area of water stress with a worsening supply / demand balance. The approach would put increased pressure on supply and resource assets such as reservoirs, bore holes and the wider network. It does not set a positive strategy or seek to build resilience.
4. To continue to reduce contributions to climate change and mitigate and adapt against it and its effects.		ST	Р	In an area of serious water stress, the approach would not seek to address the impacts of climate change or build resilience. As such it would not seek to adapt to and mitigate the effects of climate change.
5. To minimise pollution and to remediate contaminated land.	N/A	N/A	N/A	
6. To protect and enhance the areas' biodiversity and geodiversity assets (protected and unprotected species and designated and non-designated sites).	N/A	N/A	N/A	
7. To increase the provision of green infrastructure.	N/A	N/A	N/A	
8. To protect, manage and where possible enhance the special qualities of the areas' landscapes, townscapes and seascapes (designated and non-designated) and their settings, maintaining and strengthening local distinctiveness and sense of place.	N/A	N/A	N/A	
9. To protect, manage and where possible enhance the historic environment and their settings	N/A	N/A	N/A	

including addressing heritage at risk.				
10. To maintain and improve the quality of where people live and the quality of life of the population by promoting healthy lifestyles and access to services, facilities and opportunities that promote engagement and a healthy lifestyle (including open space), including reducing deprivation and inequality.	•	LT	P	As detailed in the Anglian Water Management Plan 2019, beyond 2025 population growth and climate change cause the supply / demand deficit to increase. By not adopting the maximum allowances allowed through national planning policy the approach has the effect of worsening the long term supply and effects this indicator negatively.
11. To reduce crime and the fear of crime.	N/A	N/A	N/A	
12. To ensure that everyone has the opportunity of a good quality, suitable and affordable home to meet their needs.	N/A	N/A	N/A	
13. To encourage sustainable economic development and education/skills training covering a range of sectors and skill levels to improve employment opportunities for residents.	N/A	N/A	N/A	
14. To encourage investment.	0	LT	Р	Not introducing the standards could increase risk in the market place and affect the long term delivery of homes and creation of sustainable places.
15. To maintain and enhance town centres.	N/A	N/A	N/A	
16. To reduce the need to travel and to promote the use of sustainable transport.	N/A	N/A	N/A	

### Policy HOU 11A - Sustainable Construction, Energy Efficiency & Carbon Reduction – Not to introduce a policy.

SA objective	Effect	Timescale	Permanence	Comments
		ST/MT/LT	T/P	
1. To promote the efficient use of land, minimise the loss of undeveloped land, optimise the use of previously developed land (PDL), buildings and existing infrastructure and protect the most valuable agricultural land.	N/A	N/A	N/A	
2. To minimise waste generation and avoid the sterilisation of mineral resources.	0	MT	Р	The approach would rely on the NPPF broad principles and as such require development to take account of landform, layout, building

				orientation, massing and landscaping. Reliance on the NPPF which provides an overarching approach is supportive but does not provide specific criterion to base decisions around in this policy matter.
3. To limit water consumption to the capacity of natural processes and storage systems and to maintain and enhance water quality and quantity.	0	ST	P	The approach would have a neutral effect on this indicator.
4. To continue to reduce contributions to climate change and mitigate and adapt against it and its effects.	?	ST	Р	The NPPF states that planning system should support the transition to a low carbon future by helping to shape places in ways that contribute to radical reductions in greenhouse gas emissions, minimise vulnerability and improve resilience and support renewable and low carbon energy and associated infrastructure. In doing so it sets out an overarching approach but does not allow decisions to be informed by local priorities. As such could result in uncertain effects against this objective.
5. To minimise pollution and to remediate contaminated land.	N/A	N/A	N/A	
6. To protect and enhance the areas' biodiversity and geodiversity assets (protected and unprotected species and designated and non-designated sites).	?	MT	P	Reliance on the NPPF in general requires that the natural character and beauty is conserved and where possible enhanced recognising its intrinsic character, beauty and wider benefits from natural capital and ecosystems services. As such it lays out an overarching approach which although positive does not specify how decisions are to be informed in relation to this policy area.
7. To increase the provision of green infrastructure.	N/A	N/A	N/A	
8. To protect, manage and where possible enhance the special qualities of the areas' landscapes, townscapes and seascapes (designated and non-designated) and their settings, maintaining and strengthening local distinctiveness and sense of place.	N/A	N/A	N/A	
9. To protect, manage and where possible enhance the historic environment and their settings including addressing heritage at risk.	N/A	N/A	N/A	
10. To maintain and improve the quality of where people live and the quality of life of the population by promoting healthy	0	LT	Р	The approach would maintain the status quo; it does not provide a clear decision making framework in relation to this policy area.

lifestyles and access to services, facilities and opportunities that promote engagement and a healthy lifestyle (including open space), including reducing deprivation and inequality.				
11. To reduce crime and the fear of crime.	N/A	N/A	N/A	
12. To ensure that everyone has the opportunity of a good quality, suitable and affordable home to meet their needs.	0	LT	Р	The approach would maintain the status quo; it does not provide a clear decision making framework in relation to this policy area.
13. To encourage sustainable economic development and education/skills training covering a range of sectors and skill levels to improve employment opportunities for residents.	N/A	N/A	N/A	
14. To encourage investment.	0	LT	Р	Not introducing the standards could increase risk in the market place and affect the long term delivery of homes and creation of sustainable places.
15. To maintain and enhance town centres.	N/A	N/A	N/A	
16. To reduce the need to travel and to promote the use of sustainable transport.	N/A	N/A	N/A	

### **Economic Alternative Options**

# Policy ECN 1A - Employment Land - Introduce a policy that protects existing employment land and allocates more than 50.5 hectares of land for employment use.

SA objective	Effect	Timescale	Permanence	Comments
		ST/MT/LT	T/P	
1. To promote the efficient use of land, minimise the loss of undeveloped land, optimise the use of previously developed land (PDL), buildings and existing infrastructure and protect the most valuable agricultural land.	-	МТ	Р	Reserving land specifically for employment uses may put some additional pressure on the release of undeveloped land and agricultural land for other development types, this would be exacerbated by this approach of allocating more land than has been objectively demonstrated to be required for employment purposes. Whilst the approach includes retaining existing designated employment land and carries forward any remaining areas not built out for future employment use, thereby promoting the re-use of PDL, overall it would have a negative impact against this objective.
2. To minimise waste generation and avoid the sterilisation of mineral resources.	N/A	N/A	N/A	

3. To limit water consumption to the capacity of natural processes and storage systems and to maintain and enhance water quality and quantity.	-	MT	Р	All new development will have an impact on water consumption. The policy will have a long term impact on water supply as it allocates for growth and facilitates demand. The impact of this approach is negative as it allocates for more growth than has been demonstrated to be required, thereby encouraging ineffective use of resources.
4. To continue to reduce contributions to climate change and mitigate and adapt against it and its effects.	?	ST-LT	p	The impact of this approach is uncertain as although there is no specific reference to climate change, the approach, by allocating more land than is required, could result in dispersed / ad hoc employment development which increases travel to work distances and the associated greenhouse gas emissions.
5. To minimise pollution and to remediate contaminated land.	N/A	N/A	N/A	
6. To protect and enhance the areas' biodiversity and geodiversity assets (protected and unprotected species and designated and non-designated sites).	N/A	N/A	N/A	
7. To increase the provision of green infrastructure.	N/A	N/A	N/A	
8. To protect, manage and where possible enhance the special qualities of the areas' landscapes, townscapes and seascapes (designated and non-designated) and their settings, maintaining and strengthening local distinctiveness and sense of place.	N/A	N/A	N/A	
9. To protect, manage and where possible enhance the historic environment and their settings including addressing heritage at risk.	N/A	N/A	N/A	
10. To maintain and improve the quality of where people live and the quality of life of the population by promoting healthy lifestyles and access to services, facilities and opportunities that promote engagement and a healthy lifestyle (including open space), including reducing deprivation and inequality.	~	ST	Р	This approach would result in overprovision of land for employment uses in relation to identified need, which could result in additional opportunities thereby reducing inequality, but may reduce opportunities to use that land for other purposes which could improve the quality of where people live in line with this objective. The effect of this approach will be mixed.
11. To reduce crime and the fear of crime.	N/A	N/A	N/A	

12. To ensure that everyone has the opportunity of a good quality, suitable and affordable home to meet their needs.	N/A	N/A	N/A	
13. To encourage sustainable economic development and education/skills training covering a range of sectors and skill levels to improve employment opportunities for residents.	-	ST-LT	Р	Despite delivering flexibility and choice, by allocating in excess of need, this approach conflicts with the principles of sustainable economic development.
14. To encourage investment.	~	ST-LT	P	The approach ensures certainty regarding locations considered acceptable for employment uses but by reserving more land than is required the risk to investors could be increased due to lack of certainty around provision of infrastructure to service the additional land.
15. To maintain and enhance town centres.	+	ST-LT	Р	Allocating and reserving land for employment uses only could help ensure that retail and other town centre uses are retained within town centres thereby supporting the vitality and viability of those centres.
16. To reduce the need to travel and to promote the use of sustainable transport.	-	LT	Р	The allocation of more land than is required could result in dispersed / ad hoc employment development which increases travel to work distances and reliance on less sustainable modes of transport.

ECN 1B - Employment Land - Introduce a policy that protects existing employment land and allocates less than 48.5 hectares of land for employment use.

SA objective	Effect	Timescale	Permanence	Comments
		ST/MT/LT	T/P	
1. To promote the efficient use of land, minimise the loss of undeveloped land, optimise the use of previously developed land (PDL), buildings and existing infrastructure and protect the most valuable agricultural land.	~	MT	P	Reserving land specifically for employment uses may put some additional pressure on the release of undeveloped land and agricultural land for other development types. Allocating less land than has been identified as required could minimise the loss of undeveloped land, but could also put pressure on other land uses to change; this would not represent efficient use of land. Whilst the approach includes retaining existing designated employment land and carries forward any remaining areas not built out for future employment use, thereby promoting the re-use of PDL, overall it would have mixed effects against this objective.
2. To minimise waste generation and avoid the sterilisation of mineral resources.	N/A	N/A	N/A	

3. To limit water consumption to the capacity of natural processes and storage systems and to maintain and enhance water quality and quantity.  4. To continue to reduce		MT ST-LT	P	All new development will have an impact on water consumption. The policy will have a long term impact on water supply as it allocates for growth and facilitates demand. However, by underproviding, this approach could be considered to be limiting water consumption. The approach is one of restricting growth; nevertheless it is likely to have an adverse effect on water supply.  The impact of this approach is uncertain;
contributions to climate change and mitigate and adapt against it and its effects.	·	31-L1	۲	although there is no specific reference to climate change the approach does largely direct employment land use to the towns and larger villages and existing designated employment sites, thereby minimising travel to work distances and the associated greenhouse gas emissions.
5. To minimise pollution and to remediate contaminated land.	N/A	N/A	N/A	
6. To protect and enhance the areas' biodiversity and geodiversity assets (protected and unprotected species and designated and non-designated sites).	N/A	N/A	N/A	
7. To increase the provision of green infrastructure.	N/A	N/A	N/A	
8. To protect, manage and where possible enhance the special qualities of the areas' landscapes, townscapes and seascapes (designated and non-designated) and their settings, maintaining and strengthening local distinctiveness and sense of place.	N/A	N/A	N/A	
9. To protect, manage and where possible enhance the historic environment and their settings including addressing heritage at risk.	N/A	N/A	N/A	
10. To maintain and improve the quality of where people live and the quality of life of the population by promoting healthy lifestyles and access to services, facilities and opportunities that promote engagement and a healthy lifestyle (including open space), including reducing deprivation and inequality.	-	МТ	Р	By underproviding for employment growth the policy could have a negative effect on this objective by reducing opportunities and increasing inequality.

11. To reduce crime and the fear of crime.	N/A	N/A	N/A	
12. To ensure that everyone has the opportunity of a good quality, suitable and affordable home to meet their needs.	N/A	N/A	N/A	
13. To encourage sustainable economic development and education/skills training covering a range of sectors and skill levels to improve employment opportunities for residents.	•	MT	P	By restricting land availability for employment growth purposes this approach is negative against this objective.
14. To encourage investment.		MT	Р	By restricting land availability for employment growth purposes this approach fails to encourage investment.
15. To maintain and enhance town centres.	-	МТ	Р	By restricting land availability for employment growth purposes additional pressure could be applied to locate employment uses within the town centres resulting in negative effects on the vitality and viability of those centres. Effects likely to be felt in the MT when demand overtakes supply.
16. To reduce the need to travel and to promote the use of sustainable transport.	-	LT	Р	By restricting land availability for employment growth purposes there may be an increase in travel to work journeys outside of the District.

### Policy ECN 2A - Employment Areas, Enterprise Zones & Former Airbases - Rely on national policy and guidance.

SA objective	Effect	Timescale	Permanence	Comments
		ST/MT/LT	T/P	
1. To promote the efficient use of land, minimise the loss of undeveloped land, optimise the use of previously developed land (PDL), buildings and existing infrastructure and protect the most valuable agricultural land.	-	ST	P	By not setting clear criteria for the types of development to be allowed on designated employment land this approach fails to promote efficient use of land and would be unlikely to optimise the use of PDL.
2. To minimise waste generation and avoid the sterilisation of mineral resources.	N/A	N/A	N/A	
3. To limit water consumption to the capacity of natural processes and storage systems and to maintain and enhance water quality and quantity.	N/A	N/A	N/A	
4. To continue to reduce contributions to climate change	?	MT-LT	Р	The impact of this approach is uncertain as although there is no specific reference to climate change, the approach could allow

and mitigate and adapt against it and its effects.				dispersed growth of land uses other than employment, thereby resulting in increased need to travel by unsustainable means.
5. To minimise pollution and to remediate contaminated land	?	ST	?	Reliance on the NPPF provides an overarching approach but does not allow decisions to be informed by local priorities. As such could result in uncertain effects against this objective.
6. To protect and enhance the areas' biodiversity and geodiversity assets (protected and unprotected species and designated and non-designated sites).	N/A	N/A	N/A	
7. To increase the provision of green infrastructure.	N/A	N/A	N/A	
8. To protect, manage and where possible enhance the special qualities of the areas' landscapes, townscapes and seascapes (designated and non-designated) and their settings, maintaining and strengthening local distinctiveness and sense of place.	?	ST-LT	P	Reliance on the NPPF provides an overarching approach but does not allow decisions to be informed by local priorities. As such could result in uncertain effects against this objective.
9. To protect, manage and where possible enhance the historic environment and their settings including addressing heritage at risk.	?	ST-LT	Р	Reliance on the NPPF provides an overarching approach but does not allow decisions to be informed by local priorities. As such could result in uncertain effects against this objective.
10. To maintain and improve the quality of where people live and the quality of life of the population by promoting healthy lifestyles and access to services, facilities and opportunities that promote engagement and a healthy lifestyle (including open space), including reducing deprivation and inequality.	-	LT	Р	This approach does not ensure that land identified for employment uses is protected for that purpose and used in a flexible manner. This approach could have a negative impact on the reduction of deprivation and inequality by failing to ensure that land suitable for employment usage is not lost to other uses.
11. To reduce crime and the fear of crime.	N/A	N/A	N/A	
12. To ensure that everyone has the opportunity of a good quality, suitable and affordable home to meet their needs.	N/A	N/A	N/A	
13. To encourage sustainable economic development and education/skills training covering a range of sectors and skill levels to improve employment opportunities for residents.	?	ST-LT	P	This approach does not ensure that land identified for employment uses is protected for that purpose and used in a flexible manner. As such could result in uncertain effects against this objective.

14. To encourage investment.	?	ST-LT	P	This approach does not ensure that land identified for employment uses is protected for that purpose resulting in uncertainty for those looking to invest.
15. To maintain and enhance town centres.	?	ST-LT	P	Reliance on the NPPF provides an overarching approach but does not allow decisions to be informed by local priorities. As such could result in uncertain effects against this objective.
16. To reduce the need to travel and to promote the use of sustainable transport.	-	МТ	P	By not setting clear criteria for the types of development to be allowed on designated employment land this approach could allow dispersed growth of land uses other than employment, thereby resulting in increased need to travel by unsustainable means.

### Policy ECN 3A - Employment Development Outside of Employment Areas - Rely on national policy and guidance.

SA objective	Effect	Timescale	Permanence	Comments
		ST/MT/LT	T/P	
1. To promote the efficient use of land, minimise the loss of undeveloped land, optimise the use of previously developed land (PDL), buildings and existing infrastructure and protect the most valuable agricultural land.	?/-	ST-LT	P	Reliance on the NPPF provides an overarching approach but would not set out a clear strategy. Lack of clarity is likely to result in uncertain or negative effects against this objective.
2. To minimise waste generation and avoid the sterilisation of mineral resources.	N/A	N/A	N/A	
3. To limit water consumption to the capacity of natural processes and storage systems and to maintain and enhance water quality and quantity.	N/A	N/A	N/A	
4. To continue to reduce contributions to climate change and mitigate and adapt against it and its effects.	?	?	?	Reliance on the NPPF which provides an overarching approach could lead to inconsistent decision making. The effects of which are uncertain.
5. To minimise pollution and to remediate contaminated land.	?	?	?	Reliance on the NPPF which provides an overarching approach could lead to inconsistent decision making. The effects of which are uncertain.
6. To protect and enhance the areas' biodiversity and geodiversity assets (protected and unprotected species and designated and non-designated sites).	N/A	N/A	N/A	

7. To increase the provision of green infrastructure.	N/A	N/A	N/A	
8. To protect, manage and where possible enhance the special qualities of the areas' landscapes, townscapes and seascapes (designated and non-designated) and their settings, maintaining and strengthening local distinctiveness and sense of place.	N/A	N/A	N/A	
9. To protect, manage and where possible enhance the historic environment and their settings including addressing heritage at risk.	N/A	N/A	N/A	
10. To maintain and improve the quality of where people live and the quality of life of the population by promoting healthy lifestyles and access to services, facilities and opportunities that promote engagement and a healthy lifestyle (including open space), including reducing deprivation and inequality.	0	MT	P	The approach would not provide the specified circumstances where it could be acceptable to locate employment development away from designated employment areas which could lead to inconsistent decision making. This could contribute to the reduction of deprivation and inequality by allowing / retaining employment generating uses near to what would otherwise be more isolated rural communities or could result in the opposite effect by permitting dispersed development which is more difficult to access. The effects on this objective are neutral.
11. To reduce crime and the fear of crime.	N/A	N/A	N/A	neutral.
12. To ensure that everyone has the opportunity of a good quality, suitable and affordable home to meet their needs.	N/A	N/A	N/A	
13. To encourage sustainable economic development and education/skills training covering a range of sectors and skill levels to improve employment opportunities for residents.	0	ST-LT	P	In the absence of specific criteria requiring proposals to justify locating outside of designated areas the approach could result in less sustainable development despite potentially improving employment opportunities. The effects on this objective are neutral.
14. To encourage investment.		ST-LT	Р	Reliance on the NPPF which provides an overarching approach could lead to inconsistent decision making which would result in uncertainty for those wishing to invest.
15. To maintain and enhance town centres.	N/A	N/A	N/A	
16. To reduce the need to travel and to promote the use of sustainable transport.	-	MT-LT	P	This approach may have negative effects as it allows for employment generating development to be situated outside of designated areas which could increase travel to work distances and reliance on less sustainable transport means.

Policy ECN 4A - Retail and Town Centres - rely on national policy and guidance (impact thresholds).

SA objective	Effect	Timescale	Permanence	Comments
		ST/MT/LT	T/P	
1. To promote the efficient use of land, minimise the loss of undeveloped land, optimise the use of previously developed land (PDL), buildings and existing infrastructure and protect the most valuable agricultural land.	+	ST	P	The approach would direct retail and other town centre uses to use the sequential test and as such sets a positive framework. The use of the sequential test directs proposals to the town centre then edge and then out of centre. In such an approach it is more likely that proposals will be on PDL, where it exists, as long as it fits the format of the proposal. Larger proposals are more likely to develop on edge of centre locations and as a consequence use greenfield land, nevertheless the policy approach seeks to protect agricultural land and the approach is positive against this objective.
2. To minimise waste generation and avoid the sterilisation of mineral resources.	0	ST	Р	Development will increase the production of waste. Through the concentration and coordination of plan led growth, waste should be kept to a minimum and mineral locations avoided.
3. To limit water consumption to the capacity of natural processes and storage systems and to maintain and enhance water quality and quantity.	?	ST	p	All new development will have an impact on water consumption. The specific impacts are dependent on a number of parameters, not least WWT capacity, network capacity / investment and site specific / design and the proposed use. Through the absence of a policy identifying a retail hierarchy, market forces would direct growth to the main retailing centres of the District.
4. To continue to reduce contributions to climate change and mitigate and adapt against it and its effects.	?	ST	P	The impact of this approach is uncertain. Reliance on the higher impact threshold could result in larger stores which would be located on existing greenfield sites and may result in more dispersed growth. Larger stores require larger catchments and may increase the reliance on private cars and increase journey time, resulting in increased need to travel by unsustainable means. The degree of impact will depend on the content and scope of the other policies in conjunction with national policy and guidance.
5. To minimise pollution and to remediate contaminated land.	N/A	N/A	N/A	
6. To protect and enhance the areas' biodiversity and geodiversity assets (protected and unprotected species and designated and non-designated sites).	?	ST	Р	The NPPF sets out clear principles for decision making in relation to matters of biodiversity and geodiversity. Reliance on the NPPF in this regard scores positively on the one hand. However, compatibility with the objective will be dependent on specific sites and proposals. The higher impact threshold may lead to larger stores which would result in greater loss of land.

				The degree of impact will depend on the content and scope of the other policies in conjunction with national policy and guidance.
7. To increase the provision of green infrastructure.	?	ST	Р	Reliance on the NPPF which provides an overarching approach and is supportive of well-connected and accessible sites that link to the town centres does not provide a specific criterion to base decisions around in this policy matter and as such could lead to inconsistent decision making.
8. To protect, manage and where possible enhance the special qualities of the areas' landscapes, townscapes and seascapes (designated and non-designated) and their settings, maintaining and strengthening local distinctiveness and sense of place.	?	MT	P	Reliance on the NPPF provides an overarching approach but does not allow decisions to be informed by local priorities. As such could result in uncertain effects against this objective.
9. To protect, manage and where possible enhance the historic environment and their settings including addressing heritage at risk.	?	MT	Р	Reliance on the NPPF provides an overarching approach but does not allow decisions to be informed by local priorities. As such could result in uncertain effects against this objective.
10. To maintain and improve the quality of where people live and the quality of life of the population by promoting healthy lifestyles and access to services, facilities and opportunities that promote engagement and a healthy lifestyle (including open space), including reducing deprivation and inequality.	-	ST	P	The higher threshold for the impact test included in the NPPF would lead to the removal of the requirement to undertake an impact threshold for most typical out of town store proposals historically seen in the District, this could lead to larger developments being located outside of town centres which would have an adverse effect on the existing town centres. The retail study shows limited available expenditure to support new floor space in most towns over the Plan period, as such increased competition would affect the smaller nature of retail shops that make up many of the towns in North Norfolk. Out of town locations may also reduce accessibility.
11. To reduce crime and the fear of crime.	N/A	N/A	N/A	assessing,
12. To ensure that everyone has the opportunity of a good quality, suitable and affordable home to meet their needs.	0	ST	P	Conversion of retail (A1/A2) use to residential use (C3) is subject to prior approval through permitted development rights.
13. To encourage sustainable economic development and education/skills training covering a range of sectors and skill levels to improve employment opportunities for residents.	?	MT	Р	The approach does allow for an increase in retail and main town centre uses, however reliance on the higher threshold for any impact test may result in negative impacts on existing businesses.
14. To encourage investment.	+	MT	Р	The approach sets a framework for investment with regard retail and main town centre uses and as such scores positive against this objective. Given the limited expenditure

				capacity identified to support growth the effects are expected over the medium term.
15. To maintain and enhance town centres.	-	ST	P	The national threshold for the impact test is set at 2,500sqm. In many cases this is lower than the available expenditure capacity to support new floor space. Given the small scale and in some places specialist nature of retailing in the District and the limited availability of town centre opportunities, large scale retail development has the potential to impact negatively on the District's town centres' vitality and viability.
16. To reduce the need to travel and to promote the use of sustainable transport.	~	ST	P	The NPPF seeks to promote sustainable transport. In relation to the higher impact threshold allowed in national policy there is the potential for larger stores to seek to locate in the District, given the nature of the District's towns this would be on edge or out of town locations. These would also require larger catchments and may increase the reliance on private cars and increase journey time, resulting in increased need to travel by unsustainable means.

## Policy ECN 5A - Signage & Shopfronts - Rely on national policy and guidance.

SA objective	Effect	Timescale	Permanence	Comments
		ST/MT/LT	T/P	
1. To promote the efficient use of land, minimise the loss of undeveloped land, optimise the use of previously developed land (PDL), buildings and existing infrastructure and protect the most valuable agricultural land.	N/A	N/A	N/A	
2. To minimise waste generation and avoid the sterilisation of mineral resources.	N/A	N/A	N/A	
3. To limit water consumption to the capacity of natural processes and storage systems and to maintain and enhance water quality and quantity.	N/A	N/A	N/A	
4. To continue to reduce contributions to climate change and mitigate and adapt against it and its effects.	N/A	N/A	N/A	
5. To minimise pollution and to remediate contaminated land.	N/A	N/A	N/A	
6. To protect and enhance the areas' biodiversity and	N/A	N/A	N/A	

geodiversity assets (protected and unprotected species and designated and non-designated sites).				
7. To increase the provision of green infrastructure.	N/A	N/A	N/A	
8. To protect, manage and where possible enhance the special qualities of the areas' landscapes, townscapes and seascapes (designated and non-designated) and their settings, maintaining and strengthening local distinctiveness and sense of place.	?	ST-LT	Р	Reliance on the NPPF provides an overarching approach but does not allow decisions to be informed by local priorities. As such could result in uncertain effects against this objective.
9. To protect, manage and where possible enhance the historic environment and their settings including addressing heritage at risk.	?	ST-LT	P	Reliance on the NPPF provides an overarching approach but does not allow decisions to be informed by local priorities. As such could result in uncertain effects against this objective.
10. To maintain and improve the quality of where people live and the quality of life of the population by promoting healthy lifestyles and access to services, facilities and opportunities that promote engagement and a healthy lifestyle (including open space), including reducing deprivation and inequality.	N/A	N/A	N/A	
11. To reduce crime and the fear of crime.	N/A	N/A	N/A	
12. To ensure that everyone has the opportunity of a good quality, suitable and affordable home to meet their needs.	N/A	N/A	N/A	
13. To encourage sustainable economic development and education/skills training covering a range of sectors and skill levels to improve employment opportunities for residents.	N/A	N/A	N/A	
14. To encourage investment.	?	ST-LT	Р	Reliance on the NPPF provides an overarching approach but does not allow decisions to be informed by local priorities. By not specifying the detail of what is required to deliver acceptable signage and shopfronts those wishing to invest may be more reluctant to do so, resulting in uncertain effects against this objective.

15. To maintain and enhance	0	ST-LT	Р	Whilst the NPPF does provide protection for and
town centres				encourages enhancement of the visual amenity of the area by requiring high quality design, it does not ensure that decisions will be informed by local priorities. As it is likely that the majority of this type of proposal will be located within town centres the effects against this objective are neutral.
16. To reduce the need to travel and to promote the use of sustainable transport.	N/A	N/A	N/A	

# Policy ECN 6A - New-Build Tourist Accommodation, Static Caravans & Holiday Lodges - Rely on national policy and guidance.

SA objective	Effect	Timescale	Permanence	Comments
		ST/MT/LT	T/P	
1. To promote the efficient use of land, minimise the loss of undeveloped land, optimise the use of previously developed land (PDL), buildings and existing infrastructure and protect the most valuable agricultural land.	?	ST-LT	P	Reliance on the NPPF provides an overarching approach that requires planning policies and decisions to enable sustainable growth and rural tourism. However without specific criteria to guide decision making it is not considered that this approach could be seen to operate to promote the efficient use of land nor minimise the loss of undeveloped land. This approach is likely to result in uncertain effects against this objective.
2. To minimise waste generation and avoid the sterilisation of mineral resources.	?	ST	Р	All development will increase waste. The exact impacts and compatibility with this objective will depend on site location and recycling arrangements.
3. To limit water consumption to the capacity of natural processes and storage systems and to maintain and enhance water quality and quantity.	?	LT	P	The impact of potential development, through this approach, on water consumption and quality are uncertain. The approach may result in more dispersed growth, both permanent and temporary.
4. To continue to reduce contributions to climate change and mitigate and adapt against it and its effects.	?	LT	Р	Reliance on the NPPF provides an overarching approach that requires plans to be proactive in mitigating and adapting to climate change, however, without a locally informed policy, decision making could be inconsistent, the effects of which are uncertain.
5. To minimise pollution and to remediate contaminated land.	?	ST-LT	P	Reliance on the NPPF which provides an overarching approach could lead to inconsistent decision making. The effects of which are uncertain.
6. To protect and enhance the areas' biodiversity and geodiversity assets (protected and unprotected species and	+	ST-LT	Р	The NPPF sets out clear principles for decision making in relation to matters of biodiversity and geodiversity. This approach scores positively in this respect.

designated and non-designated sites).				
7. To increase the provision of green infrastructure.	N/A	N/A	N/A	
8. To protect, manage and where possible enhance the special qualities of the areas' landscapes, townscapes and seascapes (designated and non-designated) and their settings, maintaining and strengthening local distinctiveness and sense of place.	÷	ST-LT	P	The NPPF does not provide any detailed criteria to guide decision making in relation to newbuild tourist accommodation, static caravans and holiday lodges, therefore reliance on the overarching approach of the NPPF is likely to result in inconsistent decision making and lack of protection for local priorities / characteristics. The effects of such an approach are uncertain.
9. To protect, manage and where possible enhance the historic environment and their settings including addressing heritage at risk.	?	ST-LT	Р	Reliance on the NPPF provides an overarching approach but does not allow decisions to be informed by local priorities. As such could result in uncertain effects against this objective.
10. To maintain and improve the quality of where people live and the quality of life of the population by promoting healthy lifestyles and access to services, facilities and opportunities that promote engagement and a healthy lifestyle (including open space), including reducing deprivation and inequality.	;	ST-LT	P	Reliance on the NPPF which provides an overarching approach could lead to inconsistent decision making. The effects of which are uncertain.
11. To reduce crime and the fear of crime.	N/A	N/A	N/A	
12. To ensure that everyone has the opportunity of a good quality, suitable and affordable home to meet their needs.	N/A	N/A	N/A	
13. To encourage sustainable economic development and education/skills training covering a range of sectors and skill levels to improve employment opportunities for residents.	0	ST-LT	Р	In the absence of specific criteria to inform decisions on applications for new-build tourist accommodation, static caravans and holiday lodges, the approach could result in less sustainable development despite potentially improving employment opportunities. The effects on this objective are neutral.
14. To encourage investment.	-	ST-LT	Р	Reliance on the NPPF which provides an overarching approach could lead to inconsistent decision making which would result in uncertainty for those wishing to invest thereby having a negative effect on this objective.
15. To maintain and enhance town centres.	N/A	N/A	N/A	

16. To reduce the need to travel	-	ST-LT	Р	By not setting clear criteria for the location of
and to promote the use of				new-build tourist accommodation, static
sustainable transport.				caravans and holiday lodges, this approach
				could result in more dispersed growth thereby
				resulting in increased need to travel by
				unsustainable means.

### Policy ECN 7A - Use of Land for Touring Caravan & Camping Sites – Rely on national policy and guidance.

SA objective	Effect	Timescale	Permanence	Comments
		ST/MT/LT	T/P lain's opinion needed	
1. To promote the efficient use of land, minimise the loss of undeveloped land, optimise the use of previously developed land (PDL), buildings and existing infrastructure and protect the most valuable agricultural land.	?	ST	Т	Reliance on the NPPF provides an overarching approach that requires planning policies and decisions to enable sustainable growth and rural tourism. However without specific criteria to guide decision making it is not considered that this approach could be seen to operate to promote the efficient use of land nor minimise the loss of undeveloped land. This approach is likely to result in uncertain effects against this objective. Effects could be temporary as the approach is related to land use rather than operational development.
2. To minimise waste generation and avoid the sterilisation of mineral resources.	Ş	ST	Р	All development will increase waste. The exact impacts and compatibility with this objective will depend on site location and recycling arrangements.
3. To limit water consumption to the capacity of natural processes and storage systems and to maintain and enhance water quality and quantity.	· ,	ST	Р	The impact of potential development through this approach on water consumption and quality are uncertain. Any development will need to have regard to specific water efficiency and design policies in this Local Plan.
4. To continue to reduce contributions to climate change and mitigate and adapt against it and its effects.	?	ST-LT	Р	Reliance on the NPPF provides an overarching approach that requires plans to be proactive in mitigating and adapting to climate change, however, without a locally informed policy, decision making could be inconsistent, the effects of which are uncertain.
5. To minimise pollution and to remediate contaminated land.	?	ST	Р	Reliance on the NPPF which provides an overarching approach could lead to inconsistent decision making. The effects of which are uncertain.
6. To protect and enhance the areas' biodiversity and geodiversity assets (protected and unprotected species and	+	ST-LT	Т	The NPPF sets out clear principles for decision making in relation to matters of biodiversity and geodiversity. This approach scores positively in this respect.

designated and non-designated				
sites).				
7. To increase the provision of green infrastructure.	N/A	N/A	N/A	
8. To protect, manage and where possible enhance the special qualities of the areas' landscapes, townscapes and seascapes (designated and non-designated) and their settings, maintaining and strengthening local distinctiveness and sense of place.	÷	ST	P	Reliance on the overarching approach of the NPPF is likely to result in inconsistent decision making and lack of protection for local priorities / characteristics. The effects of such an approach are uncertain.
9. To protect, manage and where possible enhance the historic environment and their settings including addressing heritage at risk.	?	ST-LT	Р	Reliance on the NPPF provides an overarching approach but does not allow decisions to be informed by local priorities. As such could result in uncertain effects against this objective.
10. To maintain and improve the quality of where people live and the quality of life of the population by promoting healthy lifestyles and access to services, facilities and opportunities that promote engagement and a healthy lifestyle (including open space), including reducing deprivation and inequality.	?	ST	Р	Reliance on the NPPF which provides an overarching approach could lead to inconsistent decision making. The effects of which are uncertain.
11. To reduce crime and the fear of crime.	N/A	N/A	N/A	
12. To ensure that everyone has the opportunity of a good quality, suitable and affordable home to meet their needs.	N/A	N/A	N/A	
13. To encourage sustainable economic development and education/skills training covering a range of sectors and skill levels to improve employment opportunities for residents.	0	ST-LT	Р	In the absence of specific criteria to inform decisions on applications for the use of land for touring caravan and camping sites, the approach could result in less sustainable development despite potentially improving employment opportunities. The effects on this objective are neutral.
14. To encourage investment.	•	ST-LT	P	Reliance on the NPPF which provides an overarching approach could lead to inconsistent decision making which would result in uncertainty for those wishing to invest thereby having a negative effect on this objective.
15. To maintain and enhance town centres.	N/A	N/A	N/A	

16. To reduce the need to travel	-	LT	Р	The NPPF is supportive of tourism development
and to promote the use of				outside of settlements which may increase the
sustainable transport.				need for travel by less sustainable means.

#### Policy ECN 8A - New-Build & Extensions to Tourist Attractions – Rely on national policy and guidance.

SA objective	Effect	Timescale	Permanence	Comments
		ST/MT/LT	T/P	
1. To promote the efficient use of land, minimise the loss of undeveloped land, optimise the use of previously developed land (PDL), buildings and existing infrastructure and protect the most valuable agricultural land.	?	ST	P	Reliance on the NPPF provides an overarching approach that requires planning policies and decisions to enable sustainable growth and rural tourism. However without specific criteria to guide decision making it is not considered that this approach could be seen to operate to promote the efficient use of land nor minimise the loss of undeveloped land. This approach is likely to result in uncertain effects against this objective.
2. To minimise waste generation and avoid the sterilisation of mineral resources.	?	ST-LT	P	All development will increase waste. The exact impacts and compatibility with this objective will depend on site location and recycling arrangements.
3. To limit water consumption to the capacity of natural processes and storage systems and to maintain and enhance water quality and quantity.	?	ST-LT	P	The impact of potential development through this approach on water consumption and quality are uncertain. Any development will need to have regard to specific water efficiency and design policies in this Local Plan.
4. To continue to reduce contributions to climate change and mitigate and adapt against it and its effects.	?	LT	Р	Reliance on the NPPF provides an overarching approach that requires plans to be proactive in mitigating and adapting to climate change, however, without a locally informed policy, decision making could be inconsistent, the effects of which are uncertain.
5. To minimise pollution and to remediate contaminated land.	?	ST-LT	Р	Reliance on the NPPF which provides an overarching approach could lead to inconsistent decision making. The effects of which are uncertain.
6. To protect and enhance the areas' biodiversity and geodiversity assets (protected and unprotected species and designated and non-designated sites).	0	ST-LT	Р	The NPPF sets out clear principles for decision making in relation to matters of biodiversity and geodiversity, but is also supportive of rural tourism. This approach scores neutral in this respect.
7. To increase the provision of green infrastructure.	N/A	N/A	N/A	
8. To protect, manage and where possible enhance the special qualities of the areas' landscapes,	?	ST	Р	Reliance on the overarching approach of the NPPF is likely to result in inconsistent decision making and lack of protection for local priorities

townscapes and seascapes (designated and non-designated) and their settings, maintaining and strengthening local distinctiveness and sense of place.				/ characteristics. The effects of such an approach are uncertain.
9. To protect, manage and where possible enhance the historic environment and their settings including addressing heritage at risk.	?	ST-LT	Р	Reliance on the NPPF provides an overarching approach but does not allow decisions to be informed by local priorities. As such could result in uncertain effects against this objective.
10. To maintain and improve the quality of where people live and the quality of life of the population by promoting healthy lifestyles and access to services, facilities and opportunities that promote engagement and a healthy lifestyle (including open space), including reducing deprivation and inequality.	?	LT	P	Reliance on the NPPF which provides an overarching approach could lead to inconsistent decision making. The effects of which are uncertain.
11. To reduce crime and the fear of crime.	N/A	N/A	N/A	
12. To ensure that everyone has the opportunity of a good quality, suitable and affordable home to meet their needs.	N/A	N/A	N/A	
13. To encourage sustainable economic development and education/skills training covering a range of sectors and skill levels to improve employment opportunities for residents	0	ST-LT	Р	In the absence of specific criteria to inform decisions on applications for new-build and extensions to tourist attractions, the approach could result in less sustainable development despite potentially improving employment opportunities. The effects on this objective are neutral.
14. To encourage investment	-	ST-LT	P	By not specifying where and in what manner tourist attraction development will be permitted this approach does not provide certainty to those wishing to invest.
15. To maintain and enhance town centres	N/A	N/A	N/A	
16. To reduce the need to travel and to promote the use of sustainable transport.	-	LT	Р	The NPPF is supportive of tourism development outside of settlements which may increase the need for travel by less sustainable means.

## Policy ECN 9A - Retaining an Adequate Supply & Mix of Tourist Accommodation – Rely on national policy and guidance.

SA objective	Effect	Timescale	Permanence	Comments
		ST/MT/LT	T/P	
1. To promote the efficient use of land, minimise the loss of undeveloped land, optimise the use of previously developed land (PDL), buildings and existing infrastructure and protect the most valuable agricultural land.	0	MT-LT	P	Reliance on the NPPF provides an overarching approach in line with this objective but does not provide specific criteria for the purpose of retaining an adequate supply and mix of tourist accommodation. Nevertheless, this approach would support the re-use of PDL. The effects on this objective are neutral.
2. To minimise waste generation and avoid the sterilisation of mineral resources.	?	ST-LT	Р	Reliance on the NPPF may result in an increase in waste depending on the type of development allowed it may also result in no change. The exact impacts and compatibility with this objective will depend on site location and recycling arrangements.
3. To limit water consumption to the capacity of natural processes and storage systems and to maintain and enhance water quality and quantity.	?	ST-LT	Р	The impact of potential development through this approach on water consumption and quality are uncertain. Any development will need to have regard to specific water efficiency and design policies in this Local Plan.
4. To continue to reduce contributions to climate change and mitigate and adapt against it and its effects.	?	ST-LT	Р	Reliance on the NPPF provides an overarching approach that requires plans to be proactive in mitigating and adapting to climate change, however, without a locally informed policy, decision making could be inconsistent, the effects of which are uncertain.
5. To minimise pollution and to remediate contaminated land.	N/A	N/A	N/A	
6. To protect and enhance the areas' biodiversity and geodiversity assets (protected and unprotected species and designated and non-designated sites).	N/A	N/A	N/A	
7. To increase the provision of green infrastructure.	N/A	N/A	N/A	
8. To protect, manage and where possible enhance the special qualities of the areas' landscapes, townscapes and seascapes (designated and non-designated) and their settings, maintaining and strengthening local distinctiveness and sense of place.	N/A	N/A	N/A	
9. To protect, manage and where possible enhance the historic environment and their settings	N/A	N/A	N/A	

including addressing heritage at				
risk.				
10. To maintain and improve the quality of where people live and the quality of life of the population by promoting healthy lifestyles and access to services, facilities and opportunities that promote engagement and a healthy lifestyle (including open space), including reducing	?	MT-LT	P	Reliance on the NPPF which provides an overarching approach could lead to inconsistent decision making. The effects of which are uncertain.
deprivation and inequality.				
11. To reduce crime and the fear of crime.	N/A	N/A	N/A	
12. To ensure that everyone has the opportunity of a good quality, suitable and affordable home to meet their needs.	N/A	N/A	N/A	
13. To encourage sustainable economic development and education/skills training covering a range of sectors and skill levels to improve employment opportunities for residents.	?	ST-LT	Р	In the absence of specific criteria to inform decisions on applications that would result in the loss of sites or premises currently, or last used for tourist accommodation, the approach could result in a negative impact on the tourist economy. The effects on this objective are uncertain.
14. To encourage investment.	-	ST-LT	Р	Relying on the overarching approach of the NPPF does not provide certainty to those wishing to invest.
15. To maintain and enhance town centres.	N/A	N/A	N/A	
16. To reduce the need to travel and to promote the use of sustainable transport.	N/A	N/A	N/A	

### **Appendix E - Appraisal of Alternative Site Options First Draft Local Plan (Part 1)**

							Sus	taina	bility	/ Apr	raisa	al Sur	mma	ry - A	II Alt	erna	tives	Cons	idered
Site Ref	Settlement	Use	SA1	SA2	SA3	SA4	SA5	SA6	SA7	SA8	SA9	SA10	SA11	SA12	SA13	SA14	SA15	SA16	Overall Conclusion
BLA01	Blakeney	Residential	-	++	+	++	0	-	0	-	0	+	+	++	0	0	+	0	Overall the site scores as neutral  Environmental – Scores mixed; edge of settlement, FZ1, low susceptibility GWF, not considered at risk of SWF (CC). Potential negative biodiversity impact; immediately adjacent SSSI (Wiveton Downs), close proximity to SSSI, SPA, SAC & RAMSAR (North Norfolk Coast), National Nature Reserve (Blakeney) and local geodiversity sites (North Norfolk Coast & Wiveton Downs), arable land with mature hedgerow / trees to majority of boundaries. Loss of agricultural (1-3) land.  Social – Scores positively; edge of settlement, good access to local healthcare service and primary education facilities, limited leisure and cultural opportunities, public transport links mainly rely on Coastal Hopper.  Economic – Scores neutral; edge of settlement, some access to employment, educational facilities, services / facilities. High speed broadband in vicinity, limited transport links. Could support local services.
BLA02	Blakeney	Residential		++	+	**	0	-	0		-	2	+	++	0	0	~	-	Overall the site scores as negative  Environmental – Scores negatively; loosely related to settlement, FZ1, low susceptibility GWF, not considered at risk of SWF (CC). Rural; potential to increase light pollution. Potential to affect setting of Ancient Monument (2 bowl barrows). Potential negative biodiversity impact; immediately adjacent SSSI (Wiveton Downs), close proximity to SSSI, SPA, SAC & Ramsar (North Norfolk Coast), National Nature Reserve (Blakeney) and local geodiversity sites (North Norfolk Coast & Wiveton Downs), mostly green field land (boat storage), surrounded by mature hedgerow / trees. Loss of agricultural (1-3) land.  Social – Scores mixed; loosely related to settlement, access to local healthcare service and primary education facilities, limited leisure and cultural opportunities, public transport links mainly rely on Coastal Hopper.  Economic – Scores mixed; loosely related to settlement, some access to employment, educational facilities, services / facilities. High speed broadband in vicinity, limited transport links. Could support local services. Likely to rely on car.
BLA04 [includes BLA04/A]	Blakeney	Residential	-	++	+	++	0	-	?	-	0	+	+	++	0	0	+	0	Overall the site scores as neutral  Environmental – Scores neutral; edge of settlement, FZ1, low susceptibility GWF, not considered at risk of SWF (CC). Potential negative biodiversity impact; adjacent SSSI & local geodiversity site (Wiveton Downs), arable land with mature hedgerow / trees to majority of boundaries. Localised potential to contribute to and / or impact on GI network. Loss of agricultural (1-3) land.  Social – Scores positive; edge of settlement, good access to local healthcare service and primary education facilities, limited leisure and cultural opportunities, public transport links mainly rely on Coastal Hopper.  Economic – Scores neutral; edge of settlement, some access to employment, educational facilities, services / facilities. High speed broadband in vicinity, limited transport links. Could support local services.

Site Ref	Settlement	Use	SA1	SA2	SA3	SA4	SA5	SA6	SA7	SA8	SA9	SA10	SA11	SA12	SA13	SA14	SA15	SA16	Overall Conclusion
BLA05	Blakeney	Residential	-	++	+	++	0	?	0	-	-	+	+	++	0	0	+	0	Overall the site scores as neutral  Environmental – Scores mixed; edge of settlement, FZ1, low susceptibility GWF, not considered at risk of SWF (CC). Potential to affect settings of Grade II* & Grade II Listed Buildings (Old Rectory & Barn) and CA. Biodiversity impact uncertain; arable land, close proximity woodland. Loss of agricultural (1-3) land.  Social – Scores positive; edge of settlement, good access to local healthcare service and primary education facilities, limited leisure and cultural opportunities, public transport links mainly rely on Coastal Hopper.  Economic – Scores neutral; edge of settlement, some access to employment, educational facilities, services / facilities. High speed broadband in vicinity, limited transport links. Could support local services.
BLA06	Blakeney	Residential	-	++	+	++	-	-			-	0	+	+	0	0	+	0	Overall the site scores as negative  Environmental – Scores negatively; edge of settlement, FZ1, low susceptibility GWF, not considered at risk of SWF (CC). Potential to increase light pollution (woodland currently acts as buffer to edge of settlement), likely significant detrimental impact on landscape. Potential to affect settings of Grade II* & Grade II Listed Buildings (Old Rectory & Barn) and CA's. Potential negative biodiversity impact; woodland. Localised potential to contribute to and / or impact on GI network. Loss of agricultural (1-3) land.  Social – Scores neutral; edge of settlement, good access to local healthcare service and primary education facilities, limited scope for open space provision, limited leisure and cultural opportunities, public transport links mainly rely on Coastal Hopper.  Economic – Scores neutral; edge of settlement, some access to employment, educational facilities, services / facilities. High speed broadband in vicinity, limited transport links. Could support local services.
BLA07	Blakeney	Residential	0	++	+	++	~	?	0	0	0	~	+	++	0	0	+	0	Overall the site scores as <b>negative and positive Environmental</b> – Scores positively; within settlement, FZ1, low susceptibility GWF, not considered at risk of SWF (CC). Biodiversity impact uncertain; playing field, part of boundary comprised of mature hedgerow / trees. Loss of agricultural (1-3) land. <b>Social</b> – Scores mixed; within settlement, good access to local healthcare service and primary education facilities, limited leisure and cultural opportunities, public transport links mainly rely on Coastal Hopper. Would result in loss of designated open land area. <b>Economic</b> – Scores neutral; within settlement, some access to employment, educational facilities, services / facilities. High speed broadband in vicinity, limited transport links. Could support local services.

Site Ref	Settlement	Use	SA1	SA2	SA3	SA4	SA5	SA6	SA7	SA8	SA9	SA10	SA11	SA12	SA13	SA14	SA15	SA16	Overall Conclusion
BLA08	Blakeney	Residential	-	++	+	++		-	0		0	+	+	++	0	0	+	0	Overall the site scores as negative  Environmental – Scores negatively; edge of settlement, FZ1 (close to coastal defences & FZ3a), low susceptibility GWF, not considered at risk of SWF (CC). Exposed position, potential to increase light pollution, likely significant detrimental impact on landscape. Potential negative biodiversity impact; close proximity to SSSIs (North Norfolk Coast, Wiveton Downs), SPA, SAC & Ramsar (North Norfolk Coast), National Nature Reserve (Blakeney) and local geodiversity sites (North Norfolk Coast & Wiveton Downs), arable land, part of boundary comprised of mature hedgerow / trees, Loss of agricultural (1-3) land.  Social – Scores positively; edge of settlement, good access to local healthcare service and primary education facilities, limited leisure and cultural opportunities, public transport links mainly rely on Coastal Hopper.  Economic – Scores neutral; edge of settlement, some access to employment, educational facilities, services / facilities. High speed broadband in vicinity, limited transport links. Could support local services.
BLA09	Blakeney	Residential	-	++	+	++	0	-	-	-	0	+	+	++	0	0	+	0	Overall the site scores as neutral  Environmental – Scores mixed; edge of settlement, FZ1, low susceptibility GWF, not considered at risk of SWF (CC). Potential negative biodiversity impact; adjacent SSSI & local geodiversity site (Wiveton Downs), arable land, part of boundary comprised of mature hedgerow / trees. Potential impact on GI network. Loss of agricultural (1-3) land.  Social – Scores positively; edge of settlement, good access to local healthcare service and primary education facilities, limited leisure and cultural opportunities, public transport links mainly rely on Coastal Hopper.  Economic – Scores neutral; edge of settlement, some access to employment, educational facilities, services / facilities. High speed broadband in vicinity, limited transport links. Could support local services.
BLA11	Blakeney	Residential	0	++	+	**	~	?				~	+	+	0	0	+	0	Overall the site scores as negative and positive  Environmental – Scores negatively; within settlement, FZ1, low susceptibility GWF, not considered at risk of SWF (CC). Likely significant detrimental impact on townscape. Potential to significantly affect setting of historic village core, CA and open land area. Biodiversity impact uncertain; mostly mown grass, hedgerow (mature and recent) / trees around and within the site. Potential impact on GI network. Loss of agricultural (1-3) land.  Social – Scores mixed; within settlement, good access to local healthcare service and primary education facilities, limited leisure and cultural opportunities, public transport links mainly rely on Coastal Hopper. Would result in loss of designated open land area.  Economic – Scores neutral; within settlement, some access to employment, educational facilities, services / facilities. High speed broadband in vicinity, limited transport links. Could support local services.

Site Ref	Settlement	Use	SA1	SA2	SA3	SA4	SA5	SA6	SA7	SA8	SA9	SA10	SA11	SA12	SA13	SA14	SA15	SA16	Overall Conclusion
BRI02/A	Briston	Residential	-	++	+	++	0	-	0		0	+	+	++	0	0	+	+	Overall the site scores as <b>positive</b> Environmental – Scores mixed; edge of settlement, FZ1, low susceptibility GWF, not considered at risk of SWF (CC). Potential negative biodiversity impact; close proximity CWS (Briston Gorse), arable land, surrounded by mature hedgerow / trees. Loss of agricultural (1-3) land.  Social – Scores positively; edge of settlement, good access to local healthcare service, primary education facilities, peak time public transport links and limited leisure and cultural opportunities.  Economic – Scores mixed; edge of settlement, some access to employment, educational facilities, transport links and services / facilities. High speed broadband in vicinity. Could support local services.
BRIO3	Briston	Residential	-	++	+	++	0	?	0	-	0	+	+	++	0	0	+	+	Overall the site scores as <b>positive</b> Environmental – Scores positively; edge of settlement, FZ1, low susceptibility GWF, insignificant area potentially susceptible to SWF (CC). Biodiversity impact uncertain; arable land, surrounded by mature hedgerow / trees. Loss of agricultural (1-3) land.  Social – Scores positively; edge of settlement, good access to local healthcare service, primary education facilities, peak time public transport links and limited leisure and cultural opportunities.  Economic – Scores mixed; edge of settlement, some access to employment, educational facilities, transport links and services / facilities. High speed broadband in vicinity. Could support local services.
BRI04	Briston	Residential		++	+	++	-	-	0	-	0	+	+	+	0	0	+	+	Overall the site scores as negative and positive  Environmental – Scores negatively; edge of settlement but more rural; FZ1, low susceptibility GWF, not considered at risk of SWF (CC). Rural; potential to increase light pollution, potentially significant detrimental impact on landscape. Potential negative biodiversity impact; grazing land, mature hedgerow / trees around and within site. Loss of agricultural (1-3) land.  Social – Scores positively; edge of settlement, good access to local healthcare service, primary education facilities, peak time public transport links and limited leisure and cultural opportunities.  Economic – Scores mixed; edge of settlement, some access to employment, educational facilities, transport links and services / facilities. High speed broadband in vicinity. Could support local services.
BRIOS	Briston	Residential		++	+	++	0	-	0		0	+	+	++	0	0	+	+	Overall the site scores as <b>negative and positive</b> Environmental – Scores negatively; edge of settlement but more rural; FZ1, low susceptibility GWF, not considered at risk of SWF (CC). Rural; potential to increase light pollution. Potential for remediation of contamination. Potential negative biodiversity impact; arable land, mature hedgerow / trees to majority of boundaries, part site trees and scrub. Loss of agricultural (1-3) land.  Social – Scores positively; edge of settlement, good access to local healthcare service, primary education facilities, peak time public transport links and limited leisure and cultural opportunities.  Economic – Scores mixed; edge of settlement, some access to employment, educational facilities, transport links and services / facilities. High speed broadband in vicinity. Could support local services.

Site Ref	Settlement	Use	SA1	SA2	SA3	SA4	SA5	SA6	SA7	SA8	SA9	SA10	SA11	SA12	SA13	SA14	SA15	SA16	Overall Conclusion
BRI07	Briston	Residential		++	+	++	-	-	0		-	0	+	++	0	0	+	0	Overall the site scores as negative and positive  Environmental – Scores negatively; edge of settlement but more rural, FZ1, low susceptibility GWF, not considered at risk of SWF (CC). Rural; potential to increase light pollution, potentially significant detrimental impact on landscape. Potential for remediation of contamination. Potential negative biodiversity impact; arable land, mature hedgerow / trees to majority of boundaries, part site trees and scrub. Loss of agricultural (1-3) land.  Social – Scores positively; edge of settlement but more rural, good access to local healthcare service, primary education facilities, peak time public transport links and limited leisure and cultural opportunities.  Economic – Scores neutral; edge of settlement but more rural, some access to employment, educational facilities, transport links and services / facilities. High speed broadband in vicinity. Could support local services.
BRIO8	Briston	Residential	-	++	~	~	0	?	0	-	0	+	+	+	0	0	+	0	Overall the site scores as neutral  Environmental – Scores neutral; edge of settlement, FZ1, moderate susceptibility  GWF, insignificant area & adjacent roads potentially susceptible to SWF (CC).  Biodiversity impact uncertain; grazing land with mature hedgerow / trees to some boundaries. Loss of agricultural (1-3) land.  Social – Scores positively; edge of settlement, access to local healthcare service, primary education facilities, peak time public transport links and limited leisure and cultural opportunities. Limited scope for open space provision.  Economic – Scores neutral; edge of settlement, some access to employment, educational facilities, transport links and services / facilities. High speed broadband in vicinity. Could support local services. Likely to rely on car.
BRI10	Briston	Residential	-	++	~	~	0	?	+	-	0	+	+	++	0	0	+	0	Overall the site scores as neutral  Environmental – Scores neutral; edge of settlement, FZ1, low susceptibility GWF, north end potentially susceptible to SWF (CC). Biodiversity impact uncertain; arable land, surrounded by mature hedgerow / trees, with pond. Localised potential to contribute to GI network. Loss of agricultural (1-3) land.  Social – Scores positively; edge of settlement, access to local healthcare service, primary education facilities, peak time public transport links and limited leisure and cultural opportunities.  Economic – Scores neutral; edge of settlement, some access to employment, educational facilities, transport links and services / facilities. High speed broadband in vicinity. Could support local services. Likely to rely on car.

Site Ref	Settlement	Use	SA1	SA2	SA3	SA4	SA5	SA6	SA7	SA8	SA9	SA10	SA11	SA12	SA13	SA14	SA15	SA16	Overall Conclusion
BRI11	Briston	Residential		++	-	++	0	?	0	-	0	~	+	++	0	0	0	-	Overall the site scores as negative  Environmental – Scores mixed; edge of settlement but more rural; FZ1, high susceptibility GWF, not considered at risk of SWF (CC). Potential for remediation of contamination. Biodiversity impact uncertain; arable land, limited hedgerow / trees. Loss of agricultural (1-3) land.  Social – Scores mixed; edge of settlement, distant from local healthcare service, primary education facilities, limited leisure and cultural opportunities; removed from peak time public transport links.  Economic – Scores negatively; edge of settlement, distant from employment, educational facilities, services / facilities and good transport links. Access to high speed broadband uncertain. Could support local services. Likely to rely on car.
BRI12	Briston	Residential		++	-	~	~	-	0		0	~	+	+	0	0	~	-	Overall the site scores as negative  Environmental – Scores negatively; loosely related to settlement, potential significant detrimental landscape impact, FZ1, high susceptibility GWF, approximately one third of site susceptible to SWF (CC). Rural; potential to increase light pollution, potentially significant detrimental impact on landscape. Potential for remediation of contamination. Potential negative biodiversity impact; close proximity CWS (Briston Common), grazing land surrounded by mature hedgerow / trees. Loss of agricultural (1-3) land.  Social – Scores mixed; loosely related to settlement, distant from local healthcare service, primary education facilities, limited leisure and cultural opportunities, removed from peak time public transport links.  Economic – Scores negatively; loosely related to settlement, distant from employment, educational facilities, services / facilities and good transport links.  Access to high speed broadband uncertain. Could support local services. Likely to rely on car.
BRI13	Briston	Residential		++	-	++	-	-	0		0	~	+	+	0	0	~	-	Overall the site scores as negative Environmental – Scores negatively; loosely related to settlement, FZ1, high susceptibility GWF, insignificant area potentially susceptible to SWF (CC). Rural; potential to increase light pollution, potentially significant detrimental impact on landscape. Potential negative biodiversity impact; close proximity CWS (Briston Common), grazing land with mature hedgerow / trees to majority of boundaries. Loss of agricultural (1-3) land. Social – Scores mixed; loosely related to settlement, distant from local healthcare service, primary education facilities, limited scope for open space provision, limited leisure and cultural opportunities, removed from peak time public transport links. Economic – Scores negatively; loosely related to settlement, distant from employment, educational facilities, services / facilities and good transport links. Access to high speed broadband uncertain. Could support local services. Likely to rely on car.

Site Ref	Settlement	Use	SA1	SA2	SA3	SA4	SA5	SA6	SA7	SA8	SA9	SA10	SA11	I SA1	2 SA13	SA14	SA15	SA16	Overall Conclusion
BRI17/1	Briston	Residential		++	-	~	-	-	0		0	~	+	++	0	0	2	-	Overall the site scores as negative  Environmental – Scores negatively; loosely related to settlement (back-land), FZ1, high susceptibility GWF, approximately one third of site susceptible to SWF (CC).  Rural; potential to increase light pollution, potentially significant detrimental impact on landscape. Potential negative biodiversity impact; close proximity CWSs (Mill Lane Meadow & Briston Common), grazing land with mature hedgerow / trees to majority of boundaries, adjacent woodland. Loss of agricultural (1-3) land.  Social – Scores mixed; loosely related to settlement, removed from local healthcare service and peak time public transport links, distant from primary education facilities, limited leisure and cultural opportunities, Likely to rely on car.  Economic – Scores negatively; loosely related to settlement, distant from employment, educational facilities, services / facilities and good transport links. High speed broadband in vicinity. Could support local services. Likely to rely on car.
BR117/2	Briston	Residential		++	-	++	-	-	?		0	~	+	++	0	0	~	-	Overall the site scores as negative  Environmental – Scores negatively; loosely related to settlement (back-land), FZ1, high susceptibility GWF, insignificant area potentially susceptible to SWF (CC). Rural; potential to increase light pollution, potentially significant detrimental impact on landscape. Potential negative biodiversity impact; close proximity CWSs (Briston Common, Mills & Washpit Plantations, Thurning Meadow & Mill Lane Meadow), mostly grazing land with mature hedgerow / trees to majority of boundaries, adjacent woodland. Localised potential to contribute to and / or impact on GI network. Loss of agricultural (1-3) land.  Social – Scores mixed; loosely related to settlement, removed from local healthcare service and peak time public transport links, distant from primary education facilities, limited leisure and cultural opportunities, Likely to rely on car.  Economic – Scores negatively; loosely related to settlement, distant from employment, educational facilities, services / facilities and good transport links. High speed broadband in vicinity. Could support local services. Likely to rely on car.
BRI17/3	Briston	Residential		++	-	**	2	-	0		0	~	+	++	0	-	~	-	Overall the site scores as negative Environmental – Scores negatively; loosely related to settlement, FZ1, high susceptibility GWF, not considered at risk of SWF (CC). Rural; potential to increase light pollution, potentially significant detrimental impact on landscape. Potential for remediation of contamination. Potential negative biodiversity impact; immediately adjacent CWS (Briston Common), close proximity CWSs (Mills & Washpit Plantations, Thurning Meadow & Mill Lane Meadow), scrap yard, mature hedgerow / trees around and within site, adjacent woodland. Loss of agricultural (1-3) land.  Social – Scores mixed; loosely related to settlement, removed from local healthcare service and peak time public transport links, distant from primary education facilities, limited leisure and cultural opportunities, Likely to rely on car.  Economic – Scores negatively; loosely related to settlement, distant from employment, educational facilities, services / facilities and good transport links. Potential loss of undesignated employment land (scrap yard). High speed broadband in vicinity. Could support local services. Likely to rely on car.

Site Ref	Settlement	Use	SA1	SA2	SA3	SA4	SA5	SA6	SA7	SA8	SA9	SA10	SA11	SA12	SA13	SA14	SA15	SA16	Overall Conclusion
BRI18	Briston	Residential		++	-	~	-	-	0		0	-	+	++	0	0	-	-	Overall the site scores as negative  Environmental – Scores negatively; remote location, FZ1, moderate to high susceptibility GWF, majority of site potentially susceptible SWF. Rural, potential to increase light pollution, potentially significant detrimental impact on landscape. Potential negative biodiversity impact; close proximity CWSs (Briston Common, Mill Lane Meadow, Mills & Washpit Plantations), arable/grazing, surrounded by mature hedgerow / trees, adjacent woodland. Loss of agricultural (1-3) land.  Social – Scores negatively; remote location, services in adjacent settlement.  Economic – Scores negatively; remote location, distant from employment, educational facilities, services / facilities and good transport links. Access to high speed broadband uncertain. Likely to rely on car.
BRI20	Briston	Residential		++	-	++	-	-	0		0	~	+	++	0	0	~	-	Overall the site scores as negative  Environmental – Scores negatively; loosely related to settlement, FZ1, high susceptibility GWF, not considered at risk of SWF (CC). Rural; potential to increase light pollution, potentially significant detrimental impact on landscape. Potential negative biodiversity impact; close proximity CWSs (Briston Common, Mill Lane Meadow & Thurning Meadow), grazing land, surrounded by mature hedgerow / trees. Loss of agricultural (1-3) land.  Social – Scores mixed; loosely related to settlement, removed from local healthcare service and peak time public transport links, distant from primary education facilities, limited leisure and cultural opportunities, Likely to rely on car.  Economic – Scores negatively; loosely related to settlement, distant from employment, educational facilities, services / facilities and good transport links. High speed broadband in vicinity. Could support local services. Likely to rely on car.
BRI23	Briston	Residential	-	++	-	++	-	-	0		0	~	+	+	0	0	~	-	Overall the site scores as negative  Environmental – Scores negatively; loosely related to settlement, FZ1, high susceptibility GWF, not considered at risk of SWF (CC). Rural; potential to increase light pollution, potentially significant detrimental impact on landscape. Potential negative biodiversity impact; close proximity CWSs (Briston Common, Mill Lane Meadow & Thurning Meadow), surrounded by mature hedgerow / trees. Loss of agricultural (1-3) land.  Social – Scores mixed; loosely related to settlement, removed from local healthcare service and peak time public transport links, distant from primary education facilities, limited scope for open space provision, limited leisure and cultural opportunities, Likely to rely on car.  Economic – Scores negatively; loosely related to settlement, distant from employment, educational facilities, services / facilities and good transport links. High speed broadband in vicinity. Could support local services. Likely to rely on car.

Site Ref	Settlement	Use	SA1	SA2	SA3	SA4	SA5	SA6	SA7	SA8	SA9	SA10	SA11	SA12	SA13	SA14	SA15	SA16	Overall Conclusion
BRI25	Briston	Residential	0	++	+	++	+	?	0	0	0	+	+	+	0	0	+	+	Overall the site scores as negative Environmental – Scores negatively; loosely related to settlement, FZ1, high susceptibility GWF, not considered at risk of SWF (CC). Rural; potential to increase light pollution, potentially significant detrimental impact on landscape. Potential negative biodiversity impact; close proximity CWSs (Briston Common, Mill Lane Meadow & Thurning Meadow), surrounded by mature hedgerow / trees. Loss of agricultural (1-3) land.  Social – Scores mixed; loosely related to settlement, removed from local healthcare service and peak time public transport links, distant from primary education facilities, limited scope for open space provision, limited leisure and cultural opportunities, Likely to rely on car.  Economic – Scores negatively; loosely related to settlement, distant from employment, educational facilities, services / facilities and good transport links. High speed broadband in vicinity. Could support local services. Likely to rely on car.
BRI26	Briston	Residential	0	++	+	++	0	?	0	-	0	+	+	++	0	0	+	0	Overall the site scores as neutral  Environmental – Scores mixed; edge of settlement, FZ1, low susceptibility GWF, part of south east corner potentially susceptible to SWF (CC). Biodiversity impact uncertain; arable land, surrounded by mature hedgerow / trees. Part loss of agricultural (1-3) land.  Social – Scores positively; edge of settlement, access to local healthcare service, primary education facilities, peak time public transport links and limited leisure and cultural opportunities.  Economic – Scores neutral; edge of settlement, some access to employment, educational facilities, transport links and services / facilities. High speed broadband in vicinity. Could support local services. Likely to rely on car.
BRI28	Briston	Residential	-	++	+	++	0	?	0		0	0	+	+	0	0	+	0	Overall the site scores as neutral  Environmental – Scores mixed; edge of settlement, FZ1, low susceptibility GWF, insignificant area potentially susceptible to SWF (CC). Biodiversity impact uncertain; garden land, some mature trees north boundary. Loss of agricultural (1-3) land.  Social – Scores neutral; edge of settlement, access to local healthcare service, primary education facilities, peak time public transport links and limited leisure and cultural opportunities. Limited scope for open space provision.  Economic – Scores neutral; edge of settlement, some access to employment, educational facilities, transport links and services / facilities. High speed broadband in vicinity. Could support local services. Likely to rely on car.

Site Ref	Settlement	Use	SA1	SA2	SA3	SA4	SA5	SA6	SA7	SA8	SA9	SA10	SA11	SA12	SA13	SA14	SA15	SA16	Overall Conclusion
BRI29	Briston	Residential	-	++	+	++	0	?	0	-	-	0	+	++	0	0	+	0	Overall the site scores as neutral  Environmental – Scores mixed; edge of settlement, FZ1, low susceptibility GWF, not considered at risk of SWF (CC). Potential to affect setting CA (Glaven Valley).  Biodiversity impact uncertain; arable land, surrounded by mature hedgerow / trees. Loss of agricultural (1-3) land.  Social – Scores neutral; edge of settlement, access to local healthcare service, primary education facilities, peak time public transport links and limited leisure and cultural opportunities.  Economic – Scores neutral; edge of settlement, some access to employment, educational facilities, transport links and services / facilities. High speed broadband in vicinity. Could support local services. Likely to rely on car.
C07/1	Cromer	Residential	+	++	+	++	+	-	0		0	++	+	++	+	0	++	+	Overall the site scores as negative and positive  Environmental – Scores negatively; edge of settlement, FZ1, low susceptibility GWF, not considered at risk of SWF (CC). Potential for remediation of contamination.  Potential significant detrimental impact on landscape (loss of woodland). Potential negative biodiversity impact; part within AONB, arable / grazing, woodland. No loss of agricultural (1-3) land.  Social – Scores positively; edge of settlement, good access to local healthcare service, education facilities, peak time public transport links, leisure and cultural opportunities.  Economic – Scores positively; edge of settlement, good access to employment, educational facilities, services / facilities, transport links. High speed broadband in vicinity. Town centre easily accessible from the site.
C11	Cromer	Residential	-	++	+	++	0	-	?	-	0	++	+	+	+	0	++	+	Overall the site scores as <b>positive</b> Environmental – Scores neutral; edge of settlement, FZ1, low susceptibility GWF, small area potentially susceptible to SWF (CC). Potential negative biodiversity impact; within AONB, close proximity CWSs (Cromer Old Cemetery, Hall Wood), grass, scrub, mature trees. Localised potential to contribute to and / or impact on GI network. Loss of agricultural (1-3) land.  Social – Scores positively; edge of settlement, good access to local healthcare service, peak time public transport links, leisure and cultural opportunities, access to education facilities. Limited scope for open space provision.  Economic – Scores positively; edge of settlement, good access to employment, services / facilities, transport links, access to educational facilities. High speed broadband in vicinity. Town centre easily accessible from the site.

Site Ref	Settlement	Use	SA1	SA2	SA3	SA4	SA5	SA6	SA7	SA8	SA9	SA10	SA11	SA12	SA13	SA14	SA15	SA16	Overall Conclusion
C15/1	Cromer	Residential	+	++	+	++	0	-	0		-	++	+	++	+	0	++	+	Overall the site scores as negative  Environmental – Scores negatively; edge of settlement, part PDL, FZ1, low susceptibility GWF, not considered at risk of SWF (CC). Potential significant detrimental impact on landscape (loss of woodland). Potential to affect setting of Grade II Listed Building (Cromer Lighthouse). Potential negative biodiversity impact; part within AONB, close proximity CWS (Happy Valley), SAC & SSSI (Overstrand Cliffs), mostly woodland (subject to TPO). No loss of agricultural (1-3) land.  Social – Scores positively; edge of settlement, good access to local healthcare service, education facilities, peak time public transport links, leisure and cultural opportunities.  Economic – Scores positively; edge of settlement, good access to employment, educational facilities, services / facilities, transport links. High speed broadband in vicinity. Town centre easily accessible from the site.
C18	Cromer	Residential	-	++	+	++	0	-	0	-	0	+	+	++	+	0	++	+	Overall the site scores as <b>positive</b> Environmental – Scores neutral; edge of settlement, FZ1, low susceptibility GWF, not considered at risk of SWF (CC). Potential negative biodiversity impact; within AONB, arable, mature trees / hedgerow to boundaries, adjacent woodland. Loss of agricultural (1-3) land.  Social – Scores positively; edge of settlement, good access to education facilities, peak time public transport links, access to local healthcare service, leisure and cultural opportunities.  Economic – Scores positively; edge of settlement, good access to educational facilities, transport links, access to employment, services / facilities. High speed broadband in vicinity. Town centre accessible from the site.
C19	Cromer	Residential	-	++	+	++	0	-	?	-	0	+	+	++	+	0	++	+	Overall the site scores as <b>positive</b> Environmental – Scores neutral; edge of settlement, FZ1, low susceptibility GWF, not considered at risk of SWF (CC). Potential negative biodiversity impact; within AONB, arable, mature trees / hedgerow to boundaries, adjacent woodland. Localised potential to contribute to and / or impact on GI network. Loss of agricultural (1-3) land.  Social – Scores positively; edge of settlement, good access to education facilities, peak time public transport links, access to local healthcare service, leisure and cultural opportunities.  Economic – Scores positively; edge of settlement, good access to educational facilities, transport links, access to employment, services / facilities. Access to high speed broadband uncertain. Town centre accessible from the site.

Site Ref	Settlement	Use	SA1	SA2	SA3	SA4	SA5	SA6	SA7	SA8	SA9	SA10	SA11	SA12	SA13	SA14	SA15	SA16	Overall Conclusion
C19/1	Cromer	Residential	-	++	+	++	0	-	?	-	0	+	+	++	+	0	++	+	Overall the site scores as <b>positive</b> Environmental – Scores neutral; edge of settlement, FZ1, low susceptibility GWF, not considered at risk of SWF (CC). Potential negative biodiversity impact; within AONB, arable, mature trees / hedgerow to boundaries, adjacent woodland. Localised potential to contribute to and / or impact on GI network. Loss of agricultural (1-3) land.  Social – Scores positively; edge of settlement, good access to education facilities, peak time public transport links, access to local healthcare service, leisure and cultural opportunities.  Economic – Scores positively; edge of settlement, good access to educational facilities, transport links, access to employment, services / facilities. Access to high speed broadband uncertain. Town centre accessible from the site.
C23	Cromer	Residential	+	++	+	++	~	-	?	0	0	~	+	++	+	0	++	++	Overall the site scores as neutral  Environmental – Scores positively; within settlement, FZ1, low susceptibility GWF, not considered at risk of SWF (CC). Potential negative biodiversity impact; close proximity AONB, CWSs (Cromer Old Cemetery, Cromer Sea front, Hall Wood), scrub, mature trees. Localised potential to contribute to and / or impact on GI network. Would utilise mostly non-agricultural grade land.  Social – Scores mixed; within settlement, good access to local healthcare service, peak time public transport links, leisure and cultural opportunities, access to education facilities. Would result in loss of designated open land area.  Economic – Scores positively; within settlement, good access to employment, services / facilities, transport links, access to educational facilities. High speed broadband in vicinity. Town centre easily accessible from the site.
C24	Cromer	Residential	-	++	+	++	0	-	0	-	-	+	+	++	+	0	++	+	Overall the site scores as negative and positive  Environmental – Scores negatively; edge of settlement, FZ1, low susceptibility GWF, not considered at risk of SWF (CC). Potential detrimental impact on landscape.  Potential detrimental impact on ungraded Historic Park and Garden (Cromer Hall).  Potential negative biodiversity impact; within AONB, close proximity CWSs (Greens Common, Hall Wood), arable with mature trees / hedgerow to some boundaries. Loss of agricultural (1-3) land.  Social – Scores positively; edge of settlement, good access to peak time public transport links, leisure and cultural opportunities, access to local healthcare service, education facilities.  Economic – Scores positively; edge of settlement, good access to employment, services / facilities, transport links, access to educational facilities. High speed broadband in vicinity. Town centre easily accessible from the site.

Site Ref	Settlement	Use	SA1	SA2	SA3	SA4	SA5	SA6	SA7	SA8	SA9	SA10	SA11	SA12	SA13	SA14	SA15	SA16	Overall Conclusion
C25	Cromer	Residential		++	+	++	-	-	?	-	-	~	+	+	+	0	++	+	Overall the site scores as negative  Environmental – Scores negatively; loosely related to settlement, FZ1, low susceptibility GWF, not considered at risk of SWF (CC). Potential to affect setting of Grade II Listed Building (Pine Tree Farmhouse). Potential negative biodiversity impact; within AONB, grazing, part of boundary comprised of mature hedgerow / trees. Localised potential to contribute to and / or impact on GI network. Loss of agricultural (1-3) land.  Social – Scores mixed; loosely related to settlement, good access to local healthcare service, education facilities, peak time public transport links, access to leisure and cultural opportunities. Limited scope for open space provision.  Economic – Scores positively; good access to educational facilities, transport links, access to employment, services / facilities. High speed broadband in vicinity. Town centre accessible from the site.
C26/1	Cromer	Residential	+	++	-	~	~	-	0	0	-	~	+	***	++	0	***	++	Overall the site scores as <b>negative and positive</b> Environmental – Scores mixed; within settlement, FZ1, low susceptibility GWF, majority of site potentially susceptible to SWF (CC). Potential to affect setting of Grade II Listed Building (Sutherland House) and CA. Potential negative biodiversity impact; close proximity AONB, CWSs (Cromer Sea Front, East Wood), SAC, SSSI & local geodiversity site (Overstrand Cliffs), sports field, mature trees to majority of boundary. No loss of agricultural (1-3) land.  Social – Scores mixed; within settlement, good access to local healthcare service, education facilities, peak time public transport links, leisure and cultural opportunities. Would result in loss of designated open land area.  Economic – Scores positively; within settlement, good access to employment, educational facilities, transport links, services / facilities. High speed broadband in vicinity. Town centre easily accessible from the site.
C27	Cromer	Residential	-	++	+	++	-	-	?		0	+	+	++	+	0	++	+	Overall the site scores as negative  Environmental – Scores negatively; edge of settlement, FZ1, low susceptibility GWF, insignificant area potentially susceptible to SWF (CC). Prominent position, removed from residential development, potential to increase light pollution, potential detrimental impact on landscape. Potential negative biodiversity impact; within AONB, close proximity CWSs (Greens Common, Hall Wood, Cromer Old Cemetery), arable, surrounded by mature hedgerow / trees. Localised potential to contribute to and / or impact on GI network. Loss of agricultural (1-3) land.  Social – Scores positively; edge of settlement, good access to peak time public transport links, access to local healthcare service, leisure and cultural opportunities, education facilities.  Economic – Scores positively; edge of settlement, good access to employment, services / facilities, transport links, access to educational facilities. High speed broadband in vicinity. Town centre easily accessible from the site.

Site Ref	Settlement	Use	SA1	SA2	SA3	SA4	SA5	SA6	SA7	SA8	SA9	SA10	SA11	SA12	SA13	SA14	SA15	SA16	Overall Conclusion
C28	Cromer	Residential		++	+	++	-		0		0	+	+	++	+	0	++	+	Overall the site scores as negative  Environmental – Scores negatively; loosely related to settlement, FZ1, low susceptibility GWF, not considered at risk of SWF (CC). Rural; potential to increase light pollution, likely significant detrimental impact on landscape. Potential negative biodiversity impact; within AONB, arable, mature hedgerow / trees to part of boundary, adjacent small woodland. Loss of agricultural (1-3) land.  Social – Scores positively; loosely related to settlement, good access to peak time public transport links, access to local healthcare service, leisure and cultural opportunities, education facilities.  Economic – Scores positively; loosely related to settlement, good access to educational facilities, transport links, access to employment, services / facilities.  Access to high speed broadband uncertain. Town centre accessible from the site.
C30/1	Cromer	Residential	+	++	~	~	~		0	0	0	~	+	++	++	0	++	++	Overall the site scores as <b>negative and positive</b> Environmental – Scores mixed; within settlement, FZ1, low susceptibility GWF, approximately third of site potentially susceptible to SWF (CC). Potential negative biodiversity impact; close proximity AONB, CWSs (Cromer Sea Front, East Wood), SAC, SSSI & local geodiversity site (Overstrand Cliffs), sports field, mature trees adjacent site. No loss of agricultural (1-3) land.  Social – Scores mixed; within settlement, good access to local healthcare service, education facilities, peak time public transport links, leisure and cultural opportunities. Would result in loss of designated open land area.  Economic – Scores positively; within settlement, good access to employment, educational facilities, transport links, services / facilities. High speed broadband in vicinity. Town centre easily accessible from the site.
C32	Cromer	Residential	+	++	+	++	~		0		0	~	+	++	++	0	++	++	Overall the site scores as <b>negative and positive</b> Environmental – Scores mixed; within settlement, FZ1, low susceptibility GWF not considered at risk of SWF (CC). Likely significant detrimental impact on townscape (loss of woodland). Potential negative biodiversity impact; close proximity AONB, CWS (East Wood), woodland (subject to TPO). No loss of agricultural (1-3) land.  Social – Scores mixed; within settlement, good access to local healthcare service, education facilities, peak time public transport links, leisure and cultural opportunities. Would result in loss of open land area (woodland).  Economic – Scores positively; within settlement, good access to employment, educational facilities, transport links, services / facilities. High speed broadband in vicinity. Town centre easily accessible from the site.

Site Ref	Settlement	Use	SA1	SA2	SA3	SA4	SA5	SA6	SA7	SA8	SA9	SA10	SA11	SA12	SA13	SA14	SA15	SA16	Overall Conclusion
C33	Cromer	Residential		++	+	++	-	-	0		0	+	+	++	+	0	++	+	Overall the site scores as <b>negative</b> Environmental – Scores negatively; loosely related to settlement, FZ1, low susceptibility GWF, not considered at risk of SWF (CC). Rural; potential to increase light pollution, likely significant detrimental impact on landscape. Potential negative biodiversity impact; within AONB, grass, scrub, within woodland. Loss of agricultural (1-3) land.  Social – Scores positively; loosely related to settlement, good access local healthcare service, education facilities, peak time public transport links, leisure and cultural opportunities.  Economic – Scores positively; loosely related to settlement, good access to educational facilities, transport links, services / facilities, access to employment. High speed broadband in vicinity. Town centre easily accessible from the site.
C34	Cromer	Residential	**	++	+	++	+	-	0	+	0	++	+	++	+	0	++		Overall the site scores as <b>positive</b> Environmental – Scores positively; within settlement, PDL, FZ1, low susceptibility GWF, insignificant area potentially susceptible to SWF (CC). Potential for enhancement of townscape. Potential for remediation of contamination. Potential negative biodiversity impact; close proximity AONB, CWSs (Cromer Sea Front, Cromer Old Cemetery), PDL. No loss of agricultural (1-3) land.  Social – Scores positively; within settlement, good access to local healthcare service, peak time public transport links, leisure and cultural opportunities, access to education facilities.  Economic – Scores positively; within settlement, good access to employment, services / facilities, transport links, access to educational facilities. High speed broadband in vicinity. Town centre easily accessible from the site.
C36	Cromer	Residential		++	+	++	_	-	0		-	+	+	++	+	0	++		Overall the site scores as negative  Environmental – Scores negatively; loosely related to settlement, FZ1, low susceptibility GWF, not considered at risk of SWF (CC). Rural; potential to increase light pollution, likely significant detrimental impact on landscape. Potential to affect setting of Grade II Listed Building (Pine Tree Farmhouse). Potential negative biodiversity impact; within AONB, arable, mature hedgerow / trees to majority of boundaries. Loss of agricultural (1-3) land.  Social – Scores positively; loosely related to settlement, good access to local healthcare service, peak time public transport links, education facilities, access to leisure and cultural opportunities.  Economic – Scores positively; loosely related to settlement, good access to educational facilities, transport links, access to employment, services / facilities. High speed broadband in vicinity. Town centre accessible from the site.

Site Ref	Settlement	Use	SA1	SA2	SA3	SA4	SA5	SA6	SA7	SA8	SA9	SA10	SA1	1 SA1	L2 SA1	3 SA	14	SA15	SA16	Overall Conclusion
FLB02	Cromer	Residential		++	+	++	-	-	0		0	-	+	++	0	0	-	-	~	Overall the site scores as <b>negative</b> Environmental – Scores negatively; remote from settlement, FZ1, low susceptibility GWF, not considered at risk of SWF (CC). Rural; potential to increase light pollution, likely significant detrimental impact on landscape. Potential negative biodiversity impact; within AONB, arable / grazing, mature hedgerow / trees to boundary, close to woodland. Loss of agricultural (1-3) land.  Social – Scores negatively; remote from settlement / rural location, services in adjacent settlement.  Economic – Scores mixed; remote from settlement, likely to rely on car to access employment, educational facilities and services / facilities and town centre (adjacent settlement). Access to high speed broadband uncertain. Likely to rely on car.
C39	Cromer	Residential		++	~	~	-	-		-	-	+	+	++	++	0		++	0	Overall the site scores as <b>negative</b> Environmental – Scores negatively; loosely related to settlement, FZ1, low susceptibility GWF, small area potentially susceptible to SWF (CC). Rural; potential to increase light pollution, likely detrimental impact on landscape. Potential detrimental impact on ungraded Historic Park and Garden (Cromer Hall) and setting of Grade II Listed Building (South Lodge). Potential negative biodiversity impact; adjacent AONB, close proximity CWS (East Wood), arable land, surrounded by mature hedgerow / trees, close to woodland. Localised potential to contribute to and / or impact on GI network. Loss of agricultural (1-3) land.  Social – Scores mixed; loosely related to settlement, good access to local healthcare service, education facilities, access to peak time public transport links, leisure and cultural opportunities. Likely to rely on car.  Economic – Scores neutral; loosely related to settlement, good access to educational facilities, access to employment, services / facilities, transport links. Access to high speed broadband uncertain. Town centre accessible from the site.
C40	Cromer	Residential	0	++	~	~	2	-	?	0	-	~	+	++	++	0	-	++	++	Overall the site scores as negative and positive  Environmental – Scores negatively; within settlement, FZ1, low susceptibility GWF, approximately one third of site potentially susceptible to SWF (CC). Potential detrimental impact on ungraded Historic Park and Garden (Cromer Hall). Potential negative biodiversity impact; adjacent CWSs (East Wood, Hall Wood), close proximity AONB, CWSs (Cromer Old Cemetery, Cromer Sea Front), golf course / skate park with mature woodland to south. Localised potential to contribute to and / or impact on GI network. Loss of agricultural (1-3) land.  Social – Scores mixed; within settlement, good access to local healthcare service, education facilities, peak time public transport links, leisure and cultural opportunities. Would result in loss of designated open land area.  Economic – Scores positively; within settlement, good access to employment, educational facilities, services / facilities, transport links. High speed broadband in vicinity. Town centre easily accessible from the site.

Site Ref	Settlement	Use	SA1	SA2	SA3	SA4	SA5	SA6	SA7	SA8	SA9	SA10	SA11	SA12	SA13	SA14	SA15	SA16	Overall Conclusion
C41	Cromer	Residential	-	++	+	++	-		?	~		~	+	++	+	0	~	~	Overall the site scores as negative  Environmental – Scores negatively; parts of site considered edge of settlement and parts loosely related to settlement, FZ1, low susceptibility GWF, not considered at risk of SWF (CC). Scale of site and locations; potential to increase light pollution, potential for significant detrimental landscape impact but potential for significant landscaping mitigation and cohesive design / master planning. Potential negative biodiversity impact; all of site within AONB, arable mostly surrounded by mature hedgerow / trees, adjacent small woodland. Potential to impact setting of Grade II Listed Building (Pine Tree Farmhouse). Localised potential to contribute to and / or impact on GI network. Loss of agricultural (1-3) land.  Social – Scores mixed; parts of site considered edge of settlement and parts loosely related to settlement, access to local healthcare service, peak time public transport links, education facilities, leisure and cultural opportunities within the settlement but beyond walking distance and parts of the site are considered removed from this service. Likely to use car to access services and facilities. Could provide significant public open space.  Economic – Scores mixed; parts of site considered edge of settlement and parts loosely related to settlement. Likely to rely on car to access employment, educational facilities, transport links, services / facilities and town centre. Access to high speed broadband uncertain. Likely to rely on car.
C42	Cromer	Residential		++	+	++	0	-	0	-	0	+	+	++	+	0	++	+	Overall the site scores as <b>negative</b> Environmental – Scores negatively; loosely related to settlement, FZ1, low susceptibility GWF, not considered at risk of SWF (CC). Rural; potential to increase light pollution, likely significant detrimental impact on landscape. Potential negative biodiversity impact; within AONB, arable, mature hedgerow / trees to part of boundary, adjacent small woodland. Loss of agricultural (1-3) land.  Social – Scores positively; loosely related to settlement, good access to peak time public transport links, access to local healthcare service, leisure and cultural opportunities, education facilities.  Economic – Scores positively; loosely related to settlement, good access to educational facilities, transport links, access to employment, services / facilities.  Access to high speed broadband uncertain. Town centre accessible from the site.
C42/1	Cromer	Residential		++	+	++	-	-	0		0	+	+	++	+	0	++	+	Overall the site scores as <b>negative</b> Environmental – Scores negatively; loosely related to settlement, FZ1, low susceptibility GWF, not considered at risk of SWF (CC). Rural; potential to increase light pollution, likely significant detrimental impact on landscape. Potential negative biodiversity impact; within AONB, arable, mature hedgerow / trees to part of boundary, adjacent small woodland. Loss of agricultural (1-3) land.  Social – Scores positively; loosely related to settlement, good access to peak time public transport links, access to local healthcare service, leisure and cultural opportunities, education facilities.  Economic – Scores positively; loosely related to settlement, good access to educational facilities, transport links, access to employment, services / facilities. Access to high speed broadband uncertain. Town centre accessible from the site.

Site Ref	Settlement	Use	SA1	SA2	SA3	SA4	SA5	SA6	SA7	SA8	SA9	SA10	SA11	SA12	SA13	SA14	SA15	SA16	Overall Conclusion
C42/2	Cromer	Residential		++	+	++	-	-	0		0	-	+	++	0	0	-	~	Overall the site scores as <b>negatively Environmental</b> – Scores negatively; loosely related to settlement, FZ1, low susceptibility GWF, not considered at risk of SWF (CC). Rural; potential to increase light pollution, likely significant detrimental impact on landscape. Potential negative biodiversity impact; within AONB, arable, mature hedgerow / trees to parts of boundary. Loss of agricultural (1-3) land. <b>Social</b> – Scores negatively; loosely related to settlement, services in adjacent settlement (some within 2km of site). <b>Economic</b> – Scores mixed; loosely related to settlement, access to educational facilities, likely to rely on car to access employment, services / facilities and town centre (adjacent settlement). Access to high speed broadband uncertain. Likely to rely on car.
C43	Cromer	Residential		++	+	++	0	-	+	-	-	+	+	++	+	0	++	+	Overall the site scores as negative Environmental – Scores negatively; loosely related to settlement, FZ1, low susceptibility GWF, not considered at risk of SWF (CC). Rural; potential to increase light pollution, likely significant detrimental impact on landscape. Potential to affect setting of Grade II Listed Building (Pine Tree Farmhouse). Potential negative biodiversity impact; within AONB, arable, mature hedgerow / trees to parts of boundary. Localised potential to contribute to GI network. Loss of agricultural (1-3) land.  Social – Scores positively; loosely related to settlement, good access to peak time public transport links, education facilities, access to local healthcare service, leisure and cultural opportunities.  Economic – Scores positively; loosely related to settlement, good access to educational facilities, transport links, access to employment, services / facilities. High speed broadband in vicinity. Town centre accessible from the site.
C43/1	Cromer	Residential		++	+	++	-	-	0		0	-	+	++	0	0	-	~	Overall the site scores as negative  Environmental – Scores negatively; remote from settlement, FZ1, low susceptibility GWF, not considered at risk of SWF (CC). Rural; potential to increase light pollution, likely significant detrimental impact on landscape. Potential negative biodiversity impact; within AONB, arable, mature hedgerow / trees to parts of boundary. Loss of agricultural (1-3) land.  Social – Scores negatively; remote from settlement, services in adjacent settlement (some within 2km of site).  Economic – Scores mixed; remote from settlement, access to educational facilities, likely to rely on car to access employment, services / facilities and town centre (adjacent settlement). Access to high speed broadband uncertain. Likely to rely on car.

Site Ref	Settlement	Use	SA1	SA2	SA3	SA4	SA5	SA6	SA7	SA8	SA9	SA10	SA11	SA12	SA13	SA14	SA15	SA16	Overall Conclusion
C43/2	Cromer	Residential		++	+	**	-	-	+		-	+	+	++	+	0	++	+	Overall the site scores as negative Environmental – Scores negatively; loosely related to settlement, FZ1, low susceptibility GWF, not considered at risk of SWF (CC). Rural; potential to increase light pollution, likely significant detrimental impact on landscape. Potential to affect setting of Grade II Listed Building (Pine Tree Farmhouse). Potential negative biodiversity impact; within AONB, arable, mature hedgerow / trees to parts of boundary. Localised potential to contribute to GI network. Loss of agricultural (1-3) land.  Social – Scores positively; loosely related to settlement, good access to peak time public transport links, education facilities, access to local healthcare service, leisure and cultural opportunities. Economic – Scores positively; loosely related to settlement, good access to educational facilities, transport links, access to employment, services / facilities. High speed broadband in vicinity. Town centre accessible from the site.
C44	Cromer	Residential	-	++	+	++	0	-	ŗ	-	0	+	+	***	+	0	**	+	Overall the site scores as <b>positive</b> Environmental – Scores neutral; edge of settlement, FZ1, low susceptibility GWF, not considered at risk of SWF (CC). Potential negative biodiversity impact; within AONB, arable, mature trees / hedgerow to boundaries, adjacent woodland. Localised potential to contribute to and / or impact on GI network. Loss of agricultural (1-3) land.  Social – Scores positively; edge of settlement, good access to education facilities, peak time public transport links, access to local healthcare service, leisure and cultural opportunities.  Economic – Scores positively; edge of settlement, good access to educational facilities, transport links, access to employment, services / facilities. Access to high speed broadband uncertain. Town centre accessible from the site.
NOR08	Cromer	Residential		++	+	++	-	-	0	-	-	~	+	+	+	0	++	+	Overall the site scores as negative Environmental – Scores negatively; loosely related to settlement, FZ1, low susceptibility GWF, not considered at risk of SWF (CC). Rural; potential to increase light pollution, likely detrimental impact on landscape. Potential to affect setting of Grade II Listed Building (Pine Tree Farmhouse). Potential negative biodiversity impact; within AONB, arable, pond. Loss of agricultural (1-3) land. Social – Scores mixed; loosely related to settlement, good access to local healthcare service, education facilities, peak time public transport links, access to leisure and cultural opportunities. Limited scope for open space provision. Economic – Scores positively; loosely related to settlement, good access to educational facilities, transport links, access to employment, services / facilities. High speed broadband in vicinity. Town centre accessible from the site.

Site Ref	Settlement	Use	SA1	SA2	SA3	SA4	SA5	SA6	SA7	SA8	SA9	SA10	SA11	SA12	SA13	SA14	SA15	SA16	Overall Conclusion
RUN07	Cromer	Residential		++	+	++	-	-	0	-	0	-	+	++	0	0	++	0	Overall the site scores as negative  Environmental – Scores negatively; loosely related to settlement, FZ1, low susceptibility GWF, not considered at risk of SWF (CC). Rural; potential to increase light pollution, likely significant detrimental impact on landscape. Potential negative biodiversity impact; close proximity AONB, CWS (Cromer Sea Front), SSSI & local geodiversity site (East Runton Cliffs), grassland, surrounded by mature hedgerow / trees. Loss of agricultural (1-3) land.  Social – Scores negatively; loosely related to settlement, services in adjacent settlement.  Economic – Scores neutral; loosely related to settlement, good access to employment, access to educational facilities, transport links, services / facilities. High speed broadband in vicinity. Town centre accessible from the site. Likely to rely on car.
F01/A	Fakenham	Residential	-	++	+	++	+	?	+	-	0	++	+	++	++	0	++	+	Overall the site scores as <b>positive</b> Environmental – Scores positively; edge of settlement, FZ1, low susceptibility GWF, insignificant areas potentially susceptible to SWF (CC). Potential for remediation of contamination. Biodiversity impact uncertain; arable land, mature hedgerow / trees to some boundaries, pond. Localised potential to contribute to GI network. Part agricultural (1-3) land.  Social – Scores positively; edge of settlement with good access to peak time public transport links, local healthcare service, education facilities, leisure and cultural opportunities. Could provide significant public open space.  Economic – Scores positively; edge of settlement, good access to employment, educational facilities, transport links and services / facilities. High speed broadband in vicinity. Town centre accessible from the site.
F01/2	Fakenham	Residential	-	++	+	++	+	?	+	-	0	++	+	++	++	0	++		Overall the site scores as <b>positive</b> Environmental – Scores positively; edge of settlement, FZ1, low susceptibility GWF, insignificant areas potentially susceptible to SWF (CC). Potential for remediation of contamination. Biodiversity impact uncertain; arable land, parts of boundary comprised of mature hedgerow / trees. Localised potential to contribute to GI network. Part agricultural (1-3) land. <b>Social</b> – Scores positively; edge of settlement with good access to peak time public transport links, local healthcare service, education facilities, leisure and cultural opportunities. <b>Economic</b> – Scores positively; edge of settlement, good access to employment, educational facilities, transport links and services / facilities. High speed broadband in vicinity. Town centre accessible from the site.

Site Ref	Settlement	Use	SA1	SA2	SA3	SA4	SA5	SA6	SA7	SA8	SA9	SA10	SA11	SA12	SA13	SA14	SA15	SA16	Overall Conclusion
F01/3	Fakenham	Residential	-	++	+	++	0	?	?	-	0	++	+	++	++	0	++	+	Overall the site scores as <b>positive</b> Environmental – Scores positively; edge of settlement, FZ1, low susceptibility GWF, insignificant areas potentially susceptible to SWF (CC). Biodiversity impact uncertain; arable land, surrounded by mature hedgerow / trees. Localised potential to contribute to and / or impact on GI network. Part agricultural (1-3) land.  Social – Scores positively; edge of settlement with good access to peak time public transport links, local healthcare service, education facilities, leisure and cultural opportunities.  Economic – Scores positively; edge of settlement, good access to employment, educational facilities, transport links and services / facilities. High speed broadband in vicinity. Town centre accessible from the site.
F01/4	Fakenham	Residential		++	+	++	-	?	0		0	0	+	++	0	0	0	0	Overall the site scores as <b>negative Environmental</b> – Scores negatively; loosely related to settlement, FZ1, low susceptibility GWF, not considered at risk of SWF (CC). Rural; potential to increase light pollution, potentially significant detrimental impact on landscape. Biodiversity impact uncertain; arable land, surrounded by mature hedgerow / trees. Loss of agricultural (1-3) land. <b>Social</b> – Scores neutral; loosely related to settlement with access to peak time public transport links, local healthcare service, education facilities, leisure and cultural opportunities. Likely to rely on car. <b>Economic</b> – Scores neutral; loosely related to settlement, access to employment, educational facilities, transport links and services / facilities, High speed broadband in vicinity. Town centre accessible from the site. Likely to rely on car.
F02	Fakenham	Residential	-	++	2	2	0	?	0	-	0	+	+	++	0	0	++	0	Overall the site scores as neutral  Environmental – Scores mixed; edge of settlement, FZ1, low susceptibility GWF, approximately one third of site susceptible to SWF (CC). Biodiversity impact uncertain; arable land, surrounded by mature hedgerow / trees. Loss of agricultural (1-3) land.  Social – Scores positively; edge of settlement but disconnected, access to local healthcare service, education facilities, peak time public transport links and leisure and cultural opportunities.  Economic – Scores neutral; edge of settlement but disconnected, access to employment, educational facilities, transport links and services / facilities. High speed broadband in vicinity. Town centre accessible from the site. Likely to rely on car.

Site Ref	Settlement	Use	SA1	SA2	SA3	SA4	SA5	SA6	SA7	SA8	SA9	SA10	SA11	SA12	SA13	SA14	SA15	SA16	Overall Conclusion
F04	Fakenham	Residential	+	++	~	~	0	-	0	-	0	++	+	++	++	0	++	+	Overall the site scores as <b>negative and positive Environmental</b> – Scores negatively; edge of settlement, approximately 3/4 site within FZ2, south boundary adjacent FZ3a & FZ3b, low to moderate susceptibility GWF, approximately 1/3 of site potentially susceptible to SWF (CC). Potential negative biodiversity impact; immediately adjacent SAC and SSSI (River Wensum), close proximity to CWSs (adj. Fakenham Sewage Works & Land West of Oak Street, Fakenham), informal car park, grassed with mature hedgerow and trees to some boundaries. No loss of agricultural (1-3) land. <b>Social</b> – Scores positively; edge of settlement, good access to peak time public transport links, local healthcare service, education facilities, leisure and cultural opportunities. <b>Economic</b> – Scores positively; edge of settlement, good access to employment, educational facilities, transport links and services / facilities. High speed broadband in vicinity. Town centre easily accessible from the site.
F05	Fakenham	Residential	++	++	+	++	+	+	0	+	0	++	+	++	++	0	++	**	Overall the site scores as <b>positive</b> Environmental – Scores positively; within settlement, PDL, FZ1, low susceptibility GWF, insignificant area potentially susceptible to SWF (CC). Potential for remediation of contamination (PDL). Potential townscape enhancement. Limited biodiversity impact; PDL mature trees / hedgerow to parts of boundary. No loss of agricultural (1- 3) land.  Social – Scores positively; within settlement, good access to peak time public transport links, local healthcare service, education facilities, leisure and cultural opportunities.  Economic – Scores positively; within settlement, good access to employment, educational facilities, transport links and services / facilities. High speed broadband in vicinity. Town centre easily accessible from the site.
F06/1	Fakenham	Residential	+	++	-	~	+	?	0		0	~	+	+	+	0	++	0	Overall the site scores as <b>negative and positive Environmental</b> – Scores mixed; within settlement, FZ1, low to moderate susceptibility GWF, potentially susceptible to SWF (CC). Potential for remediation of contamination. Potential significant detrimental impact on townscape. Biodiversity impact uncertain; disused railway, mature trees cover site. No loss of agricultural (1-3) land. <b>Social</b> – Scores mixed; within settlement, good access to local healthcare service, education facilities, peak time public transport links, leisure and cultural opportunities (no obvious physical access to site). Would result in loss of designated open land area. <b>Economic</b> – Scores neutral; within settlement good access to employment, transport links, services / facilities, access to educational facilities (no obvious physical access to site). No access and no current plans for access to high speed broadband in vicinity. Town centre easily accessible from the site.

Site Ref	Settlement	Use	SA1	SA2	SA3	SA4	SA5	SA6	SA7	SA8	SA9	SA10	SA11	SA12	SA13	SA14	SA15	SA16	Overall Conclusion
F07	Fakenham	Residential	-	++	~	~	+	?	+	-	-	+	+	++	+	0	++	+	Overall the site scores as <b>positive</b>
																			Environmental – Scores mixed; edge of settlement, FZ1, low susceptibility GWF, some small areas potentially susceptible to SWF (CC). Potential for remediation of contamination. Potential to affect setting of Grade II listed building (Heath Farmhouse). Biodiversity impact uncertain; arable land, mature hedgerow / trees around and within site. Localised potential to contribute to GI network. Part agricultural (1-3) land.  Social – Scores positively; edge of settlement, good access to peak time public transport links & local healthcare service, access to education facilities, leisure and cultural opportunities. Could provide significant public open space.  Economic – Scores positively; edge of settlement, good access to employment & transport links, access to educational facilities & services / facilities. High speed broadband in vicinity. Town centre accessible from the site.
F08	Fakenham	Residential	+	++	+	+	0	-	0	-	0	+	+	+	++	0	***	+	Overall the site scores as neutral  Environmental – Scores mixed; edge of settlement, PDL, approximately 1/3 within FZ2, low to moderate susceptibility GWF, insignificant area potentially susceptible to SWF (CC). Potential negative biodiversity impact; immediately adjacent CWS (Land West of Oak Street), close proximity to CWS (Fakenham & Sculthorpe Moor and Meadows), SAC and SSSI (River Wensum), existing housing, mature trees to parts of boundary. No loss of agricultural (1-3) land.  Social – Scores positively; edge of settlement, good access to education facilities, peak time public transport links, leisure and cultural opportunities and access to local healthcare service. Limited scope for open space provision.  Economic – Scores positively; edge of settlement, good access to employment, educational facilities, transport links and services / facilities. High speed broadband in vicinity. Town centre easily accessible from the site.
F11	Fakenham	Residential	++	++	-	2	+	+	0	0	0	++	+	++	++	-	++	++	Overall the site scores as <b>positive</b> Environmental – Scores positively; within settlement, PDL, FZ1, low to moderate susceptibility GWF, approximately 1/3 of site potentially susceptible to SWF (CC). Potential for remediation of contamination (PDL). Limited biodiversity impact; PDL, limited mature trees / hedgerow to parts of boundary. No loss of agricultural (1-3) land.  Social – Scores positively; within settlement, good access to local healthcare service, education facilities, peak time public transport links, leisure and cultural opportunities.  Economic – Scores positively; within settlement, good access to employment (but loss of designated employment land), educational facilities, transport links and services / facilities. High speed broadband in vicinity. Town centre easily accessible from the site.

Site Ref	Settlement	Use	SA1	SA2	SA3	SA4	SA5	SA6	SA7	SA8	SA9	SA10	SA11	SA12	SA13	SA14	SA15	SA16	Overall Conclusion
F12	Fakenham	Residential	+	++	~	~	+	?	0	0	0	++	+	++	++	-	++	++	Overall the site scores as <b>positive</b> Environmental – Scores positively; within settlement, not PDL, FZ1, low to moderate susceptibility GWF, approximately 1/6 of site potentially susceptible to SWF (CC). Biodiversity impact uncertain; grass and scrub with mature hedgerow to parts of boundary. No loss of agricultural (1-3) land.  Social – Scores positively; within settlement, good access to local healthcare service, education facilities, peak time public transport links, leisure and cultural opportunities.  Economic – Scores positively; within settlement, good access to employment (but loss of designated employment land), educational facilities, transport links and services / facilities. High speed broadband in vicinity. Town centre easily accessible from the site.
F15	Fakenham	Residential	-	++	+	+	-	-	0		0	++	+	++	+	0	**	+	Overall the site scores as <b>negative and positive Environmental</b> – Scores negatively; edge of settlement but more rural, part within FZ2 (adjacent FZ3a & 3b), low to moderate susceptibility GWF, insignificant area potentially susceptible to SWF (CC). Rural; potential to increase light pollution, likely significant detrimental impact on landscape. Potential negative biodiversity impact; close proximity SAC and SSSI (River Wensum), arable land, adjacent woodland. No loss of agricultural (1-3) land. <b>Social</b> – Scores positively; edge of settlement, good access to local healthcare service, peak time public transport links, education facilities, leisure and cultural opportunities (no obvious physical access to site). <b>Economic</b> – Scores positively; edge of settlement, good access to employment & transport links, access to educational facilities & services / facilities (no obvious physical access to site). Access to high speed broadband uncertain. Town centre accessible from the site.
F16	Fakenham	Residential		++	+	++	0	}	0	-	0	0	+	++	+	0	0	?	Overall the site scores as neutral  Environmental – Scores positively; edge of settlement, FZ1, low susceptibility GWF, not considered at risk of SWF (CC). Biodiversity impact uncertain; part playing field, mown grass, mature trees to two boundaries. Loss of agricultural (1-3) land.  Social – Scores neutral; edge of settlement, good access to local healthcare service and peak time public transport links, access to education facilities, leisure and cultural opportunities. Would result in loss of sports facility.  Economic – Scores neutral; edge of settlement, good access to employment, transport links, and some services / facilities. Distant from educational facilities.  Access to high speed broadband uncertain. Town centre distant, likely to rely on car.

Site Ref	Settlement	Use	SA1	SA2	SA3	SA4	SA5	SA6	SA7	SA8	SA9	SA10	SA11	SA12	SA13	SA14	SA15	SA16	Overall Conclusion
F17	Fakenham	Residential	++	++	+	++	+	?	0	+	0	++	+	++	++	0	++	0	Overall the site scores as <b>positive</b> Environmental – Scores positively; within settlement, mostly PDL, FZ1, low to moderate susceptibility GWF, insignificant area potentially susceptible to SWF (CC). Potential for remediation of contamination. Biodiversity impact uncertain; PDL with mature trees to one boundary. No loss of agricultural (1-3) land.  Social – Scores positively; within settlement, good access to local healthcare service, education facilities, peak time public transport links, leisure and cultural opportunities.  Economic – Scores neutral; within settlement, good access to employment (but loss of designated employment land), educational facilities, transport links and services / facilities. No access and no current plans for access to high speed broadband in vicinity. Town centre easily accessible from the site.
F18	Fakenham	Residential		++	+	++	-	?	0		0	~	+	++	+	0	0	0	Overall the site scores as negative and positive  Environmental – Scores negatively; loosely related to settlement, FZ1, low to moderate susceptibility GWF, not considered at risk of SWF (CC). Rural; potential to increase light pollution, likely significant detrimental impact on landscape.  Biodiversity impact uncertain; arable land, mature hedgerow / trees around and within boundaries. Loss of agricultural (1-3) land.  Social – Scores mixed; loosely related to settlement, good access to local healthcare service, removed from educational facilities, peak time public transport links, leisure and cultural opportunities.  Economic – Scores neutral; loosely related to settlement, good access to employment, access to educational facilities, transport links and services / facilities. High speed broadband in vicinity. Town centre accessible from the site. Likely to rely on car.
F19	Fakenham	Residential		++	+	++	-	?	?	-	0	0	+	++	2	0	~	0	Overall the site scores as negative  Environmental – Scores negatively; remote from settlement, FZ1, low to moderate susceptibility GWF, not considered at risk of SWF (CC). Rural; potential to increase light pollution, potential detrimental impact on landscape. Biodiversity impact uncertain; arable land, surrounded by mature hedgerow / trees. Localised potential to contribute to and / or impact on GI network. Loss of agricultural (1-3) land.  Social – Scores neutral; removed from settlement, access to local healthcare service, removed from educational facilities, peak time public transport links, leisure and cultural opportunities. Likely to rely on car.  Economic – Scores mixed; removed from settlement, access to employment, removed from educational facilities, transport links and services / facilities. Access to high speed broadband uncertain. Could support local services. Likely to rely on car.

Site Ref	Settlement	Use	SA1	SA2	SA3	SA4	SA5	SA6	SA7	SA8	SA9	SA10	SA11	SA12	SA13	SA14	SA15	SA16	Overall Conclusion
H0702	Fakenham	Residential	+	++	+	++	~	-	·	0	0	0	+	***	+	0	**	***	Overall the site scores as neutral  Environmental – Scores mixed; within settlement, not PDL, FZ1, low to moderate susceptibility GWF, not considered at risk of SWF (CC). Potential negative biodiversity impact; close proximity to CWS (Starmoor Wood & Plantation), SAC & SSSI (River Wensum), grazing land, mature tress / hedgerow to boundaries. Localised potential to contribute to and / or impact on GI network. No loss of agricultural (1-3) land.  Social – Scores neutral; within settlement, good access to local healthcare service and peak time public transport links, access to education facilities, leisure and cultural opportunities. Would result in loss of designated open land area.  Economic – Scores positively; within settlement, good access to employment, educational facilities, transport links and services / facilities. High speed broadband in vicinity. Town centre easily accessible from the site.
H0705	Fakenham	Residential	+	++	+	++	~	-	+	0	0	+	+	++	++	0	++	++	Overall the site scores as <b>positive</b> Environmental – Scores mixed; within settlement, part PDL, FZ1, low susceptibility GWF, not considered at risk of SWF (CC). Potential to affect Grade II Listed Building (Former Grammar School) and setting and setting of CA. Potential negative biodiversity impact; close proximity CWS (Land West of Oak Street, Fakenham), part PDL, playing fields, mature trees / hedgerow within and to parts of boundary. Localised potential to contribute to GI network. No loss of agricultural (1-3) land.  Social – Scores positively; within settlement, good access to peak time public transport links, local healthcare service, education facilities, leisure and cultural opportunities. Loss of part of designated open land / formal recreation area.  Economic – Scores positively; within settlement, good access to employment, educational facilities, transport links and services / facilities. High speed broadband in vicinity. Town centre easily accessible from the site.
НЕМРОЗ	Fakenham	Residential	++	++	+	+	+		0	+	+	2	+	++	~	-	0	+	Overall the site scores as negative and positive  Environmental – Scores mixed; edge of settlement (small village), PDL, eastern edge of site within FZ2, low to moderate susceptibility GWF, not considered at risk of SWF (CC). Potential for remediation of contamination. Potential for enhancement of settings of CA & Listed Building (Grade II Wensum House). Potential negative biodiversity impact; immediately adjacent CWS (Adj. Fakenham Sewage Works), close proximity CWSs (Land West of Oak Street, Fakenham, Hempton Pools & Hempton Green), SAC & SSSI (River Wensum), PDL. No loss of agricultural (1-3) land.  Social – Scores mixed; edge of settlement (small village), services / facilities / cultural opportunities in adjacent settlement (some within 2km of site).  Economic – Scores mixed; edge of settlement (small village), good access to employment (but loss of undesignated employment land), educational facilities, transport links and services / facilities. High speed broadband in vicinity. Town centre (adjacent settlement) easily accessible from the site.

Site Ref	Settlement	Use	SA1	SA2	SA3	SA4	SA5	SA6	SA7	SA8	SA9	SA10	SA11	SA12	SA13	SA14	SA15	SA16	Overall Conclusion
НЕМРО4	Fakenham	Residential	+	++	+	++	+	-	0	+	+	~	+	+	++	0	0	+	Overall the site scores as <b>negative and positive</b> Environmental – Scores mixed; edge of settlement (small village), FZ1, low to moderate susceptibility GWF, not considered at risk of SWF (CC). Potential for remediation of contamination. Potential for enhancement of settings of CA & Listed Building (Grade II Wensum House). Potential negative biodiversity impact; close proximity CWSs (Adj. Fakenham Sewage Works, Land West of Oak Street, Fakenham, Hempton Pools & Hempton Green), SAC & SSSI (River Wensum), agricultural building, some mature trees. No loss of agricultural (1-3) land.  Social – Scores mixed; edge of settlement (small village), services / facilities / cultural opportunities in adjacent settlement (some within 2km of site).  Economic – Scores positive; edge of settlement (small village), good access to employment, educational facilities, transport links and services / facilities. High speed broadband in vicinity. Town centre (adjacent settlement) easily accessible from the site.
SCU15	Fakenham	Residential		++	+	++	-	-	0		0	+	+	++	+	0	0	0	Overall the site scores as <b>negative and positive Environmental</b> – Scores negatively; loosely related to settlement, FZ1, low susceptibility GWF, not considered at risk of SWF (CC). Rural; potential to increase light pollution, likely significant detrimental impact on landscape. Potential negative biodiversity impact; close proximity CWS (Sculthorpe Moor & Meadows), arable land, mature hedgerow / trees to parts of boundary. Loss of agricultural (1-3) land. <b>Social</b> – Scores positively; loosely related to settlement (separated by bypass), removed from local healthcare service, access to education facilities, peak time public transport links, leisure and cultural opportunities. <b>Economic</b> – Scores neutral; loosely related to settlement, good access to employment, access to educational facilities, transport links and services / facilities. High speed broadband in vicinity. Town centre easily accessible from the site. Likely to rely on car.
SCU16	Fakenham	Residential		++	~	~	-	-	0		0	-	+	++	0	0	-	0	Overall the site scores as <b>negative</b> Environmental – Scores negatively; loosely related to settlement (small village), FZ1, low / low to moderate susceptibility GWF, small area potentially susceptible to SWF (CC). Rural; potential to increase light pollution, likely significant detrimental impact on landscape. Potential negative biodiversity impact; close proximity CWS (Sculthorpe Moor & meadows), arable land, mature hedgerow / trees to parts of boundary. Loss of agricultural (1-3) land.  Social – Scores negatively; loosely related to settlement (small village) / rural location, services in adjacent settlement.  Economic – Scores neutral; likely to rely on car to access employment, educational facilities and services / facilities and town centre (adjacent settlement). High speed broadband in vicinity.

Site Ref	Settlement	Use	SA1	SA2	SA3	SA4	SA5	SA6	SA7	SA8	SA9	SA10	SA11	SA12	SA13	SA14	SA15	SA16	Overall Conclusion
SCU17	Fakenham	Residential	-	++	+	++	-	-	0		0	-	+	++	0	0	0	0	Overall the site scores as <b>negative</b> Environmental – Scores negatively; loosely related to settlement, FZ1, low / low to moderate susceptibility GWF, insignificant area potentially susceptible to SWF (CC). Rural; potential to increase light pollution, likely significant detrimental impact on landscape. Potential negative biodiversity impact; close proximity CWS (Sculthorpe Moor & meadows), SSSI & SAC (River Wensum), arable land, mature hedgerow / trees to parts of boundary. Part loss of agricultural (1-3) land.  Social – Scores negatively; loosely related to settlement (separated by bypass), removed from services.  Economic – Scores neutral; loosely related to settlement, access to employment, educational facilities, transport links and services / facilities. High speed broadband in vicinity. Town centre accessible from the site. Likely to rely on car.
H05	Holt	Residential		++	+	**	-	-	0		-	~	+	++	+	0	~	0	Overall the site scores as negative  Environmental – Scores negatively; loosely related to the settlement, FZ1, low susceptibility GWF, not considered at risk of SWF (CC). Rural; potential to increase light pollution, likely detrimental impact on landscape. Potential to affect setting of CA. Potential negative biodiversity impact; within AONB, close proximity CWSs / ancient woodland (Old Pollards Wood & Pereers Wood), arable with mature trees / hedgerow to some boundaries. Loss of agricultural (1-3) land.  Social – Scores mixed; loosely related to settlement, access to primary education facilities and limited leisure and cultural opportunities, removed from local healthcare service and peak time public transport links. Likely to rely on car.  Economic – Scores mixed; loosely related to settlement, access to employment, educational facilities, services / facilities, transport links. High speed broadband in vicinity. Town centre accessible from the site.
н06	Holt	Residential		++	+	++	-	-	0		-	2	+	++	+	0	~	0	Overall the site scores as negative  Environmental – Scores negatively; loosely related to the settlement, FZ1, low susceptibility GWF, small area potentially susceptible to SWF (CC). Rural; potential to increase light pollution, potential detrimental impact on landscape. Potential to affect setting of CA. Potential negative biodiversity impact; within AONB, adjacent / close proximity CWSs / ancient woodland (Spout Common, Old Pollards Wood & Pereers Wood), arable land & poultry farm, mature trees to some boundaries. Loss of agricultural (1-3) land.  Social – Scores mixed; loosely related to settlement, access to primary education facilities and limited leisure and cultural opportunities, removed from local healthcare service and peak time public transport links. Likely to rely on car.  Economic – Scores mixed; loosely related to settlement, access to employment, educational facilities, services / facilities, transport links. High speed broadband in vicinity. Town centre accessible from the site.

Site Ref	Settlement	Use	SA1	SA2	SA3	SA4	SA5	SA6	SA7	SA8	SA9	SA10	SA11	SA12	SA13	SA14	SA15	SA16	Overall Conclusion
H07	Holt	Residential	-	++	~	~	0	-	?		-	+	+	++	+	0	++	+	Overall the site scores as negative and positive  Environmental – Scores negatively; edge of settlement, FZ1, low susceptibility GWF, access to site and insignificant area within site potentially susceptible SWF (CC).  Potential detrimental impact on townscape. Potential to affect setting of CA.  Potential negative biodiversity impact; adjacent AONB, close proximity CWSs / ancient woodland (Spout Common, Old Pollards Wood & Pereers Wood), site heavily treed (subject to TPO). Localised potential to contribute to and / or impact on GI network. Loss of agricultural (1-3) land.  Social – Scores positively; edge of settlement with good access to peak time public transport links & primary education facilities, limited leisure and cultural opportunities, local healthcare service in adjacent settlement.  Economic – Scores positively; edge of settlement, access to employment, educational facilities, services / facilities, transport links. High speed broadband in vicinity. Town centre easily accessible from the site.
нов	Holt	Residential		++	+	++	0	-	0	0	-	~	+	++	+	0	++	+	Overall the site scores as neutral  Environmental – Scores neutral; edge of settlement, FZ1, low susceptibility GWF, insignificant area potentially susceptible to SWF (CC). Potential to affect setting of CA. Potential negative biodiversity impact; within AONB, adjacent / close proximity CWS / ancient woodland (Old Pollards Wood), playing fields with mature trees to boundaries. Loss of agricultural (1-3) land.  Social – Scores mixed; edge of settlement with good access to peak time public transport links & primary education facilities, limited leisure and cultural opportunities, local healthcare service in adjacent settlement. Would result in loss of established sports facilities / open space.  Economic – Scores positively; edge of settlement, access to employment, educational facilities, services / facilities, transport links. High speed broadband in vicinity. Town centre easily accessible from the site.
н10	Holt	Residential	-	++	+	++	+	-	0	0	0	2	+	++	+	0	++	+	Overall the site scores as neutral  Environmental – Scores mixed; edge of settlement, FZ1, low susceptibility GWF, not considered at risk of SWF (CC). Potential negative biodiversity impact; adjacent CWS (Gravel Pit Lane), arable, mature trees to boundaries. Loss of agricultural (1-3) land.  Social – Scores mixed; edge of settlement with good access to peak time public transport links & primary education facilities, limited leisure and cultural opportunities, local healthcare service in adjacent settlement. Would result in loss of designated open land area (informal recreation).  Economic – Scores positively; edge of settlement, access to employment, educational facilities, services / facilities, transport links. High speed broadband in vicinity. Town centre easily accessible from the site.

Site Ref	Settlement	Use	SA1	SA2	SA3	SA4	SA5	SA6	SA7	SA8	SA9	SA10	SA11	SA12	SA13	SA14	SA15	SA16	Overall Conclusion
H16	Holt	Residential		++	+	++	-	-	0		-	0	+	++	+	0	**	+	Overall the site scores as neutral  Environmental – Scores negatively; loosely related to settlement, FZ1, low susceptibility GWF, not considered at risk of SWF (CC). Rural; potential to increase light pollution, potential detrimental impact on landscape. Potential to affect setting of CA. Potential negative biodiversity impact; part within AONB, close proximity CWSs / ancient woodland (Pereers Wood, Old Pollards Wood & Spout Common), arable, mature hedgerow to parts of boundaries. Loss of agricultural (1-3) land.  Social – Scores neutral; loosely related to settlement, access to primary education facilities and limited leisure and cultural opportunities, removed from local healthcare service and peak time public transport links. Likely to rely on car.  Economic – Scores positively; loosely related to settlement, access to employment, educational facilities, services / facilities, transport links. High speed broadband in vicinity. Town centre accessible from the site.
H16/1	Holt	Residential	-	++	+	++	0	-	0	-	-	+	+	++	+	0	++	+	Overall the site scores as <b>negative and positive Environmental</b> – Scores negatively; edge of settlement, FZ1, low susceptibility GWF, not considered at risk of SWF (CC). Potential to affect setting of CA. Potential negative biodiversity impact; part within AONB, close proximity ancient woodland / CWSs (Pereers Wood, Old Pollards Wood & Spout Common), arable, some hedgerow and trees. Loss of agricultural (1-3) land. <b>Social</b> – Scores positively; edge of settlement with good access to peak time public transport links & primary education facilities, limited leisure and cultural opportunities, local healthcare service in adjacent settlement. Limited scope for open space provision. <b>Economic</b> – Scores positively; edge of settlement, access to employment, educational facilities, services / facilities, transport links. High speed broadband in vicinity. Town centre accessible from the site.
H18	Holt	Residential		++	+	++	-	-	?		-	~	+	++	+	0	++	+	Overall the site scores as negative  Environmental – Scores negatively; loosely related to settlement, FZ1, low susceptibility GWF, not considered at risk of SWF (CC). Rural; potential to increase light pollution, potential detrimental impact on landscape. Potential to affect setting of CA. Potential negative biodiversity impact; adjacent CWS (Spout Common), close proximity AONB, ancient woodland (Pereers Wood) & CWS (Common Hills Plantation), grazing land, mature trees within and around site. Localised potential to contribute to and / or impact on GI network. Loss of agricultural (1-3) land.  Social – Scores mixed; loosely related to settlement, with good access to primary education facilities, access to peak time public transport links & limited leisure and cultural opportunities, local healthcare service in adjacent settlement.  Economic – Scores positively; loosely related to settlement, access to employment, educational facilities, services / facilities, transport links. High speed broadband in vicinity. Town centre easily accessible from the site.

Site Ref	Settlement	Use	SA1	SA2	SA3	SA4	SA5	SA6	SA7	SA8	SA9	SA10	SA11	SA12	SA13	SA14	SA15	SA16	Overall Conclusion
H19	Holt	Residential	-	~	~	~	0	-	0	-	-	+	+	++	+	0	++	+	Overall the site scores as <b>negative and positive Environmental</b> – Scores negatively; edge of settlement, FZ1, low susceptibility GWF, approximately one quarter of site potentially susceptible to SWF (CC). Potential to affect setting of CA. Potential negative biodiversity impact; close proximity CWSs (Holt Country Park, Spout Common), arable, mature hedgerow / trees around and within site. Potential to impact on safeguarded mineral resources. Loss of agricultural (1-3) land. <b>Social</b> – Scores positively; edge of settlement with good access to peak time public transport links & primary education facilities, limited leisure and cultural opportunities, local healthcare service in adjacent settlement. <b>Economic</b> – Scores positively; edge of settlement, access to employment, educational facilities, services / facilities, transport links. High speed broadband in vicinity. Town centre accessible from the site.
H19/1	Holt	Residential	-	~	+	++	0	-	0	-	-	+	+	++	+	0	++	+	Overall the site scores as <b>negative and positive Environmental</b> – Scores negatively; edge of settlement, FZ1, low susceptibility GWF, insignificant area potentially susceptible to SWF (CC). Potential to affect setting of CA. Potential negative biodiversity impact; close proximity CWSs (Holt Country Park, Spout Common), arable, mature hedgerow / trees to majority of boundaries. Potential to impact on safeguarded mineral resources. Loss of agricultural (1-3) land. <b>Social</b> – Scores positively; edge of settlement with good access to peak time public transport links & primary education facilities, limited leisure and cultural opportunities, local healthcare service in adjacent settlement. <b>Economic</b> – Scores positively; edge of settlement, access to employment, educational facilities, services / facilities, transport links. High speed broadband in vicinity. Town centre accessible from the site.
H20/1	Holt	Residential	-	++	+	++	0	-	3	-	-	+	+	***	+	0	++	+	Overall the site scores as negative and positive  Environmental – Scores negatively; edge of settlement, FZ1, low susceptibility GWF, small area potentially susceptible to SWF (CC). Potential to affect setting of Grade II Listed Buildings (Heath Farm House & barn). Potential negative biodiversity impact; close proximity AONB, CWSs (Holt Country Park, Land south of High Kelling, Hempstead Woods, Gravel Pit Lane), SAC (Norfolk Valley Fens), SSSI (Holt Lowes), arable land, mature hedgerow / trees to part of boundary. Localised potential to contribute to and / or impact on GI network. Loss of agricultural (1-3) land.  Social – Scores positively; edge of settlement with good access to peak time public transport links & primary education facilities, limited leisure and cultural opportunities, local healthcare service in adjacent settlement (within 2km).  Economic – Scores positively; edge of settlement, access to employment, educational facilities, services / facilities, transport links. High speed broadband in vicinity. Town centre accessible from the site.

Site Ref	Settlement	Use	SA1	SA2	SA3	SA4	SA5	SA6	SA7	SA8	SA9	SA10	SA11	SA12	SA13	SA14	SA15	SA16	Overall Conclusion
H20 & H27	Holt	Residential	0	++	+	++	0	-	ŗ.	-	-	+	+	++	+	0	++	+	Overall the site scores as <b>negative and positive Environmental</b> – Scores negatively; edge of settlement, FZ1, low susceptibility GWF, small area potentially susceptible to SWF (CC). Potential to affect setting of Grade II Listed Buildings (Heath Farm House & barn) and CA. Potential negative biodiversity impact; close proximity AONB, adjacent CWSs (Holt Country Park, Land south of High Kelling), close proximity CWSs (Hempstead Woods, Gravel Pit Lane), SAC (Norfolk Valley Fens) & SSSI (Holt Lowes), arable land, mature hedgerow / trees to majority of boundaries. Localised potential to contribute to and / or impact on GI network. Part loss of agricultural (1-3) land. <b>Social</b> – Scores positively; edge of settlement with good access to peak time public transport links & primary education facilities, limited leisure and cultural opportunities, local healthcare service in adjacent settlement (within 2km). <b>Economic</b> – Scores positively; edge of settlement, access to employment, educational facilities, services / facilities, transport links. High speed broadband in vicinity. Town centre accessible from the site.
H22	Holt	Residential	+	++	+	++	~	-	0	0	0	+	+	++	+	0	++	++	Overall the site scores as <b>positive</b> Environmental – Scores positive; within settlement, FZ1, low susceptibility GWF, insignificant area potentially susceptible to SWF (CC). PDL. Potential negative biodiversity impact; close proximity CWSs (Holt Country Park, Gravel Pit lane), SAC & SSSI (Norfolk Valley Fens), PDL, mature hedgerow / trees around part / within site. Loss of agricultural (1-3) land.  Social – Scores positively; within settlement with good access to peak time public transport links & primary education facilities, limited leisure and cultural opportunities, local healthcare service in adjacent settlement. Could result in loss of some community facilities / loss of part of designated open land area.  Economic – Scores positively; within settlement, access to employment, educational facilities, services / facilities, transport links. High speed broadband in vicinity. Town centre easily accessible from the site.
H23	Holt	Residential		++	+	++	-	-	?	1	-	~	+	++	+	0	~	0	Overall the site scores as negative  Environmental – Scores negatively; loosely related to settlement, FZ1, low susceptibility GWF, insignificant area potentially susceptible to SWF (CC). Rural; potential to increase light pollution, potential detrimental impact on landscape. Potential to affect setting of CA. Potential negative biodiversity impact; close proximity ancient woodland (Common Hill Wood, Pereers Wood), AONB, CWSs (Common Hills Plantation, Spout Common), arable land, mature trees within and around site. Localised potential to contribute to and / or impact on GI network. Loss of agricultural (1-3) land.  Social – Scores mixed; loosely related to settlement, access to primary education facilities and limited leisure and cultural opportunities, removed from local healthcare service and peak time public transport links. Likely to rely on car.  Economic – Scores mixed; loosely related to settlement, access to employment, educational facilities, services / facilities, transport links. High speed broadband in vicinity. Town centre accessible from the site. Likely to rely on car.

Site Ref	Settlement	Use	SA1	SA2	SA3	SA4	SA5	SA6	SA7	SA8	SA9	SA10	SA11	SA12	SA13	SA14	SA15	SA16	Overall Conclusion
H25	Holt	Residential	-		+	++	-	-	+		-	~	+	++	+	0	~	0	Overall the site scores as negative  Environmental – Scores negatively; removed from settlement, FZ1, low susceptibility  GWF, insignificant area potentially susceptible to SWF (CC). Rural; potential to increase light pollution, potential significant detrimental impact on landscape.  Potential to affect setting of CA. Potential negative biodiversity impact; adjacent  CWSs (Holt Country park, Edgefield Heath), close proximity SAC (Norfolk Valley Fens),  SSSI (Holt Lowes), arable land surrounded by mature hedgerow / trees. Could result
																			in loss of safeguarded mineral resources. Localised potential to contribute to GI network. Loss of mostly agricultural (1-3) land.  Social – Scores mixed; removed from settlement, access to primary education facilities and limited leisure and cultural opportunities, removed from local healthcare service and peak time public transport links. Likely to rely on car.  Economic – Scores mixed; removed from settlement, access to employment, educational facilities, services / facilities, transport links. High speed broadband in vicinity. Town centre accessible from the site. Likely to rely on car.
н26	Holt	Residential	+	++	+	**	~	-	+	0	-	~	+	++	-	0	++	++	Overall the site scores as <b>negative and positive</b> Environmental – Scores positively; within settlement, PDL (existing school), FZ1, low susceptibility GWF, not considered at risk of SWF (CC). Potential to affect settings of grade II listed garden wall & Bacon's House & CAs. Potential negative biodiversity impact; close proximity ancient woodland (Pereers Wood), AONB, CWS (Spout Hills), PDL, mature trees to parts of boundary. Loss of agricultural (1-3) land.  Social – Scores mixed; within settlement with good access to peak time public transport links & limited leisure and cultural opportunities, local healthcare service in adjacent settlement. Would result in loss of school.  Economic – Scores mixed; within settlement, access to employment, services / facilities, transport links. High speed broadband in vicinity. Town centre easily accessible from the site. Would result in loss of school.
H27	Holt	Residential	0	++	+	++	0	-	?	-	-	+	+	++	+	0	++	+	Overall the site scores as <b>negative and positive</b> Environmental – Scores negatively; edge of settlement, FZ1, low susceptibility GWF, not considered at risk of SWF (CC). Potential to affect setting of Grade II Listed Buildings (Heath Farm House & barn) and CA. Potential negative biodiversity impact; adjacent CWSs (Holt Country Park, Land south of High Kelling), close proximity CWSs (Hempstead Woods, Gravel Pit Lane), SAC (Norfolk Valley Fens), SSSI (Holt Lowes), arable, mature trees / hedgerow surrounding. Localised potential to contribute to and / or impact on GI network. Part loss of agricultural (1-3) land.  Social – Scores positively; edge of settlement with good access to peak time public transport links & primary education facilities, limited leisure and cultural opportunities, local healthcare service in adjacent settlement (within 2km).  Economic – Scores positively; edge of settlement, access to employment, educational facilities, services / facilities, transport links. High speed broadband in vicinity. Town centre accessible from the site.

Site Ref	Settlement	Use	SA1	SA2	SA3	SA4	SA5	SA6	SA7	SA8	SA9	SA10	SA11	SA12	SA13	SA14	SA15	SA16	Overall Conclusion
H28	Holt	Residential	0	++	+	++	~	-	0	0	-	~	+	++	+	0	++	++	Overall the site scores as neutral  Environmental – Scores neutral; within settlement, FZ1, low susceptibility GWF, small area potentially susceptible to SWF (CC). Potential to affect setting of grade II listed building (The Grove). Potential negative biodiversity impact; close proximity CWS (Fairfield Lawn), AONB, school playing field with woodland to east boundary. Loss of agricultural (1-3) land.  Social – Scores mixed; within settlement with good access to local healthcare service (in adjacent settlement but within 2km), peak time public transport links & limited leisure and cultural opportunities. Would result in loss of open land area (school playing fields).  Economic – Scores positively; within settlement, access to employment, educational facilities, services / facilities, transport links. High speed broadband in vicinity. Town centre easily accessible from the site.
н29	Holt	Residential	0	++	+	++	~	-	?	0	0	~	+	++	+	0	++	++	Overall the site scores as neutral  Environmental – Scores neutral; within settlement, FZ1, low susceptibility GWF, small area potentially susceptible to SWF (CC). Potential negative biodiversity impact; close proximity CWS (Spout Hills), playing / sports field surrounded by mature hedgerow / trees. Localised potential to contribute to and / or impact on GI network. Loss of agricultural (1-3) land.  Social – Scores mixed; within settlement with good access to peak time public transport links & primary education facilities, limited leisure and cultural opportunities, local healthcare service in adjacent settlement. Would result in loss of designated open land area (informal & formal recreation).  Economic – Scores positively; within settlement, access to employment, educational facilities, services / facilities, transport links. High speed broadband in vicinity. Town centre easily accessible from the site.
HV01	Hoveton	Residential	-	++	+	++	0	?	?	-	0	++	+	++	++	0	++	++	Overall the site scores as <b>positive</b> Environmental – Scores neutral; edge of settlement, FZ1, low susceptibility GWF, not considered at risk of SWF (CC). Biodiversity impact uncertain; arable, mature hedgerow / trees to majority of boundary. Localised potential to contribute to and / or impact on GI network. Loss of agricultural (1-3) land.  Social – Scores positively; edge of settlement, good access to local healthcare service, education facilities, peak time public transport links, leisure and cultural opportunities.  Economic – Scores positively; edge of settlement, good access to employment, educational facilities, transport links and services / facilities. High speed broadband in vicinity. Town centre easily accessible from the site.

Site Ref	Settlement	Use	SA1	SA2	SA3	SA4	SA5	SA6	SA7	SA8	SA9	SA10	SA11	SA12	SA13	SA14	SA15	SA16	Overall Conclusion
HV01/A	Hoveton	Residential	-	++	+	++	0	?	Ç	-	0	++	+	**	++	0	++	**	Overall the site scores as <b>positive</b> Environmental – Scores neutral; edge of settlement, FZ1, low susceptibility GWF, not considered at risk of SWF (CC). Biodiversity impact uncertain; arable, mature hedgerow / trees to majority of boundary. Localised potential to contribute to and / or impact on GI network. Loss of agricultural (1-3) land.  Social – Scores positively; edge of settlement, good access to local healthcare service, education facilities, peak time public transport links, leisure and cultural opportunities.  Economic – Scores positively; edge of settlement, good access to employment, educational facilities, transport links and services / facilities. High speed broadband in vicinity. Town centre easily accessible from the site.
HV02	Hoveton	Residential	-	++	+	++	0	?	0	-		++	+	++	++	0	++	++	Overall the site scores as neutral Environmental – Scores positively; edge of settlement, FZ1, low susceptibility GWF, insignificant area potentially susceptible to SWF (CC). Potential detrimental impact on ungraded Historic Park and Garden (Hoveton Hall). Biodiversity impact uncertain; arable surrounded by mature hedgerow / trees. Loss of agricultural (1-3) land.  Social – Scores positively; edge of settlement, good access to local healthcare service, education facilities, peak time public transport links, leisure and cultural opportunities.  Economic – Scores positively; edge of settlement, good access to employment, educational facilities, transport links and services / facilities. High speed broadband in vicinity. Town centre easily accessible from the site.
HV04/1	Hoveton	Residential	0	++	+	++	+		0	0	0	++	+	++	++	0	++	++	Overall the site scores as <b>positive</b> Environmental – Scores positively; within settlement, FZ1, low susceptibility GWF, not considered at risk of SWF (CC). Potential for remediation of contamination. Potential negative biodiversity impact; close proximity The Broads, undeveloped land (possibly grazing) surrounded by mature hedgerow / trees. Loss of mostly agricultural (1-3) land.  Social – Scores positively; within settlement, good access to local healthcare service, education facilities, peak time public transport links, leisure and cultural opportunities.  Economic – Scores positively; within settlement, good access to employment, educational facilities, transport links and services / facilities. High speed broadband in vicinity. Town centre easily accessible from the site.

Site Ref	Settlement	Use	SA1	SA2	SA3	SA4	SA5	SA6	SA7	SA8	SA9	SA10	SA11	SA12	SA13	SA14	SA15	SA16	Overall Conclusion
Site Ref HV05	Hoveton Hoveton	Use Residential	- -	\$A2 ++	**************************************	++	<b>SA5</b> 0	-	\$A7 +	- -	- -	\$A10	\$A11 +	SA12	SA13	SA14 0	\$A15	\$A16	Overall Conclusion  Overall the site scores as positive  Environmental – Scores mixed; edge of settlement, FZ1, low susceptibility GWF, not considered at risk of SWF (CC). Potential to affect setting of Grade II* Listed Building (Church of St John). Potential negative biodiversity impact; adjacent The Broads, arable surrounded by mature hedgerow / trees. Localised potential to contribute to GI network. Loss of agricultural (1-3) land.  Social – Scores positively; edge of settlement, good access to local healthcare service, education facilities, peak time public transport links, leisure and cultural opportunities.  Economic – Scores positively; edge of settlement, good access to employment, educational facilities, transport links and services / facilities. High speed broadband in vicinity. Town centre easily accessible from the site.
HV06	Hoveton	Residential	-	++	+	++	0	?	0	-	0	++	+	++	++	0	++	++	Overall the site scores as <b>positive</b> Environmental – Scores positively; edge of settlement, FZ1, low susceptibility GWF, insignificant area potentially susceptible to SWF (CC). Biodiversity impact uncertain; arable, part of boundary comprised of mature hedgerow / trees. Loss of agricultural (1-3) land.  Social – Scores positively; edge of settlement, good access to local healthcare service, education facilities, peak time public transport links, leisure and cultural opportunities.  Economic – Scores positively; edge of settlement, good access to employment, educational facilities, transport links and services / facilities. High speed broadband in vicinity. Town centre easily accessible from the site.
HV07	Hoveton	Residential		++	+	++	-	-	0			+	+	++	+	0	~	+	Overall the site scores as <b>negative</b> Environmental – Scores negatively; loosely related to settlement, FZ1, low susceptibility GWF, insignificant area potentially susceptible to SWF (CC). Rural; potential to increase light pollution, likely significant detrimental impact on landscape. Potential to affect settings of Grade II* & Grade II Listed Buildings (Church of St Peter & an Icehouse). Potential detrimental impact on ungraded Historic Park and Garden (Hoveton Hall). Potential negative biodiversity impact; close proximity CWS (Larch and Fleece Plantations), arable land, parts of boundary comprised of mature hedgerow / trees. Loss of agricultural (1-3) land.  Social – Scores mixed; loosely related to settlement, distant from primary school, good access to peak time public transport links, local healthcare service, leisure and cultural opportunities.  Economic – Scores neutral; loosely related to settlement, good access to employment and transport links and to some educational facilities and other services / facilities. High speed broadband in vicinity. Town centre accessible from the site.

Site Ref	Settlement	Use	SA1	SA2	SA3	SA4	SA5	SA6	SA7	SA8	SA9	SA10	SA11	SA12	SA13	SA14	SA15	SA16	Overall Conclusion
HV08	Hoveton	Residential	-	++	+	++	0	-	?	-	0	++	+	++	++	0	++	++	Overall the site scores as <b>positive</b> Environmental – Scores mixed; edge of settlement, FZ1, low susceptibility GWF, small area (relative to site size) potentially susceptible to SWF (CC). Potential negative biodiversity impact; adjacent The Broads, close proximity CWS (Larch and Fleece Plantations), arable, mature hedgerow / trees around and within site. Localised potential to contribute to and / or impact on GI network. Loss of agricultural (1-3) land.  Social – Scores positively; edge of settlement, good access to peak time public transport links, local healthcare service, education facilities, leisure and cultural opportunities.  Economic – Scores positively; edge of settlement, good access to employment, educational facilities, transport links and services / facilities. High speed broadband in vicinity. Town centre easily accessible from the site.
HV10	Hoveton	Residential	-	++	+	++	0	-	0	-	-	++	+	++	++	0	++	++	Overall the site scores as <b>positive</b> Environmental – Scores mixed; edge of settlement, FZ1, low susceptibility GWF, small area potentially susceptible to SWF (CC). Potential to affect setting of Grade II Listed Building (signal box). Potential negative biodiversity impact; adjacent The Broads, arable, surrounded by mature hedgerow / trees. Loss of agricultural (1-3) land.  Social – Scores positively; edge of settlement, good access to peak time public transport links, local healthcare service, education facilities, leisure and cultural opportunities.  Economic – Scores positively; edge of settlement, good access to employment, educational facilities, transport links and services / facilities. High speed broadband in vicinity. Town centre easily accessible from the site.
LUD01	Ludham	Residential	-	++	+	++	0	-	+		0	0	+	**	0	0	+	+	Overall the site scores as neutral  Environmental –Scores mixed; edge of settlement, mostly within FZ1, south east tip / boundary within FZ2, low susceptibility GWF, not considered at risk of SWF (CC). Potential negative biodiversity impact; close proximity The Broads, arable, mature hedgerow / trees to some boundaries. Localised potential to contribute to GI network. Loss of agricultural (1-3) land.  Social – Scores neutral; edge of settlement, good access to local healthcare service and primary education facilities, limited leisure and cultural opportunities and limited peak time public transport links.  Economic – Scores neutral; edge of settlement, good access to services / facilities, some access to employment, educational facilities. High speed broadband in vicinity, limited transport links. Could support local services.

Site Ref	Settlement	Use	SA1	SA2	SA3	SA4	SA5	SA6	SA7	SA8	SA9	SA10	SA11	SA12	SA13	SA14	SA15	SA16	Overall Conclusion
LUD02	Ludham	Residential		++	+	+	0	-	0	-	0	0	+	++	0	0	+	+	Overall the site scores as <b>negative and positive Environmental</b> – Scores mixed; edge of settlement, mostly within FZ1, south west corner within FZ2, low susceptibility GWF, small area potentially susceptible to SWF (CC). Potential negative biodiversity impact; close proximity The Broads, arable, surrounded by mature hedgerow / trees. Loss of agricultural (1-3) land. <b>Social</b> – Scores neutral; edge of settlement, good access to local healthcare service and primary education facilities, limited leisure and cultural opportunities and limited peak time public transport links. <b>Economic</b> – Scores mixed; edge of settlement, good access to services / facilities, some access to employment, educational facilities. High speed broadband potential. Limited transport links. Could support local services.
LUD05	Ludham	Residential		++	+	++	0	-	0	-	-	0	+	++	0	0	+	+	Overall the site scores as <b>negative and positive</b> Environmental – Scores mixed; edge of settlement, FZ1, low susceptibility GWF, not considered at risk of SWF (CC). Potential to affect setting of CA. Potential negative biodiversity impact; close proximity The Broads, mostly grazing land, surrounded by mature hedgerow / trees. Loss of agricultural (1-3) land.  Social – Scores neutral; edge of settlement, good access to local healthcare service and primary education facilities, limited leisure and cultural opportunities and limited peak time public transport links.  Economic – Scores mixed; edge of settlement, good access to services / facilities, some access to employment, educational facilities. High speed broadband in vicinity, limited transport links. Could support local services.
LUD06	Ludham	Residential	-	++	+	++	0	-	0	-	0	0	+	++	0	0	+	+	Overall the site scores as neutral  Environmental – Scores mixed; edge of settlement, FZ1, low susceptibility GWF, insignificant area potentially susceptible to SWF (CC). Potential negative biodiversity impact; close proximity The Broads, arable, surrounded by mature hedgerow / trees. Loss of agricultural (1-3) land.  Social – Scores neutral; edge of settlement, good access to local healthcare service and primary education facilities, limited leisure and cultural opportunities and limited peak time public transport links.  Economic – Scores neutral; edge of settlement, some access to employment, educational facilities, services / facilities. High speed broadband in vicinity, limited transport links. Could support local services.

Site Ref	Settlement	Use	SA1	SA2	SA3	SA4	SA5	SA6	SA7	SA8	SA9	SA10	SA11	SA12	SA13	SA14	SA15	SA16	Overall Conclusion
LUD07	Ludham	Residential		++	+	++	-	-	?		0	~	+	++	0	0	~	~	Overall the site scores as <b>negative Environmental</b> – Scores negatively; loosely related to settlement, FZ1, low susceptibility GWF, not considered at risk of SWF (CC). Potential negative biodiversity impact; close proximity The Broads, arable, parts of boundary comprised of mature hedgerow / trees. Localised potential to contribute to and / or impact on GI network. Loss of agricultural (1-3) land. <b>Social</b> – Scores as mixed; loosely related to settlement, good access to local healthcare service and primary education facilities, limited leisure and cultural opportunities and limited peak time public transport links. <b>Economic</b> – Scores as mixed; loosely related to settlement, some access to employment, educational facilities, services / facilities. High speed broadband in vicinity, limited transport links. Could support local services.
LUD09	Ludham	Residential	-	++	+	-	0	-	+	-	-	0	+	++	0	0	+	+	Overall the site scores as negative  Environmental – Scores as negative; edge of settlement, part within indicative FZ3  (CC), approximately 1/3 of site within FZ2 (bisects site east to south west), part of this area also within FZ3a and indicative FZ3b, low susceptibility GWF, insignificant area potentially susceptible to SWF (CC). Potential to affect setting of CA. Potential negative biodiversity impact; close proximity The Broads, arable, surrounded by mature hedgerow / trees. Localised potential to contribute to GI network. Loss of agricultural (1-3) land.  Social – Scores as neutral; edge of settlement, good access to local healthcare service and primary education facilities, limited leisure and cultural opportunities and limited peak time public transport links.  Economic – Scores as mixed; edge of settlement, good access to services / facilities, some access to employment, educational facilities. High speed broadband in vicinity, limited transport links. Could support local services.
LUD10	Ludham	Residential		++	+	++	-	?	?		0	2	+	++	0	0	~	~	Overall the site scores as negative  Environmental – Scores negatively; loosely related to settlement, FZ1, low susceptibility GWF, not considered at risk of SWF (CC). Biodiversity impact uncertain; arable, surrounded by mature hedgerow / trees. Localised potential to contribute to and / or impact on GI network. Loss of agricultural (1-3) land.  Social – Scores as mixed; loosely related to settlement, good access to local healthcare service and primary education facilities, limited leisure and cultural opportunities and limited peak time public transport links.  Economic – Scores as mixed; loosely related to settlement, some access to employment, educational facilities, services / facilities. High speed broadband in vicinity, limited transport links. Could support local services.

Site Ref	Settlement	Use	SA1	SA2	SA3	SA4	SA5	SA6	SA7	SA8	SA9	SA10	SA11	SA12	SA13	SA14	SA15	SA16	Overall Conclusion
MUN03	Mundesley	Residential	-	++	+	-	0	-	0	-	-	+	+	++	+	0	+	+	Overall the site scores as <b>negative and positive Environmental</b> – Scores negatively; edge of settlement, FZ1, low susceptibility GWF, not considered at risk of SWF (CC). Adjacent CERZ (small area of northern boundary just within). Potential to affect setting of Grade II Listed Building (Church of All Saints) and CA. Potential negative biodiversity impact; close proximity CWS (Mundesley Cliffs), arable land, part of boundary comprised of mature hedgerow / trees. Loss of agricultural (1-3) land. <b>Social</b> – Scores positively; edge of settlement, good access to peak time public transport links, local healthcare service, education facilities, some leisure and cultural opportunities. <b>Economic</b> – Scores positively; edge of settlement, good access to employment and transport links and to some educational facilities and other services / facilities. Access to high speed broadband uncertain. Could support local services.
MUN04	Mundesley	Residential	-	++	+	++	+	-	0	-	0	++	+	++	+	0	+	+	Overall the site scores as <b>positive</b> Environmental – Scores mixed; edge of settlement, FZ1, low susceptibility GWF, not considered at risk of SWF (CC). Potential for remediation of contamination. Potential negative biodiversity impact; close proximity CWS (Mundesley Cliffs), grazing land surrounded by mature hedgerow / trees. Loss of agricultural (1-3) land.  Social – Scores positively; edge of settlement, good access to peak time public transport links, local healthcare service, education facilities, some leisure and cultural opportunities.  Economic – Scores positively; edge of settlement, good access to employment and transport links and to some educational facilities and other services / facilities. Access to high speed broadband uncertain. Could support local services.
MUN04/1	Mundesley	Residential	-	++	2	~	+	-	0	-	-	~	+	+	+	0	+	+	Overall the site scores as negative and positive  Environmental – Scores mixed; edge of settlement, FZ1, low susceptibility GWF, small area potentially susceptible to SWF (CC). Potential to affect setting of CA. Potential for remediation of contamination. Potential negative biodiversity impact; close proximity CWS (Mundesley Cliffs), grazing land, mature hedgerow / trees to majority of boundaries. Loss of agricultural (1-3) land.  Social – Scores mixed; edge of settlement, good access to peak time public transport links, local healthcare service, education facilities, some leisure and cultural opportunities. Would result in loss of designated open land area.  Economic – Scores positively; edge of settlement, good access to employment and transport links and to some educational facilities and other services / facilities. Access to high speed broadband uncertain. Could support local services.

Site Ref	Settlement	Use	SA1	SA2	SA3	SA4	SA5	SA6	SA7	SA8	SA9	SA10	SA11	SA12	SA13	SA14	SA15	SA16	Overall Conclusion
MUN04A	Mundesley	Residential		++	~	~	+	-	0	-	-	~	+	++	+	0	+	+	Overall the site scores as <b>negative and positive Environmental</b> – Scores mixed; edge of settlement, FZ1, low susceptibility GWF, small area potentially susceptible to SWF (CC). Potential to affect setting of CA. Potential for remediation of contamination. Potential negative biodiversity impact; close proximity CWS (Mundesley Cliffs), grazing land, mature hedgerow / trees to majority of boundaries. Loss of agricultural (1-3) land. <b>Social</b> – Scores mixed; edge of settlement, good access to peak time public transport links, local healthcare service, education facilities, some leisure and cultural opportunities but could result in loss of designated open land area. <b>Economic</b> – Scores positively; edge of settlement, good access to employment and transport links and to some educational facilities and other services / facilities. Access to high speed broadband uncertain. Could support local services.
MUN05	Mundesley	Residential		++	+	++	0	-	0	-	0	+	+	++	+	0	+	+	Overall the site scores as <b>positive</b> Environmental – Scores mixed; edge of settlement, FZ1, low susceptibility GWF, not considered at risk of SWF (CC). Potential negative biodiversity impact; close proximity AONB, arable land, part of boundary comprised of mature hedgerow / trees. Loss of agricultural (1-3) land.  Social – Scores positively; edge of settlement, good access to peak time public transport links, local healthcare service, education facilities, some leisure and cultural opportunities.  Economic – Scores positively; edge of settlement, good access to employment and transport links and to some educational facilities and other services / facilities. Access to high speed broadband uncertain. Could support local services.
MUN08	Mundesley	Residential		++	+	++	0	-	0	-	0	+	+	++	+	0	+	++	Overall the site scores as <b>positive</b> Environmental – Scores mixed; edge of settlement, FZ1, low susceptibility GWF, insignificant area potentially susceptible to SWF (CC). Potential negative biodiversity impact; adjacent AONB, close proximity SSSI & Local Geodiversity Site (Mundesley Cliffs), arable land, surrounded by mature hedgerow / trees. Loss of agricultural (1-3) land.  Social – Scores positively; edge of settlement, good access to peak time public transport links, local healthcare service, education facilities, some leisure and cultural opportunities.  Economic – Scores positively; edge of settlement, good access to employment and transport links and to some educational facilities and other services / facilities. High speed broadband in vicinity. Could support local services.

Site Ref	Settlement	Use	SA1	SA2	SA3	SA4	SA5	SA6	SA7	SA8	SA9	SA10	SA11	SA12	SA13	SA14	SA15	SA16	Overall Conclusion
MUN09	Mundesley	Residential	-	++	+	++	0	-	0	-	0	+	+	+	+	0	+		Overall the site scores as <b>positive</b> Environmental – Scores mixed; edge of settlement, FZ1, low susceptibility GWF, not considered at risk of SWF (CC). Potential negative biodiversity impact; within AONB, arable land, part of boundary comprised of mature hedgerow / trees. Loss of agricultural (1-3) land.  Social – Scores positively; edge of settlement, good access to peak time public transport links, local healthcare service, education facilities, some leisure and cultural opportunities.  Economic – Scores positively; edge of settlement, good access to employment and transport links and to some educational facilities and other services / facilities. High speed broadband in vicinity. Could support local services.
MUN10	Mundesley	Residential		++	+	++	-	-	0		0	+	+	++	+	0	+		Overall the site scores as negative and positive  Environmental – Scores negative; loosely related to settlement, FZ1, low susceptibility  GWF, not considered at risk of SWF (CC). Rural; potential to increase light pollution, potential significant detrimental impact on landscape. Potential negative biodiversity impact; close proximity AONB, SSSI (Sidestrand & Trimingham Cliffs), CWS (Mundesley Cliffs), arable land, surrounded by mature hedgerow / trees. Loss of agricultural (1-3) land.  Social – Scores positively; loosely related to settlement but good access to peak time public transport links, local healthcare service, education facilities, some leisure and cultural opportunities.  Economic – Scores neutral; loosely related to settlement but good access to employment and transport links and other services / facilities. Access to high speed broadband uncertain. Could support local services.
MUN11	Mundesley	Residential	-	++	2	~	0	-	0	-	0	-	+	++	+	0	+		Overall the site scores as negative  Environmental – Scores negatively; edge of settlement, FZ1, low susceptibility GWF, approximately 1/4 of site potentially susceptible to SWF (CC). Rural; potential to increase light pollution, likely significant detrimental impact on landscape (loss of woodland). Potential negative biodiversity impact; close proximity AONB, SSSI (Sidestrand & Trimingham Cliffs), CWS (Mundesley Cliffs), arable and woodland. Loss of agricultural (1-3) land.  Social – Scores negatively; edge of settlement, good access to peak time public transport links but distant from local healthcare service, education facilities, leisure and cultural opportunities. Would result in loss of designated open land area.  Economic – Scores positively; edge of settlement, access to employment and transport links and other services / facilities. High speed broadband in vicinity. Could support local services.

Site Ref	Settlement	Use	SA1	SA2	SA3	SA4	SA5	SA6	SA7	SA8	SA9	SA10	SA11	SA12	SA13	SA14	SA15	SA16	Overall Conclusion
ED1	N. Walsham	Residential	+	++	+	++	+	-	?	0	0	~	+	++	++	0	++		Overall the site scores as <b>positive</b>
																			Environmental – Scores positively; within settlement, FZ1, low susceptibility GWF, insignificant area potentially susceptible to SWF (CC). Potential for remediation of contamination. Potential negative biodiversity impact; close proximity CWS, playing fields, surrounded by mature trees / hedgerow with area of mature trees & bushes (north east). Localised potential to contribute to and / or impact on GI network. No loss of agricultural (1-3) land.  Social – Scores mixed; within settlement, good access to local healthcare service, education facilities, peak time public transport links, leisure and cultural opportunities. Would result in loss of designated open land area.  Economic – Scores positively; within settlement, good access to employment, educational facilities, services / facilities, transport links. High speed broadband in vicinity. Town centre easily accessible from the site.
NW01A (comprises of NW05, NW07 & NW30)	N. Walsham	Residential	~	++	+	++	+	5.	0	0		++	+	++	++		++		Overall the site scores as positive  Environmental – Scores mixed; within settlement, part PDL, FZ1, low susceptibility  GWF, insignificant area potentially susceptible to SWF (CC). Potential to affect setting of Scheduled Ancient Monument / Grade II Listed Cross (Stump Cross). Potential for remediation of contamination. Biodiversity impact uncertain; part PDL, part mown / rough grass, part cultivated, mature trees / hedgerow around and within boundary (TPO alongside access). Loss of agricultural (1-3) land.  Social – Scores positively; within settlement, good access to local healthcare service, education facilities, peak time public transport links, leisure and cultural opportunities.  Economic – Scores positively; within settlement, good access to employment (but loss of businesses), educational facilities, services / facilities, transport links. High speed broadband in vicinity. Town centre easily accessible from the site.
NW05	N. Walsham	Residential	-	++	+	++	0		0	-	0	++	+	++	++	0	++		Overall the site scores as positive  Environmental – Scores neutral; edge of settlement, FZ1, low susceptibility GWF, insignificant area potentially susceptible to SWF (CC). Biodiversity impact uncertain; rough grass land, part cultivated, surrounded by mature hedgerow / trees. Loss of agricultural (1-3) land.  Social – Scores positively; edge of settlement, good access to local healthcare service, education facilities, peak time public transport links, leisure and cultural opportunities.  Economic – Scores positively; edge of settlement, good access to employment, educational facilities, services / facilities, transport links. High speed broadband in vicinity. Town centre easily accessible from the site.

Site Ref	Settlement	Use	SA1	SA2	SA3	SA4	SA5	SA6	SA7	SA8	SA9	SA10	SA11	SA12	SA13	SA14	SA15	SA16	Overall Conclusion
NW06/1	N. Walsham	Residential	-	++	+	++	0	?	0	-	-	++	+	++	+	0	++	+	Overall the site scores as <b>positive</b> Environmental – Scores mixed; edge of settlement, FZ1, low susceptibility GWF, insignificant area potentially susceptible to SWF (CC). Potential to affect setting of Grade II Listed Building (Monument Cottage) & Scheduled Ancient Monument / Grade II Listed Cross (site of battle). Biodiversity impact uncertain; arable land, part of boundary comprised of mature hedgerow / trees. Loss of agricultural (1-3) land.  Social – Scores positively; edge of settlement, good access to local healthcare service, education facilities, peak time public transport links, leisure and cultural opportunities. Could provide significant public open space.  Economic – Scores positively; edge of settlement, good access to employment, services / facilities, transport links, access to educational facilities. High speed broadband in vicinity. Town centre easily accessible from the site.
NW07	N. Walsham	Residential	0	++	+	++	0	?	0	-	-	++	+	++	++	-	++	+	Overall the site scores as <b>positive</b> Environmental – Scores mixed; edge of settlement, part PDL, FZ1, low susceptibility GWF, insignificant area potentially susceptible to SWF (CC). Potential to affect setting of Scheduled Ancient Monument / Grade II Listed Cross (Stump Cross). Biodiversity impact uncertain; part PDL, part grass / cultivated, mature trees / hedgerow around and within boundary (TPO alongside access). Loss of agricultural (1-3) land.  Social – Scores positively; edge of settlement, good access to local healthcare service, education facilities, peak time public transport links, leisure and cultural opportunities.  Economic – Scores positively; edge of settlement, good access to employment (but loss of undesignated employment land), educational facilities, services / facilities, transport links. High speed broadband in vicinity. Town centre easily accessible from the site.
NW08	N. Walsham	Residential		2	+	++	-	-	?		-	-	+	++	0	0	-	~	Overall the site scores as negative  Environmental – Scores negatively; remote location, FZ1, low susceptibility GWF, insignificant area potentially susceptible to SWF (CC). Potential to affect setting of Grade II Listed Building (Monument Cottage), Scheduled Ancient Monument / Grade II Listed Standing Cross (site of battle) & Scheduled Ancient Monument (Cross). Rural; potential to increase light pollution, likely significant detrimental impact on landscape. Limited potential for remediation of contamination. Could impact on safeguarded mineral resources. Potential negative biodiversity impact; close proximity CWS (Lord Anson's Wood), SSSI (Westwick Lakes), arable, mature trees / hedgerow, around and within site, adjacent woodland. Localised potential to contribute to and / or impact on GI network. Part loss of agricultural (1-3) land.  Social – Scores negatively; remote location, services in adjacent settlement (some within 2km of site). Could provide significant public open space.  Economic – Scores mixed; remote location, likely to rely on car to access employment, educational facilities and services / facilities and town centre (adjacent settlement). Access to high speed broadband uncertain. Likely to rely on car.

Site Ref	Settlement	Use	SA1	SA2	SA3	SA4	SA5	SA6	SA7	SA8	SA9	SA10	SA11	SA12	SA13	SA14	SA15	SA16	Overall Conclusion
NW08/1	N. Walsham	Residential		++	+	++	-	-	+		-	++	+	++	+	0	++	+	Overall the site scores as <b>negative and positive</b>
																			Environmental – Scores negatively; edge of settlement, extends into open
																			countryside, FZ1, low susceptibility GWF, insignificant area potentially susceptible to
																			SWF (CC). Rural; potential to increase light pollution, likely significant detrimental
																			impact on landscape. Potential to affect setting of Scheduled Ancient Monument /
																			Grade II Listed Cross (Stump Cross). Potential negative biodiversity impact; close
																			proximity CWS (Weavers way), arable, mature trees / hedgerow to majority of
																			boundary. Localised potential to contribute to GI network. Loss of agricultural (1-3) land.
																			Social – Scores positively; edge of settlement, good access to local healthcare service,
																			education facilities, peak time public transport links, leisure and cultural
																			opportunities.
																			Economic – Scores positively; edge of settlement, good access to employment,
																			services / facilities, transport links, access to educational facilities. High speed
																			broadband in vicinity. Town centre easily accessible from the site.
NW08/2	N. Walsham	Residential	-	++	+	++	0	?	?	-	-	++	+	++	++	0	++	+	Overall the site scores as <b>positive</b>
																			Environmental – Scores mixed; edge of settlement, FZ1, low susceptibility GWF,
																			insignificant area potentially susceptible to SWF (CC). Potential to affect setting of
																			Scheduled Ancient Monument / Grade II Listed Cross (Stump Cross). Biodiversity
																			impact uncertain; arable land, surrounded by mature hedgerow / trees. Localised potential to contribute to and / or impact on GI network. Loss of agricultural (1-3)
																			land.
																			Social – Scores positively; edge of settlement, good access to local healthcare service,
																			education facilities, peak time public transport links, leisure and cultural
																			opportunities. Could provide significant public open space.
																			Economic – Scores positively; edge of settlement, good access to employment,
																			educational facilities, services / facilities, transport links. High speed broadband in
																			vicinity. Town centre easily accessible from the site.
NW09	N. Walsham	Residential	-	++	+	++	0	-	0	-	0	++	+	++	++	0	++	+	Overall the site scores as <b>positive</b>
																			Environmental – Scores mixed; edge of settlement, FZ1, low susceptibility GWF, not considered at risk of SWF (CC). Potential negative biodiversity impact; close proximity
																			CWS (Weavers Way) rough grass / scrub, many mature trees to boundary. Loss of
																			agricultural (1-3) land.
																			Social – Scores positively; edge of settlement, good access to local healthcare service,
																			education facilities, peak time public transport links, leisure and cultural
																			opportunities.
																			Economic – Scores positively; edge of settlement, good access to employment,
																			educational facilities, services / facilities, transport links. High speed broadband in
																			vicinity. Town centre easily accessible from the site.

Site Ref	Settlement	Use	SA1	SA2	SA3	SA4	SA5	SA6	SA7	SA8	SA9	SA10	SA11	SA12	SA13	SA14	SA15	SA16	Overall Conclusion
NW11	N. Walsham	Residential	-	++	+	++	0	-	?	-	0	++	+	++	++	0	++	+	Overall the site scores as <b>positive</b> Environmental – Scores mixed; edge of settlement, FZ1, low susceptibility GWF, not considered at risk of SWF (CC). Potential negative biodiversity impact; adjacent CWS (Weavers Way), arable, mature trees / hedgerow to parts of boundary. Localised potential to contribute to and / or impact on GI network. Loss of agricultural (1-3) land.  Social – Scores positively; edge of settlement, good access to local healthcare service, education facilities, peak time public transport links, leisure and cultural opportunities.  Economic – Scores positively; edge of settlement, good access to employment, educational facilities, services / facilities, transport links. High speed broadband in vicinity. Town centre easily accessible from the site.
NW14/53	N. Walsham	Residential	-	++	+	++	+	?	0	-	0	++	+	++	+	-	++	+	Overall the site scores as <b>positive</b> Environmental – Scores mixed; edge of settlement, FZ1, low susceptibility GWF, not considered at risk of SWF (CC). Potential for remediation of contamination. Biodiversity impact uncertain; green field land (possibly grazing), scrub, surrounded by mature hedgerow / trees. Loss of agricultural (1-3) land.  Social – Scores positively; edge of settlement, good access to local healthcare service, education facilities, peak time public transport links, leisure and cultural opportunities.  Economic – Scores positively; edge of settlement, good access to employment (some potential loss of small area of vacant designated employment land), services / facilities, transport links, access to educational facilities. High speed broadband in vicinity. Town centre easily accessible from the site.
NW15	N. Walsham	Residential	-	?	2	++	0	?	?	-	0	++	+	++	+	0	++	+	Overall the site scores as <b>positive</b> Environmental – Scores mixed; edge of settlement, FZ1, low / moderate to high susceptibility GWF, insignificant area potentially susceptible to SWF (CC). Could impact on allocated waste site. Biodiversity impact uncertain; arable land, mature hedgerow / trees around and within site. Localised potential to contribute to and / or impact on GI network. Part loss of agricultural (1-3) land.  Social – Scores positively; edge of settlement, good access to local healthcare service, education facilities, peak time public transport links, leisure and cultural opportunities.  Economic – Scores positively; edge of settlement, good access to employment, services / facilities, transport links, access to educational facilities. High speed broadband in vicinity. Town centre easily accessible from the site.

Site Ref	Settlement	Use	SA1	SA2	SA3	SA4	SA5	SA6	SA7	SA8	SA9	SA10	SA11	SA12	SA13	SA14	SA15	SA16	Overall Conclusion
NW15/1	N. Walsham	Residential	0	ì	~	++	0	?	?	-	0	++	+	++	+	0	++	+	Overall the site scores as <b>positive</b> Environmental – Scores neutral; edge of settlement, FZ1, low / moderate to high susceptibility GWF, insignificant area potentially susceptible to SWF (CC). Could impact on allocated waste site. Biodiversity impact uncertain; arable land, mature hedgerow / trees to majority of boundaries. Localised potential to contribute to and / or impact on GI network.  Part loss of agricultural (1-3) land.  Social – Scores positively; edge of settlement, good access to local healthcare service, education facilities, peak time public transport links, leisure and cultural opportunities.  Economic – Scores positively; edge of settlement, good access to employment, services / facilities, transport links, access to educational facilities. High speed broadband in vicinity. Town centre easily accessible from the site.
NW16	N. Walsham	Residential	-	++	~	++	0	-	?	-	-	++	+	++	+	0	++	+	Overall the site scores as negative and positive  Environmental – Scores negatively; edge of settlement, FZ1, low / low to moderate susceptibility GWF, small area potentially susceptible to SWF (CC). Potential to affect setting of Grade II Listed Building (The Thatched Cottage). Potential negative biodiversity impact; immediately adjacent CWS (Paston Way & Knapton Cutting), arable, mature trees / hedgerow to majority of boundary. Localised potential to contribute to and / or impact on GI network. Loss of agricultural (1-3) land.  Social – Scores positively; edge of settlement, good access to local healthcare service, education facilities, peak time public transport links, leisure and cultural opportunities.  Economic – Scores positively; edge of settlement, good access to employment, services / facilities, transport links, access to educational facilities. High speed broadband in vicinity. Town centre easily accessible from the site.
NW16/1 (Reduced parcel of NW16)	N. Walsham	Residential	-	++	~	++	0		?	-	0	++	+	++	+	0	++	+	Overall the site scores as <b>negative and positive</b> Environmental – Scores negatively; edge of settlement, FZ1, low / low to moderate susceptibility GWF, small area potentially susceptible to SWF (CC). Potential negative biodiversity impact; part adjacent CWS (Paston Way & Knapton Cutting), arable, mature trees / hedgerow around part of site. Localised potential to contribute to and / or impact on GI network. Loss of agricultural (1-3) land.  Social – Scores positively; edge of settlement, good access to local healthcare service, education facilities, peak time public transport links, leisure and cultural opportunities.  Economic – Scores positively; edge of settlement, good access to employment, services / facilities, transport links, access to educational facilities. High speed broadband in vicinity. Town centre easily accessible from the site.

Site Ref	Settlement	Use	SA1	SA2	SA3	SA4	SA5	SA6	SA7	SA8	SA9	SA10	SA11	SA12	SA13	SA14	SA15	SA16	Overall Conclusion
NW17	N. Walsham	Residential		++	+	++	-	-	0		0	+	+	++	***	0	++	0	Overall the site scores as negative  Environmental – Scores negatively; loosely related to settlement, FZ1, low susceptibility GWF, not considered at risk of SWF (CC). Rural; potential to increase light pollution, likely detrimental impact on landscape. Potential negative biodiversity impact; close proximity CWS (Alder Carr), green field land (possibly grazing), heavily treed boundary. Loss of agricultural (1-3) land.  Social – Scores positively; loosely related to settlement, good access to local healthcare service, education facilities, access to peak time public transport links, leisure and cultural opportunities.  Economic – Scores positively; loosely related to settlement, good access to employment, educational facilities, access to transport links, services / facilities. High speed broadband in vicinity. Town centre easily accessible from the site. Likely to rely on car.
NW18/1	N. Walsham	Residential	-	++	+	++	-	-	0	1	-	+	+	++	++	0	++	0	Overall the site scores as negative  Environmental – Scores negatively; loosely related to settlement, low to moderate susceptibility GWF, not considered at risk of SWF (CC). Rural; potential to increase light pollution, likely detrimental impact on landscape. Potential to affect setting of Grade II Listed Building (Melbourne House). Potential negative biodiversity impact; close proximity CWSs (Alder Carr, Spa Common), green field land (possibly grazing), small woodland, mature hedgerow / trees to majority of boundaries. Would utilise mostly non-agricultural grade land.  Social – Scores positively; loosely related to settlement, good access to local healthcare service, education facilities, access to peak time public transport links, leisure and cultural opportunities.  Economic – Scores positively; loosely related to settlement, good access to employment, educational facilities, access to transport links, services / facilities. High speed broadband in vicinity. Town centre easily accessible from the site. Likely to rely on car.
NW19	N. Walsham	Residential	+	++	~	~	0	-	0		-	+	+	++	++	-	++	+	Overall the site scores as negative and positive  Environmental – Scores negatively; edge of settlement, FZ1, low to moderate susceptibility GWF, approximately one third of site potentially susceptible to SWF (CC). Potential to affect setting of Grade II Listed Building (Melbourne House).  Potential negative biodiversity impact; adjacent CWS (Alder Carr), close proximity CWS (Spa Common), part PDL, caravan / chalet park, mature trees around & within site (subject to TPOs). Some loss of agricultural (1-3) land.  Social – Scores positively; edge of settlement, good access to local healthcare service, education facilities, access to peak time public transport links, leisure and cultural opportunities.  Economic – Scores positively; edge of settlement, good access to employment (but loss of business), educational facilities, access to transport links, services / facilities. High speed broadband in vicinity. Town centre easily accessible from the site.

Site Ref	Settlement	Use	SA1	SA2	SA3	SA4	SA5	SA6	SA7	SA8	SA9	SA10	SA11	SA12	SA13	SA14	SA15	SA16	Overall Conclusion
-	N. Walsham	Residential	-	++	+	++	0	-	?	-	0	++	+	++	++	0	++		Overall the site scores as <b>positive</b>
																			Environmental – Scores mixed; edge of settlement, FZ1, low to moderate susceptibility GWF, not considered at risk of SWF (CC). Potential negative biodiversity impact; close proximity CWSs (Alder Carr, Spa Common), arable land, mature hedgerow / trees around and within site. Localised potential to contribute to and / or impact on GI network. Part loss of agricultural (1-3) land.  Social – Scores positively; edge of settlement, good access to local healthcare service, education facilities, peak time public transport links, leisure and cultural opportunities.  Economic – Scores positively; edge of settlement, good access to employment, educational facilities, services / facilities, transport links. High speed broadband in vicinity. Town centre easily accessible from the site.
NW21	N. Walsham	Residential	-	++	+	**	0	-	0	-	0	+	+	++	+	0	++	0	Overall the site scores as positive  Environmental – Scores mixed; edge of settlement, FZ1, low to moderate susceptibility GWF, small area potentially susceptible to SWF (CC). Potential negative biodiversity impact; close proximity CWS (Spa Common), arable / grazing land, mature hedgerow / trees to majority of boundaries. Loss of agricultural (1-3) land.  Social – Scores positively; edge of settlement, good access to local healthcare service, education facilities, access to peak time public transport links, leisure and cultural opportunities.  Economic – Scores positively; edge of settlement, good access to educational facilities, services / facilities, access to employment, transport links. High speed broadband in vicinity. Town centre easily accessible from the site. Likely to rely on car.
NW22	N. Walsham	Residential		++	+	++	-	-	0		0	+	+	++	+	0	++		Overall the site scores as negative  Environmental – Scores negatively; edge of settlement, extends into open countryside, FZ1, low susceptibility GWF, small areas potentially susceptible to SWF (CC). Rural; potential to increase light pollution, likely significant detrimental impact on landscape. Limited potential for remediation of contamination. Potential negative biodiversity impact; part arable, part woodland (subject to TPO), part adjacent woodland. Loss of mostly agricultural (1-3) land.  Social – Scores positively; edge of settlement, good access to education facilities, peak time public transport links, access to local healthcare service, leisure and cultural opportunities.  Economic – Scores neutral; edge of settlement, good access to educational facilities, services / facilities, access to employment, transport links. Access to high speed broadband uncertain. Town centre easily accessible from the site. Likely to rely on car.

Site Ref	Settlement	Use	SA1	SA2	SA3	SA4	SA5	SA6	SA7	SA8	SA9	SA10	SA11	SA12	SA13	SA14	SA15	SA16	Overall Conclusion
NW23	N. Walsham	Residential	-	++	+	++	+	?	?	-	0	++	+	++	++	0	++	+	Overall the site scores as <b>positive</b> Environmental – Scores mixed; edge of settlement, FZ1, low susceptibility GWF, insignificant area potentially susceptible to SWF (CC). Potential for remediation of contamination. Biodiversity impact uncertain; arable, grass / trees to boundaries, small woodland adjacent north east corner. Localised potential to contribute to and / or impact on GI network. Loss of mostly agricultural (1-3) land.  Social – Scores positively; edge of settlement, good access to local healthcare service, education facilities, peak time public transport links, leisure and cultural opportunities.  Economic – Scores positively; edge of settlement, good access to employment, educational facilities, services / facilities, transport links. High speed broadband in vicinity. Town centre easily accessible from the site.
NW24 & NW43	N. Walsham	Residential	-	++	+	++	0	?	0	-	0	++	+	++	++	0	++	+	Overall the site scores as <b>positive</b> Environmental – Scores neutral; edge of settlement, FZ1, low susceptibility GWF, insignificant area potentially susceptible to SWF (CC). Biodiversity impact uncertain; arable land, mature hedgerow / trees around and within site, adjacent small woodland. Loss of mostly agricultural (1-3) land.  Social – Scores positively; edge of settlement, good access to local healthcare service, education facilities, peak time public transport links, leisure and cultural opportunities.  Economic – Scores positively; edge of settlement, good access to employment, educational facilities, services / facilities, transport links. High speed broadband in vicinity. Town centre easily accessible from the site.
NW25	N. Walsham	Residential	**	++	~	~	+	?	0	+	0	++	+	++	**	0	++	++	Overall the site scores as <b>positive</b> Environmental – Scores positively; within settlement, part PDL, FZ1, low susceptibility GWF, approximately one third of site potentially susceptible to SWF (CC). Potential for remediation of contamination. Potential for enhancement of townscape.  Biodiversity impact uncertain; part PDL (demolished factory) overgrown land, mature trees / shrubs to approximately half of site. No loss of agricultural (1-3) land.  Social – Scores positively; within settlement, good access to local healthcare service, education facilities, peak time public transport links, leisure and cultural opportunities.  Economic – Scores positively; within settlement, good access to employment, educational facilities, services / facilities, transport links. High speed broadband in vicinity. Town centre easily accessible from the site.

Site Ref	Settlement	Use	SA1	SA2	SA3	SA4	SA5	SA6	SA7	SA8	SA9	SA10	SA11	SA12	SA13	SA14	SA15	SA16	Overall Conclusion
NW26	N. Walsham	Residential		++	+	++	-	?	0		0	-	+	++	0	0	-		Overall the site scores as negative  Environmental – Scores negatively; remote from settlement, FZ1, low susceptibility  GWF, not considered at risk of SWF (CC). Rural; potential to increase light pollution,  likely significant detrimental impact on landscape. Biodiversity impact uncertain;  arable land, surrounded by mature hedgerow / trees, tree belt to north east  boundary and adjacent south east corner. Loss of agricultural (1-3) land.  Social – Scores negatively; remote from settlement, services in adjacent settlement  (some within 2km of site).  Economic – Scores mixed; remote from settlement, likely to rely on car to access  employment, educational facilities and services / facilities and town centre (adjacent  settlement). Access to high speed broadband uncertain. Likely to rely on car.
NW28/1	N. Walsham	Residential	-	++	+	++	0	-	~	-	0	++	+	++	++	0	++		Overall the site scores as <b>positive</b> Environmental – Scores mixed; edge of settlement, FZ1, low susceptibility GWF, insignificant area potentially susceptible to SWF (CC). Potential negative biodiversity impact; close proximity CWS (Weavers Way), arable, mature trees / hedgerow to parts of boundary. Localised potential to contribute to and / or impact on GI network. Loss of mostly agricultural (1-3) land.  Social – Scores positively; edge of settlement, good access to local healthcare service, education facilities, peak time public transport links, leisure and cultural opportunities.  Economic – Scores positively; edge of settlement, good access to employment, educational facilities, services / facilities, transport links. High speed broadband in vicinity. Town centre easily accessible from the site.
NW28/2	N. Walsham	Residential		++	+	++	-	-	?		0	++	+	++	++	0	++	+	Overall the site scores as negative and positive  Environmental – Scores negatively; edge of settlement, extends into open countryside, FZ1, low susceptibility GWF, not considered at risk of SWF (CC). Rural; potential to increase light pollution, likely significant detrimental impact on landscape. Potential negative biodiversity impact; immediately adjacent CWS (Weavers Way), arable, mature trees / hedgerow part boundary, grass verge / drainage ditch. Localised potential to contribute to and / or impact on GI network. Loss of agricultural (1-3) land.  Social – Scores positively; edge of settlement, good access to local healthcare service, education facilities, peak time public transport links, leisure and cultural opportunities.  Economic – Scores positively; edge of settlement, good access to employment, educational facilities, services / facilities, transport links. High speed broadband in vicinity. Town centre easily accessible from the site.

Site Ref	Settlement	Use	SA1	SA2	SA3	SA4	SA5	SA6	SA7	SA8	SA9	SA10	SA11	SA12	SA13	SA14	SA15	SA16	Overall Conclusion
NW28a	N. Walsham	Residential	0	++	+	++	0	-	?	-	0	~	+	++	++	0	++	+	Overall the site scores as negative and positive
																			Environmental – Scores mixed; edge of settlement, small area PDL, FZ1, low susceptibility GWF, small area potentially susceptible to SWF (CC). Potential negative biodiversity impact; close proximity CWS (Weavers Way), sports pitches, surrounded by mature hedgerow / trees, close proximity pond. Localised potential to contribute to and / or impact on GI network. Some loss of agricultural (1-3) land.  Social – Scores mixed; edge of settlement, good access to local healthcare service, education facilities, peak time public transport links, leisure and cultural opportunities. Would result in loss of open land area (sports pitches).  Economic – Scores positively; edge of settlement, good access to employment, educational facilities, services / facilities, transport links. High speed broadband in vicinity. Town centre easily accessible from the site.
NW30	N. Walsham	Residential	~	++	+	++	+	?	0	0	-	++	+	++	++		++	++	Overall the site scores as <b>positive</b> Environmental – Scores mixed; within settlement, part PDL, FZ1, low susceptibility GWF, not considered at risk of SWF (CC). Potential to affect setting of Scheduled Ancient Monument / Grade II Listed Cross (Stump Cross). Potential for remediation of contamination. Biodiversity impact uncertain; part PDL, part mown / rough grass, mature trees / hedgerow to boundary. Loss of agricultural (1-3) land.  Social – Scores positively; within settlement, good access to local healthcare service, education facilities, peak time public transport links, leisure and cultural opportunities.  Economic – Scores positively; within settlement, good access to employment (but loss of business), educational facilities, services / facilities, transport links. High speed broadband in vicinity. Town centre easily accessible from the site.
NW31	N. Walsham	Residential	+	++	+	++	+	+	0	0	0	++	+	++	++		++	++	Overall the site scores as <b>positive</b> Environmental – Scores positively; within settlement, FZ1, low susceptibility GWF, insignificant area potentially susceptible to SWF (CC). Potential for remediation of contamination. Limited biodiversity potential; mown grass, concrete access and fencing to boundary. No loss of agricultural (1-3) land.  Social – Scores positively; within settlement, good access to local healthcare service, education facilities, peak time public transport links, leisure and cultural opportunities.  Economic – Scores positively; within settlement, good access to employment (but loss of designated employment land (un-used)), educational facilities, services / facilities, transport links. High speed broadband in vicinity. Town centre easily accessible from the site.

Site Ref	Settlement	Use	SA1	SA2	SA3	SA4	SA5	SA6	SA7	SA8	SA9	SA10	SA11	SA12	SA13	SA14	SA15	SA16	Overall Conclusion
NW34	N. Walsham	Residential		++	+	++	-		0	-	0	+	+	++	**	0	++	0	Overall the site scores as negative  Environmental – Scores negatively; loosely related to settlement, FZ1, low susceptibility GWF, insignificant area potentially susceptible to SWF (CC). Rural; potential to increase light pollution, likely detrimental impact on landscape. Potential negative biodiversity impact; close proximity CWSs (Alder Carr, Spa Common), grazing land, surrounded by mature hedgerow / trees. Loss of agricultural (1-3) land.  Social – Scores positively; loosely related to settlement, good access to local healthcare service, education facilities, peak time public transport links, access to leisure and cultural opportunities.  Economic – Scores positively; loosely related to settlement, good access to employment, educational facilities, transport links, access to services / facilities. High speed broadband in vicinity. Town centre accessible from the site. Likely to rely on car.
NW36	N. Walsham	Residential		++	+	++			?		0	-	+	**	0	0	-	0	Overall the site scores as negative  Environmental – Scores negatively; removed from settlement, FZ1, low susceptibility  GWF, not considered at risk of SWF (CC). Rural; potential to increase light pollution,  likely significant detrimental impact on landscape. Potential negative biodiversity  impact; close proximity CWS (Paston way and Knapton Cutting), grazing land,  surrounded by mature hedgerow / trees. Localised potential to contribute to and / or  impact on GI network. Loss of agricultural (1-3) land.  Social – Scores negatively; removed from settlement, services in adjacent settlement  (some within 2km of site).  Economic – Scores mixed; removed from settlement, likely to rely on car to access  employment, educational facilities and services / facilities and town centre (adjacent  settlement). High speed broadband in vicinity. Likely to rely on car.
NW40	N. Walsham	Residential		++	+	++	-	-	0	-	0	-	+	++	++	0	-	0	Overall the site scores as <b>negative</b> Environmental – Scores negatively; removed from settlement, FZ1, low susceptibility GWF, not considered at risk of SWF (CC). Rural; potential to increase light pollution, likely detrimental impact on landscape. Potential negative biodiversity impact; close proximity CWSs (Alder Carr, Spa Common), grazing, surrounded by mature hedgerow / trees. Loss of agricultural (1-3) land.  Social – Scores negatively; removed from settlement, services in adjacent settlement (some within 2km of site).  Economic – Scores mixed; removed from settlement, likely to rely on car to access employment, educational facilities and services / facilities and town centre (adjacent settlement). High speed broadband in vicinity. Likely to rely on car.

Site Ref	Settlement	Use	SA1	SA2	SA3	SA4	SA5	SA6	SA7	SA8	SA9	SA10	SA11	SA12	SA13	SA14	SA15	SA16	Overall Conclusion
NW41	N. Walsham		-	++	+	++	~		0	1	-	++	+	++	+	0	***	+	Overall the site scores as <b>negative</b> and <b>positive</b> Environmental – Scores negatively; edge of settlement but more rural; FZ1, low susceptibility GWF, small area potentially susceptible to SWF (CC). Rural; potential to increase light pollution, likely significant detrimental impact on landscape. Potential to affect setting of Grade II Listed Buildings (Bradmoor Farmhouse & two barns). Limited potential for remediation of contamination. Potential negative biodiversity impact; close proximity CWS (Weavers Way), arable, surrounded by mix of grass verges, mature trees / hedgerow, adjacent pond. Loss of agricultural (1-3) land.  Social – Scores positively; edge of settlement, good access to local healthcare service, education facilities, peak time public transport links, leisure and cultural opportunities.  Economic – Scores positively; edge of settlement, good access to employment, services / facilities, transport links, access to educational facilities. High speed broadband in vicinity. Town centre easily accessible from the site.
NW42	N. Walsham	Residential	-	++	+	++	0	?	0	-	0	**	+	++	++	0	++	+	Overall the site scores as <b>positive</b> Environmental – Scores neutral; edge of settlement, FZ1, low susceptibility GWF, not considered at risk of SWF (CC). Biodiversity impact uncertain; grazing land surrounded by mature trees / shrubs, adjacent small woodland. Loss of mostly agricultural (1-3) land.  Social – Scores positively; edge of settlement, good access to local healthcare service, education facilities, peak time public transport links, leisure and cultural opportunities.  Economic – Scores positively; edge of settlement, good access to employment, educational facilities, services / facilities, transport links. High speed broadband in vicinity. Town centre easily accessible from the site.
NW44	N. Walsham	Residential	++	++	~	2	2	+	0	0	-	++	+	++	++	0	++	++	Overall the site scores as <b>positive</b> Environmental – Scores mixed; within settlement, mostly PDL, FZ1, low susceptibility GWF, approximately one third of site potentially susceptible to SWF (CC). Potential to affect settings of CA, Grade II* Listed Building (No.15 lvy Cottage, Aylsham Road), Grade II Listed Buildings (outbuilding south of No.15, garden walls of No.15, former girls' high school (Market Street), front wall of former girls' high school, No's. 3, 5, 7 & 9 (Market Street)). Limited biodiversity potential; PDL, group of mature trees. No loss of agricultural (1-3) land.  Social – Scores positively; within settlement, good access to local healthcare service, education facilities, peak time public transport links, leisure and cultural opportunities.  Economic – Scores positively; within settlement, good access to employment, educational facilities, services / facilities, transport links. High speed broadband in vicinity. Town centre easily accessible from the site.

Site Ref	Settlement	Use	SA1	SA2	SA3	SA4	SA5	SA6	SA7	SA8	SA9	SA10	SA11	SA12	SA13	SA14	SA15	SA16	Overall Conclusion
NW46	N. Walsham	Residential	-	++	+	++	-	?	?		0	+	+	++	++	0	++	0	Overall the site scores as negative and positive
																			Environmental – Scores mixed; edge of settlement, FZ1, low susceptibility GWF, not considered at risk of SWF (CC). Potential significant detrimental impact on landscape (loss of trees). Localised potential to contribute to and / or impact on GI network. Biodiversity impact uncertain; grazing /garden land, mature hedgerow / trees around and within site.  Loss of agricultural (1-3) land.  Social – Scores positively; edge of settlement, good access to education facilities, access to peak time public transport links, local healthcare service, leisure and cultural opportunities.  Economic – Scores positively; edge of settlement, good access to employment, educational facilities, access to transport links, services / facilities. High speed broadband in vicinity. Town centre accessible from the site. Likely to rely on car.
NW47	N. Walsham	Residential	-	++	~	~			0		0	-	+	**	0	0	-		Overall the site scores as <b>negative</b> Environmental – Scores negatively; removed from settlement, FZ1, low susceptibility GWF, small area potentially susceptible to SWF (CC). Rural; potential to increase light pollution, likely detrimental impact on landscape. Potential negative biodiversity impact; close proximity CWS (Spa Common), grazing, mature hedgerow / trees around and within site. Loss of agricultural (1-3) land.  Social – Scores negatively; removed from settlement, services in adjacent settlement (some within 2km of site).  Economic – Scores mixed; removed from settlement, likely to rely on car to access employment, educational facilities, services / facilities and town centre (adjacent settlement). High speed broadband in vicinity.
NW48	N. Walsham	Residential		++	+	+	-		0		0	-	+	++	0	0	-		Overall the site scores as negative  Environmental – Scores negatively; removed from settlement, part within FZ2, low susceptibility GWF, insignificant area potentially susceptible to SWF (CC). Rural; potential to increase light pollution, likely significant detrimental impact on landscape. Potential negative biodiversity impact; close proximity CWS (Spa Common), rough grass, mature trees around and within site. Loss of agricultural (1-3) land.  Social – Scores negatively; removed from settlement, services in adjacent settlement (some within 2km of site).  Economic – Scores mixed; removed from settlement, likely to rely on car to access employment, educational facilities, services / facilities and town centre (adjacent settlement). High speed broadband in vicinity.

Site Ref	Settlement	Use	SA1	SA2	SA3	SA4	SA5	SA6	SA7	SA8	SA9	SA10	SA11	SA12	SA13	SA14	SA15	SA16	Overall Conclusion
NW49	N. Walsham	Residential	-	++	+	++	0		ŷ.	-	0	++	+	++	++	0	++		Overall the site scores as negative and positive  Environmental – Scores mixed; edge of settlement, part PDL, FZ1, low susceptibility  GWF, not considered at risk of SWF (CC). Potential negative biodiversity impact; adjacent CWS (Weavers way), arable / grazing / garden, mature trees / hedgerow surrounding, adjacent copse. Localised potential to contribute to and / or impact on GI network. Loss of agricultural (1-3) land.  Social – Scores positively; edge of settlement, good access to local healthcare service, education facilities, peak time public transport links, leisure and cultural opportunities.  Economic – Scores positively; edge of settlement, good access to employment, educational facilities, services / facilities, transport links. High speed broadband in vicinity. Town centre easily accessible from the site.
NW50	N. Walsham	Residential		++	~	~			0		0	+	+	++	+	0	++		Overall the site scores as <b>negative and positive Environmental</b> – Scores negatively; loosely related to settlement, FZ1, low to moderate susceptibility GWF, approximately one third of site potentially susceptible to SWF (CC). Rural; potential to increase light pollution, likely detrimental impact on landscape. Potential negative biodiversity impact; close proximity CWSs (Alder Carr, Spa Common), grazing, mature hedgerow / trees around and within site. Loss of agricultural (1-3) land. <b>Social</b> – Scores positively; loosely related to settlement, good access to education facilities, access to local healthcare service, peak time public transport links, leisure and cultural opportunities. <b>Economic</b> – Scores positively; loosely related to settlement, good access to educational facilities, access to employment, services / facilities, transport links. High speed broadband in vicinity. Town centre easily accessible from the site. Likely to rely on car.
NW51	N. Walsham	Residential		++	+	++		-	0		0		+	++	0	0	~		Overall the site scores as <b>negative</b> Environmental – Scores negatively; removed from settlement, FZ1, low susceptibility GWF, not considered at risk of SWF (CC). Rural; potential to increase light pollution, likely significant detrimental impact on landscape (loss of trees). Potential negative biodiversity impact; woodland. Loss of agricultural (1-3) land.  Social – Scores negatively; removed from settlement, services in adjacent settlement (some within 2km of site).  Economic – Scores mixed; removed from settlement, likely to rely on car to access employment, educational facilities, services / facilities and town centre (adjacent settlement). High speed broadband in vicinity.

Site Ref	Settlement	Use	SA1	SA2	SA3	SA4	SA5	SA6	SA7	SA8	SA9	SA10	SA11	SA12	SA13	SA14	SA15	SA16	Overall Conclusion
NW52	N. Walsham	Residential		++	~	++	~	?	?		0	-	+	++	0	0	2	0	Overall the site scores as <b>negative</b> Environmental – Scores negatively; removed from settlement, FZ1, moderate to high susceptibility GWF, small area potentially susceptible to SWF (CC). Rural; potential to increase light pollution, likely detrimental impact on landscape. Potential for remediation of contamination. Biodiversity impact uncertain; arable land, surrounded by mature hedgerow / trees. Localised potential to contribute to and / or impact on GI network. Loss of agricultural (1-3) land.  Social – Scores negatively; removed from settlement, services in adjacent settlement (some within 2km of site).  Economic – Scores mixed; removed from settlement, likely to rely on car to access employment, educational facilities, services / facilities and town centre (adjacent settlement). High speed broadband in vicinity.
NW54	N. Walsham	Residential		++	+	++	~	?	0		0	-	+	++	0	0	~		Overall the site scores as <b>negative</b> Environmental – Scores mixed; removed from settlement, FZ1, low susceptibility  GWF, not considered at risk of SWF (CC). Rural; potential to increase light pollution,  likely significant detrimental impact on landscape. Biodiversity impact uncertain;  arable, surrounded by grass verges / mature trees / hedgerow, adjacent small  woodland (subject to TPO). Loss of agricultural (1-3) land.  Social – Scores negatively; removed from settlement, services in adjacent settlement  (some within 2km of site).  Economic – Scores mixed; removed from settlement, likely to rely on car to access  employment, educational facilities, services / facilities and town centre (adjacent  settlement). Access to high speed broadband uncertain.
NW55	N. Walsham	Residential		++	+	++		?	0		0	-	+	++	0	0		-	Overall the site scores as <b>negative</b> Environmental – Scores negatively; remote from settlement, FZ1, low to moderate susceptibility GWF, not considered at risk of SWF (CC). Rural; potential to increase light pollution, likely significant detrimental impact on landscape. Biodiversity impact uncertain; arable, surrounded by grass verges, some mature trees / hedgerow, close proximity small woodland. Loss of agricultural (1-3) land.  Social – Scores negatively; remote from settlement, services in adjacent settlement (some within 2km of site).  Economic – Scores negatively; remote from settlement, likely to result in reliance on car to access facilities. High speed broadband in vicinity.

Site Ref	Settlement	Use	SA1	SA2	SA3	SA4	SA5	SA6	SA7	SA8	SA9	SA10	SA1	1 SA12	SA13	SA14	SA15	SA16	Overall Conclusion
NW56	N. Walsham	Residential	-	++	+	++	0	?	0	-	0	+	+	+	0	0	++	0	Overall the site scores as <b>negative and positive Environmental</b> – Scores mixed; edge of settlement, FZ1, low susceptibility GWF, small area potentially susceptible to SWF (CC). Biodiversity impact uncertain; green field land (possibly grazing), surrounded by mature hedgerow / trees. Loss of agricultural (1-3) land. <b>Social</b> – Scores positively; edge of settlement, good access to local healthcare service, education facilities, peak time public transport links, leisure and cultural opportunities. Limited scope for open space provision. <b>Economic</b> – Scores neutral; edge of settlement, good access to employment, access to educational facilities, services / facilities, transport links. High speed broadband in vicinity. Town centre easily accessible from the site. Likely to rely on car.
NW57	N. Walsham	Residential		++	+	++	-	-	?		0	-	+	++	0	0	-	-	Overall the site scores as <b>negative</b> Environmental – Scores negatively; removed from settlement, FZ1, low susceptibility GWF, not considered at risk of SWF (CC). Rural; potential to increase light pollution, likely significant detrimental impact on landscape. Potential negative biodiversity impact; adjacent CWS (Weavers way), arable, grass verges, mature trees to parts of boundary. Localised potential to contribute to and / or impact on GI network. Loss of agricultural (1-3) land.  Social – Scores negatively; removed from settlement, services in adjacent settlement (some within 2km of site).  Economic – Scores negatively; removed from settlement, likely to result in reliance on car to access facilities. High speed broadband in vicinity.
NW58	N. Walsham	Residential		++	+	++		?	0		-	+	+	++	0	0	-	0	Overall the site scores as negative and positive  Environmental – Scores negatively; loosely related to settlement, FZ1, low susceptibility GWF, insignificant area potentially susceptible to SWF (CC). Part removed from built environment; potential to increase light pollution, likely detrimental impact on landscape. Potential to affect setting of Grade II Listed Buildings (Bradmoor Farmhouse & two barns). Biodiversity impact uncertain; arable, surrounded by grass verges / scrub / mature hedgerow / trees, pond adjacent. Loss of agricultural (1-3) land.  Social – Scores positively; loosely related to settlement, good access to local healthcare service, access to education facilities, peak time public transport links, leisure and cultural opportunities.  Economic – Scores neutral; loosely related to settlement, good access to employment, access to educational facilities, services / facilities, transport links. High speed broadband in vicinity. Town centre easily accessible from the site. Likely to rely on car.

Site Ref	Settlement	Use	SA1	SA2	SA3	SA4	SA5	SA6	SA7	SA8	SA9	SA10	SA11	SA12	SA13	SA14	SA15	SA16	Overall Conclusion
NW59	N. Walsham	1	0	++	~	++	+	?	0	0	0	++	+	++	0	-	++	+	Overall the site scores as neutral  Environmental – Scores neutral; within settlement, part PDL, FZ1, moderate to high susceptibility GWF, not considered at risk of SWF (CC). Potential for remediation of contamination. Biodiversity impact uncertain; outside storage, grass, mature trees to part boundary. Loss of agricultural (1-3) land.  Social – Scores positive; within settlement but removed from residential areas, good access to local healthcare service, access to education facilities, peak time public transport links, leisure and cultural opportunities.  Economic – Scores mixed; within settlement, good access to employment (but loss of designated employment land), access to educational facilities, services / facilities, transport links. High speed broadband in vicinity. Town centre easily accessible from the site. Likely to rely on car.
NW60	N. Walsham	Residential	-	++	+	++	0	-	0		-	++	+	**	0	0	-	0	Overall the site scores as <b>negative and positive Environmental</b> – Scores negative; edge of settlement, FZ1, low susceptibility GWF, insignificant area potentially susceptible to SWF (CC). Potential to affect settings of Grade II Listed Building (The Thatched Cottage) & Grade II* (Friends Meeting House). Potential negative biodiversity impact; close proximity CWS (Paston Way & Knapton Cutting), arable land, mature hedgerow / trees around and within parts of site. Loss of agricultural (1-3) land.  Social – Scores positively; edge of settlement, good access to local healthcare service, access to education facilities, peak time public transport links, leisure and cultural opportunities. <b>Economic</b> – Scores positively; edge of settlement, good access to employment, access to educational facilities, services / facilities, transport links. High speed broadband in vicinity. Town centre easily accessible from the site. Likely to rely on car.
NW61	N. Walsham	Residential		++	+	++		-	?	1	0	-	+	++	0	0	-	-	Overall the site scores as negative  Environmental – Scores negatively; remote from settlement, FZ1, low susceptibility  GWF, insignificant area potentially susceptible to SWF (CC). Rural; potential to increase light pollution, likely significant detrimental impact on landscape. Potential negative biodiversity impact; close proximity CWS (Weavers way), arable, grass, verges / some trees to boundary. Localised potential to contribute to and / or impact on GI network. Loss of agricultural (1-3) land.  Social – Scores negatively; remote from settlement, services in adjacent settlement (some within 2km of site).  Economic – Scores negatively; remote from settlement, likely to result in reliance on car to access facilities. Access to high speed broadband uncertain.

Site Ref	Settlement	Use	SA1	SA2	SA3	SA4	SA5	SA6	SA7	SA8	SA9	SA10	SA11	SA12	SA13	SA14	SA15	SA16	Overall Conclusion
SH10	Sheringham	Residential	0	++	+	++	+	-	0	0	0	~	+	++	+	0	++	++	Overall the site scores as neutral  Environmental – Scores neutral; within settlement, FZ1, low susceptibility GWF, not considered at risk of SWF (CC). Potential for remediation of contamination. Potential negative biodiversity impact; within AONB, close proximity CWS (Pretty Corner & The Plains), SAC (Norfolk Valley Fens) & SSSI (Sheringham & Beeston Regis Commons), part deciduous woodland, mature trees around and within site, rough grassland. Loss of agricultural (1-3) land.  Social – Scores mixed; within settlement, good access to local healthcare service, education facilities, peak time public transport links, leisure and cultural opportunities. Would result in loss of designated open land area.  Economic – Scores positively; within settlement, good access to employment, educational facilities, services / facilities, transport links. High speed broadband in vicinity. Town centre easily accessible from the site.
SH11	Sheringham	Residential	0	++	+	++	~	-	0	0	0	++	+	++	+	0	++	++	Overall the site scores as positive  Environmental – Scores neutral; within settlement, FZ1, low susceptibility GWF, not considered at risk of SWF (CC). Potential negative biodiversity impact; part within AONB, close proximity CWS (Pretty Corner & The Plains), SAC (Norfolk Valley Fens) & SSSI (Sheringham & Beeston Regis Commons), maintained grassland, mature trees across the site (TPO). Loss of agricultural (1-3) land.  Social – Scores positively; within settlement, good access to local healthcare service, education facilities, peak time public transport links, leisure and cultural opportunities.  Economic – Scores positively; within settlement, good access to employment, educational facilities, services / facilities, transport links. High speed broadband in vicinity. Town centre easily accessible from the site.
SH13	Sheringham	Residential	-	++	+	++	0	-	?		-	++	+	++	+	0	++	+	Overall the site scores as <b>negative and positive Environmental</b> – Scores negative; edge of settlement, FZ1, low susceptibility GWF, not considered at risk of SWF (CC). Potential to affect setting of CA. Potential negative biodiversity impact; adjacent AONB, arable land, surrounded by mature hedgerow / trees. Localised potential to contribute to and / or impact on GI network. Loss of agricultural (1-3) land. <b>Social</b> – Scores positively; edge of settlement, good access to local healthcare service, education facilities, peak time public transport links, leisure and cultural opportunities. <b>Economic</b> – Scores positively; edge of settlement, good access to employment, educational facilities, services / facilities, transport links. High speed broadband in vicinity. Town centre easily accessible from the site.

Site Ref	Settlement	Use	SA1	SA2	SA3	SA4	SA5	SA6	SA7	SA8	SA9	SA10	SA11	SA12	SA13	SA14	SA15	SA16	Overall Conclusion
SH16	Sheringham	Residential	-	++	+	-	+		,	-		~	+	++	+	0	++	0	Overall the site scores as negative  Environmental – Scores negative; edge of settlement, adjacent CERZ, FZ1, low susceptibility GWF, insignificant area potentially susceptible to SWF (CC). Prominent site, divided by railway, likely significant detrimental impact on landscape. Potential to affect settings of Scheduled Ancient Monument & Grade I Listed Building (Augustinian Priory Church), Grade II Listed Building (Abbey Farmhouse) and CA. Potential for remediation of contamination. Potential negative biodiversity impact; close proximity AONB, SAC (Norfolk Valley Fens), SSSIs (Beeston Cliffs & Sheringham and Beeston Regis Commons), part arable, part scrub with many mature trees. Localised potential to contribute to and / or impact on GI network. Loss of agricultural (1-3) land.  Social – Scores mixed; edge of settlement, good access to local healthcare service, peak time public transport links, access to education facilities, leisure and cultural opportunities. Would result in partial loss of proposed designated open land area.  Economic – Scores neutral; edge of settlement, good access to employment, access to educational facilities, services / facilities, transport links. High speed broadband in vicinity. Town centre easily accessible from the site. Likely to rely on car.
SH16/1	Sheringham	Residential	0	++	+	++	0		?			+	+	++	+	0	++	0	Overall the site scores as <b>negative</b> Environmental – Scores negatively; edge of settlement, FZ1, low susceptibility GWF, not considered at risk of SWF (CC). Potential to affect settings of Scheduled Ancient Monument & Grade I Listed Building (Augustinian Priory Church) and CA. Potential negative biodiversity impact; close proximity SAC (Norfolk Valley Fens), SSSIs (Beeston Cliffs & Sheringham and Beeston Regis Commons), arable / grazing, mature trees / hedgerow surrounding, adjacent scrub land. Localised potential to contribute to and / or impact on GI network. Part loss of agricultural (1-3) land.  Social – Scores positively; edge of settlement, good access to local healthcare service, peak time public transport links, access to education facilities, leisure and cultural opportunities.  Economic – Scores neutral; edge of settlement, good access to employment, access to educational facilities, services / facilities, transport links. High speed broadband in vicinity. Town centre easily accessible from the site. Likely to rely on car.

Site Ref	Settlement	Use	SA1	SA2	SA3	SA4	SA5	SA6	SA7	SA8	SA9	SA10	SA11	SA12	SA13	SA14	SA15	SA16	Overall Conclusion
SH17	Sheringham	Residential	+	++	+	++	0	-	+	-		++	+	++	+	0	++	+	Overall the site scores as <b>negative and positive Environmental</b> – Scores mixed; edge of settlement, FZ1, low susceptibility GWF, small area (part within site and along north & east boundaries) potentially susceptible to SWF (CC). Potential to affect settings of Scheduled Ancient Monument & Grade I Listed Building (Augustinian Priory Church) and CA. Potential negative biodiversity impact; close proximity SAC (Norfolk Valley Fens), SSSIs (Beeston Cliffs & Sheringham and Beeston Regis Commons), rough grass land, part maintained, pond, mature trees to east boundary and parts of south boundary. Localised potential to contribute to GI network. Would utilise mostly non-agricultural grade land. <b>Social</b> – Scores positively; edge of settlement, good access to local healthcare service, education facilities, peak time public transport links, leisure and cultural opportunities. <b>Economic</b> – Scores positively; edge of settlement, good access to employment, educational facilities, services / facilities, transport links. High speed broadband in vicinity. Town centre easily accessible from the site.
SH18/1A	Sheringham	Residential	-	++	+	++	0	-	Ç.	-	-	++	+	++	+	0	***	+	Overall the site scores as <b>negative and positive Environmental</b> – Scores negatively; edge of settlement, FZ1, low susceptibility GWF, not considered at risk of SWF (CC). Potential to affect setting of CA. Potential negative biodiversity impact; within AONB, close proximity CWS (Pretty Corner & The Plains), arable, adjacent woodland. Localised potential to contribute to and / or impact on GI network. Loss of agricultural (1-3) land. <b>Social</b> – Scores positively; edge of settlement, good access to local healthcare service, education facilities, peak time public transport links, leisure and cultural opportunities. <b>Economic</b> – Scores positively; edge of settlement, good access to employment, educational facilities, services / facilities, transport links. High speed broadband in vicinity. Town centre easily accessible from the site.
SH18/2	Sheringham	Residential		++	+	++	-	-	?	1	-	~	+	**	+	0	++	0	Overall the site scores as <b>negative Environmental</b> – Scores negatively; loosely related to settlement, FZ1, low susceptibility GWF, not considered at risk of SWF (CC). Rural; potential to increase light pollution, likely significant detrimental impact on landscape. Potential to affect setting of CA. Potential negative biodiversity impact; within AONB, close proximity CWS (Pretty Corner & The Plains), arable, adjacent woodland. Localised potential to contribute to and / or impact on GI network. Loss of agricultural (1-3) land. <b>Social</b> – Scores mixed; loosely related to settlement, good access to local healthcare service, education facilities, peak time public transport links, access to leisure and cultural opportunities. Likely to rely on car. <b>Economic</b> – Scores neutral; loosely related to settlement, good access to educational facilities, access to employment, services / facilities, transport links. Access to high speed broadband uncertain. Town centre accessible from the site.

Site Ref	Settlement	Use	SA1	SA2	SA3	SA4	SA5	SA6	SA7	SA8	SA9	SA10	SA11	SA12	SA13	SA14	SA15	SA16	Overall Conclusion
SH19	Sheringham	Residential	-	++	+	++	+	-	Ù.	-	-	++	+	++	+	0	++	+	Overall the site scores as <b>positive</b> Environmental – Scores mixed; edge of settlement, FZ1, low susceptibility GWF, not considered at risk of SWF (CC). Potential to affect setting of Grade II Listed Building (Ivy Farmhouse) and CA. Potential for remediation of contamination. Potential negative biodiversity impact; adjacent to (and part within) AONB, arable land, surrounded by mature hedgerow / trees, close to woodland. Localised potential to contribute to and / or impact on GI network. Loss of agricultural (1-3) land.  Social – Scores positively; edge of settlement, good access to local healthcare service, education facilities, peak time public transport links, leisure and cultural opportunities.  Economic – Scores positively; edge of settlement, good access to employment, educational facilities, services / facilities, transport links. High speed broadband in vicinity. Town centre easily accessible from the site.
SH20	Sheringham	Residential	-	++	+	++	0	-	0	-	0	++	+	++	+	0	++	+	Overall the site scores as <b>positive</b> Environmental – Scores mixed; edge of settlement, FZ1, low susceptibility GWF, insignificant area potentially susceptible to SWF (CC). Potential negative biodiversity impact; adjacent AONB, arable land, surrounded by mature hedgerow / trees. Loss of agricultural (1-3) land.  Social – Scores positively; edge of settlement, good access to local healthcare service, education facilities, peak time public transport links, leisure and cultural opportunities.  Economic – Scores positively; edge of settlement, good access to employment, educational facilities, services / facilities, transport links. High speed broadband in vicinity. Town centre easily accessible from the site.
SH22	Sheringham	Residential	-	++	2	2	-	-	0	1	0	~	+	++	+	0	++	0	Overall the site scores as <b>negative</b> Environmental – Scores negatively; loosely related to settlement, part PDL, FZ1, low susceptibility GWF, approximately half of site potentially susceptible to SWF (CC). Rural; potential to increase light pollution, likely significant detrimental impact on landscape. Potential negative biodiversity impact; part within AONB, close proximity SSSI & local geodiversity site (Weybourne Cliffs), part PDL, grass / scrub. Loss of agricultural (1-3) land.  Social – Scores mixed; loosely related to settlement, good access to local healthcare service, education facilities, peak time public transport links, access to leisure and cultural opportunities. Likely to rely on car.  Economic – Scores neutral; loosely related to settlement, good access to employment, access to educational facilities, services / facilities, transport links. High speed broadband in vicinity. Town centre accessible from the site. Likely to rely on car.

Site Ref	Settlement	Use	SA1	SA2	SA3	SA4	SA5	SA6	SA7	SA8	SA9	SA10	SA11	SA12	SA13	SA14	SA15	SA16	Overall Conclusion
SH23		Residential	++	++	+	++	+	+	0	0		++	+	+	+	0	++	++	Overall the site scores as <b>positive</b> Environmental – Scores positively; within settlement, PDL, low susceptibility GWF, not considered at risk of SWF (CC). Potential to affect setting of CA. Potential for remediation of contamination (PDL). Limited biodiversity potential; PDL. No loss of agricultural (1-3) land.  Social – Scores positively; within settlement, good access to local healthcare service, education facilities, peak time public transport links, leisure and cultural opportunities. Limited scope for open space provision.  Economic – Scores positively; within settlement, good access to employment, educational facilities, services / facilities, transport links. High speed broadband in vicinity. Town centre easily accessible from the site.
SH25	Sheringham	Residential		++	+	++	-	-	0		0	~	+	++	+	0	++		Overall the site scores as <b>negative</b> Environmental – Scores negatively; loosely related to settlement, FZ1, low susceptibility GWF, not considered at risk of SWF (CC). Rural; potential to increase light pollution, likely significant detrimental impact on landscape. Potential negative biodiversity impact; adjacent AONB, close proximity SSSI & local geodiversity site (Weybourne Cliffs), arable, mature hedgerow / trees around and within site. Loss of agricultural (1-3) land.  Social – Scores mixed; loosely related to settlement, good access to local healthcare service, education facilities, peak time public transport links, access to leisure and cultural opportunities. Likely to rely on car.  Economic – Scores neutral; loosely related to settlement, good access to employment, access to educational facilities, services / facilities, transport links. High speed broadband in vicinity. Town centre accessible from the site. Likely to rely on car.
ST03	Stalham	Residential	-	++	~	~	0	?	0		0	++	+	++	+	0	++		Overall the site scores as <b>positive</b> Environmental – Scores positively; edge of settlement, FZ1, low susceptibility GWF, approximately 1/3 of site potentially susceptible to SWF (CC). Biodiversity impact uncertain; arable land, part of boundary comprised of mature hedgerow / trees. Loss of agricultural (1-3) land.  Social – Scores positively; edge of settlement, good access to peak time public transport links, local healthcare service, education facilities, leisure and cultural opportunities.  Economic – Scores positively; edge of settlement, good access to employment, educational facilities, transport links and services / facilities. High speed broadband in vicinity. Town centre easily accessible from the site.

Site Ref	Settlement	Use	SA1	SA2	SA3	SA4	SA5	SA6	SA7	SA8	SA9	SA10	SA11	SA12	SA13	SA14	SA15	SA16	Overall Conclusion
ST04	Stalham	Residential		++	~	~	0	?	0	-	0	++	+	++	+	0	++		Overall the site scores as <b>positive</b> Environmental – Scores positively; edge of settlement, FZ1, low susceptibility GWF, approximately 1/6 of site potentially susceptible to SWF (CC). Biodiversity impact uncertain; arable land, part of boundary comprised of mature hedgerow / trees. Loss of agricultural (1-3) land.  Social – Scores positively; edge of settlement, good access to peak time public transport links, local healthcare service, education facilities, leisure and cultural opportunities.  Economic – Scores positively; edge of settlement, good access to employment, educational facilities, transport links and services / facilities. High speed broadband in vicinity. Town centre easily accessible from the site.
ST05	Stalham	Residential		++	+	++	0	3	Š	-	0	++	+	+	+	0	++		Overall the site scores as <b>positive</b> Environmental – Scores positively; part PDL, edge of settlement, FZ1, low susceptibility GWF, insignificant area potentially susceptible to SWF (CC). Biodiversity impact uncertain; mostly arable land, surrounded by mature hedgerow / trees. Localised potential to contribute to and / or impact on GI network. Loss of agricultural (1-3) land.  Social – Scores positively; edge of settlement, good access to peak time public transport links, local healthcare service, education facilities, leisure and cultural opportunities.  Economic – Scores positively; edge of settlement, good access to employment, educational facilities, transport links and services / facilities. High speed broadband in vicinity. Town centre easily accessible from the site.
ST06	Stalham	Residential	-	++	~	~	0	?	?	-	0	++	+	++	+	0	++		Overall the site scores as <b>positive</b> Environmental – Scores positively; edge of settlement, FZ1, low susceptibility GWF, small area potentially susceptible SWF (CC). Biodiversity impact uncertain; arable land, part of boundary comprised of mature hedgerow / trees. Localised potential to contribute to and / or impact on GI network. Loss of agricultural (1-3) land.  Social – Scores positively; edge of settlement, good access to peak time public transport links, local healthcare service, education facilities, leisure and cultural opportunities.  Economic – Scores positively; edge of settlement, good access to employment, educational facilities, transport links and services / facilities. High speed broadband in vicinity. Town centre easily accessible from the site.

Site Ref	Settlement	Use	SA1	SA2	SA3	SA4	SA5	SA6	SA7	SA8	SA9	SA10	SA11	SA12	SA13	SA14	SA15	SA16	Overall Conclusion
ST07	Stalham	Residential	+	++	+	++	0	-	0		-	+	+	+	+	0	++		Overall the site scores as <b>negative and positive Environmental</b> – Scores negatively; edge of settlement, FZ1, low susceptibility GWF, insignificant area potentially susceptible SWF (CC). Likely significant detrimental landscape impact (woodland). Potential to affect setting of Grade II Listed Building (Walnut Cottage). Potential negative biodiversity impact; close proximity CWS (Stalham Fen), woodland. No loss of agricultural (1-3) land. <b>Social</b> – Scores positively; edge of settlement, good access to peak time public transport links, local healthcare service, education facilities, leisure and cultural opportunities. <b>Economic</b> – Scores positively; edge of settlement, good access to employment, educational facilities, transport links and services / facilities. High speed broadband in vicinity. Town centre easily accessible from the site.
ST10	Stalham	Residential	-	++	+	++	-		0	-	0	~	+	+	+	0	0		Overall the site scores as <b>negative and positive Environmental</b> – Scores negatively; edge of settlement (small village), FZ1, low susceptibility GWF, not considered at risk of SWF (CC). Rural; potential to increase light pollution. Potential negative biodiversity impact; close proximity CWS (Stalham Fen), arable land, part of boundary comprised of mature hedgerow / trees. Loss of agricultural (1-3) land. <b>Social</b> – Scores mixed; edge of settlement (small village), good access to peak time public transport links. Local healthcare service, education facilities, leisure and cultural opportunities within adjacent settlement. <b>Economic</b> – Scores positively; edge of settlement (small village), good access to employment, educational facilities, transport links and services / facilities. High speed broadband in vicinity. Town centre (adjacent settlement) easily accessible from the site.
ST11	Stalham	Residential		++	+	++	-	?	0		0	-	+	++	2	0			Overall the site scores as <b>negative</b> Environmental – Scores negatively; rural, FZ1, low susceptibility GWF, not considered at risk of SWF (CC). Rural; potential to increase light pollution, likely significant detrimental impact on landscape, Biodiversity impact uncertain; grazing land with mature hedgerow / trees to majority of boundaries. Loss of agricultural (1-3) land.  Social – Scores negatively; rural location, services in adjacent settlement.  Economic – Scores negatively; rural location, reliance on car to access facilities. High speed broadband in vicinity.

Site Ref	Settlement	Use	SA1	SA2	SA3	SA4	SA5	SA6	SA7	SA8	SA9	SA10	SA11	SA12	SA13	SA14	SA15	SA16	Overall Conclusion
ST12	Stalham	Residential		++	+	++	-	_	0		0	~	+	++	+	0	0	+	Overall the site scores as <b>negative and positive</b>
																			Environmental – Scores negatively; edge of settlement (small village) but more rural; FZ1, low susceptibility GWF, insignificant area potentially susceptible to SWF (CC). Rural; potential to increase light pollution, likely significant detrimental impact on landscape. Potential negative biodiversity impact; close proximity CWS (Stalham Fen), National Park & SAC (The Broads), Ramsar & SPA (Broadland), SSSI (Ant Broads and Marshes), arable land, surrounded by mature hedgerow / trees. Loss of agricultural (1-3) land.  Social – Scores mixed; edge of settlement (small village), good access to peak time public transport links. Local healthcare service, education facilities, leisure and cultural opportunities within adjacent settlement.  Economic – Scores positively; edge of settlement (small village), good access to employment, educational facilities, transport links and services / facilities. High speed broadband in vicinity. Town centre (adjacent settlement) easily accessible from the site.
ST15	Stalham	Residential	++	++	~	++	+	-	0	+	0	++	+	++	+	-	++	++	Overall the site scores as <b>positive</b> Environmental – Scores positively; within settlement, PDL, FZ1, low to moderate susceptibility GWF, insignificant area potentially susceptible to SWF (CC). Potential for remediation of contamination. Potential townscape enhancement. Potential negative biodiversity impact; close proximity The Broads, PDL, mature trees / shrubs to boundary.  Social – Scores positively; within settlement, good access to peak time public transport links, local healthcare service, education facilities, leisure and cultural opportunities.  Economic – Scores mixed; within settlement, good access to employment (but loss of designated employment land), educational facilities, transport links and services / facilities. High speed broadband in vicinity. Town centre easily accessible from the site.
ST16	Stalham	Residential	-	++	~	+	0	-	?	-	0	++	+	++	+	-	++	++	Overall the site scores as <b>positive</b> Environmental – Scores mixed; edge of settlement, FZ1, low susceptibility GWF, some areas potentially susceptible to SWF (CC). Potential negative biodiversity impact; close proximity The Broads, arable land, mature hedgerow / trees around and within site. Localised potential to contribute to and / or impact on GI network. Loss of agricultural (1-3) land.  Social – Scores positively; edge of settlement, good access to peak time public transport links, local healthcare service, education facilities, leisure and cultural opportunities.  Economic – Scores positively; edge of settlement, good access to employment (but potential loss of designated undeveloped employment land), educational facilities, transport links and services / facilities. High speed broadband in vicinity. Town centre easily accessible from the site.

Site Ref	Settlement	Use	SA1	SA2	SA3	SA4	SA5	SA6	SA7	SA8	SA9	SA10	SA11	SA12	SA13	SA14	SA15	SA16	Overall Conclusion
ST17	Stalham	Residential		++	~	~	-		?		-	+	+	++	+	0	++	0	Overall the site scores as <b>negative</b> Environmental – Scores negatively; loosely related to settlement, part of site FZ2, moderate susceptibility GWF, some areas potentially susceptible to SWF (CC). Potential to affect setting of CA. Rural; potential to increase light pollution, likely significant detrimental impact on landscape. Potential negative biodiversity impact; adjacent National Park & SAC (The Broads), close proximity CWS (Stalham Fen), Ramsar & SPA (Broadland), SSSI (Ant Broads and Marshes), arable land, surrounded by mature hedgerow / trees. Localised potential to contribute to and / or impact on GI network. Loss of agricultural (1-3) land.  Social – Scores positively; loosely related to settlement, access to peak time public transport links, local healthcare service, education facilities, leisure and cultural opportunities is separated by main road.  Economic – Scores neutral; loosely related to settlement, likely to result in reliance on car to access facilities. High speed broadband in vicinity.
ST18/1	Stalham	Residential		++	~	+	-	?	?		0	+	+	++	+	0	++	0	Overall the site scores as negative  Environmental – Scores negatively; loosely related to the edge of settlement, FZ1, low susceptibility GWF, part potentially susceptible to SWF (CC). Rural; potential to increase light pollution, likely significant detrimental impact on landscape. Biodiversity impact uncertain; arable land, part of boundary comprised of mature hedgerow / trees. Localised potential to contribute to and / or impact on GI network. Loss of agricultural (1-3) land,  Social – Scores positively; loosely related to the edge of settlement, good access to peak time public transport links, local healthcare service, education facilities, leisure and cultural opportunities.  Economic – Scores neutral; loosely related to the edge of settlement, access to employment, educational facilities, transport links and services / facilities but likely to rely on car. High speed broadband in vicinity. Town centre accessible from the site.
ST19	Stalham	Residential	-	++	+	++	0	?	?	-	0	++	+	++	+	0	++	++	Overall the site scores as <b>positive</b> Environmental – Scores positively; edge of settlement, FZ1, low susceptibility GWF, not considered at risk of SWF (CC). Biodiversity impact uncertain; arable land, surrounded by mature hedgerow / trees. Localised potential to contribute to and / or impact on GI network. Loss of agricultural (1-3) land.  Social – Scores positively; edge of settlement, good access to peak time public transport links, local healthcare service, education facilities, leisure and cultural opportunities.  Economic – Scores positively; edge of settlement, good access to employment, educational facilities, transport links and services / facilities. High speed broadband in vicinity. Town centre easily accessible from the site.

Site Ref	Settlement	Use	SA1	SA2	SA3	SA4	SA5	SA6	SA7	SA8	SA9	SA10	SA11	SA12	SA13	SA14	SA15	SA16	Overall Conclusion
ST20	Stalham	Residential	-	++	+	++	-	<u>(</u>	0		0		+	+	+	0	0	0	Overall the site scores as <b>negative</b> Environmental – Scores negatively; part PDL (dwelling), loosely related to settlement, FZ1, low susceptibility GWF, not considered at risk of SWF (CC). Rural; potential to increase light pollution, likely significant detrimental impact on landscape. Biodiversity impact uncertain; garden land, mature hedgerow / trees around and within site. Loss of agricultural (1-3) land.  Social – Scores negatively; loosely related to settlement but with access to peak time public transport links, local healthcare service, education facilities, leisure and cultural opportunities.  Economic – Scores neutral; loosely related to settlement, likely to result in reliance on car to access facilities. High speed broadband in vicinity.
ST21	Stalham	Residential		++	~	~		?	0		0	-	+	++	0	0	0	-	Overall the site scores as <b>negative</b> Environmental – Scores negatively; rural location, FZ1, low susceptibility GWF, part potentially susceptible to SWF (CC). Rural; potential to increase light pollution, likely significant detrimental impact on landscape. Biodiversity impact uncertain; arable land, part of boundary comprised of mature hedgerow / trees. Small area of contaminated land within site. Loss of agricultural (1-3) land.  Social – Scores negatively; rural location, services in adjacent settlement.  Economic – Scores negatively; rural location, likely to result in reliance on car to access facilities. Not in area of fast broadband coverage.
ST22	Stalham	Residential	-	++	~	~	-	?			0	++	+	++	0	0	++	0	Overall the site scores as <b>negative and positive Environmental</b> – Scores negatively; loosely related to settlement, FZ1, low susceptibility GWF, boundaries and part of site potentially susceptible to SWF (CC). Rural; potential to increase light pollution, likely significant detrimental impact on landscape. Biodiversity impact uncertain; arable land, surrounded by mature hedgerow / trees. Potential impact on GI network. Loss of agricultural (1-3) land. <b>Social</b> – Scores positively; loosely related to settlement, good access to peak time public transport links, local healthcare service, education facilities, leisure and cultural opportunities. <b>Economic</b> – Scores neutral; loosely related to settlement, access to employment, educational facilities, transport links and services / facilities but likely to rely on car. High speed broadband in vicinity. Town centre accessible from the site.

Site Ref	Settlement	Use	SA1	SA2	SA3	SA4	SA5	SA6	SA7	SA8	SA9	SA10	SA11	SA12	SA13	SA14	SA15	SA16	Overall Conclusion
ST23	Stalham	Residential	-	++	~	~	0	-	?		-	++	+	++	+	0	++	++	Overall the site scores as <b>negative and positive</b> Environmental – Scores negatively; edge of settlement, FZ1, low susceptibility GWF, approximately one third of site potentially susceptible to SWF (CC). Potential to affect settings of Grade II* Listed Building (Stalham Hall) and Grade II Listed Building (barn at Stalham Hall Farm). Potential negative biodiversity impact; close proximity The Broads, CWS (Stalham Fen), grazing land, surrounded by mature hedgerow / trees. Localised potential to contribute to and / or impact on GI network. Some loss of agricultural (1-3) land.  Social – Scores positively; edge of settlement, good access to peak time public transport links, local healthcare service, education facilities, leisure and cultural opportunities.  Economic – Scores positively; edge of settlement, good access to employment, educational facilities, transport links and services / facilities. High speed broadband in vicinity. Town centre easily accessible from the site.
ST23/1	Stalham	Residential	-	++	~	~	0	-	?		-	++	+	++	+	0	++	++	Overall the site scores as <b>negative and positive</b> Environmental – Scores negatively; edge of settlement, FZ1, low susceptibility GWF, part of site potentially susceptible to SWF (CC). Potential to affect settings of Grade II* Listed Building (Stalham Hall) and Grade II Listed Building (barn at Stalham Hall Farm). Potential negative biodiversity impact; close proximity The Broads, CWS (Stalham Fen), arable / grazing land, part of boundary comprised of mature hedgerow / trees. Localised potential to contribute to and / or impact on GI network. Some loss of agricultural (1-3) land.  Social – Scores positively; edge of settlement, good access to peak time public transport links, local healthcare service, education facilities, leisure and cultural opportunities.  Economic – Scores positively; edge of settlement, good access to employment, educational facilities, transport links and services / facilities. High speed broadband in vicinity. Town centre easily accessible from the site.
Н0991	Stalham	Residential		++	+	++		?	0		0	-	+	++	0	0	0	-	Overall the site scores as <b>negative</b> Environmental – Scores negatively; rural location, FZ1, low to moderate susceptibility GWF, insignificant area potentially susceptible to SWF (CC). Rural; potential to increase light pollution, likely significant detrimental impact on landscape. Biodiversity impact uncertain; arable land, part of boundary comprised of mature hedgerow / trees. Loss of agricultural (1-3) land.  Social – Scores negatively; rural location, services in adjacent settlement.  Economic – Scores negatively; rural location, likely to result in reliance on car to access facilities. Not in area of fast broadband coverage.

Site Ref	Settlement	Use	SA1	SA2	SA3	SA4	SA5	SA6	SA7	SA8	SA9	SA10	SA1	1 SA1	2 SA13	SA14	SA15	SA16	Overall Conclusion
SUT02	Stalham	Residential	-	++	+	~	0	-	0	-	0	-	+	++	0	0	-	-	Overall the site scores as <b>negative</b> Environmental – Scores negatively, edge of settlement (small village), within FZ2, low susceptibility GWF, insignificant areas potentially susceptible to SWF (CC). Potential negative biodiversity impact; close proximity CWS (Sutton Meadows), National Park & SAC (The Broads), Ramsar & SPA (Broadland), SSSI (Ant Broads and Marshes), arable land, surrounded by mature hedgerow / trees. Loss of agricultural (1-3) land.  Social – Scores negatively; edge of settlement (small village), services in adjacent settlement beyond walking distance, good access peak time public transport links.  Economic – Scores negatively; edge of settlement (small village), likely to result in reliance on car to access facilities. Not in area of fast broadband coverage.
SUT05	Stalham	Residential	-	++	+	+	-	-	?	-	0	-	+	**	+	0	0	+	Overall the site scores as negative  Environmental – Scores negatively; edge of settlement (small village) but more rural; part within FZ2, low susceptibility GWF, small area potentially susceptible to SWF (CC). Rural; potential to increase light pollution. Potential negative biodiversity impact; close proximity CWS (Stalham Fen), National Park & SAC (The Broads), Ramsar & SPA (Broadland), SSSI (Ant Broads and Marshes), arable land, surrounded by mature hedgerow / trees. Localised potential to contribute to and / or impact on GI network. Loss of agricultural (1-3) land.  Social – Scores negatively; edge of settlement (small village), good access to peak time public transport links. Local healthcare service, education facilities, leisure and cultural opportunities within adjacent settlement.  Economic – Scores positively; edge of settlement (small village), good access to employment, educational facilities, transport links and services / facilities. High speed broadband in vicinity. Town centre (adjacent settlement) accessible from the site.
SUT06	Stalham	Residential		++	+	++	-	-	0		0	-	+	++	+	0	0	+	Overall the site scores as negative  Environmental – Scores negatively; edge of settlement (small village) but more rural; FZ1, low susceptibility GWF, not considered at risk of SWF (CC). Rural; potential to increase light pollution. Potential negative biodiversity impact; close proximity CWS (Stalham Fen), National Park & SAC (The Broads), Ramsar & SPA (Broadland), SSSI (Ant Broads and Marshes), garden / grazing land surrounded by mature hedgerow / trees. Loss of agricultural (1-3) land.  Social – Scores negatively; edge of settlement (small village), good access to peak time public transport links. Local healthcare service, education facilities, leisure and cultural opportunities within adjacent settlement.  Economic – Scores positively; edge of settlement (small village), good access to employment, educational facilities, transport links and services / facilities. High speed broadband in vicinity. Town centre (adjacent settlement) easily accessible from the site.

Site Ref	Settlement	Use	SA1	SA2	SA3	SA4	SA5	SA6	SA7	SA8	SA9	SA10	SA11	SA1	2 SA13	SA14	SA15	SA16	Overall Conclusion
SUT07	Stalham	Residential	-	++	~	~	0	-	0		0	-	+	+	+	0	0	+	Overall the site scores as <b>negative</b> Environmental – Scores negatively; edge of settlement (small village), FZ2, low susceptibility GWF, boundaries potentially susceptible to SWF (CC). Potential negative biodiversity impact; close proximity National Park & SAC (The Broads), Ramsar & SPA (Broadland), SSSI (Ant Broads and Marshes), camping site surrounded by mature hedgerow / trees. Loss of agricultural (1-3) land.  Social – Scores negatively; edge of settlement (small village), good access to peak time public transport links. Local healthcare service, education facilities, leisure and cultural opportunities within adjacent settlement.  Economic – Scores positively; edge of settlement (small village), good access to employment, educational facilities, transport links and services / facilities. High speed broadband in vicinity. Town centre (adjacent settlement) easily accessible from the site.
SUTO8	Stalham	Residential	0	++	+	++	-	-	٠٠		0	-	+	++	+	0	0	+	Overall the site scores as negative Environmental – Scores negatively; edge of settlement (small village), FZ1, low / low to moderate susceptibility GWF, not considered at risk of SWF (CC). Rural; potential to increase light pollution, potential significant detrimental landscape impact. Potential negative biodiversity impact; immediately adjacent CWS (Stalham Fen), close proximity National Park & SAC (The Broads), Ramsar & SPA (Broadland), SSSI (Ant Broads and Marshes), arable, mature hedgerow / trees to boundaries, adjacent woodland. Localised potential to contribute to and / or impact on GI network. Part agricultural (1-3) land.  Social – Scores negatively; edge of settlement (small village), good access to peak time public transport links. Local healthcare service, education facilities, leisure and cultural opportunities within adjacent settlement.  Economic – Scores positively; edge of settlement (small village), good access to employment, educational facilities, transport links and services / facilities. High speed broadband in vicinity. Town centre (adjacent settlement) easily accessible from the site.
SUT09	Stalham	Residential	-	++	2	~	0	-	?	-	0	-	+	++	0	0	-	+	Overall the site scores as <b>negative</b> Environmental – Scores negatively; edge of settlement (small village), part FZ2, low susceptibility GWF, small area potentially susceptible to SWF (CC). Potential negative biodiversity impact; close proximity National Park & SAC (The Broads), Ramsar & SPA (Broadland), SSSI (Ant Broads and Marshes) arable land, part of boundary comprised of mature hedgerow / trees. Localised potential to contribute to and / or impact on GI network. Loss of agricultural (1-3) land.  Social – Scores negatively; edge of settlement (small village), services in adjacent settlement beyond walking distance, good access peak time public transport links.  Economic – Scores mixed; edge of settlement (small village), good access to employment, transport links. Some access to educational facilities, High speed broadband in vicinity. Likely to result in reliance on car to access facilities.

Site Ref	Settlement	Use	SA1	SA2	SA3	SA4	SA5	SA6	SA7	SA8	SA9	SA10	SA11	SA12	SA13	SA14	SA15	SA16	Overall Conclusion
W05	Wells	Residential		++	~	++	-		0		0	+	+	+	+	0	++	0	Overall the site scores as negative  Environmental – Scores negatively; loosely related to the settlement, FZ1, low to moderate & moderate to high susceptibility GWF, not considered at risk of SWF (CC). Rural; potential to increase light pollution. Potential negative biodiversity impact; within AONB, close proximity CWS (Wells to Walsingham Railway), SSSI & local geodiversity site (Wells Chalk Pit), grass field, mature trees / hedgerow surrounding. Loss of agricultural (1-3) land.  Social – Scores positively; loosely related to the settlement, good access local healthcare service, education facilities, leisure and cultural opportunities. Public transport links mainly rely on Coastal Hopper. Limited scope for open space provision. Economic – Scores neutral; loosely related to the settlement, good access to educational facilities, services / facilities, some access to employment. High speed broadband in vicinity, limited transport links. Town centre accessible from the site. Likely to rely on car.
W06/1	Wells	Residential	,	++	~	-	+		?	0	0	+	+	+	+	-	++	+	Overall the site scores as negative  Environmental – Scores negatively; edge of settlement, part PDL (boatyard), within FZ2, FZ3a, 0.5% & 0.1 % AEP Tidal (CC), moderate to high susceptibility GWF, not considered at risk of SWF (CC). Potential for remediation of contamination. Potential negative biodiversity impact; within AONB, close proximity of NNR (Holkham), SAC (The Wash & North Norfolk Coast), RAMSAR, SPA & SSSI (North Norfolk Coast), boat yard, some mature trees. Localised potential to contribute to and / or impact on GI network. Loss of agricultural (1-3) land.  Social – Scores positively; edge of settlement, good access local healthcare service, education facilities, leisure and cultural opportunities. Public transport links mainly rely on Coastal Hopper. Limited scope for open space provision.  Economic – Scores positively; edge of settlement, good access to educational facilities, services / facilities, some access to employment (but loss of undesignated employment land – small boat yard). High speed broadband in vicinity, limited transport links. Town centre easily accessible from the site.
W07	Wells	Residential	-	++	+	+	0	-	0			++	+	++	+	0	++	+	Overall the site scores as <b>negative and positive</b> Environmental – Scores negatively; edge of settlement, north boundary just within FZ2, FZ3a, 0.5% & 0.1 % AEP Tidal (CC), low / low to moderate susceptibility GWF, not considered at risk of SWF (CC). Potential to affect setting of CA. Potential negative biodiversity impact; within AONB, close proximity of SAC (The Wash & North Norfolk Coast), arable surrounded by mature hedgerow / trees. Loss of agricultural (1-3) land. <b>Social</b> – Scores positively; edge of settlement, good access local healthcare service, education facilities, leisure and cultural opportunities. Public transport links mainly rely on Coastal Hopper. <b>Economic</b> – Scores positively; edge of settlement, good access to educational facilities, services / facilities, some access to employment. High speed broadband in vicinity, limited transport links. Town centre easily accessible from the site.

Site Ref	Settlement	Use	SA1	SA2	SA3	SA4	SA5	SA6	SA7	SA8	SA9	SA10	SA11	SA12	SA13	SA14	SA15	SA16	Overall Conclusion
W08	Wells	Residential	-	++	+	++	0	-	0	-	0	++	+	++	+	0	++	+	Overall the site scores as <b>positive</b> Environmental – Scores neutral; edge of settlement, FZ1, low susceptibility GWF, not considered at risk of SWF (CC). Potential negative biodiversity impact; within AONB, grazing land, part of boundary comprised of mature hedgerow / trees. Loss of agricultural (1-3) land.  Social – Scores positively; edge of settlement, good access local healthcare service, education facilities, leisure and cultural opportunities. Public transport links mainly rely on Coastal Hopper.  Economic – Scores positively; edge of settlement, good access to educational facilities, services / facilities, some access to employment. High speed broadband in vicinity, limited transport links. Town centre easily accessible from the site.
W10	Wells	Residential	0	++	-		0	-	0	0	-	0	+	++	+	0	++	++	Overall the site scores as negative  Environmental – Scores negatively; within settlement, within FZ2, FZ3a, low to moderate susceptibility GWF, whole of site considered potentially at risk of SWF (CC). Potential to affect settings of Grade II* Listed Buildings (Marsh House & Church of St Nicholas) and CA. Potential negative biodiversity impact; within AONB, close proximity of NNR (Holkham), SAC (The Wash & North Norfolk Coast), RAMSAR, SPA & SSSI (North Norfolk Coast), grazing land. Loss of agricultural (1-3) land.  Social – Scores neutral; within settlement, good access local healthcare service, education facilities, leisure and cultural opportunities. Public transport links mainly rely on Coastal Hopper. Would result in loss of designated open land area.  Economic – Scores positively; within settlement, good access to educational facilities, services / facilities, some access to employment. High speed broadband in vicinity, limited transport links. Town centre easily accessible from the site.
W11	Wells	Residential		++	+	++	0	-	?	1	0	++	+	++	+	0	++	0	Overall the site scores as negative  Environmental – Scores negatively; loosely related to settlement, FZ1, low susceptibility GWF, not considered at risk of SWF (CC). Rural; potential to increase light pollution, potential significant detrimental impact on landscape. Potential negative biodiversity impact; within AONB, close proximity CWS (Wells to Walsingham Railway), SSSI & local geodiversity site (Wells Chalk Pit), arable, mature trees / hedgerow to majority of boundaries. Localised potential to contribute to and / or impact on GI network. Loss of agricultural (1-3) land.  Social – Scores positively; loosely related to settlement, good access local healthcare service, education facilities, leisure and cultural opportunities. Public transport links mainly rely on Coastal Hopper.  Economic – Scores neutral; loosely related to settlement, good access to educational facilities, services / facilities, some access to employment. High speed broadband in vicinity, limited transport links. Town centre accessible from the site. Likely to rely on car.

Site Ref	Settlement	Use	SA1	SA2	SA3	SA4	SA5	SA6	SA7	SA8	SA9	SA10	SA11	SA12	SA13	SA14	SA15	SA16	Overall Conclusion
HE0012	Cromer	Employment	-	++	+	++	0	-	0	-	-	+	+	N/A	++	++	++		Overall the site scores as <b>negative and positive</b> Environmental – Scores mixed; edge of settlement, FZ1, low susceptibility GWF, not considered at risk of SWF (CC). Potential detrimental impact on landscape. Potential to affect setting of Ungraded Historic Park and Garden (Cromer Hall). Potential negative biodiversity impact; within AONB, arable, mature trees / hedgerow to boundaries. Loss of agricultural (1-3) land.  Social – Scores positively; edge of settlement.  Economic – Scores positively; edge of settlement, potential to provide a range of employment opportunities, good access to potential employees and transport links. High speed broadband in vicinity.
HE0013	Cromer	Employment	-	++	+	++	0	-	0	-	-	+	+	N/A	++	++	++		Overall the site scores as <b>negative</b> Environmental – Scores negatively; edge of settlement, FZ1, low susceptibility GWF, not considered at risk of SWF (CC). Potential detrimental impact on landscape. Potential to affect Ungraded Historic Park and Garden (Cromer Hall). Potential negative biodiversity impact; within AONB, arable, mature trees / hedgerow to boundaries, adjacent woodland. Loss of agricultural (1-3) land.  Social – Scores positively; edge of settlement.  Economic – Scores positively; edge of settlement, potential to provide a range of employment opportunities, good access to potential employees and transport links. High speed broadband in vicinity.
C16	Cromer	Employment	-	++	+	++	+	-	0	-	0	+	+	N/A	++	++	++	+	Overall the site scores as <b>positive</b> Environmental – Scores mixed; edge of settlement, FZ1, low susceptibility GWF, small area potentially susceptible to SWF (CC). Potential for remediation of contamination. Potential detrimental impact on landscape. Potential negative biodiversity impact; within AONB, close proximity CWS (Happy Valley), SAC & SSSI (Overstrand Cliffs), rough grass, mature hedgerow / trees around and within site. Part loss of agricultural (1-3) land.  Social – Scores positively; edge of settlement.  Economic – Scores positively; edge of settlement, potential to provide a range of employment opportunities, good access to potential employees and transport links. High speed broadband in vicinity.
C19	Cromer	Employment	-	++	+	++	0	-	?	-	0	+	+	N/A	++	++	++	+	Overall the site scores as <b>positive</b> Environmental – Scores neutral; edge of settlement, FZ1, low susceptibility GWF, not considered at risk of SWF (CC). Potential detrimental impact on landscape. Potential negative biodiversity impact; within AONB, arable, mature trees / hedgerow to boundaries, adjacent woodland. Localised potential to contribute to and / or impact on GI network. Loss of agricultural (1-3) land.  Social – Scores positively; edge of settlement.  Economic – Scores positively; edge of settlement, potential to provide a range of employment opportunities, good access to potential employees and transport links. Access to high speed broadband uncertain.

Site Ref	Settlement	Use	SA1	SA2	SA3	SA4	SA5	SA6	SA7	SA8	SA9	SA10	SA11	SA12	SA13	SA14	SA15	SA16	Overall Conclusion
	Fakenham	Employment	-	++	+	++	+	?	?	-	0	+	+	N/A	++	++	++		Overall the site scores as <b>positive</b>
F01/2, F01/3 & F01/4]																			Environmental – Scores mixed; edge of settlement, FZ1, low susceptibility GWF, insignificant areas potentially susceptible to SWF (CC). Potential for remediation of contamination. Potential detrimental impact on landscape. Biodiversity impact uncertain; arable land & sports fields, parts of boundary comprised of mature hedgerow / trees. Localised potential to contribute to and / or impact on GI network. Part agricultural (1-3) land.  Social – Scores positively; edge of settlement.  Economic – Scores positively; edge of settlement, potential to provide a range of employment opportunities, good access to potential employees and transport links. High speed broadband in vicinity.
F07	Fakenham	Employment	•	++	~	~	+	?	+	-	-	+	+	N/A	++	++	++		Overall the site scores as <b>positive Environmental</b> – Scores mixed; edge of settlement, FZ1, low susceptibility GWF, some small areas potentially susceptible to SWF (CC). Potential for remediation of contamination. Potential detrimental impact on landscape. Potential to affect setting of Grade II listed building (Heath Farmhouse). Biodiversity impact uncertain; arable land, mature hedgerow / trees around and within site. Localised potential to contribute to GI network. Part agricultural (1-3) land. <b>Social</b> – Scores positively; edge of settlement. <b>Economic</b> – Scores positively; edge of settlement, potential to provide a range of employment opportunities, good access to potential employees and transport links. High speed broadband in vicinity.
F19	Fakenham	Employment		++	+	++		?	?		0	-	+	N/A	+	+	-		Overall the site scores as negative  Environmental – Scores negatively; remote from settlement, FZ1, low to moderate susceptibility GWF, not considered at risk of SWF (CC). Rural; potential to increase light / noise / odour pollution, potential detrimental impact on landscape.  Biodiversity impact uncertain; arable land, surrounded by mature hedgerow / trees. Localised potential to contribute to and / or impact on GI network. Loss of agricultural (1-3) land.  Social – Scores negatively; removed from settlement.  Economic – Scores mixed; removed from settlement, potential to provide employment opportunity, access to potential employees and transport links. Access to high speed broadband uncertain. Likely to result in reliance on the car.

Site Ref	Settlement	Use	SA1	SA2	SA3	SA4	SA5	SA6	SA7	SA8	SA9	SA10	SA11	SA12	SA13	SA14	SA15	SA16	Overall Conclusion
НЕМРОЗ	Fakenham	Employment	++	++	+	+	+	-	0	+	~	+	+	N/A	+	0	++	+	Overall the site scores as <b>positive</b> Environmental – Scores mixed; edge of settlement (small village), PDL, eastern edge of site within FZ2, low to moderate susceptibility GWF, not considered at risk of SWF (CC). Potential for remediation of contamination. Potential enhancement of the street scene. Potential to affect or enhance settings of CA & Listed Building (Grade II Wensum House). Potential negative biodiversity impact; immediately adjacent CWS (Adj. Fakenham Sewage Works), close proximity CWSs (Land West of Oak Street, Fakenham, Hempton Pools & Hempton Green), SAC & SSSI (River Wensum), PDL. No loss of agricultural (1-3) land.  Social – Scores positively; edge of settlement (small village).  Economic – Scores positively; edge of settlement (small village), existing employment use, potential to improve provision, access to potential employees and transport links. High speed broadband in vicinity.
SCU15	Fakenham	Employment		++	+	++	-	-	0		0	-	+	N/A	++	++	0	0	Overall the site scores as <b>negative</b> Environmental – Scores negatively; loosely related to settlement, FZ1, low susceptibility GWF, not considered at risk of SWF (CC). Rural; potential to increase light / noise / odour pollution, likely significant detrimental impact on landscape. Potential negative biodiversity impact; close proximity CWS (Sculthorpe Moor & Meadows), arable land, mature hedgerow / trees to parts of boundary. Loss of agricultural (1-3) land.  Social – Scores negatively; loosely related to settlement.  Economic – Scores mixed; loosely related to settlement, potential to provide a range of employment opportunities, access to potential employees and transport links. High speed broadband in vicinity. Likely to result in reliance on the car.
н20	Holt	Employment	-	++	+	++	0	-	?		-	+	+	N/A	++	++	++	+	Overall the site scores as <b>negative and positive</b> Environmental – Scores negatively; edge of settlement, FZ1, low susceptibility GWF, small area potentially susceptible to SWF (CC). Potential detrimental impact on landscape. Potential to affect setting of Grade II Listed Buildings (Heath Farm House & barn). Potential negative biodiversity impact; close proximity AONB, CWSs (Holt Country Park, Land South of High Kelling, Hempstead Woods, Gravel Pit Lane), SAC (Norfolk Valley Fens), SSSI (Holt Lowes), arable land, mature hedgerow / trees to part of boundary. Localised potential to contribute to and / or impact on GI network. Loss of agricultural (1-3) land.  Social – Scores positively; edge of settlement.  Economic – Scores positively; edge of settlement, potential to provide a range of employment opportunities, good access to potential employees and transport links. High speed broadband in vicinity.

Site Ref	Settlement	Use	SA1	SA2	SA3	SA4	SA5	SA6	SA7	SA8	SA9	SA10	SA11	SA12	SA13	SA14	SA15	SA16	Overall Conclusion
H25	Holt	Employment			+	++	-	-	+		-	-	+	N/A	++	++	~	0	Overall the site scores as <b>negative</b> Environmental – Scores negatively; removed from settlement, FZ1, low susceptibility GWF, insignificant area potentially susceptible to SWF (CC). Rural; potential to increase light / noise / odour pollution, potential significant detrimental impact on landscape. Potential to affect setting of CA. Potential negative biodiversity impact; adjacent CWSs (Holt Country park, Edgefield Heath), close proximity SAC (Norfolk Valley Fens), SSSI (Holt Lowes), arable land surrounded by mature hedgerow / trees. Could result in loss of safeguarded mineral resources. Localised potential to contribute to GI network. Loss of mostly agricultural (1-3) land.  Social – Scores negatively; removed from settlement.  Economic – Scores mixed; removed from settlement, potential to provide a range of employment opportunities, access to potential employees and transport links. High speed broadband in vicinity. Likely to result in reliance on the car.
H27	Holt	Employment	0	++	+	++	0	-	?		-	+	+	N/A	++	++	++	+	Overall the site scores as <b>negative and positive</b> Environmental – Scores negatively; edge of settlement, FZ1, low susceptibility GWF, not considered at risk of SWF (CC). Potential detrimental impact on landscape.  Potential to affect setting of Grade II Listed Buildings (Heath Farm House & barn) and CA. Potential negative biodiversity impact; adjacent CWSs (Holt Country Park, Land south of High Kelling), close proximity CWSs (Hempstead Woods, Gravel Pit Lane), SAC (Norfolk Valley Fens), SSSI (Holt Lowes), arable, mature trees / hedgerow surrounding. Localised potential to contribute to and / or impact on GI network. Part loss of agricultural (1-3) land.  Social – Scores positively; edge of settlement.  Economic – Scores positively; edge of settlement, potential to provide a range of employment opportunities, good access to potential employees and transport links. High speed broadband in vicinity.
NW01A (comprises of NW05, NW07 & NW30)	N. Walsham	Employment	~	++	+	++	+	?	0	0	-	++	+	N/A	++	++	++	++	Overall the site scores as <b>positive</b> Environmental – Scores mixed; within settlement, part PDL, FZ1, low susceptibility GWF, insignificant area potentially susceptible to SWF (CC). Potential to affect setting of Scheduled Ancient Monument / Grade II Listed Cross (Stump Cross). Potential for remediation of contamination. Biodiversity impact uncertain; part PDL, part mown / rough grass, part cultivated, mature trees / hedgerow around and within boundary (TPO alongside access). Loss of agricultural (1-3) land.  Social – Scores positively; within settlement.  Economic – Scores positively; within settlement, potential to provide a range of employment opportunities, good access to potential employees and transport links. High speed broadband in vicinity.

Site Ref	Settlement	Use	SA1	SA2	SA3	SA4	SA5	SA6	SA7	SA8	SA9	SA10	SA11	SA12	SA13	SA14	SA15	SA16	Overall Conclusion
NW06/1	N. Walsham	Employment	-	++	+	++	0	;	0	-	-	+	+	N/A	++	++	++	+	Overall the site scores as <b>positive</b> Environmental – Scores mixed; edge of settlement, FZ1, low susceptibility GWF, insignificant area potentially susceptible to SWF (CC). Potential detrimental impact on landscape. Potential to affect setting of Grade II Listed Building (Monument Cottage) & Scheduled Ancient Monument / Grade II Listed Cross (site of battle). Biodiversity impact uncertain; arable land, part of boundary comprised of mature hedgerow / trees. Loss of agricultural (1-3) land.  Social – Scores positively; edge of settlement.  Economic – Scores positively; edge of settlement, potential to provide a range of employment opportunities, good access to potential employees and transport links. High speed broadband in vicinity.
NW15	N. Walsham	Employment	-	++	2	++	0	?	?	-	0	+	+	N/A	++	++	++	+	Overall the site scores as negative and positive  Environmental – Scores mixed; edge of settlement, FZ1, low / moderate to high susceptibility GWF, insignificant area potentially susceptible to SWF (CC). Could impact on allocated waste site. Biodiversity impact uncertain; arable land, mature hedgerow / trees around and within site. Localised potential to contribute to and / or impact on GI network. Part loss of agricultural (1-3) land.  Social – Scores positively; edge of settlement.  Economic – Scores positively; edge of settlement, potential to provide a range of employment opportunities, good access to potential employees and transport links. High speed broadband in vicinity.
NW52	N. Walsham	Employment		++	2	++	~	?	?		0	-	+	N/A	++	++	2	0	Overall the site scores as negative  Environmental – Scores negatively; removed from settlement (adjacent to unimplemented employment allocation), FZ1, moderate to high susceptibility GWF, small area potentially susceptible to SWF (CC). Rural; potential to increase light / noise / odour pollution, likely significant detrimental impact on landscape. Potential for remediation of contamination. Biodiversity impact uncertain; arable land, surrounded by mature hedgerow / trees. Localised potential to contribute to and / or impact on GI network. Loss of agricultural (1-3) land.  Social – Scores negatively; removed from settlement.  Economic – Scores mixed; removed from settlement, potential to provide a range of employment opportunities, access to potential employees, poor transport links. High speed broadband in vicinity. Likely to result in reliance on the car.

Site Ref	Settlement	Use	SA1	SA2	SA3	SA4	SA5	SA6	SA7	SA8	SA9	SA10	SA11	SA12	SA13	SA14	SA15	SA16	Overall Conclusion
NW61	N. Walsham	Employment		++	+	++		-	?		0		+	N/A	++	++	-	-	Overall the site scores as <b>negative</b> Environmental – Scores negatively; remote from settlement, FZ1, low susceptibility GWF, insignificant area potentially susceptible to SWF (CC). Rural; potential to increase light / noise / odour pollution, likely significant detrimental impact on landscape. Potential negative biodiversity impact; close proximity CWS (Weavers way), arable, grass, verges / some trees to boundary. Localised potential to contribute to and / or impact on GI network. Loss of agricultural (1-3) land.  Social – Scores negatively; remote from settlement.  Economic – Scores negatively; remote from settlement, potential to provide a range of employment opportunities, access to potential employees, poor transport links. Access to high speed broadband uncertain. Likely to result in reliance on the car.
SH07	Sheringham	Employment	-	++	~	~	0	-	0	-	0	+	+	N/A	+	+	++	+	Overall the site scores as <b>positive</b> Environmental – Scores neutral; edge of settlement, FZ1, low susceptibility GWF, approximately one third of site potentially susceptible to SWF (CC). Potential negative biodiversity impact; close proximity AONB, SSSI & local geodiversity site (Weybourne Cliffs), arable, surrounded by mature hedgerow / trees. Loss of agricultural (1-3) land.  Social – Scores positively; edge of settlement.  Economic – Scores positively; edge of settlement, potential to provide employment opportunity, good access to potential employees and transport links. High speed broadband in vicinity.
ST04	Stalham	Employment	-	++	~	~	0	?	0	-	0	+	+	N/A	++	++	++	++	Overall the site scores as <b>positive</b> Environmental – Scores positively; edge of settlement, FZ1, low susceptibility GWF, approximately 1/6 of site potentially susceptible to SWF (CC). Biodiversity impact uncertain; arable land, part of boundary comprised of mature hedgerow / trees. Loss of agricultural (1-3) land.  Social – Scores positively; edge of settlement.  Economic – Scores positively; edge of settlement, potential to provide a range of employment opportunities, good access to potential employees and transport links. High speed broadband in vicinity.
ST21	Stalham	Employment		++	~	~		?	0		0	-	+	N/A	++	++	~	-	Overall the site scores as <b>negative</b> Environmental – Scores negatively; rural location, FZ1, low susceptibility GWF, part potentially susceptible to SWF (CC). Rural; potential to increase light / noise / odour pollution, likely significant detrimental impact on landscape. Biodiversity impact uncertain; arable land, part of boundary comprised of mature hedgerow / trees.  Small area of contaminated land within site. Loss of agricultural (1-3) land.  Social – Scores negatively; rural location.  Economic – Scores negatively; rural location, potential to provide a range of employment opportunities, access to potential employees, poor transport links. Not in area of fast broadband coverage. Likely to result in reliance on the car.

Site Ref	Settlement	Use	SA1	SA2	SA3	SA4	SA5	SA6	SA7	SA8	SA9	SA10	SA11	SA12	SA13	SA14	SA15	SA16	Overall Conclusion
ST22	Stalham	Employment	-	++	~	~		?			0	0	+	N/A	++	++	++		Overall the site scores as <b>negative</b> Environmental – Scores negatively; loosely related to settlement, FZ1, low susceptibility GWF, boundaries and part of site potentially susceptible to SWF (CC). Rural; potential to increase light / noise / odour pollution, likely significant detrimental impact on landscape. Biodiversity impact uncertain; arable land, surrounded by mature hedgerow / trees. Potential impact on GI network. Loss of agricultural (1-3) land.  Social – Scores neutral; loosely related to settlement.  Economic – Scores positively; loosely related to settlement, potential to provide a range of employment opportunities, access to potential employees and transport links. High speed broadband in vicinity. Likely to result in reliance on the car.
E12	Stalham	Employment	-	++	+	++	-		0		0	-	+	N/A	++	++	~		Overall the site scores as negative  Environmental – Scores negatively; loosely related to settlement, FZ1, low susceptibility GWF, insignificant area potentially susceptible to SWF (CC). Rural; potential to increase light / noise / odour pollution, likely significant detrimental impact on landscape. Potential negative biodiversity impact; close proximity National Park (The Broads), arable, mature hedgerow / trees to parts of boundary. Loss of agricultural (1-3) land.  Social – Scores negatively; loosely related to settlement.  Economic – Scores mixed; loosely related to settlement, potential to provide a range of employment opportunities, access to potential employees and good transport links. High speed broadband in vicinity. Likely to result in reliance on the car.
HE0110	Stalham	Employment		++	~	~			?		0	-	+	N/A	++	++	2		Overall the site scores as <b>negative</b> Environmental – Scores negatively; loosely related to settlement (adjacent to unimplemented employment allocation), FZ1, low susceptibility GWF, small area potentially susceptible SWF (CC). Rural; potential to increase light / noise / odour pollution, likely significant detrimental impact on landscape. Potential negative biodiversity impact; close proximity National Park (The Broads), arable, mature hedgerow / trees to parts of boundary. Localised potential to contribute to and / or impact on GI network. Loss of agricultural (1-3) land.  Social – Scores negatively, loosely related to settlement.  Economic – Scores mixed; loosely related to settlement, potential to provide a range of employment opportunities, access to potential employees and good transport links. High speed broadband in vicinity. Likely to result in reliance on the car.

Site Ref	Settlement	Use	SA1	SA2	SA3	SA4	SA5	SA6	SA7	SA8	SA9	SA10	SA11	SA12	SA13	SA14	SA15	SA16	Overall Conclusion
HE0121	Wells	Employment		++	+	++	~		0		0	-	+	N/A	**	++	~	0	Overall the site scores as <b>negative</b> Environmental – Scores negatively; loosely related to settlement, part PDL, FZ1, low / low to moderate susceptibility GWF, insignificant area potentially susceptible to SWF (CC). Rural; potential to increase light / noise / odour pollution, likely significant detrimental impact on landscape. Potential for remediation of contamination. Potential negative biodiversity impact; within SSSI and Local Geodiversity Site (Wells Chalk Pit), within AONB, close proximity CWS (Wells to Walsingham Railway), part PDL, scrub, mature hedgerows / trees to boundary. Loss of agricultural (1-3) land. Social – Scores negatively; loosely related to settlement.  Economic – Scores mixed; loosely related to settlement, potential to provide a range of employment opportunities, access to potential employees and good transport links. High speed broadband in vicinity. Likely to result in reliance on the car.
HE0122	Wells	Employment		++	+	++	0	-	?		0	0	+	N/A	++	++	~	0	Overall the site scores as <b>negative</b> Environmental – Scores negatively; loosely related to settlement, FZ1, low susceptibility GWF, not considered at risk of SWF (CC). Rural; potential to increase light / noise / odour pollution, potential significant detrimental impact on landscape. Potential negative biodiversity impact; within AONB, close proximity CWS (Wells to Walsingham Railway), SSSI & Local Geodiversity Site (Wells Chalk Pit), arable, mature trees / hedgerow surrounding. Localised potential to contribute to and / or impact on GI network. Loss of agricultural (1-3) land.  Social – Scores neutral; loosely related to settlement Economic – Scores mixed; loosely related to settlement, potential to provide a range of employment opportunities, access to potential employees and transport links. High speed broadband in vicinity. Likely to result in reliance on the car.
C19	Cromer	Mixed [residential & employment]	-	++	+	++	0	-	?	-	0	+	+	++	++	+	++	+	Overall the site scores as <b>positive</b> Environmental – Scores neutral; edge of settlement, FZ1, low susceptibility GWF, not considered at risk of SWF (CC). Potential detrimental impact on landscape. Potential negative biodiversity impact; within AONB, arable, mature trees / hedgerow to boundaries, adjacent woodland. Localised potential to contribute to and / or impact on GI network. Loss of agricultural (1-3) land.  Social – Scores positively; edge of settlement, good access to education facilities, peak time public transport links, access to local healthcare service, leisure and cultural opportunities. Potential to provide new services.  Economic – Scores positively; edge of settlement, good access to educational facilities, potential employees and transport links, access to employment, services / facilities. Potential to accommodate a range of uses. Access to high speed broadband uncertain. Town centre accessible from the site.

Site Ref	Settlement	Use	SA1	SA2	SA3	SA4	SA5	SA6	SA7	SA8	SA9	SA10	SA11	SA12	SA13	SA14	SA15	SA16	Overall Conclusion
F01/B [includes F01/2, F01/3 & F01/4]	Fakenham	Mixed [residential & employment]	-	++	+	++	+	?	<u>ر</u>	-	0	++	+	++	++	++	++	+	Overall the site scores as <b>positive</b> Environmental – Scores mixed; edge of settlement, FZ1, low susceptibility GWF, insignificant areas potentially susceptible to SWF (CC). Potential for remediation of contamination. Biodiversity impact uncertain; arable land & sports fields, parts of boundary comprised of mature hedgerow / trees. Localised potential to contribute to and / or impact on GI network. Part agricultural (1-3) land.  Social – Scores positively; edge of settlement with good access to peak time public transport links, local healthcare service, education facilities, leisure and cultural opportunities. Could provide significant public open space. Potential to provide new services.  Economic – Scores positively; edge of settlement, good access to employment, potential employees, educational facilities, transport links and services / facilities. Potential to accommodate a range of uses. High speed broadband in vicinity. Town centre accessible from the site.
F03	Fakenham	Mixed [residential & employment]	-	++	+	++	0	?	0	-	0	+	+	++	++	+	++	+	Overall the site scores as <b>positive</b> Environmental – Scores positively; edge of settlement, FZ1, low susceptibility GWF, not considered at risk of SWF (CC). Biodiversity impact uncertain; arable land, surrounded by mature hedgerow / trees. Loss of agricultural (1-3) land  Social – Scores positively; edge of settlement, access to local healthcare service, education facilities, peak time public transport links and leisure and cultural opportunities. Potential to provide new services.  Economic – Scores positively; edge of settlement, good access to employment, potential employees, educational facilities, transport links and services / facilities. Potential to accommodate a range of uses. High speed broadband in vicinity. Town centre accessible from the site.
F07	Fakenham	Mixed [residential & employment]	-	++	2	~	+	?	+	-		+	+	++	+	++	++	+	Overall the site scores as <b>positive</b> Environmental – Scores mixed; edge of settlement, FZ1, low susceptibility GWF, some small areas potentially susceptible to SWF (CC). Potential for remediation of contamination. Potential to affect setting of Grade II listed building (Heath Farmhouse). Biodiversity impact uncertain; arable land, mature hedgerow / trees around and within site. Localised potential to contribute to GI network. Part agricultural (1-3) land.  Social – Scores positively; edge of settlement, good access to peak time public transport links & local healthcare service, access to education facilities, leisure and cultural opportunities. Could provide significant public open space. Potential to provide new services.  Economic – Scores positively; edge of settlement, good access to employment, potential employees & transport links, access to educational facilities & services / facilities. Potential to accommodate a range of uses. High speed broadband in vicinity. Town centre accessible from the site.

Site Ref	Settlement	Use	SA1	SA2	SA3	SA4	SA5	SA6	SA7	SA8	SA9	SA10	SA11	SA12	SA13	SA14	SA15	SA16	Overall Conclusion
F19	Fakenham	Mixed		++	+	++	-	?	?	-	0	0	+	++	~	+	~	0	Overall the site scores as negative
		[residential & employment]																	Environmental – Scores negatively; remote from settlement, FZ1, low to moderate susceptibility GWF, not considered at risk of SWF (CC). Rural; potential to increase light / noise / odour pollution, potential detrimental impact on landscape. Biodiversity impact uncertain; arable land, surrounded by mature hedgerow / trees. Localised potential to contribute to and / or impact on GI network. Loss of agricultural (1-3) land.  Social – Scores neutral; removed from settlement, access to local healthcare service, removed from educational facilities, peak time public transport links, leisure and cultural opportunities. Potential to provide new services. Likely to result in reliance on the car.  Economic – Scores mixed; removed from settlement, access to employment, potential employees and transport links, removed from educational facilities, services / facilities. Limited potential to accommodate a range of uses. Access to high speed broadband uncertain. Could support local services. Likely to result in reliance on the car.
НЕМРОЗ	Fakenham	Mixed [residential & employment]	++	++	+	+	+	-	0	+	~	~	+	++	+	~	0	+	Overall the site scores as negative and positive  Environmental – Scores mixed; edge of settlement (small village), PDL, eastern edge of site within FZ2, low to moderate susceptibility GWF, not considered at risk of SWF (CC). Potential for remediation of contamination. Potential to affect or enhance settings of CA & Listed Building (Grade II Wensum House). Potential negative biodiversity impact; immediately adjacent CWS (Adj. Fakenham Sewage Works), close proximity CWSs (Land West of Oak Street, Fakenham, Hempton Pools & Hempton Green), SAC & SSSI (River Wensum), PDL. No loss of agricultural (1-3) land.  Social – Scores mixed; edge of settlement (small village), services / facilities / cultural opportunities in adjacent settlement (some within 2km of site). Potential to provide new services.  Economic – Scores mixed; edge of settlement (small village), good access to employment, access to educational facilities, potential employees, transport links and services / facilities. Limited potential to accommodate a range of uses. Likely reduction in undesignated employment land. High speed broadband in vicinity. Town centre (adjacent settlement) easily accessible from the site.

Site Ref	Settlement	Use	SA1	SA2	SA3	SA4	SA5	SA6	SA7	SA8	SA9	SA10	SA11	SA12	SA13	SA14	SA15	SA16	Overall Conclusion
SCU15	Fakenham	Mixed [residential & employment]		++	+	++	-		0		0	+	+	++	+	+	0		Overall the site scores as <b>negative and positive</b> Environmental – Scores negatively; loosely related to settlement, FZ1, low susceptibility GWF, not considered at risk of SWF (CC). Rural; potential to increase light / noise / odour pollution, likely significant detrimental impact on landscape. Potential negative biodiversity impact; close proximity CWS (Sculthorpe Moor & Meadows), arable land, mature hedgerow / trees to parts of boundary. Loss of agricultural (1-3) land.  Social – Scores positively; loosely related to settlement, removed from local healthcare service, access to education facilities, peak time public transport links, leisure and cultural opportunities. Potential to provide new services.  Economic – Scores neutral; loosely related to settlement, good access to employment, potential employees, access to educational facilities, transport links and services / facilities. Potential to accommodate a range of uses. High speed broadband in vicinity. Town centre easily accessible from the site. Likely to result in reliance on the car.
H04	Holt	Mixed [residential & education]	0	~	+	++	0		+	-	0	+	+	++	+	0	++		Overall the site scores as <b>positive</b> Environmental – Scores mixed; edge of settlement, FZ1, low susceptibility GWF, insignificant area potentially susceptible to SWF (CC). Potential negative biodiversity impact; immediately adjacent CWS (Holt Country Park), close proximity CWS (Gravel Pit Lane), SAC & SSSI (Norfolk Valley Fens), arable land, mature hedgerow / trees around and within site, woodland to east & south boundaries. Could impact on safeguarded mineral resources. Localised potential to contribute to GI network. Part loss of agricultural (1-3) land.  Social – Scores positively; edge of settlement with good access to peak time public transport links & primary education facilities, limited leisure and cultural opportunities, local healthcare service in adjacent settlement. Potential to provide new primary school.  Economic – Scores positively; edge of settlement, access to employment, educational facilities, services / facilities, transport links. High speed broadband in vicinity. Town centre easily accessible from the site.

Site Ref	Settlement	Use	SA1	SA2	SA3	SA4	SA5	SA6	SA7	SA8	SA9	SA10	SA11	SA12	SA13	SA14	SA15	SA16	Overall Conclusion
H06		Mixed [residential, open space, car park]		++	+	++	-		0			2	+	++	+	0	~		Overall the site scores as negative  Environmental – Scores negatively; loosely related to the settlement, FZ1, low susceptibility GWF, small area potentially susceptible to SWF (CC). Rural; potential to increase light pollution, potential detrimental impact on landscape. Potential to affect setting of CA. Potential negative biodiversity impact; within AONB, adjacent / close proximity CWSs / ancient woodland (Spout Common, Old Pollards Wood & Pereers Wood), arable land & poultry farm, mature trees to some boundaries. Loss of agricultural (1-3) land.  Social – Scores mixed; loosely related to settlement, access to primary education facilities and limited leisure and cultural opportunities, removed from local healthcare service and peak time public transport links. Likely to rely on car.  Economic – Scores mixed; loosely related to settlement, access to employment, educational facilities, services / facilities, transport links. High speed broadband in vicinity. Town centre accessible from the site.
H20		Mixed [residential & employment]	-	++	+	++	0	-	?	-	-	+	+	++	+	++	++		Overall the site scores as negative and positive  Environmental – Scores negatively; edge of settlement, FZ1, low susceptibility GWF, small area potentially susceptible to SWF (CC). Potential to affect setting of Grade II Listed Buildings (Heath Farm House & barn). Potential negative biodiversity impact; close proximity AONB, CWSs (Holt Country Park, Land South of High Kelling, Hempstead Woods, Gravel Pit Lane), SAC (Norfolk Valley Fens), SSSI (Holt Lowes), arable land, mature hedgerow / trees to part of boundary. Localised potential to contribute to and / or impact on GI network. Loss of agricultural (1-3) land.  Social – Scores positively; edge of settlement with good access to peak time public transport links & primary education facilities, limited leisure and cultural opportunities, local healthcare service in adjacent settlement (within 2km). Potential to provide new services.  Economic – Scores positively; edge of settlement, good access to potential employees, access to employment, educational facilities, services / facilities, transport links. Potential to accommodate a range of uses. High speed broadband in vicinity.  Town centre accessible from the site.

Site Ref	Settlement	Use	SA1	SA2	SA3	SA4	SA5	SA6	SA7	SA8	SA9	SA10	SA11	SA12	SA13	SA14	SA15	SA16	Overall Conclusion
H25	Holt	Mixed [residential & employment]		-	+	++			+			~	+	++	+	++	~	0	Overall the site scores as negative  Environmental – Scores negatively; removed from settlement, FZ1, low susceptibility GWF, insignificant area potentially susceptible to SWF (CC). Rural; potential to increase light / noise / odour pollution, potential significant detrimental impact on landscape. Potential to affect setting of CA. Potential negative biodiversity impact; adjacent CWSs (Holt Country park, Edgefield Heath), close proximity SAC (Norfolk Valley Fens), SSSI (Holt Lowes), arable land surrounded by mature hedgerow / trees. Could result in loss of safeguarded mineral resources. Localised potential to contribute to GI network. Loss of mostly agricultural (1-3) land.  Social – Scores mixed; removed from settlement, access to primary education facilities and limited leisure and cultural opportunities, removed from local healthcare service and peak time public transport links. Potential to provide new services. Likely to result in reliance on the car.  Economic – Scores mixed; removed from settlement, access to employment, potential employees, educational facilities, services / facilities, transport links. Potential to accommodate a range of uses. High speed broadband in vicinity. Town centre accessible from the site. Likely to result in reliance on the car.
H27	Holt	Mixed [residential & employment]	0	**	+	++	0		?	-		+	+	++	+	++	++	+	Overall the site scores as negative and positive  Environmental – Scores negatively; edge of settlement, FZ1, low susceptibility GWF, not considered at risk of SWF (CC). Potential to affect setting of Grade II Listed Buildings (Heath Farm House & barn) and CA. Potential negative biodiversity impact; adjacent CWSs (Holt Country Park, Land south of High Kelling), close proximity CWSs (Hempstead Woods, Gravel Pit Lane), SAC (Norfolk Valley Fens), SSSI (Holt Lowes), arable, mature trees / hedgerow surrounding. Localised potential to contribute to and / or impact on GI network. Part loss of agricultural (1-3) land.  Social – Scores positively; edge of settlement with good access to peak time public transport links & primary education facilities, limited leisure and cultural opportunities, local healthcare service in adjacent settlement (within 2km). Potential to provide new services.  Economic – Scores positively; edge of settlement, access to employment, potential employees, educational facilities, services / facilities, transport links. Potential to accommodate a range of uses. High speed broadband in vicinity. Town centre accessible from the site.

Site Ref	Settlement	Use	SA1	SA2	SA3	SA4	SA5	SA6	SA7	SA8	SA9	SA10	SA11	SA12	SA13	SA14	SA15	SA16	Overall Conclusion
H23/CP10	Holt	Mixed [residential & car park]	-	++	+	++			?			~	+	++	+	0	~	0	Overall the site scores as <b>negative</b> Environmental – Scores negatively; loosely related to settlement, FZ1, low susceptibility GWF, insignificant area potentially susceptible to SWF (CC). Rural; potential to increase light pollution, potential detrimental impact on landscape. Potential to affect setting of CA. Potential negative biodiversity impact; close proximity ancient woodland (Common Hill Wood, Pereers Wood), AONB, CWSs (Common Hills Plantation, Spout Common), arable land, mature trees within and around site. Localised potential to contribute to and / or impact on GI network. Loss of agricultural (1-3) land.  Social – Scores mixed; loosely related to settlement, access to primary education facilities and limited leisure and cultural opportunities, removed from local healthcare service and peak time public transport links. Likely to rely on car to access services.  Economic – Scores mixed; loosely related to settlement, access to employment, educational facilities, services / facilities, transport links. High speed broadband in vicinity. Town centre accessible from the site. Likely to rely on car to access services.
MUN03+MUN0 4/1	Mundesley	Mixed [housing & healthcare]		**	~		+		0	-		~	+	**	+	0	+		Overall the site scores as <b>negative</b> Environmental – Scores negatively; edge of settlement, FZ1, low susceptibility GWF, small area potentially susceptible to SWF (CC). Adjacent CERZ (small area of northern boundary just within). Potential to affect setting of Grade II Listed Building (Church of All Saints) and CA. Potential for remediation of contamination. Potential negative biodiversity impact; close proximity CWS (Mundesley Cliffs), arable / grazing land, mature hedgerow / trees to majority of boundaries. Loss of agricultural (1-3) land.  Social – Scores mixed; edge of settlement, good access to peak time public transport links, local healthcare service, education facilities, some leisure and cultural opportunities. Could result in loss of designated open land area. Potential to provide new healthcare facilities.  Economic – Scores positively; edge of settlement, good access to employment and transport links and to some educational facilities and other services / facilities. Access to high speed broadband uncertain. Could support local services.

Site Ref	Settlement	Use	SA1	SA2	SA3	SA4	SA5	SA6	SA7	SA8	SA9	SA10	SA11	SA12	SA13	SA14	SA15	SA16	Overall Conclusion
MUN04A	Mundesley	Mixed [residential & healthcare]	-	++	~	~	+	-	0	-	-	~	+	++	+	0	+	+	Overall the site scores as <b>positive</b> Environmental – Scores mixed; edge of settlement, FZ1, low susceptibility GWF, small area potentially susceptible to SWF (CC). Potential to affect setting of CA. Potential for remediation of contamination. Potential negative biodiversity impact; close proximity CWS (Mundesley Cliffs), grazing land, mature hedgerow / trees to majority of boundaries. Loss of agricultural (1-3) land.  Social – Scores mixed; edge of settlement, good access to peak time public transport links, local healthcare service, education facilities, some leisure and cultural opportunities but could result in loss of designated open land area. Potential to provide new healthcare facilities.  Economic – Scores positively; edge of settlement, good access to employment and transport links and to some educational facilities and other services / facilities. Access to high speed broadband uncertain. Could support local services.
NW01A (comprises of NW05, NW07 & NW30)	N. Walsham	Mixed [residential & employment]	~	++	+	++	+	?	0	0	-	++	+	++	++	~	++	++	Overall the site scores as positive  Environmental – Scores mixed; within settlement, part PDL, FZ1, low susceptibility  GWF, insignificant area potentially susceptible to SWF (CC). Potential to affect setting of Scheduled Ancient Monument / Grade II Listed Cross (Stump Cross). Potential for remediation of contamination. Biodiversity impact uncertain; part PDL, part mown / rough grass, part cultivated, mature trees / hedgerow around and within boundary (TPO alongside access). Loss of agricultural (1-3) land.  Social – Scores positively; within settlement, good access to local healthcare service, education facilities, peak time public transport links, leisure and cultural opportunities. Potential to provide new services.  Economic – Scores positively; within settlement, good access to employment (but potential loss of existing businesses), potential employees, educational facilities, services / facilities, transport links. Potential to accommodate a range of uses. High speed broadband in vicinity. Town centre easily accessible from the site.
NW06/1	N. Walsham	Mixed [residential & employment]	-	++	+	**	0	?	0	-	-	++	+	++	+	++	***	+	Overall the site scores as <b>positive</b> Environmental – Scores mixed; edge of settlement, FZ1, low susceptibility GWF, insignificant area potentially susceptible to SWF (CC). Potential to affect setting of Grade II Listed Building (Monument Cottage) & Scheduled Ancient Monument / Grade II Listed Cross (site of battle). Biodiversity impact uncertain; arable land, part of boundary comprised of mature hedgerow / trees. Loss of agricultural (1-3) land.  Social – Scores positively; edge of settlement, good access to local healthcare service, education facilities, peak time public transport links, leisure and cultural opportunities. Could provide significant public open space. Potential to provide new services.  Economic – Scores positively; edge of settlement, good access to employment, potential employees, services / facilities, transport links, access to educational facilities. Potential to accommodate a range of uses. High speed broadband in vicinity. Town centre easily accessible from the site.

Site Ref	Settlement	Use	SA1	SA2	SA3	SA4	SA5	SA6	SA7	SA8	SA9	SA10	SA11	SA12	SA13	SA14	SA15	SA16	Overall Conclusion
NW14/53	N. Walsham	Mixed [residential / storage / distribution]		++	+	++	+	?	0	-	0	++	+	++	+	+	++	+	Overall the site scores as <b>positive</b> Environmental – Scores mixed; edge of settlement, FZ1, low susceptibility GWF, not considered at risk of SWF (CC). Potential for remediation of contamination.  Biodiversity impact uncertain; green field land (possibly grazing), scrub, surrounded by mature hedgerow / trees. Loss of agricultural (1-3) land.  Social – Scores positively; edge of settlement, good access to local healthcare service, education facilities, peak time public transport links, leisure and cultural opportunities.  Economic – Scores positively; edge of settlement, good access to employment (some potential loss of small area of designated employment land), potential employees, services / facilities, transport links, access to educational facilities. Potential to accommodate mixed use. High speed broadband in vicinity. Town centre easily accessible from the site.
NW15	N. Walsham	Mixed [residential & employment]		?	~	++	0	?	?	-	0	++	+	++	+	++	++	+	Overall the site scores as <b>positive</b> Environmental – Scores mixed; edge of settlement, FZ1, low / moderate to high susceptibility GWF, insignificant area potentially susceptible to SWF (CC). Could impact on allocated waste site. Biodiversity impact uncertain; arable land, mature hedgerow / trees around and within site. Localised potential to contribute to and / or impact on GI network. Part loss of agricultural (1-3) land.  Social – Scores positively; edge of settlement, good access to local healthcare service, education facilities, peak time public transport links, leisure and cultural opportunities. Potential to provide new services.  Economic – Scores positively; edge of settlement, good access to employment, potential employees, services / facilities and transport links. Potential to accommodate a range of uses. High speed broadband in vicinity. Town centre easily accessible from the site.
NW52	N. Walsham	Mixed [residential, retail, general industrial, assembly & leisure, storage & distribution, business & offices]		++	~	++	~	?	?		0	-	+	++	0	++	2	0	Overall the site scores as negative  Environmental – Scores negatively; removed from settlement, FZ1, moderate to high susceptibility GWF, small area potentially susceptible to SWF (CC). Rural; potential to increase light / noise / odour pollution, likely significant detrimental impact on landscape. Potential for remediation of contamination. Biodiversity impact uncertain; arable land, surrounded by mature hedgerow / trees. Localised potential to contribute to and / or impact on GI network. Loss of agricultural (1-3) land.  Social – Scores negatively; removed from settlement, services in adjacent settlement (some within 2km of site). Potential to provide new services.  Economic – Scores mixed; removed from settlement, access to potential employees, poor transport links. Potential to accommodate a range of uses. High speed broadband in vicinity. Likely to result in reliance on the car.

Site Ref	Settlement	Use	SA1	SA2	SA3	SA4	SA5	SA6	SA7	SA8	SA9	SA10	SA11	SA12	SA13	SA14	SA15	SA16	Overall Conclusion
NW59	N. Walsham	Mixed [residential & employment]	0	++	2	++	+	·	0	0	0	++	+	++	~	~	++	+	Overall the site scores as neutral  Environmental – Scores neutral; within settlement, part PDL, FZ1, moderate to high susceptibility GWF, not considered at risk of SWF (CC). Potential for remediation of contamination. Biodiversity impact uncertain; outside storage, grass, mature trees to part boundary. Loss of agricultural (1-3) land.  Social – Scores positive; within settlement but removed from residential areas, good access to local healthcare service, access to education facilities, peak time public transport links, leisure and cultural opportunities. Potential to provide new services.  Economic – Scores mixed; within settlement, good access to employment (but some loss of designated employment land), potential employees, access to educational facilities, services / facilities, transport links. Potential to accommodate a range of uses. High speed broadband in vicinity. Town centre easily accessible from the site. Likely to rely on car.
NW61	N. Walsham	Mixed [residential & employment]		++	+	**	1		?		0	-	+	++	0	++	-	-	Overall the site scores as <b>negative</b> Environmental – Scores negatively; remote from settlement, FZ1, low susceptibility GWF, insignificant area potentially susceptible to SWF (CC). Rural; potential to increase light / noise / odour pollution, likely significant detrimental impact on landscape. Potential negative biodiversity impact; close proximity CWS (Weavers way), arable, grass, verges / some trees to boundary. Localised potential to contribute to and / or impact on GI network. Loss of agricultural (1-3) land.  Social – Scores negatively; remote from settlement, services in adjacent settlement (some within 2km of site). Potential to provide new services.  Economic – Scores negatively; remote from settlement, access to potential employees, poor transport links. Potential to accommodate a range of uses. Access to high speed broadband uncertain. Likely to result in reliance on the car.
SH07	Sheringham	Mixed [residential & employment]	-	++	~	~	0		0	-	0	++	+	++	++	+	++	+	Overall the site scores as <b>positive</b> Environmental – Scores neutral; edge of settlement, FZ1, low susceptibility GWF, approximately one third of site potentially susceptible to SWF (CC). Potential negative biodiversity impact; close proximity AONB, SSSI & local geodiversity site (Weybourne Cliffs), arable, surrounded by mature hedgerow / trees. Loss of agricultural (1-3) land.  Social – Scores positively; edge of settlement, good access to local healthcare service, education facilities, peak time public transport links, leisure and cultural opportunities. Potential to provide new services.  Economic – Scores positively; edge of settlement, good access to employment, potential employees, educational facilities, services / facilities, transport links. Limited potential to accommodate a range of uses. High speed broadband in vicinity. Town centre easily accessible from the site.

Site Ref	Settlement	Use	SA1	SA2	SA3	SA4	SA5	SA6	SA7	SA8	SA9	SA10	SA11	SA12	SA13	SA14	SA15	SA16	Overall Conclusion
ST04	Stalham	Mixed [residential & employment]	-	++	~	~	0	?	0	-	0	++	+	++	+	++	++	++	Overall the site scores as <b>positive</b> Environmental – Scores positively; edge of settlement, FZ1, low susceptibility GWF, approximately 1/6 of site potentially susceptible to SWF (CC). Biodiversity impact uncertain; arable land, part of boundary comprised of mature hedgerow / trees. Loss of agricultural (1-3) land.  Social – Scores positively; edge of settlement, good access to peak time public transport links, local healthcare service, education facilities, leisure and cultural opportunities. Potential to provide new services.  Economic – Scores positively; edge of settlement, good access to employment, potential employees, educational facilities, transport links and services / facilities. Potential to accommodate a range of uses. High speed broadband in vicinity. Town centre easily accessible from the site.
ST16	Stalham	Mixed [residential & employment]	-	++	~	+	0	-	?	-	0	++	+	++	+	++	++	++	Overall the site scores as <b>positive</b> Environmental – Scores mixed; edge of settlement, FZ1, low susceptibility GWF, some areas potentially susceptible to SWF (CC). Potential negative biodiversity impact; close proximity The Broads, arable land, mature hedgerow / trees around and within site. Localised potential to contribute to and / or impact on GI network. Loss of agricultural (1-3) land.  Social – Scores positively; edge of settlement, good access to peak time public transport links, local healthcare service, education facilities, leisure and cultural opportunities. Potential to provide new services.  Economic – Scores positively; edge of settlement, good access to employment, potential employees, educational facilities, transport links and services / facilities. Potential to accommodate a range of uses. High speed broadband in vicinity. Town centre easily accessible from the site.
ST21	Stalham	Mixed [residential & employment]		++	~	~		?	0		0	-	+	++	+	++	0	-	Overall the site scores as <b>negative</b> Environmental – Scores negatively; rural location, FZ1, low susceptibility GWF, part potentially susceptible to SWF (CC). Rural; potential to increase light / noise / odour pollution, likely significant detrimental impact on landscape. Biodiversity impact uncertain; arable land, part of boundary comprised of mature hedgerow / trees.  Small area of contaminated land within site. Loss of agricultural (1-3) land.  Social – Scores negatively; rural location, services in adjacent settlement. Potential to provide new services.  Economic – Scores mixed; rural location, access to potential employees, poor transport links, likely to result in reliance on car to access facilities. Potential to accommodate a range of uses. Not in area of fast broadband coverage.

Site Ref	Settlement	Use	SA1	SA2	SA3	SA4	SA5	SA6	SA7	SA8	SA9	SA10	SA11	SA12	SA13	SA14	SA15	SA16	Overall Conclusion
ST22	Stalham	Mixed [residential & employment]		++	~	~	-	?			0	++	+	++	++	***	++	0	Overall the site scores as <b>negative and positive Environmental</b> – Scores negatively; loosely related to settlement, FZ1, low susceptibility GWF, boundaries and part of site potentially susceptible to SWF (CC). Rural; potential to increase light / noise / odour pollution, likely significant detrimental impact on landscape. Biodiversity impact uncertain; arable land, surrounded by mature hedgerow / trees. Potential impact on GI network. Loss of agricultural (1-3) land. <b>Social</b> – Scores positively; loosely related to settlement, good access to peak time public transport links, local healthcare service, education facilities, leisure and cultural opportunities. Potential to provide new services. <b>Economic</b> – Scores positively; loosely related to settlement, access to employment, potential employees, educational facilities, transport links and services / facilities but likely to rely on car. Potential to accommodate a range of uses. High speed broadband in vicinity. Town centre accessible from the site.
W06/1	Wells	Mixed [residential & employment]	-	++	~	-	+		?	0	0	+	+	+	+	~	++	+	Overall the site scores as negative  Environmental – Scores negatively; edge of settlement, part PDL (boatyard), within FZ2, FZ3a, 0.5% & 0.1 % AEP Tidal (CC), moderate to high susceptibility GWF, not considered at risk of SWF (CC). Potential for remediation of contamination. Potential negative biodiversity impact; within AONB, close proximity of NNR (Holkham), SAC (The Wash & North Norfolk Coast), RAMSAR, SPA & SSSI (North Norfolk Coast), boat yard, some mature trees. Localised potential to contribute to and / or impact on GI network. Loss of agricultural (1-3) land.  Social – Scores positively; edge of settlement, good access local healthcare service, education facilities, leisure and cultural opportunities. Public transport links mainly rely on Coastal Hopper. Limited scope for open space provision. Limited scope to provide new services.  Economic – Scores positively; edge of settlement, good access to potential employees, educational facilities, services / facilities, some access to employment (but loss of undesignated employment land – small boat yard). Limited potential to accommodate a range of uses. High speed broadband in vicinity, limited transport links. Town centre easily accessible from the site.